

December 8, 2020

C-26

HONORABLE MAYOR AND CITY COUNCIL City of Long Beach California

RECOMMENDATION:

Accept Notice of Determination State Clearinghouse No. 2004081142 and addendum; and,

Authorize the City Manager, or designee, to accept two Dedications of Easement for public right-of-way and ADA compliance purposes and accept two Easements for the installation of traffic signal control devices and the installation of water valve detector equipment at 2801 Atlantic Avenue. (District 6)

DISCUSSION

It is the goal of the Department of Public Works to widen streets and alleys to the standards established in the City's General Plan. When significant new development is proposed, the public rights-of-way adjacent to the site are reviewed for sufficiency to accommodate the new development. For the Long Beach Medical Center's development at 2801 Atlantic Avenue, the following actions listed below are required:

- Dedicate to the City, the northeasterly portion of 27th Street vacated in 1982, by RES-C-23358 for public right-of-way purposes (Attachment A-1);
- Dedicate to the City, a portion of property at the corner of 27th Street and Atlantic Avenue, and a portion of property at the west side of Patterson Street and Atlantic Avenue to provide for an ADA compliant sidewalk curb cut (Attachment A-2);
- Grant an Easement to the City to allow for the installation of a double-check detector assembly (Attachment B-1); and,
- Grant an Easement to City to provide for the installation of traffic signal vehicle detection devices within the entrance of the Medical Center's Atlantic Avenue parking lot entrance (Attachment B-2).

The Department of Public Works seeks City Council's authorization to accept two Dedications of Easement and two Easements to accomplish these purposes.

City staff conducted a review of affected agencies and there were no objections to the proposed dedicated easements. In conformance with the California Environmental Quality Act, Notice of Determination State Clearinghouse No. 2004081142 and Addendum was issued for this project on November 15, 2019, see Planning Commission Staff Report (Attachment C). The Department of Public Works is requesting City Council to accept the Notice of Determination State Clearinghouse Number 2004081142 and Addendum.

HONORABLE MAYOR AND CITY COUNCIL December 8, 2020 Page 2

This matter was reviewed by Deputy City Attorney Erin Weesner-McKinley on October 28, 2020 and by Budget Analysis Officer Julissa José-Murray on October 23, 2020.

TIMING CONSIDERATIONS

City Council action on this matter is not time critical.

FISCAL IMPACT

A dedication processing fee in the amount of \$6,620.24 and an easement processing fee in the amount of \$6,626.88 was deposited in the General Fund Group in the Public Works Department. This recommendation has no staffing impact beyond the normal budgeted scope of duties and is consistent with existing City Council priorities. There is no local job impact associated with this recommendation.

SUGGESTED ACTION:

Approve recommendation.

Respectfully submitted,

ERIC LOPEZ

DIRECTOR OF PUBLIC WORKS

.APPROVED:

THOMAS B. MODICA CITY MANAGER

EL:JH:BPj:jc

ATTACHMENTS: A - DEDICATION SKETCH

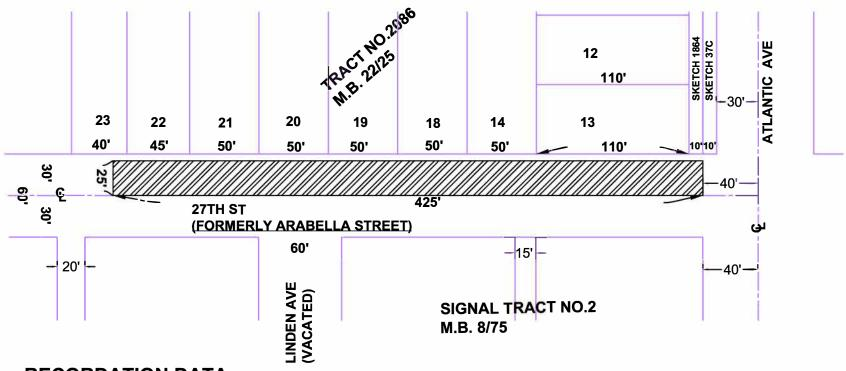
B - EASEMENT SKETCH

C - PLANNING COMMISSION STAFF REPORT

NORTH NO SCALE

SKETCH NO. 2126

SKETCH SHOWING A PORTION OF THE VACATED 27TH ST BEING DEDICATED TO THE CITY OF LONG BEACH FOR STREET PURPOSES. 10,625+/- SQ.FT.



RECORDATION DATA

CLERKS NO.	 	
DEEDED BY		

DATE _____

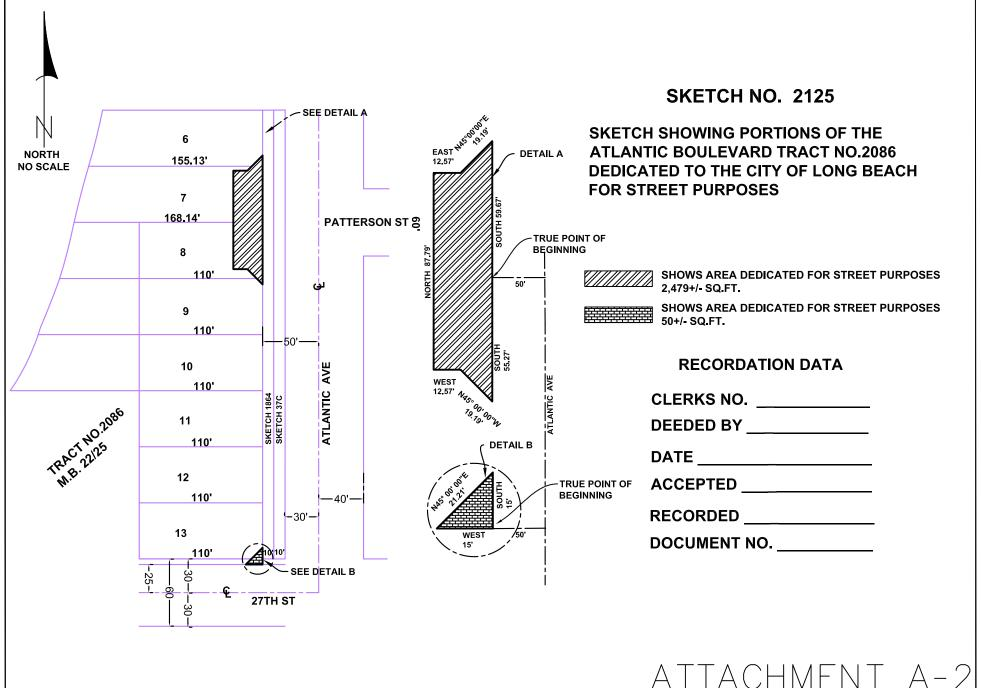
ACCEPTED _____

DOCUMENT NO.

|--|

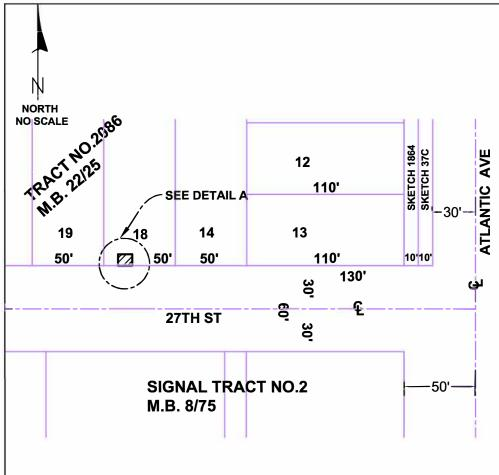
INDICATES THE AREA BEING DEDICATED TO THE CITY OF LONG BEACH

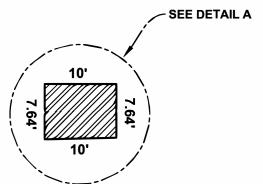
Bureau of Engineering City of Long Beach, California



ATTACHMENT A-2

Bureau of Engineering City of Long Beach, California





SKETCH NO. 840E

SKETCH SHOWING PORTION OF LOT 18 TRACT NO.2086

EASEMENT FOR WATER MAINTENANCE TO THE CITY OF LONG BEACH

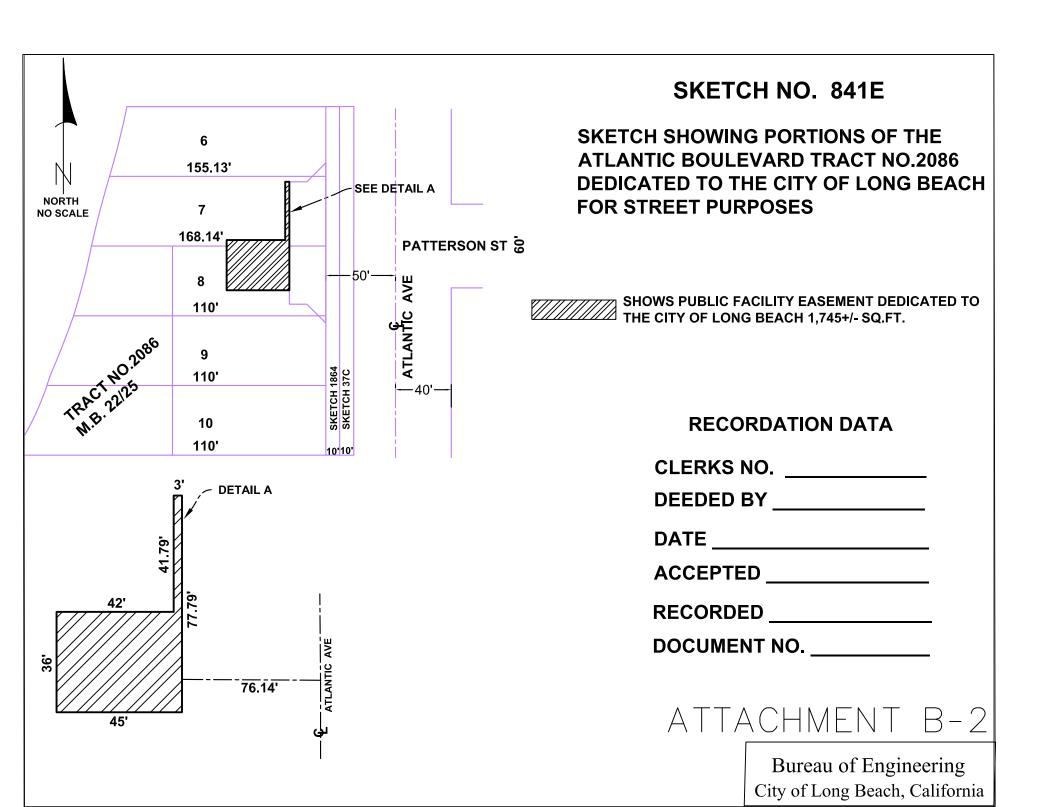
INDICATES THE EASEMENT AREA FOR WATER MAINTENANCE. 76+/- SQ.FT.

RECORDATION DATA

CLERKS NO	
DEEDED BY	
DATE	
ACCEPTED	
RECORDED	
DOCUMENT NO	

ATTACHMENT B-1

Bureau of Engineering City of Long Beach, California



AGENDA ITEM No. 1



CITY OF LONG BEACH

DEPARTMENT OF DEVELOPMENT SERVICES

333 West Ocean Blvd., 5th Floor

Long Beach, CA 90802

(562) 570-6194

FAX (562) 570-6068

April 18, 2019

CHAIR AND PLANNING COMMISSIONERS City of Long Beach California

RECOMMENDATION:

Determine that the project is within the scope of the project previously analyzed under the Long Beach Memorial Medical Center Environmental Impact Report (LBMMC EIR) filed under State Clearinghouse No. 2004081142 and Addendum to the LBMMC EIR (Addendum EIR) and warrants no further environmental review pursuant to CEQA Guidelines Section 15162; and

Approve Site Plan Review (SPR19-004) to construct an 80,000-square-foot, four-story medical office building located at 2701 Atlantic Avenue in the Midtown Specific Plan (SP-1-M) District. (District 6)

APPLICANT:

Edward Caruana

3633 Long Beach Boulevard, Suite 200

Long Beach, CA 90807 (Application No. 1902-13)

BACKGROUND

The Long Beach Memorial Medical Center (Campus) is located on a 54-acres site bounded by Spring Street to the to the north, Long Beach Boulevard to the west, Willow Street to the south, and Atlantic Avenue to the east. The Campus consists of two inpatient facilities (Long Beach Memorial Medical Center and Miller Children Hospital), six buildings providing outpatient services, and mixed-uses consisting of 15 residential buildings and 18 vacant lots.

The Long Beach Memorial Medical Center Master Plan (Master Plan) was approved for the campus in 2005. The Master Plan establishes a framework for phasing future development leading up to the year of 2020 with the goals of maintaining adequate operations consistent with State licensing requirements, providing adequate inpatient and outpatient facilities to support population growth, planning for effective utilization of the 54-acre site, identifying adequate infrastructure improvements, and developing consistent design guidelines cohesive within the campus and adjacent community.

In May 2018, a modification to the Master Plan (MOD17-015) was approved to relocate the original location of a future parking structure along 27th Street to the north end of the hospital where greater need was anticipated in addition to relocating the original location

CHAIR AND PLANNING COMMISSIONERS April 18, 2019 Page 2 of 4

of the outpatient building from the northwest corner of Atlantic Avenue and Patterson Street to the northwest corner of Atlantic Avenue and 27th Street.

As required in the Midtown Specific Plan (SP-1-M), projects exceeding 50,000-square-feet of new building area is subject to Conceptual Site Plan Review and Site Plan Review approval from the Planning Commission. The proposed 80,000-square-foot, four-story medical office building and surface parking lot although consistent with the original scope of the Master Plan and Modification request previously approved by the Site Plan Review Committee exceeds this threshold and is therefore subject to the review from this hearing body.

DISCUSSION

The Project area is located in the southern half of the campus within the block bounded by Atlantic Avenue to the east, 27th Street to the south, (Long Beach Boulevard to the west and Columbia Street to north. Adjacent uses to the site include a parking structure to the west, the hospital to the north, a medical clinic to the south, and a skilled nursing facility and tire shop to the east across Atlantic Avenue (Exhibit A- Location Map).

The Project will consist of a new 80,000-square-foot "L-shaped" medical office building for pediatric outpatient services. The first floor consists of the lobby, waiting area, pharmacy, adolescent therapy gym, developmental therapy gym, infant gym, conference rooms, exam rooms, consultant rooms, treatment rooms, clinical rooms, and other related medical office spaces. The upper floors (levels two, three, and four) will primarily consists of medical office spaces and exam rooms (Exhibit B – Project Plans).

The proposed building will be compliant with height, floor area ratio (FAR), setbacks, parking, open space, model water efficient landscape ordinance (MWELO), transportation demand management (TDM), green building design standards (Leadership in Energy and Environment Design (LEED), canopy/tree shade coverage, solar readiness, and designated areas for recyclables in accordance with the Midtown Specific Plan (SP-1-M) and the Master Plan for the campus. A detailed summary of the Project's compliance with applicable zoning and development standards are attached in Exhibit C-Zoning & Development Standards.

Upon buildout of the proposed project the Campus will have 4,063 on-site parking stalls. The required parking for the Campus inclusive of the proposed project is 4,198 parking stalls. The Midtown Specific Plan allows for parking reductions to be considered by the Site Plan Review Committee when projects incorporate various Transportation Demand Management (TDM) strategies and other proposals including but not limited to parking studies. The Project implement's a range of TDM mechanisms including a transportation information area to provide alternate modes of transportation options available to the public, preferential parking for carpool and vanpool, and bicycle parking. In addition the applicant has provided a Parking Study (study) prepared by Linscott Law and Greenspan Engineers which analyzes the Campus's current and prospective parking demands. Based upon a field study conducted over a period of three days capturing the weekday (Wednesday and Thursday) and weekend (Saturday), the report finds that the existing

CHAIR AND PLANNING COMMISSIONERS April 18, 2019 Page 3 of 4

development and proposed project together will generate a demand for only 3,480 parking stalls and will provide a parking surplus of 583 parking stalls. The Site Plan Review Committee approved the parking study on March 27, 2019 (Exhibit D- Parking Analysis). Furthermore, it is anticipated that additional parking will be provided through build out of future phases of the master plan.

The design of building will be Contemporary with aluminum windows, awnings, and entry canopy, color stained glass, glass rail balconies, metal and stucco/plaster siding with reveals, wood composite fencing along the rehabilitation and staff lounge, and concrete masonry/stone adjacent to the trash/recyclable area.

In addition to the Project's consistency with the applicable zoning and development standards of Midtown-Specific Plan (SP-1-M) which allows medical uses by right, the proposed project must also be consistent with the applicable General Plan Land Use designation. The Project is located in General Plan Land Use District No. 7 – Mixed Use District. This LUD allows for large mixed-use projects with the goal of creating vital urban activity centers blending compatible land uses which includes medical services. The Project is for a medical facility which will be consistent with the current General Plan designation in addition to the proposed General Plan designation which is intended to suitable for Regional Serving Facilities (Exhibit E - Findings).

A number of off-site improvements are required by code and addressed as conditions of approval for this project. These improvements include a street dedication on 27th Street, additional dedications for sidewalk, crosswalk and curb ramps along Atlantic Avenue, and full ADA accessibility along all project-adjacent rights-of-way (Exhibit F – Conditions of Approval).

The Site Plan Review Committee reviewed the proposed Project's design on March 27, 2019 and found it to be consistent with the intent of the Midtown Specific Plan and the Master Plan. Staff recommends that the Planning Commission determine the Project is within the scope of the project previously analyzed as part of the Long Beach Memorial Medical Center Environmental Impact Report (State Clearinghouse No. 2004081142) and Addendum EIR and warrants no further environmental review pursuant to CEQA Guidelines Section 15162 and approve a Site Plan Review for the proposed development.

PUBLIC HEARING NOTICE

A total of 387 notices of public hearing were distributed by mail on April 1, 2019, in accordance with the requirements of Chapter 21.21 of the Zoning Regulations. As of the date of preparation of this report, no comments were received.

ENVIRONMENTAL REVIEW

Pursuant to the California Environmental Quality Act (CEQA) and the State CEQA Guidelines, the Project was analyzed as part of the previously-certified Long Beach Memorial Medical Center Environmental Impact Report (State Clearinghouse No. 2004081142) and Addendum EIR. The EIR was circulated for a 30-day public review

CHAIR AND PLANNING COMMISSIONERS April 18, 2019 Page 4 of 4

period between January 27, 2005 and March 14, 2005. The City Council accepted the Program EIR and Addendum EIR on June 7, 2005.

The EIR provided mitigation measures addressing potential impacts related to aesthetics, air quality, cultural resources, geology and soils, hazards and hazardous materials, hydrology and water quality, land use and planning, noise, and public services. The mitigation measures addressed in the EIR and Addendum EIR will be required as conditions of approval for the project.

An Environmental Compliance Determination was prepared for the project determined that the Project will not result in any new significant impacts not already analyzed in the Long Beach Memorial Medical Center Environmental Impact Report (Exhibit G – Environmental Compliance Determination).

Respectfully submitted,

NICK VASUTHASAWAT PROJECT PLANNER

CHRISTOPHER KOONTZ, AICP PLANNING BUREAU MANAGER

LINDA F. TATUM, FAICP

rinda J. Jahum

DIRECTOR OF DEVELOPMENT

SERVICES

LT:CK:AO:NV

P:\Planning\PC Staff Reports (Pending)\2019\2019-04-18\2701 Atlantic Ave\Staff_Report_Rev4.docx

Attachments:

Exhibit A - Location Map

Exhibit B - Project Plans

Exhibit C – Zoning & Development Standards

Exhibit D - Parking Analysis

Exhibit E - Findings

Exhibit F - Conditions of Approval

Exhibit G – Environmental Compliance Checklist