# CITY OF LONGBEACH

# **H-11**

June 23, 2020

HONORABLE MAYOR AND CITY COUNCIL City of Long Beach California

# **RECOMMENDATION:**

Receive the supporting documentation into the record, conclude the public hearing, and find the project consistent with the previously adopted Negative Declaration ND16-19;

Declare an Ordinance amending Title 21, Zoning Regulations, of the Long Beach Municipal Code to: (1) add a definition for 'interim housing' and establish related operating standards; (2) repeal the definition of 'shelter;' (3) amend the definition of 'emergency shelter' and expand the zoning districts where emergency shelters may be permitted; (4) amend the definition of 'transitional housing' and expand the zoning districts where it may be permitted; (5) add a definition for 'safe parking,' establish the districts within which a 'safe parking site' may be permitted, and adopt operating standards; and, (6) amend the term 'social service office' to 'social service facility,' and expand the zoning designations where it is allowed, read the first time and laid over to the next regular meeting of the City Council for final reading; and,

Adopt a Resolution directing the Director of Development Services to submit the Ordinance amendments to the California Coastal Commission for a finding of conformance with the Certified Local Coastal Program. (Citywide)

# DISCUSSION

This proposed Ordinance will expand the locations where emergency shelters, interim and supportive housing, safe parking, and social services may be established within Long Beach. This Ordinance also includes operating and performance standards to protect adjacent uses and communities from any impacts from these interim housing uses. Within Long Beach, over 20,000 households are housing insecure, and an estimated 4,000 people in the city experience homelessness each year (Everyone Home, 2018). Given the recent economic downturn due to the COVID-19 pandemic, the number of individuals and families facing housing insecurity will likely increase. The reasons for housing insecurity are complex and varied and include, but are not limited to: poverty, unemployment, housing affordability, substance abuse, mental health problems, abuse, reentry from incarceration, divorce, death of a family member, and disability.

# HONORABLE MAYOR AND CITY COUNCIL June 23, 2020 Page 2 of 7

In May 2018, in recognition of this complex statewide problem and its effect on Long Beach, the Everyone Home Initiative was started by Mayor Garcia. In December 2018, the City Council received the recommendations of the Everyone Home Task Force Report (Report). The Report established goals and actions that could be taken to enhance the City's response to housing insecurity. It included implementing the housing first model and improving coordination between departments, agencies, and nonprofit partners. At the direction of the City Manager, Planning Bureau staff evaluated the City's zoning standards for the various housing types (emergency shelters, transitional housing, and supporting housing) and services necessary to assist persons who are housing insecure.

# **Everyone Home Task Force Report**

The following provides an overview of the most relevant recommendations from the Report, and State laws considered as a basis for this Zoning Code amendment.

The second of the seven goals within the Report is to increase housing access. The following identifies the recommendations most relevant to this zone code amendment:

- 1. Establish more geographically equitable distribution of lower-income housing units and supportive services across the City (*Recommendation Long-Term 2f*); and,
- 2. Increase low barrier emergency shelter beds and increase accessibility for populations that currently have limited shelter options, which includes couples, parents with children, and people with pets so they can remain together, transition-aged youth, older adults, re-entry population, people with multiple diagnoses, particularly those with mental illness co-occurring with physical or substance use, individuals experiencing homelessness who do not meet requirements of current sheltering options or have other barriers to shelter (*Recommendation Long-Term 2g*).

There are additional land use recommendations within the Report that are being processed as separate Zoning Code amendments, including the adoption of an inclusionary housing ordinance and zoning provisions that allow for the conversion of motels into supportive housing uses.

# State Housing Law

Many State laws have been adopted to address the housing and homelessness crisis. The following is an overview of those laws most relevant to this Zoning Code amendment that addresses emergency shelters, transitional housing, and supportive housing uses:

1. **Senate Bill 2**. Adopted in 2007, revised the Housing Element to require that transitional and supportive housing be permitted in a residential use, subject only to restrictions that apply to other dwellings of the same type in the same zone. Requires the City to have sufficient areas zoned to allow shelters by-right. The area must be sufficient to meet the City's "unmet need" for shelter beds and have suitable sites with a realistic possibility for development.

- 2. **Assembly Bill 2162.** Adopted in 2019, requires by-right review of supportive housing on properties where multi-family and mixed uses are permitted, if the proposed housing meets specified criteria. It also requires local jurisdictions to streamline the approval process for certain qualifying projects, thereby removing the requirement for analysis under the California Environmental Quality Act (CEQA) and removing the requirement for a discretionary use permit, such as a Conditional Use Permit (CUP).
- 3. **Assembly Bill 101**. Adopted in 2019, requires by-right, a streamlined review of shelters in nonresidential zones that permit multifamily housing, if the shelter meets certain criteria. It also creates incentives, in the way of grants, for jurisdictions that follow State Housing Element Law and establishes penalties for jurisdictions that are not compliant.

On April 16, 2020, the Planning Commission held a public hearing on the proposed Zoning Code amendment pertaining to interim housing and related uses. The Planning Commission received a staff presentation, took public testimony, closed the public hearing, and recommended that the City Council approve the Zoning Code amendments proposed (Attachment A – Redline Zone Code Changes). The Planning Commission found that the proposed amendments align with the General Plan, including the following policies (Attachment B - Findings):

- Land Use Element Policy 13-1: Promote an equitable distribution of housing types for all income and various cultural groups throughout the City; avoid creating concentrations of below-market-rate housing in underserved and low-income neighborhoods.
- Housing Element Policy 2.3: Support provision of housing to address the needs of the disabled (including persons with developmental disabilities), the mentally ill, persons with substance problems, persons with HIV/AIDS, veterans, and other groups needing transitional and supportive housing.
- Housing Element Goal 7: Ensure fair and equal housing opportunity.

The purpose of the proposed Zoning Code amendments is to ensure that the City's development regulations align with State law and support the City's housing goals and policies. The City's land use regulations (Zoning Code) can play an important supporting role in its efforts to address housing insecurity. Overall, the proposed changes would reduce zoning barriers to the development of emergency shelters, supportive housing, transitional housing, and supportive services by: (1) refining the definitions of existing uses to promote flexibility; (2) expanding the types of land uses included in the code; (3) expanding the zoning designations where housing types serving the housing insecure are permitted; and, (4) streamlining the review process. The following provides a brief discussion of the proposed amendments by use:

# Interim Housing

The proposed code amendment creates a new umbrella term, 'Interim Housing,' that encompasses a range of temporary housing including, but not limited to, emergency shelters, transitional housing, bridge housing, and supportive services. Along with this new definition,

# HONORABLE MAYOR AND CITY COUNCIL June 23, 2020 Page 4 of 7

new operational standards are proposed and include coordinated assessment, establishing a scope of services, provision of appropriate on-site management, flexible off-street parking, adherence to noise ordinance, and an appropriate level of security.

# Emergency Shelter and Shelter

The proposed code amendment repeals the term, 'shelter.' The Zoning Code currently includes two terms, 'emergency shelter' and 'shelter', which describe the same use for the temporary housing of people but define the use differently. The updated definition of 'emergency shelter' will merge the relevant parts of each use and expand it to ensure that the provision of kitchen facilities is not prohibited.

The Zoning Code currently permits emergency shelters by-right within two zoning districts (Subarea D of PD-25 and the IP Zone) and as an accessory use to places of religious worship regardless of the zoning designation. Given the complexity of development, compounded by the limited funding sources available for agencies and nonprofits to develop shelters, expanded zoning opportunities are necessary to support the identified need for 500 shelter beds in Long Beach and for consistency with State law. In addition, the existing zoning only permits these uses on the southwest side of the city, largely in industrial areas. The proposed amendment expands the zoning designations within which an emergency shelter can be permitted by-right to include the Regional Highway Commercial (CHW) zoning district as well the Light Industrial (IL) and Medium Industrial (IM) zoning districts. In addition, the amendment creates new opportunities allowing emergency shelters to be permitted with a CUP within the following zoning districts: (1) Multi-family Residential (R-4-H, R-4-N, R-4-R, and R-4-U); (2) Commercial (CNR, CCR, CCN); and, 3) Institutional (I). The proposed amendment also permits emergency shelters in the General Industrial District (IG) zone with an Administrative Use Permit (AUP).

# Safe Parking Sites

The proposed amendment adds a definition for a 'safe parking' use and designates certain zoning districts where it would be permitted. Many persons who own a vehicle and experience housing insecurity turn to living in their vehicle as shelter. A Safe Parking Site would offer a safe and secure place for individuals or families to sleep in their vehicles within designated parking lots outside of the public right-of-way. The establishment of this use would help protect public health and safety, connect individuals and families with services, and limit impacts on established residential neighborhoods. The proposed zoning changes would allow safe parking by-right as an accessory to places of religious worship in all zoning districts and as a primary use in the IL and IM zoning districts. The use may also be allowed with the approval of an AUP in specific Commercial (CNR, CCN and CHW) and General Industrical (IG) zoning districts. Finally, it may be permitted in the Institutional (I) zoning district with a CUP.

Regardless of whether the zoning district allows 'safe parking' by-right or subject to the approval of an entitlement (AUP or CUP), a set of 11 operational standards are proposed to ensure these sites are operated in a manner that maintains public health and safety, including

# HONORABLE MAYOR AND CITY COUNCIL June 23, 2020 Page 5 of 7

prescreening of participants through case management, minimum vehicle standards, vehicle capacity requirements, hours of operation limiting the use to a 12-hour window, requirement for minimum sanitation facilities, onsite security, spacing between vehicles, and perimeter screening.

# Transitional Housing

The proposed code amendment makes traditional housing more flexible in regards to length of stay and service populations. Current transitional housing provides temporary housing (generally between 6-24 months) for individuals and families until a permanent housing can be arranged. State law mandates that the use be permitted by-right in all zones where residential uses are permitted and the zoning ordinance is consistent in this matter. The proposed expanded definition of transitional housing supports the varied and complex needs of persons experiencing housing insecurity and has a negligible impact in the character and intensity of the land use. The proposed amendment expands the opportunity for these uses to be allowed by CUP in certain commercial zoning districts (CCP, CCR, CCN, and CHW) and by AUP within the Industrial zoning districts (IL, IM, and IG).

# Supportive Housing

The proposed amendment changes the term, 'supportive housing,' to be less rigid by broadening the service population covered by the definition. Reasons for housing insecurity are varied. Some of the reasons are intermittent causes while other reasons can be lifelong conditions requiring ongoing support to maintain housing. This change has minimal impact to the character and intensity of the land use and is consistent with how it has been applied in recent projects. State law already mandates supportive housing be permitted by-right in all zones where residential uses are permitted and the City's zoning complies. The Planning Commission recommended expanding the opportunity for these uses to be allowed by-right within the commercial zoning districts (CNR, CCR, and CCN) and by AUP within certain industrial zoning districts (IL, IM, and IG).

# Social Service Facility

The proposed amendment changes the term, 'social service office' to 'social service facility.' This expands the range of services that may be provided to include a broader range of services that meet the needs of persons and families who are housing insecure. The current term is limited to providing group counseling and incorporates an allowance for food distribution within the commercial land use table. The proposed amendment includes showers, property storage, job counseling, mail services, animal care services, and child care, in addition to group counseling services. The change in definition will be accompanied with changes to expand and streamline the opportunities where the use may be permitted. Social service facility without food distribution would be allowed by-right in the CCN zoning district, and with an AUP in the CNP and CNR zoning districts. Social service facility with food distribution requires the approval

### HONORABLE MAYOR AND CITY COUNCIL June 23, 2020 Page 6 of 7

of a CUP in the CNR and CCN zoning districts. These changes will increase the opportunity for services to be located closer to where persons experiencing housing insecurity are located.

# Summary of Public Outreach

Input for the proposed updates included outreach to both community stakeholders and to members of the public. City staff held an external Stakeholders Focus Group on October 28, 2019, to discuss proposed updates and receive input from affordable housing developers, public education agencies, social service providers, and advocates. These organizations are experienced in providing an array of social services and affordable housing opportunities. Attendees included representatives of Long Beach City College, California State University Long Beach, Mental Health America – Los Angeles, St. Francis Center, Long Beach Rescue Mission, Habitat for Humanity, LINC Housing, and Century Housing.

In addition, City staff held two open houses to engage the community and solicit their input. On January 28, 2020, an open house was held at the Long Beach Multi-Service Center to provide opportunity for input as well as showcase an existing facility that has been serving the homeless community for 20 years. A second open house was hosted at the centrally located Mark Twain Branch Library on January 30, 2020. Copies of the public outreach materials are included (Attachment C - Public Outreach Materials).

# Public Notice and Environmental Compliance

Notice of this public hearing was published in the Long Beach Press-Telegram on June 1, 2020, in accordance with the provision of the Long Beach Municipal Code. Additionally, notices were sent to the California Coastal Commission, interested parties, and stakeholders. Public notice was not provided by posting at public places due to the COVID-19 pandemic. However, additional notice was provided by posting the notice to the City's Department website and also sent via the City's LinkLB system to those who subscribe to LinkLB. No public comments were received on this matter as of the date of this report.

In accordance with the Guidelines for Implementation of the California Environmental Quality Act (CEQA), Negative Declaration 16-19 was prepared for the Omnibus Zoning Code Amendments (Round 3) as well as the Zoning Code amendments related to interim housing and related uses. The Negative Declaration was made available for a 30-day public review and comment period that began on January 2, 2020 and ended on February 3, 2020. No comments were received. The proposed amendments are consistent with the Negative Declaration that was accepted by the City Council at its May 12, 2020 hearing when it considered the Omnibus Zoning Code Amendments (Attachment D - Negative Declaration ND16-19).

This matter was reviewed by Assistant City Attorney Michael J. Mais on June 1, 2020 and by Revenue Management Officer Geraldine Alejo on May 29, 2020.

HONORABLE MAYOR AND CITY COUNCIL June 23, 2020 Page 7 of 7

#### TIMING CONSIDERATIONS

City Council action is requested on June 23, 2020. Pursuant to Section 21.25.103 of the Zoning Code, this request must be presented to the City Council within 60 days of the Planning Commission hearing, which took place on April 16, 2020. Due to the COVID-19 pandemic, the June 16, 2020 public hearing date was the first available opportunity for the item to be reviewed by the City Council.

#### FISCAL IMPACT

There is no fiscal impact associated with this recommendation. This recommendation has no staffing impact beyond the budgeted scope of duties and is consistent with existing City Council priorities.

SUGGESTED ACTION:

Approve recommendation.

Respectfully submitted,

Sunda J. Jahrm

LINDA F. TATUM, FAICP DIRECTOR OF DEVELOPMENT SERVICES

ATTACHMENTS: CITY COUNCIL ORDINANCE CITY COUNCIL RESOLUTION ATTACHMENT A – ZONING CODE TEXT CHANGES ATTACHMENT B – FINDINGS ATTACHMENT C – PUBLIC OUTREACH MATERIALS ATTACHMENT D – NEGATIVE DECLARATION ND 16-19

**APPROVED**:

THOMAS B. MODICA CITY MANAGER

	1	ORDINANCE NO.
	2	
	3	AN ORDINANCE OF THE CITY COUNCIL OF THE
	4	CITY OF LONG BEACH AMENDING THE LONG BEACH
	5	MUNICIPAL CODE BY AMENDING SECTIONS 21.15.966,
	6	21.15.2290, 21.15.2795, 21.15.2810, 21.15.2985, 21.15.3095,
	7	TABLE 31-1, TABLE 32-1, TABLE 33-2, AND TABLE 34-1;
	8	BY ADDING SECTIONS 21.15.1475, 21.15.2382, 21.15.2793,
	9	21.45.153, 21.45.163, 21.51.278, 21.52.238, AND
	10	21.52.269.1; AND BY REPEALING SECTION 21.15.2475,
	11	ALL RELATING TO INTERIM HOUSING
RNEY brney Floor	12	
/ ATTORNE' City Attorney ard, 9th Flooi 4 90802	13	The City Council of the City of Long Beach ordains as follows:
N, City N, City IN, City Ilevaro CA 9	14	
E OF THE ( RLES PARK . Ocean Bou -ong Beach.	15	Section 1. Section 21.15.966 of the Long Beach Municipal Code is
CE OF RLES V. Oce Lond F	16	amended to read as follows:
OFFICE CHARL 411 W. ( Lo	17	21.15.966 Emergency shelter.
	18	"Emergency shelter" means a dwelling area, provided on a short-term
	19	basis for the temporary housing of persons who are homeless, and where
	20	on-site supervision is provided whenever such shelter is occupied. An
	21	emergency shelter is an acceptable accessory use only when provided
	22	within an existing institutional building on a shared-use basis. A shared use
	23	exists when the sheltering of families or individuals in need of sanctuary is
	24	incidental to the primary institutional use for which the building is designed
	25	and intended.
	26	
	27	Section 2. Section 21.15.2290 of the Long Beach Municipal Code is
	28	amended to read as follows:

21.15.2290 Residential care facility.

"Residential care facility" means any family home, group care facility or similar facility as determined by the Director of the State Department of Social Services. A residential care facility provides twenty-four (24) hour non-medical services, supervision or assistance essential for sustaining the activities of daily living or for the protection of the individual. Residential care facility includes board and care facilities, halfway houses, housing for wards of the juvenile court and the like.

Section 3. Section 21.15.2795 of the Long Beach Municipal Code is amended to read as follows:

21.15.2795 Social service office.

"Social service office." See "Social service facility."

Section 4. Section 21.15.2810 of the Long Beach Municipal Code is amended to read as follows:

21.15.2810 Special group residence.

"Special group residence" includes, but is not limited to, fraternity and sorority houses, college dormitories, residential care facilities, convalescent hospitals, senior citizen housing, housing for persons with disabilities, halfway houses, communal housing, and military barracks. Special group residence does not include group homes or parsonages as defined by this Code.

25 Section 5. Section 21.15.2985 of the Long Beach Municipal Code is 26 amended to read as follows:

21.15.2985 Supportive housing.

"Supportive housing" is housing with no limit on length of stay that is

OFFICE OF THE CITY ATTORNEY CHARLES PARKIN, City Attorney 411 W. Ocean Boulevard, 9th Floor Long Beach. CA 90802 1

2

3

4

5

6

7

8

9

10

11

12

13

14

15

16

17

18

19

20

21

22

23

24

27

28

linked to an onsite or offsite service that assists the supportive housing resident in retaining the housing, improving their health status, or maximizing their ability to live and, when possible, work in the community. Supportive housing residents may include target populations including persons with low incomes, persons with disabilities, adults, emancipated minors, families with children, elderly persons, young adults aging out of the foster care system, individuals exiting from institutional settings, veterans, or homeless people.

Section 6. Section 21.15.3095 of the Long Beach Municipal Code is 10 amended to read as follows:

21.15.3095 Transitional housing.

"Transitional housing" means temporary housing linked to supportive services that is offered, usually less than 24 months, to facilitate movement to permanent housing for persons with low incomes who may have one or more disabilities, and may include, among other populations, adults, emancipated minors, families with children, elderly persons, young adults aging out of the foster care system, individuals exiting from institutional settings, veterans, or homeless people. Transitional housing is an acceptable accessory use only when provided within an existing transitional building on a shared-use basis. A shared use exists when the sheltering of families or individuals in need of sanctuary is incidental to the primary institutional use for which the building is designed and intended.

1

2

3

4

5

6

7

8

9

11

12

13

14

15

16

17

18

19

20

21

22

23

24

25

26

27

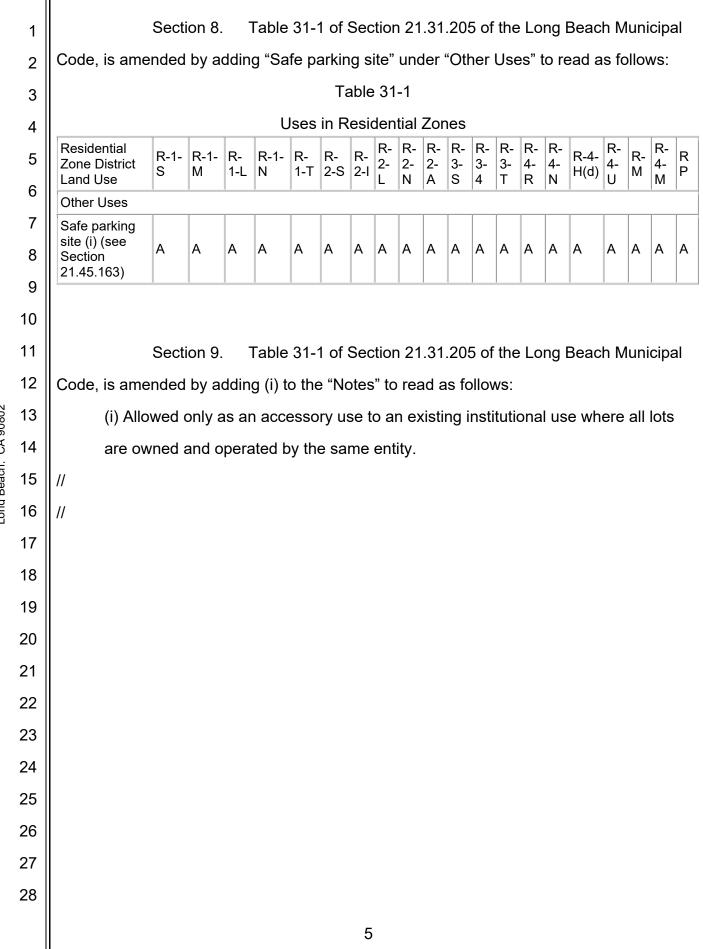
28

 $\parallel$ 

 $\parallel$ 

	1		Secti	ion 7		Table	31-1	1 of 3	Sec	tior	121 ר	.31	.20	5 of	the	e Lo	ng	Beac	h N	luni	cipa	al
	2	Code, "Specia	al gro	oup re	eside	ence,"	"Tra	ansit	iona	al h	ous	sing	," ai	nd "	Em	erg	enc	y she	elter	-," u	nde	er
	3	"Residential l	Jses"	is ar	neno	ded to	o rea	d as	fol	low	s:											
	4							Ta	able	931	-1											
	5					U	lses	in R	esi	den	tial	Zor	nes									
	6	Residential Zone District	R-1-	R-1-		R-1-		R-	R-	R- 2-	R- 2-	R- 2-	R- 3-	R- 3-	R- 3-	R- 4-	R- 4-	R-4-	R- 4-	R-	R- 4-	R
	7	Land Use	S	М	1-L	N	1-T	2-S	2-I	L	N	A	S	4	T	R	N	H(d)	U	M	M	P
	8	Residential Use Special group	es																			
	9	residence (fraternity and																				
	10	sorority house, college																				
	11	dormitories, residential																				
	12	care facility, convalescent																				
02	12	hospitals, senior citizen																				
CA 90802		housing, housing for	N	N	N	N	N	N	N	N	N	N	N	N	N	С	С	С	С	N	N	N
	14	persons with disabilities,																				
Long Beach.	15	halfway houses,																				
Lon	16	communal housing, and																				
	17	military barracks) (see																				
	18	Section 21.52.271)																				
	19	Transitional																				
	20	Housing (e), (f) (see	Y	Y	Y	Y	Y	Y	Y	Y	Y	Y	Y	Y	Y	Y	Y	Y	Y	Y	Y	Y
	21	Section 21.45.153)																				
	22	Supportive Housing (e),	Y	Y	Y	Y	Y	Y	Y	Y	Y	Y	Y	Y	Y	Y	Y	Y	Y	Y	Y	Y
	23	(f)	<u> </u>	<u> </u>	<u> </u>	<u> </u>	•	<u> </u>														
	24	Emergency Shelter (see	N	N	N	N	N	N	N	N	N	N	N	N	N	N	с	с	с	N	N	N
	25	Section 21.45.132)																				
	26																					
	27	//																				
	28	//																				
									4													

01144299.docx; MJM:KJM A20-00903 5/28/20



3					Table	32-1					
4	Uses In All Other Commercial Zoning Districts										
5		Neigh	nborho	od	Comr	Community			Regional Other		
		CNP	CNA	CNR	CCA	CCP	CCR	CCN	CHW	CS	
	Residential Uses	. –									
′     -	Artist studio with residence	AP	AP	AP	AP	AP	AP	AP	AP	N	
8 II –	Caretaker residence	AP	AP	AP	AP	AP	AP	AP	AP	AP	
	Group home (care of 6 or less)	Ν	Ν	Y	N	N	Y	Y	Y	Y	
	Live-Work Units	Y	Y	Y	Y	Y	Y	Y	Y	N	See Section 21.52.240.5.
	Residential care facility (care of 7 or more)	N	N	N	N	N	С	С	N	N	
$\sim$ $\sim$	Residential historic landmark building	*	*	*	*	*	*	*	*	*	See Section 21.52.265.5 for permitted uses and special conditions.
- 11	Senior and/or disabled housing	N	N	N	N	N	С	С	N	N	
	Single-family or multifamily residential	N	N	Y	N	N	Y	Y	N	N	See Table 33-2 for permitted densities.
8 ( 9 0 0 1 1 6	Special group residence (fraternity and sorority houses, college dormitories, residential care facility convalescent hospitals, senior housing, housing for persons with disabilities, halfway houses, communal housing and military barracks)	N	N	N	N	N	С	С	С	N	
1	Supportive housing	N	N	Y	N	N	Y	Y	N	N	
3    - 4    <sup>-1</sup>	Transitional housing	N	N	N	N	с	с	с	С	N	See Section 21.45.153.
5											
6 //	1										
7    //	/										
8											

1	Section 11. Table 32-1 of Section 21.32.130, under "Temporary Lodging,"										
2	of the Long Beach M										Jonal y 20099,
	Table 32-1										
3	Uses In All Other Commercial Zoning Districts										
4			nborho			nunity			Regional		
5				1			CCR	CCN	-	CS	
6	Temporary Lodging	1	1	1	1	1	1	1	1	1	1
7	Bed and breakfast inn	AP	AP	AP	AP	AP	AP	AP	AP	N	
8	Emergency Shelters	N	N	С	N	N	С	С	Y	N	See Section 21.45.132
9	Hotel	Ν	N	N	С	С	С	С	С	N	
10	Inn	N	N	N	AP	AP	AP	AP	N	N	
11	Motel	N	N	N	N	N	N	N	С	N	
12 13	Section								·		ic and Semi-
	Section Public Institutional," follows:				ch Mu		al Co		·		
13 14 15	Public Institutional,"	of the	e Long	g Bea	ch Mu Ta	unicip Ible 3	al Co 2-1	de is a	·	l with t	
13 14 15 16 17	Public Institutional,"	of the Use	e Long es In <i>A</i> hborho	g Bear	ch Mu Ta ner Co Comr	unicip Ible 3 omme nunity	al Co 2-1 ercial 2	de is a	amendec g District Regional	l with t s	
13 14 15 16 17 18	Public Institutional," follows:	of the Use Neig CNP	e Long es In A hborho	g Bea	ch Mu Ta ner Co Comr	unicip Ible 3 omme nunity	al Co 2-1 ercial 2	de is a	amendec g District Regional	l with t s	
13 14 15 16 17	Public Institutional,"	of the Use Neig CNP	e Long es In A hborho	g Bear	ch Mu Ta ner Co Comr	unicip Ible 3 omme nunity	al Co 2-1 ercial 2	de is a	amendec g District Regional	l with t s Other	o read as
13 14 15 16 17 18 19 20	Public Institutional," follows:	of the Use Neig CNP	e Long es In A hborho	g Bear	ch Mu Ta ner Co Comr	unicip Ible 3 omme nunity	al Co 2-1 ercial 2	de is a	amendec g District Regional	l with t s Other	See Section 21.45.163. Allowed only as an
13 14 15 16 17 18 19	Public Institutional," follows:	of the Use Neig CNP	e Long es In A hborho	g Bear	ch Mu Ta ner Co Comr	unicip Ible 3 omme nunity	al Co 2-1 ercial 2	de is a	g District Regional CHW	l with t s Other	See Section 21.45.163. Allowed only as an accessory use to an existing institutional use
<ol> <li>13</li> <li>14</li> <li>15</li> <li>16</li> <li>17</li> <li>18</li> <li>19</li> <li>20</li> <li>21</li> <li>22</li> <li>23</li> </ol>	Public Institutional," follows:	of the Use Neig CNP Institu	e Long es In A hborho CNA tional	g Bear All Oth ood CNR	ch Mu Ta ner Co Comr CCA	unicip ble 3 omme nunity CCP	al Co 2-1 ercial 2 CCR	de is a Zonin	g District Regional CHW	I with I s Other CS	See Section 21.45.163. Allowed only as an accessory use to an existing
<ol> <li>13</li> <li>14</li> <li>15</li> <li>16</li> <li>17</li> <li>18</li> <li>19</li> <li>20</li> <li>21</li> <li>22</li> </ol>	Public Institutional," follows:	of the Use Neig CNP Institu	e Long es In A hborho CNA tional	g Bear All Oth ood CNR	ch Mu Ta ner Co Comr CCA	unicip ble 3 omme nunity CCP	al Co 2-1 ercial 2 CCR	de is a Zonin	g District Regional CHW	I with I s Other CS	See Section 21.45.163. Allowed only as an accessory use to an existing institutional use where all lots are owned or operated

	1	Section 13. Table	33-	2 of	f Sect	ion 21.33	.080, under "Professional Office
	2	and Institutional Uses," of the Lor	ng E	Bead	ch Mu	nicipal Co	ode is amended to read as follows:
	4	L	lses	s In	Indus	trial Distri	cts
	5	Use	IL	IM	IG	IP	*Notes and Exceptions
			V				a. Prohibited in all industrial districts:
	6 7	9. Professional Office and Institutional Uses	Y	AP	AP	See Item 10 in this table.	6099 (Functions related to depository banking, not elsewhere classified)
	8	(SIC codes 60, 61, 62, 63, 64, 65, 66, 73 [except 7353 and 7359], 861,					9223 (Correctional Institutions)
	9	862, 863, 864, 878* Division J (Public Administration))					8744 (Jails, privately operated- correctional facilities, adult privately
	10						operated), except a "Community Correctional Re-entry Center," as
	11						defined in Section 21.15.602, may be permitted in the IL, IM and IG zone
	12						districts pursuant to a conditional use
Z	13						<ul><li>permit as set forth in Chapter 21.52.</li><li>b. Offices are intended to serve nearby</li></ul>
CA 90802							industries and employees.
ond beach. U	14 15						c. Emergency shelters (8322) shall be subject to the special development standards specified in Section 21.45.132.
LON	16 17						d. Adult-Use Cannabis Businesses subject to Chapter 5.92.
	18 19						e. Drive-through facilities in all Industrial Districts require a conditional use permit. Special standards apply (see Section 21.45.130).
	20	9.1 Emergency shelters (SIC code 8322*)	Y	Y	AP	Y	Special standards apply (see Section 21.45.132).
	21	9.3 Safe parking site	Y	Y	AP/A	A	Allowed only as an accessory use to an existing institutional use where al lots
	22						are owned and operated by the same
	23						entity. Special standards apply (see Section 21.45.163).
	24	9.4 Supportive housing	AP	AP	AP	Ν	
	25	9.4 Transitional housing	AP	AP	AP	N	Special standards apply (see Section 21.45.153).
	26						
	27	//					
	28	11					
					8		

	Section 14. Table 34-1 of Chapter 21.34 of the Long Beach	h Munici
Code is	amended to read as follows:	
	Table 34-1	
	Uses in the Institutional District	
	Use	District
1.	Adult-Use Cannabis Businesses (all subcategories)	N
2.	Arboretum, botanical gardens or nurseries	Y
3.	Cafeterias and restaurants	A
4.	Caretaker's residence	AP
5.	Carnival, fiesta, or similar exhibition or celebration	Т
6.	Cemeteries (Crematorium as accessory)	С
7.	Churches	Y
8.	Colleges, universities and vocational training centers	Y
9.	Commercial uses (as principal use)	N
10.	Construction trailer	Т
11.	Convention and exhibition centers	Y
12.	Country clubs (with golf course)	Y
13.	Cultural centers	Y
14.	Daycare/preschool	Y
15.	Emergency shelters (see Section 21.45.132)	С
16.	Fire stations	Y
17.	Government offices	Y
18.	Hall rental	С
19.	Disabled and senior citizen housing	С
20.	Historical landmarks, memorials and monuments	Y
21.	Hospitals, medical centers, medical office complexes, convalescent hospitals	Y
22.	Interim storage of vehicles and service yard (2 years)	С
23.	Libraries	Y
24.	Manufacturing	N
25.	Marinas	Y
26.	Off-premises signs	N
27.	Outdoor sales events (see Section 21.52.256)	С
28.	Museums	Y
29.	Parking (commercial)	С
30.	Parking (courtesy)	A
31.	Pistol or rifle range	С
32.	Police station	Y

1	33.	Police training academy	С		
2	34.	Recreational facility	A		
	35.	Residential - single-family	Y		
3	36.	Residential - multiple-family	N		
4	37.	Safe parking site (see Section 21.45.163)	C/A		
5	38.   Sale of alcoholic beverage   C				
6	39.	Schools (public or private, excluding vocational schools)	Y		
6	40.	Schools (vocational)	N		
7	41.	Social service office of nonprofit organization	Y		
8	42.	Special group residence (communal, board and care, etc.)	C		
0	43.	Stadium	C		
9	44.	Trailer used for office or night-watchman's quarters	T		
10	45.	Unattended donation box	A		
11	46.	Windows talks	Y		
12	47.	Wireless telecommunications facilities (see Chapter 21.56)	C		
14 15 16 17	C = 0 A = F T = F	Not permitted Conditional use permit required. Refer to Chapter 21.52. Permitted as an accessory use. Special conditions may apply. Refer to Cha Permitted as a temporary use subject to the requirements of Chapter 21.53 Permitted with an administrative use permit.			
18		Section 15. The Long Beach Municipal Code is amend	led by adding		
19	Section	21.15.1475 to read as follows:			
20	2	1.15.1475 Interim housing.			
21		"Interim housing" means any facility or site used or inter	ided to be		
22	ι	used as a place where sleeping or rooming accommodations a	re furnished		
23	c	on a temporary basis to persons who lack permanent housing.	Interim		
24	ŕ	ousing facility includes, but is not limited to, emergency shelte	ers,		
25	t	ransitional housing, and bridge housing. Interim Housing uses	may include		
26	a	ccessory uses such as ancillary offices, personal storage, or	amenities for		
27	۲ ا	pets.			
28	//				
		10			

Section 16. The Long Beach Municipal Code is amended by adding Section 21.15.2382 to read as follows: 2

21.15.2382 Safe parking site.

"Safe parking site" means a parking program, operated on property located outside of the public right-of-way and managed by an institutional organization or nonprofit provider that provides individuals and families with vehicles a safe place to park and sleep overnight while working towards a transition to permanent housing.

Section 17. The Long Beach Municipal Code is amended by adding 10 Section 21.15.2793 to read as follows: 11

21.15.2793 Social service facility.

"Social service facility" is defined as a facility maintained and used as a place of business conducted by persons or entities engaged in offering services such as on-site group counseling, treatment or recovery programs, shower and/or storage facilities, and food distribution including meal services, but wherein no overnight care for patients or clients is given. For the purpose of this definition, "group" means eight (8) or more persons. Professional care providers that do not engage in on-site group counseling, treatment or recovery programs (e.g., MFC, MFCC, MSW, Psychiatric Nurse, Psychologist, or Psychiatrist) are considered professional offices.

Section 18. The Long Beach Municipal Code is amended by adding 23 Section 21.45.153 to read as follows: 24

> 21.45.153 Interim housing.

The following standards shall apply to Interim housing as defined in 26 Chapter 21.15 (Definitions) of this Title: 27

> Α. Types of Interim Housing. Interim housing facilities include,

OFFICE OF THE CITY ATTORNEY CHARLES PARKIN, City Attorney 411 W. Ocean Boulevard, 9th Floor Long Beach. CA 90802

1

3

4

5

6

7

8

9

12

13

14

15

16

17

18

19

20

21

22

25

28

1

2

3

4

5

6

7

8

9

10

11

12

13

14

15

16

17

18

19

20

21

22

23

24

25

26

27

28

but are not limited to, bridge housing, crisis housing, recuperative care housing, stabilization housing, recovery bridge housing, and emergency shelters.

B. Coordinated Assessment. A coordinated assessment system should be utilized to increase the efficiency of assisting individuals entering an interim housing facility find the appropriate resources and level of assistance. This will help create a consistent approach to access and deliver services for system components that include, but are not limited to, access centers, bridge housing, crisis housing, homeless prevention, housing location, housing navigation, outreach, permanent supportive housing, rapid re-housing and transitional housing.

C. Scope of Service. A scope of service shall be outlined for the proposed interim housing use. Supportive services found to be necessary should be provided on-site or clients shall be provided transportation options as needed. The interim housing facility shall accommodate the needs of the proposed residents, including but not limited to, adequate meal capabilities, sanitation facilities, linen and bedding, storage areas for personal belongings, pet accommodation or placement, and any other item or amenity deemed necessary for residents.

D. On-Site Management. Interim housing case management should be demonstrated at the appropriate level of provider-to-client ratio.
On-site management may be present at all times during the operation of the facility.

E. Accessibility. Interim housing shall be located in an accessible location within one-half (1/2) mile of a transit site.

F. Parking. Off-street parking requirements shall be based on the applicability to the interim housing use. At a minimum, off-street parking using Chapter 21.41 shall be provided based on the square footage of office space, or based on the number of on-site staff, whichever is greater. In addition, one (1) loading space shall be provided for each twenty-five (25) beds of a facility.

G. Neighborhood Compatibility. All programming shall take place on site, and not permit any queueing or loitering adjacent or abutting the site. The operator shall keep the abutting area, including the public right-of-way free of litter and debris. Interim housing facilities shall adhere to the standards of the City's Noise Ordinance, Chapter 8.80 of the Municipal Code.

H. Security. An appropriate level of security shall be provided at the interim housing facility. The number of trained staff responsible for security shall be based on the number of beds provided at the facility. This may include, but is not limited to, the use of security personnel, video cameras, fencing, restricted access points and security

I. Lighting and other measures to the satisfaction of the Police Chief and Director of Development Services.

18Section 19. The Long Beach Municipal Code is amended by adding19Section 21.45.163 to read as follows:

21.45.163 Safe parking site.

The following standards shall apply to a Safe parking site as defined in Chapter 21.15 (Definitions) of this Title:

A. Administrative Land Use Review. The proposed Safe
 Parking Site shall be reviewed for compliance with required operating conditions.

B. Case Management. All participants in the Safe Parking
 Program shall be pre-screened by the operator. Identified service needs
 and case management shall be provided by the program operator with the

OFFICE OF THE CITY ATTORNEY CHARLES PARKIN, City Attorney 411 W. Ocean Boulevard, 9th Floor Long Beach. CA 90802 1

2

3

4

5

6

7

8

9

10

11

12

13

14

15

16

17

20

21

22

23

24

25

intent of providing resources to assist participants into other available programs and/or housing.

C. Automobiles. All vehicles utilizing the Safe Parking Site mustbe in working order and not leaking oil or other hazardous materials.Vehicle operators must have valid motor vehicle insurance, driver's licenseand current vehicle registration.

D. Capacity. A maximum number of vehicles allowed in the Safe Parking Program shall be determined by the size and location of the Safe Parking Site. Recreational vehicles (RVs) are not allowed unless the parking lot is designed to accommodate oversized vehicles.

E. Hours of Operation. The recommended Safe parking site hours will be a designated twelve (12)-hour window of time, such as 6:30 p.m. to 6:30 a.m. All vehicles must leave the Safe parking site during nonprogram hours.

F. Sanitation Facilities. Restroom facilities, including hand washing facilities, will be provided on-site or immediately adjacent to the safe parking lot facility. The number of sanitation facilities required will be determined based on the number of Safe parking participants, but a minimum of at least two (2) facilities shall be provided at each Safe parking site. Adequate trash disposal facilities shall also be provided on-site. If recreational vehicles (RVs) are allowed as part of the Safe Parking Program, appropriate waste disposal facilities shall be provided for such vehicles. No disposal of graywater/blackwater is permitted by participants on or around the site.

G. Security. Adequate on-site security (twelve (12)-hours per day) shall be provided during hours of Safe Parking Site operations.

H. Noise. The Safe Parking Site shall adhere to the standards of the City's Noise Ordinance, Chapter 8.80 of the Municipal Code.

1

2

3

4

5

6

7

8

9

10

11

12

13

14

15

16

17

18

19

20

21

22

23

24

25

26

27

28

14

Excessive noise, including noise from vehicles, radios, portable devices, 1 etc. shall be prohibited. 2 Ι. Lighting. The parking lot shall have a level of illumination that 3 is adequate to provide visibility for security purposes. 4 J. Spacing. Adequate spacing between parked vehicles shall 5 be provided for privacy. Options include a minimum distance of nine (9)-6 feet between cars, an operational system where parked cars are offset 7 from one another, or a privacy-type screen between vehicles is utilized. 8 K. Screening. The Safe parking site shall have durable and 9 attractive screening of the parking lot for privacy and security as deemed 10 necessary. 11 12 Section 20. The Long Beach Municipal Code is amended by adding 13 Section 21.51.278 to read as follows: 14 21.51.278 Safe parking site. 15 See Special Development Standards 21.45.163 for Safe Parking 16 Sites. 17 18 Section 21. The Long Beach Municipal Code is amended by adding 19 Section 21.52.238 to read as follows: 20 21.52.238 Interim housing. 21 See Special Development Standards 21.45.153 for Interim housing. 22 23 Section 22. The Long Beach Municipal Code is amended by adding 24 Section 21.52.269.1 to read as follows: 25 21.52.269.1 Safe parking site. 26 See Special Development Standards 21.45.163 for Safe parking site. 27 28  $\parallel$ 15

1	Section 23. The Long Beach Municipal Code is amended by repealing								
2	Section 21.15.2475.								
3									
4	Section 24. The City Clerk shall certify to the passage of this ordinance by								
5	the City Council and cause it to be posted in three (3) conspicuous places in the City of								
6	Long Beach, and it shall take effect on the thirty-first (31st) day after it is approved by the								
7	Mayor.								
8	I hereby certify that the foregoing ordinance was adopted by the City								
9	Council of the City of Long Beach at its meeting of, 20, by the								
10	following vote:								
11	Ayes: Councilmembers:								
12									
13									
14									
15	Noes: Councilmembers:								
16									
17	Absent: Councilmembers:								
18									
19	Recusal(s): Councilmembers:								
20									
21									
22	City Clerk								
23									
24									
25	Approved: (Date) Mayor								
26									
27									
28									
	16 01144299.docx; MJM:KJM A20-00903 5/28/20								

1	RESOLUTION NO.
2	RESOLUTION NO.
3	A RESOLUTION OF THE CITY COUNCIL OF THE
4	CITY OF LONG BEACH AUTHORIZING THE DIRECTOR OF
5	DEVELOPMENT SERVICES TO SUBMIT AMENDMENTS
6	TO THE LONG BEACH ZONING REGULATIONS TO THE
7	CALIFORNIA COASTAL COMMISSION FOR APPROVAL
8	
9	WHEREAS, the City Council of the City of Long Beach amended certain
10	provisions of the Long Beach Zoning Regulations, Title 21, of the Long Beach Municipal
11	Code, and submitted said amendments as a Local Coastal Program (LCP) Amendment
12	to the California Coastal Commission (CCC) for review and approval;
13	WHEREAS, on February 12, 2020, in Long Beach, California, the California
14	Coastal Commission approved the City of Long Beach's proposed LCP Amendment No.
15	3-18C with suggested modifications;
16	WHEREAS, the City Council of the City of Long Beach has adopted said
17	modifications by amending certain provisions of the Long Beach Zoning Regulations by
18	adopting Ordinance No. ORD-20, on, 2020;
19	WHEREAS, it is the desire of the City Council to resubmit the above
20	referenced zoning regulation amendment ordinance to the California Coastal
21	Commission for review and certification;
22	WHEREAS, the City Council gave full consideration to all facts and the
23	proposals respecting the amendments to the zoning regulations at a properly noticed and
24	advertised public hearing;
25	WHEREAS, the proposed zoning regulation amendments are to be carried
26	out in a manner fully consistent with the Coastal Act and become effective in the Coastal
27	Zone immediately upon Coastal Commission certification and approval; and
28	WHEREAS, the City Council hereby finds that the proposed zoning
	1
	MJM:kjm A20-03400 4/28/20 01155516.doc

amendments will not adversely affect the character, livability or appropriate development
 in the City of Long Beach and that the amendments are consistent with the goals,
 objectives and provisions of the City's General Plan and the California Coastal Act.

4 NOW, THEREFORE, the City Council of the City of Long Beach resolves as

follows:

5

6

7

8

Section 1. The amendment to the Long Beach Zoning Regulations of the City of Long Beach adopted on \_\_\_\_\_\_, 2020, by Ordinance No.

ORD-20-\_\_\_\_, a copy of which is attached to and incorporated in this

9 resolution as Exhibit "A", is hereby submitted to the California Coastal Commission for its
10 earliest review as to that part of the ordinance that directly affects land use matters in that
11 portion of the California Coastal Zone within the City of Long Beach.

Section 2. The Director of Development Services of the City of Long
Beach is hereby authorized to and shall submit a certified copy of this resolution, together
with appropriate supporting materials, to the California Coastal Commission with a
request for its earliest action, as an amendment to the Local Coastal program that will
take effect automatically upon Coastal Commission approval pursuant to the Public
Resources Code or as an amendment that will require formal City Council adoption after
Coastal Commission approval.

Section 3. This resolution shall take effect immediately upon its adoption
by the City Council, and the City Clerk shall certify the vote adopting this resolution.

22 *//* 23

 $\parallel$ 

21

24

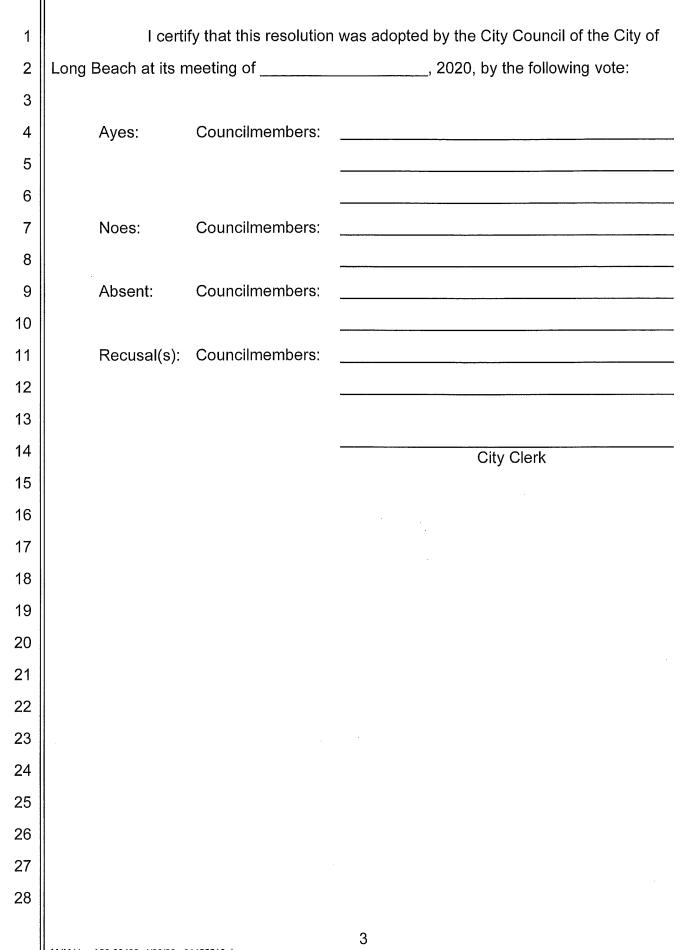
25

26

27

28

2



MJM:kjm A20-03400 4/28/20 01155516.doc

# Proposed Definitions - Interim Housing Zoning Code Update (DRAFT)

# Proposed Changes are marked as follows:

- <u>Red Underline</u> proposed new text
- Red Strikethrough proposed deleted text

Municode	Term	Current Definition	Proposed Definition
21.15.1200	Group home.	Any residential care facility for six (6) or fewer persons who are mentally disordered or otherwise handicapped or supervised. A group home must be licensed by the State under the provisions of Chapter 2 (commencing with Section 1400) of Division 2 of the Health and Safety Code. Group home does not include any facility for wards of the juvenile court.	Unchanged
21.15.2280	Residential care facility.	Any family home, group care facility or similar facility as determined by the Director of the State Department of Social Services. A residential facility provides twenty-four (24) hour non-medical services, supervision or assistance essential for sustaining the activities of daily living or for the protection of the individual. Residential care facility includes shelters, board and care facilities, halfway houses, wards of the juvenile court and the like.	Any family home, group care facility or similar facility as determined by the Director of the State Department of Social Services. A residential <u>care</u> facility provides twenty-four (24) hour non-medical services, supervision or assistance essential for sustaining the activities of daily living or for the protection of the individual. Residential care facility includes <del>shelters,</del> board and care facilities, halfway houses, wards of the juvenile court and the like.
21.15.2475	Shelter	A residential land use for more than six (6) transient occupants. Shelters differ from hotels and motels by providing lodging free or at nominal cost. They may sometimes, but not always, be differentiated by group sleeping halls instead of individual rooms. A shelter is classified as one type of special group residence. A shelter is an acceptable accessory use only when provided within an existing church building on a shared-use basis. A shared use exists when the sheltering of families or individuals in need of sanctuary is incidental to the primary church use for which the building is designed and intended.	A residential land use for more than six (6) transient occupants. Shelters differ from hotels and motels by providing lodging free or at nominal cost. They may sometimes, but not always, be differentiated by group sleeping halls instead of individual rooms. A shelter is classified as one type of special group residence. A shelter is an acceptable accessory use only when provided within an existing church building on a shared- use basis. A shared use exists when the sheltering of families or individuals in need of sanctuary is incidental to the primary church use for which the building is designed and intended.





# Proposed Definitions - Interim Housing Zoning Code Update (DRAFT)

21.15.2795	Social service office facility	A social service office is defined as an office maintained and used as a place of business conducted by persons or entities engaged in offering on-site group counseling, treatment or recovery programs, but wherein no overnight care for patients or clients is given. For the purpose of this definition, "group" means eight (8) or more persons. Professional care providers that do not engage in on-site group counseling, treatment or recovery programs (MFC, MFCC, MSW, Psychiatric Nurse, Psychologist, or Psychiatrist) are considered professional offices.	A social service office-facility is defined as an office facility maintained and used as a place of business conducted by persons or entities engaged in offering services such as on-site group counseling, treatment or recovery programs, shower and/or storage facilities, and meal services, but wherein no overnight care for patients or clients is given. For the purpose of this definition, "group" means eight (8) or more persons. Professional care providers that do not engage in on-site group counseling, treatment or recovery programs (MFC, MFCC, MSW, Psychiatric Nurse, Psychologist, or Psychiatrist) are considered professional offices.
21.15.2810	Special group residence	Includes, but is not limited to, fraternity and sorority houses, college dormitories, residential care facility, convalescent hospitals, senior citizen housing, handicapped housing, halfway houses, military barracks and religious homes. Special group residence does not include group homes or parsonage as defined by this Code.	Includes, but is not limited to, fraternity and sorority houses, college dormitories, residential care facility, convalescent hospitals, senior citizen housing, handicapped housing, housing for persons with disabilities, halfway houses, communal housing, and military barracks and religious homes. Special group residence does not include group homes or parsonage as defined by this Code.
21.15.2985	Supportive housing	Housing with no limit on length of stay, that is occupied by the target population, and that is linked to an onsite or offsite service that assists the supportive housing resident in retaining the housing, improving his or her health status, and maximizing his or her ability to live and, when possible, work in the community.	Housing with no limit on length of stay, that is occupied by the target population, and that is linked to an onsite or offsite service that assists the supportive housing resident in retaining the housing, improving his or her health status, and or maximizing his or her ability to live and, when possible, work in the community. Supportive housing residents may include target populations including persons with low incomes, persons with disabilities, adults, emancipated minors, families with children, elderly persons, young adults aging out of the foster care system, individuals exiting from institutional settings, veterans, and homeless people.
21.15.3095	Transitional housing.	Buildings configured as rental housing developments, but operated under program requirements that require the termination of assistance and recirculating of the assisted unit to another eligible program recipient at a	Temporary housing linked to supportive services that is offered, usually less than 24 months, to facilitate movement to permanent housing for persons with low incomes who may have one or more disabilities, and may include, among other populations, adults,



# Proposed Definitions - Interim Housing Zoning Code Update (DRAFT)

Proposea L	Jennicions - Incen	m Housing Zoning Code Update (DRAFT)	
		predetermined future point in time that shall be no less	emancipated minors, families with children, elderly
		than six (6) months from the beginning of the assistance.	persons, young adults aging out of the foster care
			system, individuals exiting from institutional settings,
			veterans, and homeless people. Transitional housing is
			an acceptable accessory use only when provided within
			an existing transitional building on a shared-use basis. A
			shared use exists when the sheltering of families or
			individuals in need of sanctuary is incidental to the
			primary institutional use for which the building is
			designed and intended.
21.15.966	Emergency Shelter	Dwelling Area, without kitchen, provided on a short-term	Dwelling Area <del>, without kitchen,</del> provided on a short-
		basis by a nonprofit organization for the temporary	term basis <del>by a nonprofit organization</del> for the
		housing of persons	temporary housing of persons <u>who are homeless, and</u>
			where on-site supervision is provided whenever such
			shelter is occupied. An emergency shelter is an
			acceptable accessory use only when provided within an
			existing institutional building on a shared-use basis. A
			shared use exists when the sheltering of families or
			individuals in need of sanctuary is incidental to the
			primary institutional use for which the building is
			designed and intended.
21.15.2382	Safe Parking Site	Does not currently exist	A parking program, operated on property located
			outside of the public right-of-way and managed by an
			institutional organization or nonprofit provider that
			provides individuals and families with vehicles a safe
			<u>place to park overnight while working towards a</u>
			transition to permanent housing.
21.15.1475	Interim Housing	Does not currently exist	Any facility or site used or intended to be used as a
			place where sleeping or rooming accommodations are
			furnished on a temporary basis to persons who lack
			permanent housing. Interim housing facility includes,
			but is not limited to, emergency shelters, transitional
			housing, and bridge housing. Interim Housing uses may
			include accessory uses such as ancillary offices, personal
			<u>storage, or amenities for pets.</u>



# Proposed Land Use Changes - Interim Housing Zoning Code Update (DRAFT)

# Proposed Changes are marked as follows:

- <u>Red Underline</u> proposed new text
- Red Strikethrough proposed deleted text

# Table 31-1 Uses in Residential Zones

Residential Zone District Land	R-	R-1-	R-	R-1-	R-	R-	R-	R-	R-2-	R-2-	R-	R-	R-	R-4-	R-4-	R-	R-4-	R-	R-4-	RP
Use	1-S	м	1-L	N	1-T	2-S	2-I	2-L	Ν	Α	3-S	3-4	3-T	R	N	4-	U	М	м	
Residential Uses																				
Special group residence (senior citizen housing, handicapped housing residential care facility, communal housing, convalescent hospital) (fraternity and sorority houses, college dormitories, residential care facility, convalescent hospitals, senior citizen housing, housing for persons with disabilities, halfway houses, communal housing, and military barracks) (see Section 21.52.271)	Ν	Ν	N	N	Ν	Ν	N	Ν	Ν	Ν	Ν	Ν	Ν	С	С	с	С	N	N	N
Transitional housing (e), (f) <u>(see</u> <u>section 21.45.153)</u>	Y	Y	Y	Y	Y	Y	Y	Y	Y	Y	Y	Y	Y	Y	Y	Y	Y	Y	Y	Y
Supportive housing (e), (f)	Y	Y	Y	Υ	Y	Y	Y	Y	Y	Y	Y	Y	Y	Y	Y	Y	Y	Υ	Y	Y
Emergency Shelter ( <u>see Section</u> 21.45.132)	N	<u>N</u>	N	N	<u>N</u>	N	N	<u>N</u>	<u>N</u>	<u>N</u>	N	<u>N</u>	N	<u>N</u>	<u>C</u>	<u>C</u>	<u>C</u>	N	<u>N</u>	N
Other Uses																				
Group home (1-6 persons) (see Section 21.15.1200)	Y	Y	Y	Y	Y	Y	Y	Y	Y	Y	Y	Y	Y	Y	Y	Y	Y	Y	N	N
Safe Parking site (i) (see section 21.45.163)	A	A	A	A	A	A	A	A	A	A	A	A	A	A	Δ	A	A	A	Δ	A



# Proposed Land Use Changes - Interim Housing Zoning Code Update (DRAFT) Notes:

(i) Allowed only as an accessory use to an existing institutional use where all lots are owned and operated by the same entity.

	1			mere						
	Neig	ghborh	lood		Comr	nunity	·	Regional	Other	
	CNP	CNA	CNR	CCA	ССР	CCR	CCN	CHW	CS	
Temporary Lodging										
Bed and breakfast inn	AP	AP	AP	AP	AP	AP	AP	AP	Ν	
Hotel	Ν	Ν	Ν	С	С	С	С	С	Ν	
Inn	Ν	Ν	Ν	AP	AP	AP	AP	Ν	N	
Motel	Ν	Ν	Ν	Ν	Ν	Ν	N	С	N	
Emergency Shelters	N	N	<u>C</u>	<u>N</u>	N	<u>2</u>	<u>C</u>	<u>Y</u>	<u>N</u>	See Section 21.45.132
Shelters	₽	N	N	A	₽	÷	e	N	N	
Residential Uses										
Artist studio with residence	AP	AP	AP	AP	AP	AP	AP	AP	N	
Caretaker residence	AP	AP	AP	AP	AP	AP	AP	AP	AP	
Group home (care of 6 or less)	Ν	Ν	Y	Ν	N	Y	Y	<u>₩ Y</u>	<u>ң ү</u>	
Live-Work Units	Y	Y	Y	Y	Y	Y	Y	Y	Ν	See Section 21.52.240.5.
Residential care facility (care of 7 or more)	N	N	N	N	N	C	С	N	N	
Residential historic landmark building	*	*	*	*	*	*	*	*	*	See Section 21.52.265.5 for permitted uses and special conditions.
Senior and/or handicapped housing	N	N	N	N	Ν	С	С	N	N	
Supportive housing	N	<u>N</u>	<u>Y</u>	<u>N</u>	<u>N</u>	<u>Y</u>	<u>Y</u>	<u>N</u>	<u>N</u>	

# Table 32-1 Uses In All Other Commercial Zoning Districts



# Proposed Land Use Changes - Interim Housing Zoning Code Update (DRAFT) Table 32-1 Uses In All Other Commercial Zoning Districts

	Nei	ghborh	lood		Comn	nunity	1	Regional	Other	
	CNP	CNA	CNR	CCA	ССР	CCR	CCN	CHW	CS	
Special group housing residence (fraternity, sorority, convalescent home, convent, monastery, etc.) (fraternity and sorority houses, college dormitories, residential care facility, convalescent hospitals, senior citizen housing, housing for persons with disabilities, halfway houses, communal housing, and military	N	N	N	N	N	c	c	c	N	
barracks) Single-family or multifamily residential	N	N	Y	N	N	Y	Y	N	N	See Table 32-3 for permitted densities.
Transitional Housing Public and Semi-Public Institutional	N	N	N	N	<u>C</u>	<u>C</u>	C	<u>C</u>	N	<u>See Section 21.45.153</u>
<u>Safe Parking site</u>	A	A	A	A	A	A	<u>AP/A</u>	<u>AP/A</u>	A	See Section 21.45.163. Allowed only as an accessory use to an existing institutional use where all lots are owned or operated by the same entity.
Social service office (with food distribution)	N	N	<u> 4 с</u>	N	N	Ν	4 <u>C</u>	С	N	Also see industrial and institutional zones.
Social service office (without food distribution)	<mark>₩</mark> <u>AP</u>	AP	₩ <u>AP</u>	AP	AP	AP	<u>АР Ү</u>	Y	N	



# Proposed Land Use Changes - Interim Housing Zoning Code Update (DRAFT)

Use	IL	IM	IG	IP	*Notes and Exceptions
9. Professional Office and Institutional	Υ	AP	AP	See Item	a. Prohibited in all industrial districts:
Uses				10 in this	
				table.	<ul> <li>6099 (Functions related to depository banking, not</li> </ul>
					elsewhere classified)
(SIC codes 60, 61, 62, 63, 64, 65, 66, 73					<ul> <li>9223 (Correctional Institutions)</li> </ul>
[except 7353 and 7359], 861, 862, 863,					
864, 878* Division J (Public					
Administration))					
					• 8744 (Jails, privately operated-correctional facilities, adult
					privately operated), except a "Community Correctional Re-
					entry Center," as defined in Section 21.15.602, may be
					permitted in the IL, IM and IG zone districts pursuant to a
					conditional use permit as set forth in Chapter 21.52.
					b. Offices are intended to serve nearby industries and
					employees.
					c. Emergency shelters (8322) shall be subject to the special
					development standards specified in Section 21.45.132.
					d. Adult-Use Cannabis Businesses subject to Chapter 5.92.
					e. Drive-through facilities in all Industrial Districts require a
					conditional use permit. Special standards apply (see Section
					21.45.130).
9.1 Emergency shelters (SIC code	H	H	4	Y	
8322*)	Y	<u>Y</u>	<u>AP</u>		Special standards apply (see Section 21.45.132).
Safe Parking site*	Y	Y	<u>AP/A</u>	Δ	Allowed only as an accesory use to an existing institutional
					use where all lots are owned and operated by the same
					entity. Special standards apply (see Section 21.45.163.).
Transitional Housing	<u>AP</u>	<u>AP</u>	AP	<u>N</u>	Special standards apply (see Section 21.45.153).
Supportive Housing	<u>AP</u>	<u>AP</u>	<u>AP</u>	<u>N</u>	

# Table 33-2 Uses in Industrial Districts



# Proposed Land Use Changes - Interim Housing Zoning Code Update (DRAFT) Table 34-1 Uses in the Institutional

D	ist	ric	:t

		District
	Use	I
<u>15</u>	Emergency shelters (see Section 21.45.132)	<u>C</u>
<u>36</u>	Safe Parking site (see Section 21.45.163)	<u>C/A</u>

# Proposed Changes are marked as follows:

- <u>Underline</u> proposed new text
- Strikethrough proposed deleted text

	Code Text	
CHAPTER		
21.45 -		
SPECIAL		
DEVELOPMENT		
STANDARDS		
STANDARDS		
21.45.153 -	The following standards shall apply to Interim Housing as defined in Chapter 21.15	
<u>Interim</u>	(Definitions) of this Title:	
Housing		
	A. <b>Types of Interim Housing.</b> Interim housing facilities include, but are not limited to,	
	bridge housing, crisis housing, recuperative care housing, stabilization housing,	
	recovery bridge housing, and emergency shelters.	
	B. Coordinated Assessment. A coordinated assessment system should be utilized to	
	increase the efficiency of assisting individuals entering an interim housing facility find	<u>t</u>
	the appropriate resources and level of assistance. This will help create a consistent	
	approach to access and deliver services for system components that include, but are	
	not limited to, access centers, bridge housing, crisis housing, homeless prevention,	
	housing location, housing navigation, outreach, permanent supportive housing, rapid	1
	re-housing and transitional housing.	
	C. Scope of Service. A scope of service shall be outlined for the proposed interim housin	ng
	use. Supportive services found to be necessary should be provided on-site or clients	
	shall be provided transportation options as needed. The interim housing facility shall	_
	accommodate the needs of the proposed residents, including but not limited to,	
	adequate meal capabilities, sanitation facilities, linen and bedding, storage areas for	
	personal belongings, pet accommodation or placement, and any other item or	
	amenity deemed necessary for residents.	
	D. <b>On-Site Management</b> . Interim housing case management should be demonstrated at	<u>t</u>
	the appropriate level of provider-to-client ratio. On-site management may be present	<u>t</u>
	at all times during the operation of the facility.	
	E. Accessibility. Interim housing shall be located in an accessible location within ½ mile	<u>!</u>
	of a transit site.	
	F. <b>Parking.</b> Off-street parking requirements shall be based on the applicability to the	
	interim housing use. At a minimum, off-street parking using Chapter 21.41 shall be	
	provided based on the square footage of office space, or based on the number of on-	_
	site staff, whichever is greater. In addition, one (1) loading space shall be provided fo	<u>)</u>
	each twenty-five beds of a facility.	
	G. Neighborhood Compatibility. All programming shall take place on site, and not permi	<u>iit</u>
	any queueing or loitering adjacent or abutting the site. The operator shall keep the	
	abutting area, including the public right-of-way free of litter and debris. Interim	
	housing facilities shall adhere to the standards of the City's Noise Ordinance, Chapter	<u>r</u>
	8.80 of the Municipal Code.	
	H. Security. An appropriate level of security shall be provided at the interim housing	
	facility. The number of trained staff responsible for security shall be based on the	

# ATTACHMENT A

	an and a set in the set of the set
	number of beds provided at the facility. This may include, but is not limited to, the use
	of security personnel, video cameras, fencing, restricted access points and security
	I. lighting and other measures to the satisfaction of the Police Chief and Director of
	Development Services.
<u>21.45.163 –</u>	The following standards shall apply to a Safe Parking Site as defined in Chapter 21.15
Safe Parking	(Definitions) of this Title:
<u>Site</u>	
	A. Administrative Land Use Review. The proposed Safe Parking Site shall be reviewed
	for compliance with required operating conditions.
	B. Case Management. All participants in the Safe Parking Program shall be pre-
	screened by the operator. Identified service needs and case management shall be
	provided by the program operator with the intent of providing resources to assist
	participants into other available programs and/or housing.
	C. Automobiles. All vehicles utilizing the Safe Parking Site must be in working order
	and not leaking oil or other hazardous materials. Vehicle operators must have valid
	motor vehicle insurance, driver's license and vehicle registration.
	D. <b>Capacity</b> . A maximum number of vehicles allowed in the Safe Parking Program shall
	be determined by the size and location of the Safe Parking Site. Recreational
	vehicles (RVs) are not allowed unless the parking lot is designed to accommodate
	oversized vehicles.
	E. Hours of Operation. The recommended Safe Parking Site hours will be a designated
	12-hour window of time, such as 6:30 p.m. to 6:30 a.m. All vehicles must leave the
	Safe Parking Site during nonprogram hours.
	F. Sanitation Facilities. Restroom facilities shall include as a minimum, a toilet and
	sink, and be provided on-site or immediately adjacent to the safe parking lot facility.
	The number of sanitation facilities required will be determined based on the
	number of Safe Parking participants, but a minimum of at least two (2) facilities shall
	be provided at each Safe Parking Site. Adequate trash disposal facilities shall also be
	provided on-site. If recreational vehicles (RVs) are allowed as part of the Safe
	Parking Program, appropriate waste disposal facilities shall be provided for such
	vehicles. No disposal of graywater/blackwater is permitted by participants on or
	around the lot.
	G. Security. Adequate on-site security (12-hours per day) shall be provided during
	hours of Safe Parking Site operations.
	H. Noise. The Safe Parking Site shall adhere to the standards of the City's Noise
	Ordinance, Chapter 8.80 of the Municipal Code. Excessive noise, including noise
	from vehicles, radios, portable devices, etc. shall be prohibited.
	I. Lighting. The parking lot shall have a level of illumination that is adequate to
	provide visibility for security purposes.
	J. Spacing. Adequate spacing between parked vehicles shall be provided for privacy.
	Options include a minimum distance of 9-feet between cars, an operational system
	where parked cars are offset from one another, or a privacy-type screen between
	vehicles is utilized.
	K. Screening. The Safe Parking Site shall have durable and attractive screening of the
	parking lot for privacy and security as deemed necessary.

CHAPTER 21.51 - ACCESSORY USES	
<u>21.51.278 –</u>	See Special Development Standards 21.45.163 for Safe Parking Site
Safe Parking	
<u>Site</u>	
CHAPTER	
21.52 –	
CONDITIONAL	
USES	
<u>21.52.238 –</u>	See Special Development Standards 21.45.153 for Interim Housing
<u>Interim</u>	
<u>Housing</u>	
21.52.269.1 -	See Special Development Standards 21.45.163 for Safe Parking Site
Safe Parking	
<u>Site</u>	

#### **ATTACHMENT B**

#### FINDINGS Zone Code Amendment (ZCA 19-009) Application No. 1907-09 June 16, 2020

Pursuant to California Government Code Section 65860, a zoning ordinance shall be consistent with the adopted General Plan. The proposed Zoning Code Amendments are consistent with state law and guidelines and consistent with the elements of the General Plan. The zone code amendments will not adversely affect the character, livability or appropriate development of the City, and is in conformity with other applicable state laws, is in conformity with maintaining the health, safety, and general welfare, and supports good planning practice. The City of Long Beach makes the following finding in support of its adoption of the Interim Housing Zone Code Amendments.

The Interim Housing Zoning Code Amendments are consistent with the Objectives, principles, and standards of the General Plan. Overall, the Zone Code Amendment supports the development of housing and supports a more equitable distribution of housing and services. The proposed zone code amendment furthers the intent and purpose of the following relevant goals, policies and strategies of the

Land Use Element and Housing Element of the General Plan:

Land Use Element Goal No. 5: Diversify Housing Opportunities.

Land Use Policy 12-2: Encourage the provision of housing opportunities, services, and amenities for all income levels, age groups, and household types, with opportunities to age in place.

Land Use Element Strategy No. 13: Facilitate housing type distribution.

Land Use Policy 13-1: Promote an equitable distribution of housing types for all income and various cultural groups throughout the City; avoid creating concentrations of below-market-rate housing in underserved and low-income neighborhoods.

Land Use Element Goal No. 6 Ensure a Fair and Equitable Land Use Plan.

Land Use Strategy No. 14: Promote the equitable distribution of services, amenities and investments throughout the City.

Land Use Policy 14-2: Promote land use policies and economic development strategies that embraces the diverse population of Long Beach.

Housing Element Policy 2.3: Support provision of housing to address the needs of the disabled (including persons with developmental disabilities), the mentally ill, persons with substance problems, persons with HIV/AIDS, veterans and other groups needing transitional and supportive housing.

Housing Element Goal 7: Ensure Fair and Equal Housing Opportunity.

Furthermore, the proposed changes align with the goals and recommendations established by "Everyone Home Long Beach Report" which was received by the City Council on December 2018 through it supports the goal of increasing housing access.

# **Current Zoning Code Issues**

As the number of people experiencing housing insecurity has increased, the City of Long Beach recognizes the need for a continuum of essential services, such as interim housing, supportive housing, and supportive services. The Development Services Department is proposing updates to the Long Beach Zoning Code to streamline the development of these services, establish best practices, and allow for emerging solutions. The City's goal is to make this range of services more available and accessible and better help people transition to permanent housing.

# WHY MAKE THESE CHANGES?

"Housing First", or quickly transitioning people experiencing housing insecurity into stable, permanent housing, is the most effective way to reduce overall rates of homelessness.

# THESE ZONING CODE UPDATES WILL:

- Expand opportunities for uses related to interim housing, permanent supportive housing, and supportive services to be located in the City
- Streamline regulations by updating zoning definitions and outdated requirements
- Create flexibility in definitions to allow for emerging solutions, such as safe parking, shower, or storage facilities
- Implement best practices to ensure public health and public safety
- Create equitable opportunities across the City
- Bring the City into compliance with California state law and local policies

# ATTACHMENT C

# **EMERGENCY SHELTERS ARE CURRENTLY ONLY ALLOWED IN THE** IP AND PD-31 ZONES



# SB<sub>2</sub>

**EVERYONE HOME (2018)** Establishes a citywide plan to address housing insecurity in Long Beach through a housing-first approach; at least 500 additional shelter beds are required by the plan.

**ASSESSMENT OF FAIR HOUSING** Required by the U.S. Department of Housing and Urban Development (HUD), the Assessment identified fair housing issues and set goals for Long Beach, specifically citing the lack of emergency shelter zoning and capacity as major impediments

# **RELEVANT LOCAL, STATE, AND FEDERAL POLICIES**

Cities must allow for emergency shelters to be allowed byright in a zone that includes realistic and suitable sites; transitional and supportive housing must be allowed in any residential zones

### **AB101**

Defines Low Barrier Navigation Centers and requires they be permitted by-right in mixed-use and residential zones

# **SB 330**

Defines "affected cities" and establishes additional regulations for housing development in those cities



# Interim Housing

# **NEW DEFINITION**

"Any facilities or site used or intended to be used as a place where provisional sleeping or rooming accommodations are furnished on a temporary basis to persons who lack permanent housing. Interim housing facility includes, but is not limited to, emergency shelters, transitional housing, and bridge housing."

# WHY MAKE THIS CHANGE?

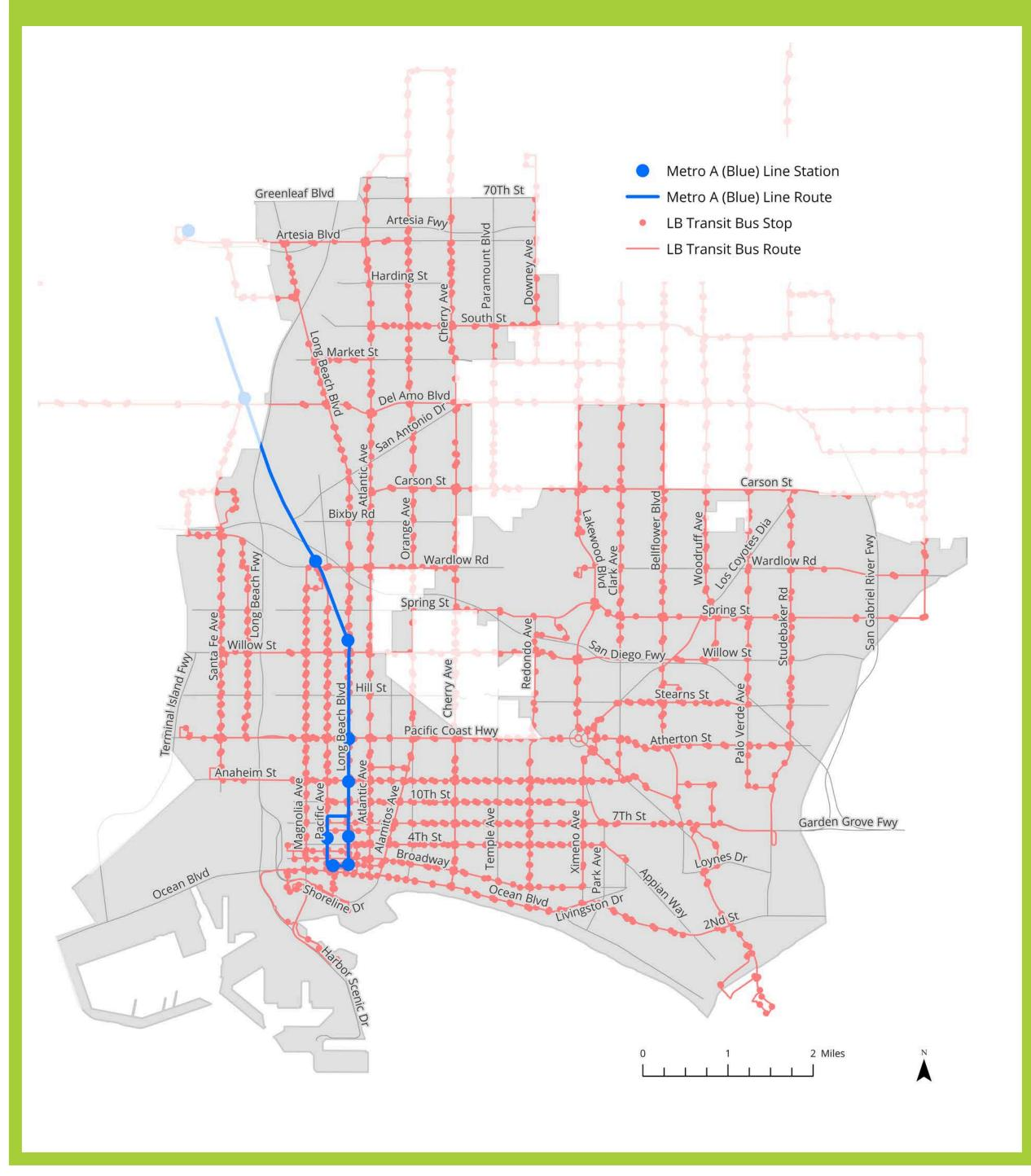
This update will create a new umbrella term and general operating standards for all interim housing uses, including emergency shelters, transitional housing, and bridge housing. This definition will increase flexibility in the Zoning Code, allowing for a wider range of services, while ensuring operating standards are applied to all future interim housing uses.

### WHAT OPERATING STANDARDS WILL APPLY?

- Coordinated assessment system to connect residents to services and networks
- Approved scope of service, ensuring best practices
- On-site management at all times at an appropriate provider-to-client ratio
- Accessibility to public transit
- Parking requirements
- Appropriate on-site security based on the number of beds

# ATTACHMENT C

# **PUBLIC TRANSIT IN LONG BEACH**







# **Emergency Shelter**

# **UPDATED DEFINITION**

"Dwelling Area provided on a short-term basis for the temporary housing of persons who are homeless, and where on-site supervision is provided whenever such shelter is occupied. An emergency shelter is an acceptable accessory use only when provided within an existing religious building on a shared-use basis. A shared use exists when the sheltering of families or individuals in need of sanctuary is incidental to the primary religious use for which the building is designed and intended."

### WHY MAKE THIS CHANGE?

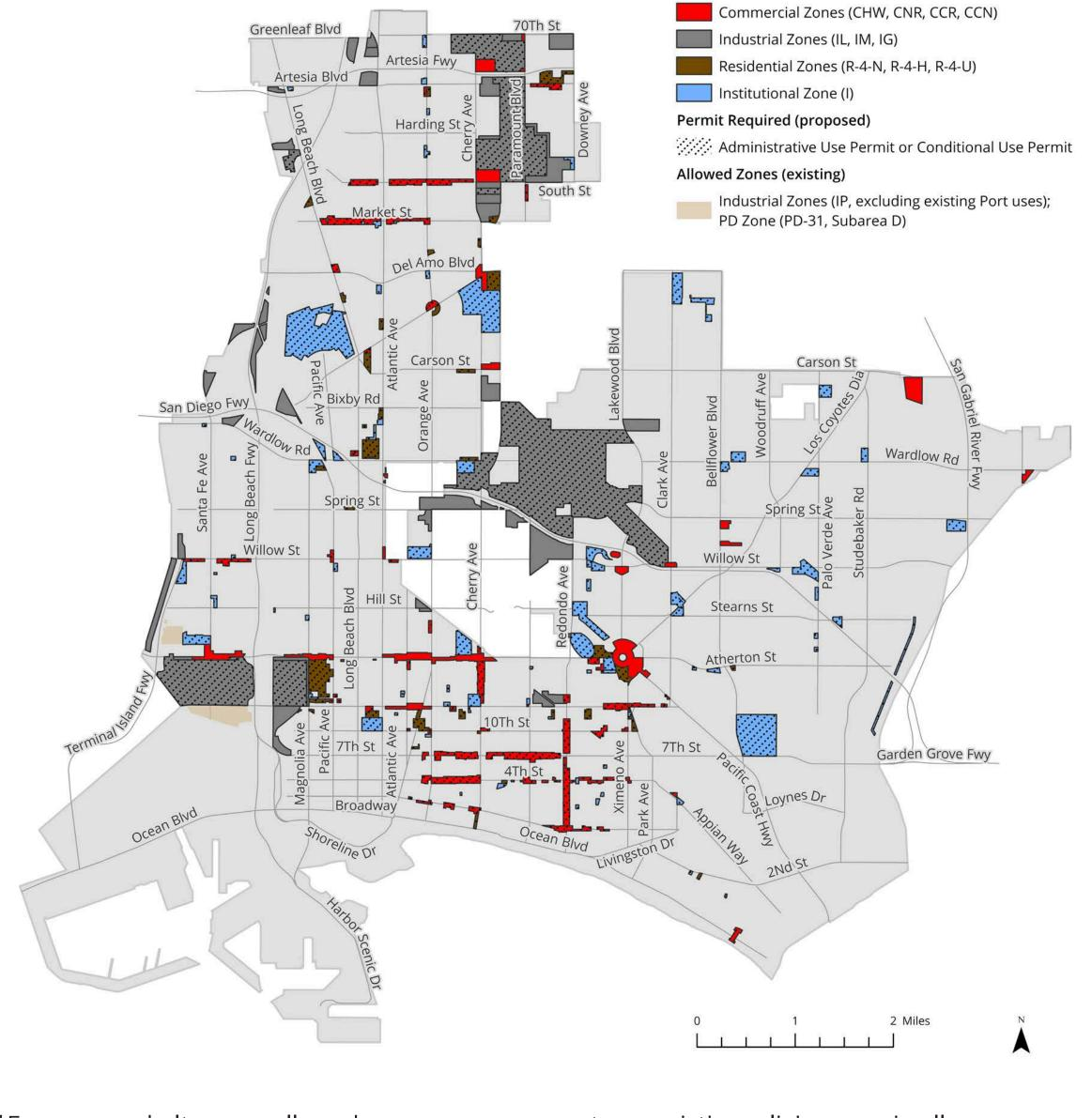
Individuals relocated into housing, including emergency shelters, are less likely to become chronically homeless. Chronic homelessness exacts high personal, societal, and financial costs that are reduced through a "Housing First" approach.

Existing sites are insufficient to meet the identified need for 500 additional shelter beds. Currently, emergency shelters are only allowed in a limited number of zones, which does not meet the legislative intent or growing community need. California State law requires that municipalities allow Emergency Shelters by right in at least one or more zoning districts, and that these districts provide sufficient capacity to accommodate the city's need for emergency shelters.

This update will expand opportunities for potential sites in limited residential, industrial, and commercial zones, and allow kitchens. This expansion reflects the need for access to the full continuum of services by people experiencing housing insecurity in Long Beach. The proposed general Interim Housing operating standards would be applicable to any new emergency shelters.

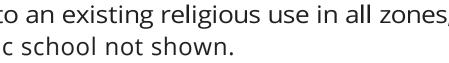
# ATTACHMENT C

### WHERE WILL THIS BE ALLOWED?



\*Emergency shelters are allowed as an accessory use to an existing religious use in all zones; Institutional zone areas developed with existing public school not shown.

Allowed Zones (proposed)





# Transitional Housing

# **UPDATED DEFINITION**

"Temporary housing linked to supportive services that is offered, usually for a period of 6 months and up to 24 months, to facilitate movement to permanent housing for persons with low incomes who may have one or more disabilities, and may include, among other populations, adults, emancipated minors, families with children, elderly persons, young adults aging out of the foster care system, individuals exiting from institutional settings, veterans, and homeless people. Transitional housing is an acceptable accessory use only when provided within an existing religious building on a shared-use basis."

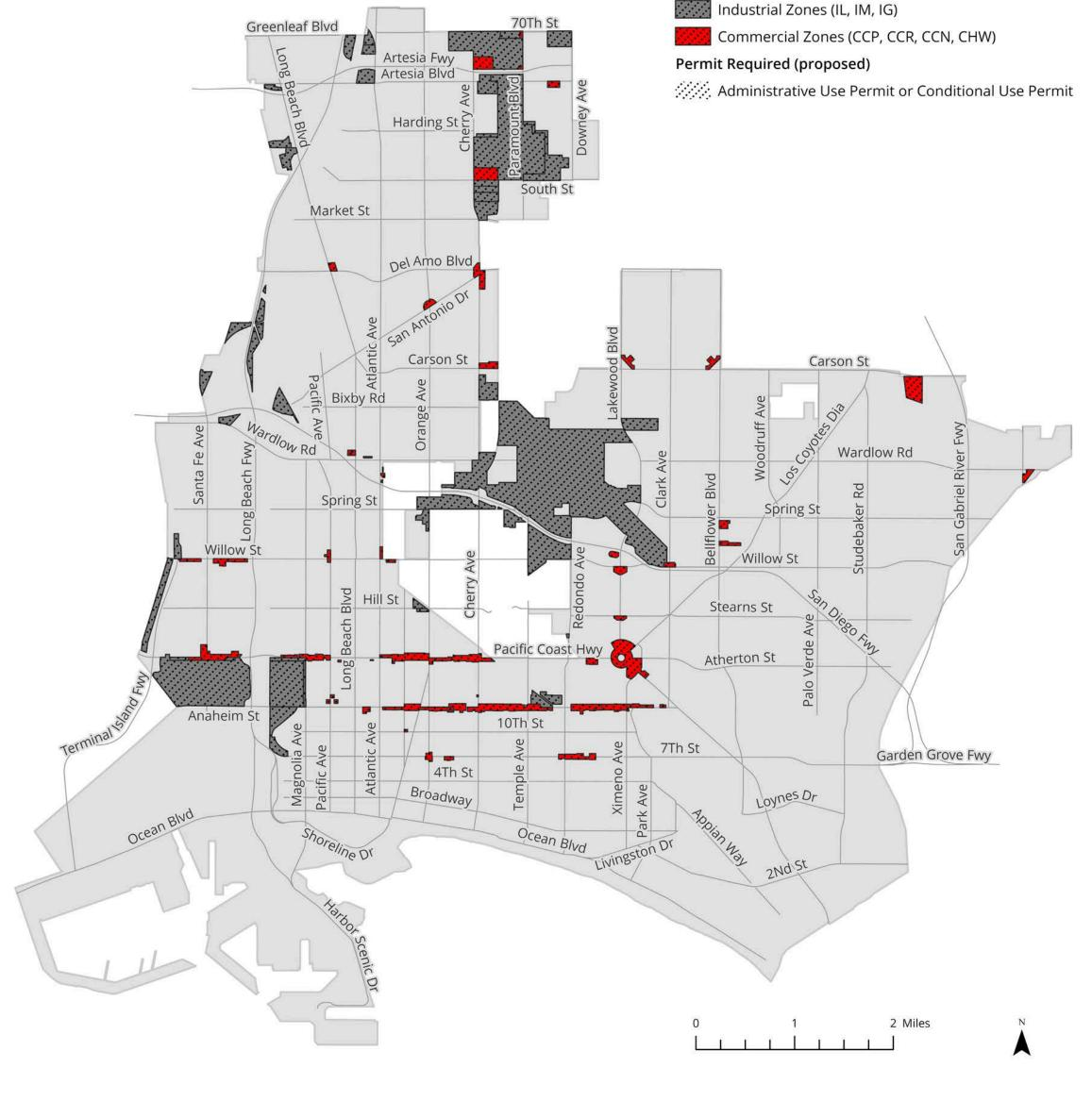
# WHY MAKE THIS CHANGE?

Transitional housing with supportive services is an important component of an individual's journey from housing insecurity to permanent housing.

The current definition does not specify a maximum length of stay or target population, nor does it require a link to supportive services. This update will also expand opportunities in limited industrial and commercial zones, as well as in existing religious facilities. This expansion reflects the need for access to the full continuum of services by people experiencing housing insecurity in Long Beach. The proposed general Interim Housing operating standards would be applicable to any new transitional housing sites.

# ATTACHMENT C

### WHERE WILL THIS BE ALLOWED?



\*Pursuant to State Law, Transitional Housing must be allowed by right in all residential zones. Map depicts expanded zoning opportunities.



Allowed Zones (proposed)



# Safe Parking Site

# **NEW DEFINITION**

"A parking program, operated on property located outside of the public right-of-way and managed by a religious organization or nonprofit provider that provides individuals and families with vehicles a safe place to park overnight while working towards a transition to permanent housing."

### WHY MAKE THIS CHANGE?

Many people experiencing housing insecurity resort to living in a vehicle as temporary shelter. Safe parking sites offer a safe place to park overnight, and are opportunities to:

- Ensure public safety
- Connect individuals and families to services and permanent housing
- Preserve health and quality of life for residents
- Limit the impact on neighborhoods

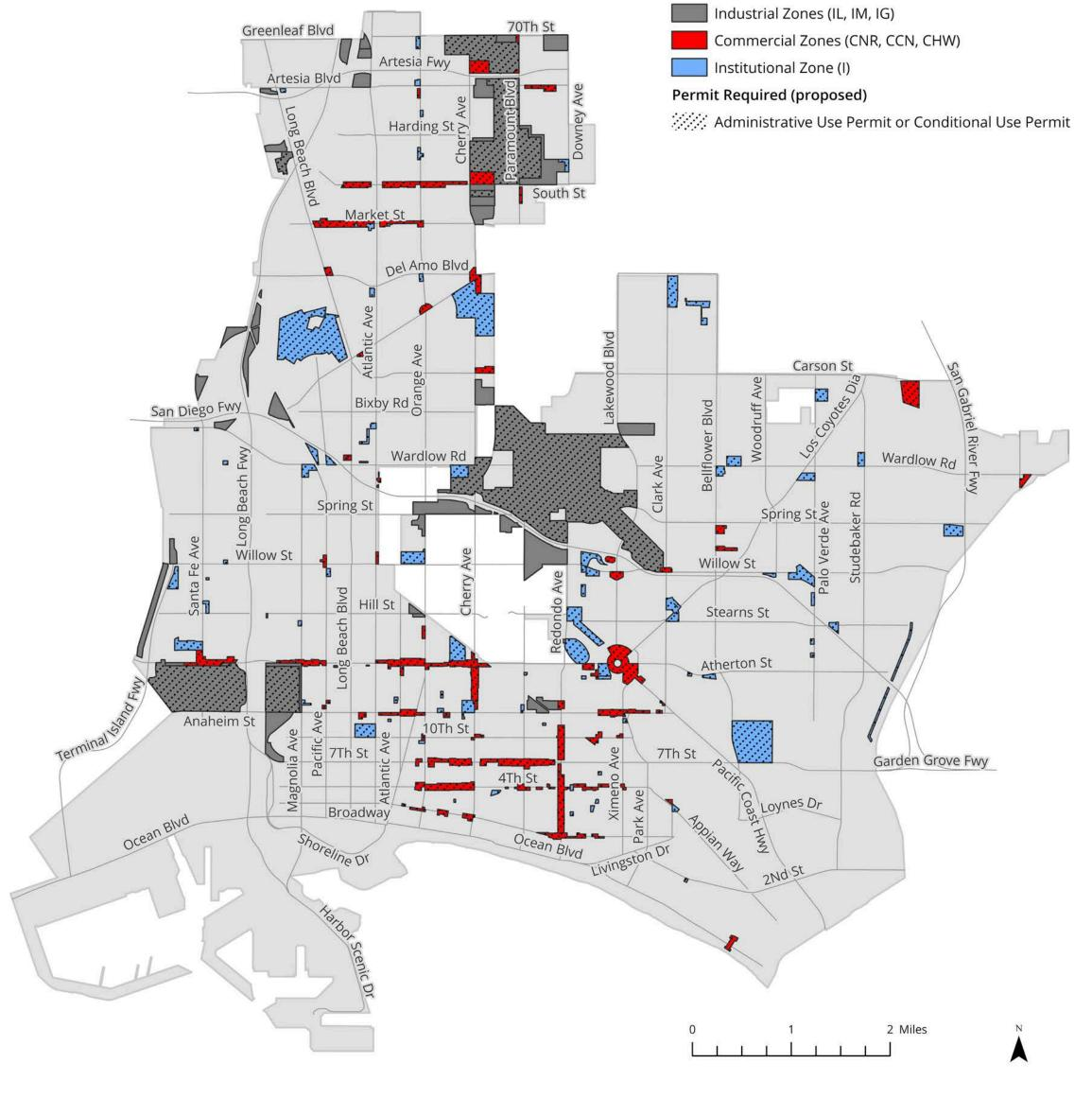
Currently, safe parking sites are not defined or recognized in the Zoning Code. This update will allow safe parking sites in certain industrial, commercial, and institutional zones, while also allowing it as an accessory use within existing religious facilities.

# WHAT OPERATING STANDARDS WILL APPLY?

- Confirmed case management and pre-screening of participants
- Maximum capacity and required vehicle spacing
- On-site security, lighting, and sanitation facilities
- Established hours of operation
- Screening for privacy and security ATTACHMENTC



# WHERE WILL THIS BE ALLOWED?



\*Safe parking sites are allowed as an accessory use to an existing religious use in all zones; Institutional zone areas developed with existing public school not shown.

#### Allowed Zones (proposed)



# Supportive Housing

# **UPDATED DEFINITION**

"Housing with no limit on length of stay that is linked to an on-site or off-site service that assists the supportive housing resident in retaining the housing, improving his or her health status, and maximizing his or her ability to live and, when possible, work in the community. Supportive housing residents are persons with low incomes who have one or more disabilities and may include, among other populations, adults, emancipated minors, families with children, elderly persons, young adults aging out of the foster care system, individuals exiting from institutional settings, veterans, and homeless people."

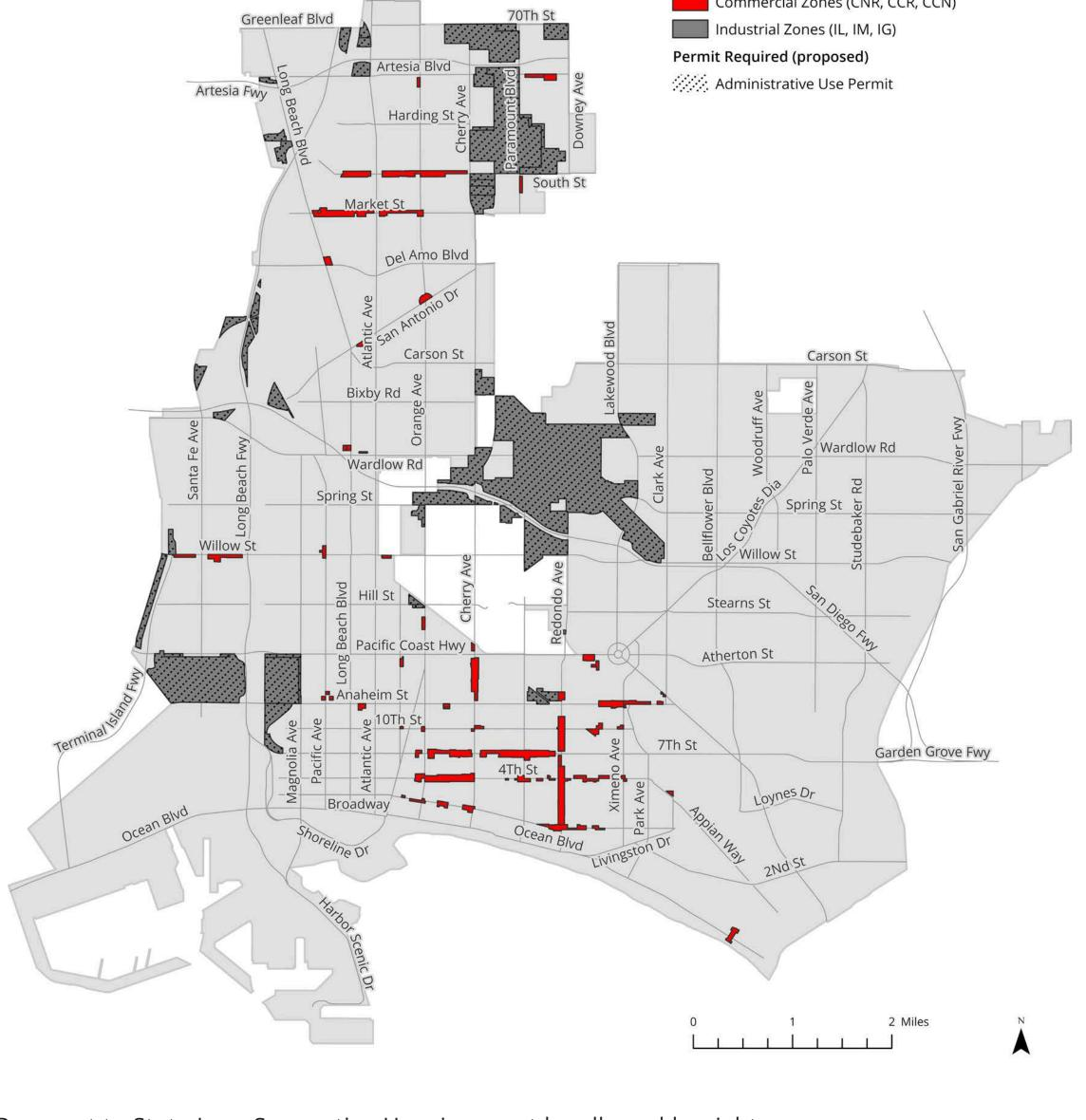
### WHY MAKE THIS CHANGE?

Permanent Supportive Housing combines low-barrier affordable housing, health care, and supportive services to help individuals and families maintain housing stability.

The current definition does not specify a target population for supportive housing. This update will require that supportive housing uses be focused on persons with low incomes. This update will also expand opportunities in certain industrial and commercial zones. This expansion reflects the need for a greater range of services for people experiencing housing insecurity in Long Beach.

# ATTACHMENT C

# WHERE WILL THIS BE ALLOWED?



\*Pursuant to State Law, Supportive Housing must be allowed by right in all residential zones. Map depicts expanded zoning opportunities.



# Allowed Zones (proposed) Commercial Zones (CNR, CCR, CCN)



# **Social Service Office**

### **UPDATED DEFINITION**

"A social service office is defined as an office maintained and used as a place of business conducted by persons or entities engaged in offering services such as on-site group counseling, treatment or recovery programs, shower and/or storage facilities, and meal services, but wherein no overnight care for patients or clients is given. For the purpose of this definition, "group" means eight (8) or more persons. Professional care providers that do not engage in on-site group counseling, treatment or recovery programs (MFC, MFCC, MSW, Psychiatric Nurse, Psychologist, or Psychiatrist) are considered professional offices."

### WHY MAKE THIS CHANGE?

Social services, such as counseling, medical and substance abuse treatment, and basic necessities such as showers and property storage, are essential for the successful reintegration of people experiencing housing insecurity into permanent housing and society.

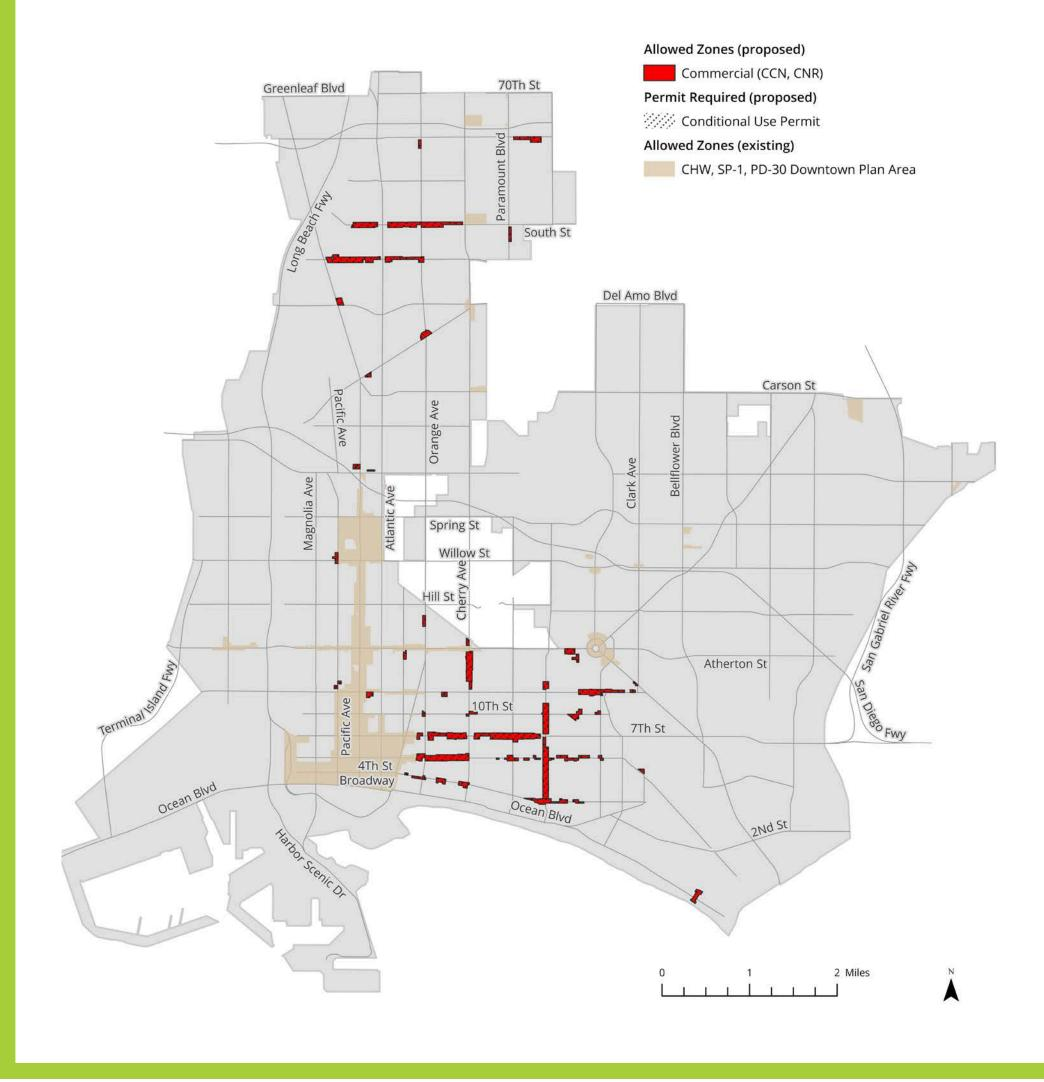
The current definition is restricted to on-site group counseling, treatment or recovery programs. This update will broaden the definition to include shower and storage facilities and allow for future unanticipated uses at the discretion of the Director of Development Services. This update will also expand opportunities for Social Service Offices in certain commercial zones. This expansion reflects the need for access to the full continuum of services by people experiencing housing insecurity in Long Beach.

# ATTACHMENT C

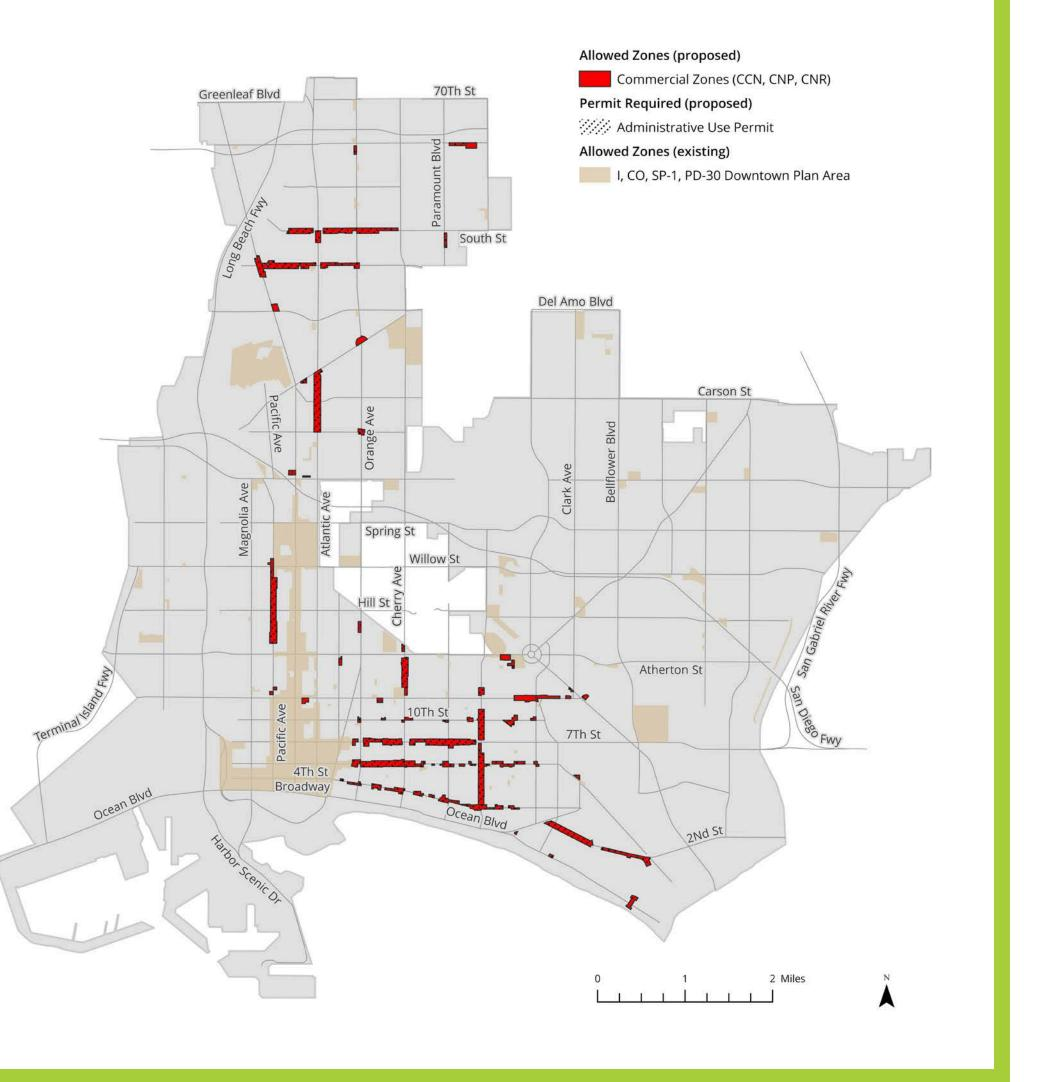


### WHERE WILL THIS BE ALLOWED?

#### WITH FOOD DISTRIBUTION



#### WITHOUT FOOD DISTRIBUTION





#### **ATTACHMENT D**



#### City of Long Beach Omnibus Zoning Code Amendment (December 2019)

#### **NEGATIVE DECLARATION**

ND 16-19

Prepared by:

**City of Long Beach** Department of Development Services Planning Bureau 1

- H

#### This page intentionally left blank.

.

#### **INITIAL STUDY**

#### **Project Title:** City of Long Beach Omnibus Zoning Code Amendments – December 2019

#### Lead agency name and address:

City of Long Beach 411 W. Ocean Boulevard, 3<sup>rd</sup> Floor Long Beach, CA 90802

#### Contact person and phone number:

Jennifer Ly, Planner (562) 570-6368

#### Project Location:

City of Long Beach, County of Los Angeles, California

#### Project Sponsor's name and contact information:

City of Long Beach, Long Beach Development Services c/o Patricia Diefenderfer 411 W. Ocean Boulevard, 3<sup>rd</sup> Floor Long Beach, CA 90802 (562) 570-6261

#### General Plan:

The proposed Zoning Code Amendments would cover all General Plan Land Use Districts that apply to any zoning district, Specific Plan area, or Planned Development (PD) district in the City of Long Beach.

#### Zoning:

The proposed Zoning Code Amendment would cover all zoning districts and all Planned Development districts in the City of Long Beach.

#### **Project Description:**

The proposed Zoning Code Amendments – December 2019 (Project) would consist of changes categorized henceforth in this document by 'development standards', 'land use' and 'administrative procedures', collectively referred to as the "Project." The specific extent of the changes to Title 21 of the Long Beach Municipal Code (Zoning Ordinance) are described as follows:

- 1) <u>Development Standards</u> Make the following changes to existing development standards:
  - a. Eliminate prohibitions on storage attics within accessory structures in residential zoning districts;
  - b. Exempt satellite publicly run, post-secondary educational uses from change of use parking requirements when proposed in existing buildings

on commercially zoned properties located within one-half mile of public transit;

- c. Exempt certain non-permanent fabric canopies covering rooftop usable open space from height limitations.
- 2) Land Use Update land use regulations to:
  - a. Clarify use regulations for the remnant CO (Office Commercial) and CH (Highway Commercial) commercial zones that were phased out in 1992;
  - b. Clarify in which industrial zones personal storage and commercial storage/personal storage uses are permitted;
  - c. Allow aerospace manufacturing uses by-right in certain industrial areas and Planned Development Districts/Specific Plans that are industrial in character;
  - d. Create a process to allow temporary uses for community benefit projects on vacant lots;
  - e. Allow interim housing, such as emergency shelters and bridge or transitional housing, by-right in select commercial, industrial and institutional zoning districts; allow permanent supportive housing by-right in industrial and institutional zoning districts; and establish or revise related definitions, as appropriate; and
- 3) Administrative Procedures
  - a. Add Zoning Code provisions that identify how new uses and unspecified development standards are applicable in specific plans and planned development districts.

#### Surrounding land uses and settings:

The City of Long Beach is adjacent to the following municipalities: City of Los Angeles (Wilmington, Port of Los Angeles), Carson, Compton, Paramount, Bellflower, Lakewood, Hawaiian Gardens, Cypress, Los Alamitos and Seal Beach. It is also adjacent to the unincorporated communities of Rancho Dominguez and Rossmoor. In addition, the City of Signal Hill is completed surrounded by the City of Long Beach.

#### Public agencies whose approval is required:

Long Beach Planning Commission (recommend City Council adopt Negative Declaration 16-19 and approve the Omnibus Zoning Code Amendments – December 2019)

Long Beach City Council (adopt Negative Declaration 16-19 and adopt the Omnibus Zoning Code Amendments – December 2019)

California Coastal Commission (find that the Omnibus Zoning Code Amendments – December 2019 are in conformance with the City's Certified Local Coastal Program)

#### ENVIRONMENTAL FACTORS POTENTIALLY AFFECTED:

The environmental factors checked below would be potentially affected by this project, involving at least one impact that is a "Potentially Significant Impact," as indicated by the checklist on the following pages:

Aesthetics	Greenhouse Gas Emissions	Public Services
Agriculture / Forestry Resources	Hazards and Hazardous Materials	Recreation
Air Quality	Hydrology / Water Quality	Transportation
Biological Resources	Land Use / Planning	Tribal Cultural Resources
Cultural Resources	Mineral Resources	Utilities / Service Systems
Energy	Noise	Wildfire
Geology / Soils	Population / Housing	Mandatory Findings of Significance

#### **DETERMINATION:**

On the basis of this initial evaluation:

- I find that the proposed project COULD NOT have a significant effect on the environment and a NEGATIVE DECLARATION will be prepared.
- ☐ I find that although the proposed project could have a significant effect on the environment, there will not be a significant effect in this case because revisions in the project have been made by or agreed to by the project proponent. A MITIGATED NEGATIVE DECLARATION will be prepared.
- I find that the proposed project MAY have a significant effect on the environment and an ENVIRONMENTAL IMPACT REPORT is required.
- I find that the proposed project MAY have a "potentially significant impact" or "potentially significant unless mitigated" impact on the environment, but at least one effect 1) has been adequately analyzed in an earlier document pursuant to applicable legal standards, and 2) has been addressed by mitigation measures based on the earlier analysis, as described on attached sheets. An ENVIRONMENTAL IMPACT REPORT is required, but it must analyze only the effects that remain to be addressed.
- I find that although the proposed project could have a significant effect on the environment, because all potentially significant effects (a) have been analyzed adequately in an earlier EIR or NEGATIAVE DECLARATION pursuant to applicable standards, and (b) have been avoided or mitigated pursuant to that earlier EIR or NEGATIVE DECLARATION, including revisions or mitigation measures that are imposed upon the proposed project, nothing further is required.

Jennifer Ly Planner

\_\_<u>/2/30/19</u> Date

#### **EVALUATION OF ENVIRONMENTAL IMPACTS**

- 1) A brief explanation is required for all answers except "No Impact" answers that are supported adequately by the information sources a lead agency cites in the parenthesis following each question. A "No Impact" answer is adequately supported if the referenced information sources show that the impact simply does not apply to projects like the one involved (e.g. the project falls outside a fault rupture zone). A "No Impact" answer should be explained where it is based on project-specific factors as well as general standards (e.g. the project will not expose sensitive receptors to pollutants, based on a project specific screening analysis).
- 2) All answers must take account of the whole action involved, including off-site as well as on-site, cumulative as well as project-level, indirect as well as direct, and construction as well as operational impacts.
- 3) Once the lead agency has determined that a particular physical impact may occur, then the checklist answers must indicate whether the impact is potentially significant, less than significant with mitigation, or less than significant. "Potentially Significant Impact" is appropriate if there is substantial evidence that an effect may be significant. If there are one or more "Potentially Significant Impact" entries when the determination is made, an EIR is required.
- 4) "Negative Declaration; Less Than Significant With Mitigation Incorporation" applies where the incorporation of mitigation measures has reduced an effect from "Potentially Significant Impact" to a "Less Than Significant Impact." The lead agency must describe the mitigation measures, and briefly explain how they reduce the effect to a less than significant level (mitigation measures from "Earlier Analysis," as described in (5) below, may be cross-referenced).
- 5) Earlier analyses may be used where, pursuant to the tiering, program EIR, or other California Environmental Quality Act (CEQA) process, an effect has been adequately analyzed in an earlier EIR or Negative Declaration (per Section 15063(c)(3)(D)). In this case, a brief discussion should identify the following:
  - a) Earlier Analysis Used. Identify and state where they are available for review.
  - b) Impacts Adequately Addressed. Identify which effects from the above checklist were within the scope of and adequately analyzed in an earlier document pursuant to applicable legal standards, and state whether such effect were addressed by mitigation measures based on the earlier analysis.
  - c) Mitigation Measures. For effects that are "Less that Significant with Mitigation Measures Incorporated," describe the mitigation measures

which were incorporated or refined from the earlier document and the extent to which they address site-specific conditions for the project.

- 6) Lead agencies are encouraged to incorporate into the checklist references to information sources for potential impacts (e.g., general plans, zoning ordinances). Reference to a previously prepared or outside document should, where appropriate, include a reference to the page or pages where the statement is substantiated.
- 7) Supporting Information Sources: A source list should be attached, and other sources used or individuals contacted should be cited in the discussion.
- 8) This is only a suggested form, and lead agencies are free to use different formats; however, lead agencies should normally address the questions from this checklist that are relevant to a project's environmental effects in whatever format is selected.
- 9) The explanation of each issue should identify:
  - a) the significance criteria or threshold, if any, used to evaluate each question; and
  - b) the mitigation measure identified, if any, to reduce the impact to less than significance.

**I. AESTHETICS.** Except as provided in Public Resources Code Section 21099, would the project:

#### a. Have a substantial adverse effect on a scenic vista?

- Potentially Significant Impact
- Less Than Significant with Mitigation Incorporation

Less Than Significant Impact No Impact


The Project would not result in substantial adverse effects to any scenic vistas. The City topography is relatively flat, with scenic vistas of the ocean to the south and Palos Verdes to the west. In addition, distant views of the San Gabriel and San Bernardino Mountains to the north, as well as the Santa Ana Mountains to the east are occasionally available to the public on days of clear visibility (primarily during the winter months).

The Project involves amendments to Title 21 of the City's Municipal Code (Zoning Ordinance). The purpose of the proposed code amendments is to streamline and clarify development standards across multiple subsections of the City code (refer to the Project Description on pages 1-2 for the "Development Standards" amendments); make changes in land use and provide clarification to land use standards (refer to the Project Description on pages 1-2 for the "Land Use" amendments); and add Zoning Code provisions that identify how new uses and unspecified development standards are applicable in specific plans and planned development districts (refer to the Project Description on pages 1-2 for the "Administrative Procedures" amendment).

Of the proposed code amendments, one of the proposed "Development Standards" amendments would exempt certain non-permanent fabric canopies covering rooftop usable open space from height limitations. This amendment would improve the usability of rooftop usable open space to address quality-oflife considerations by facilitating the temporary creation of shade. The City of Long Beach has already experienced an increased number of extreme heat days and is anticipating the number of days to grow due to climate change. The amendment allowing non-permanent canopies on rooftop usable open space could help residents adapt to these growing number of extreme heat days by reducing indoor air temperatures and thereby potentially facilitate reduced energy demand for air conditioning. The amendment would allow additional height above the established height limits; however, the increase in height would be for nonpermanent fabric canopies and would have negligible impact, thus not affecting scenic vistas. Another one of the proposed "Development Standards" amendments would eliminate prohibitions on storage attics within accessory structures in residential districts; however, this amendment does not change the existing 13-foot height limit on accessory structures and would have no effect on scenic vistas.

While every future development scenario cannot be anticipated at this time, the Project is not anticipated to result in negative impacts to the City's visual environment. Therefore, no further analysis of this environmental issue is necessary.

b. Substantially damage scenic resources, including, but not limited to, trees, rock outcroppings, and historic buildings within a state scenic highway?



There are no designated scenic highways located within the City. No scenic resources, trees or rock outcroppings would be damaged due to Project implementation. There would, therefore, be no impact to any scenic resource and no further analysis is required.

c. In nonurbanized areas, substantially degrade the existing visual character or quality of public views of the site and its surroundings? (Public views are those that are experienced from publicly accessible vantage point). If the project is in an urbanized area, would the project conflict with applicable zoning and other regulations governing scenic quality?

Potentially
Signlficant
Impact

Less Than Significant with Mitigation Incorporation Less Than Significant Impact No Impact

The Project applies to all properties within the City of Long Beach, which is an urbanized area, and is surrounded by other urbanized areas. As discussed in I.a. and I.b., the Project is not anticipated to degrade the existing visual character or quality of public views and is not in conflict with applicable zoning or other regulations governing scenic quality.

#### d. Create a new source of substantial light or glare which would adversely affect day or nighttime views in the area?

	Potentially Significant Impact		Less Than Significant with Mitigation Incorporation		Less Than Significant Impact	$\boxtimes$	No Impact
--	--------------------------------------	--	--	--	------------------------------------	-------------	-----------

All future developments and land use activities would be required to comply with all applicable regulations, including Title 21 of the Long Beach Municipal Code (Zoning Ordinance). The "Land Use" amendments pertaining to aerospace manufacturing, interim housing (e.g. emergency shelters and transitional housing) and permanent supportive housing, and temporary uses for community benefit projects on vacant lots do no change any of the development standards for the zones in which any future projects or land use activities would be located. Title 21 includes development standards that prevent and reduce light and glare and such projects would be required to comply with these standards. Because of existing development standards that address light and glare, no impacts are anticipated, and no further analysis is required.

#### II. AGRICULTURE AND FORESTRY RESOURCES

In determining whether impacts to agricultural resources are significant environmental effects, lead agencies may refer to the California Agricultural Land Evaluation and Site Assessment Model (1997) prepared by the California Dept. of Conservation as an optional model to use in assessing impacts on agriculture and farmland. In determining whether impacts to forest resources, including timberland, are significant environmental effects, lead agencies may refer to information compiled by the California Department of Forestry and Fire Protection regarding the state's inventory of forest land, including the Forest and Range Assessment Project and the Forest Legacy Assessment project; and forest carbon measurement methodology provided in Forest Protocols adopted by the California Air Resources Board. Would the project:

- a. Convert Prime Farmland, Unique Farmland, or Farmland of Statewide Importance (Farmland), as shown on the maps prepared pursuant to the Farmland Mapping and Monitoring Program of the California Resources Agency, to nonagricultural use?
- PotentiallyLess ThanLess ThanNo ImpactSignificantSignificant withSignificantSignificantImpactMitigationImpactIncorporationImpact
- b. Conflict with existing zoning for agricultural use, or a Williamson Act contract?
- Potentially Significant Impact

7

- ] Less Than Significant with Mitigation Incorporation
- ] Less Than Significant Impact
- No Impact
- c. Conflict with existing zoning for, or cause rezoning of, forest land (as defined in Public Resources Code Section 12220(g)), timberland (as defined by Public Resources Code Section 4526), or timberland zoned Timberland Production (as defined by Government Code Section 51104(g))?

Negative Declaration ND 16-19 City of Long Beach Omnibus Zoning Code Amendments – December 2019

	Potentially Significant Impact		Less Than Significant with Mitigation Incorporation		Less Than Significant Impact		No Impact
	esult in the lorest use?	loss	of forest land o	r con	version of t	forest	land to non-
	Potentially Significant Impact		Less Than Significant with Mitigation Incorporation		Less Than Significant Impact	$\boxtimes$	No Impact
lo	ocation or na	ature	ges in the existi , could result ir conversion of for	i cor	nversion of	Farmla	and, to non-
	Potentially Significant Impact		Less Than Significant with Mitigation Incorporation		Less Than Significant Impact	$\boxtimes$	No Impact

For Sections II. a., b., c., d. and e. - There are no agricultural zones within the City of Long Beach, which is an urbanized community, surrounded by other urbanized areas. Given that there are no agricultural zones in the City, the Project would have no effect upon agricultural resources within the City of Long Beach or any other neighboring city or within the County.

#### III. AIR QUALITY

The South Coast Air Basin is subject to some of the worst air pollution in the nation, attributable to its topography, climate, meteorological conditions, large population base, and dispersed urban land use patterns.

Air quality conditions are affected by the rate and location of pollutant emissions and by climatic conditions that influence the movement and dispersion of pollutants. Atmospheric forces such as wind speed, wind direction, and air temperature gradients, along with local and regional topography, determine how air pollutant emissions affect air quality.

The South Coast Air Basin has a limited capability to disperse air contaminants because of its low wind speeds and persistent temperature inversions. In the Long Beach area, predominantly daily winds consist of morning onshore airflow from the southwest at a mean speed of 7.3 miles per hour and afternoon and evening offshore airflow from the northwest at 0.2 to 4.7 miles per hour with little variability between seasons. Summer wind speeds average slightly higher than winter wind speeds. The prevailing winds carry air contaminants northward and then eastward over Whittier, Covina, Pomona and Riverside.

The majority of pollutants found in the Los Angeles County atmosphere originate from automobile exhausts as unburned hydrocarbons, carbon monoxide, oxides of nitrogen and other materials. Of the five major pollutant types (carbon monoxide, nitrogen oxides, reactive organic gases, sulfur oxides, and particulates), only sulfur oxide emissions are produced mostly by sources other than automobile exhaust.

Where available, the significance criteria established by the applicable air quality management district or air pollution control district may be relied upon to make the following determinations. Would the project:

#### a. Conflict with or obstruct implementation of the applicable air quality plan?

	Potentially Significant Impact		Less Than Significant with Mitigation Incorporation		Less Than Significant Impact		No Impact
--	--------------------------------------	--	--	--	------------------------------------	--	-----------

The Southern California Association of Governments (SCAG) has determined that if a project is consistent with the growth forecasts for the subregion in which it is located, it is consistent with the South Coast Air Quality Management District (SCAQMD) Air Quality Management Plan (AQMP), and regional emissions are mitigated by the control strategies specified in the AQMP. The purpose of the proposed code amendment is in part to update and reconcile sections of the Zoning Code that are outdated or incongruent with current planning practices and to better align development regulations in the City with current land use trends and to better implement adopted policies. For example, the proposed "Land Use" amendments clarify regulations for the remnant Office Commercial and Highway Commercial zones that have been phased out and clarify in which industrial zones commercial/personal storage uses are permitted. Additionally, the proposed "Administrative Procedures" amendment includes provisions that identify how new uses and unspecified development standards are applicable in specific plans and planned development districts.

The Project would generally better align development regulations in the City with current land use trends and facilitate more efficient land use patterns. The proposed "Land Use" amendments would permit interim housing by-right to commercial, industrial, and institutional zoning districts and permanent supportive housing in industrial and institutional districts and also allow by-right aerospace manufacturing in industrial zones and Planned Development Districts/Specific Plans that are industrial in character. This better aligns development regulations with areas of the City around the Long Beach Airport that have historically hosted aerospace manufacturing uses. Overall, the Project does not introduce uses that are materially different from those otherwise permitted in the respective zoning

districts. The Project does not change allowable density, intensity, or height in existing zoning districts. Furthermore, limitations are placed on the uses that reduce potential impacts and include performance standards that ensure compatibility of proposed uses with surrounding uses. For example, the proposed amendment that would permit temporary use of vacant lots for uses that provide a community benefit places limits on the types of uses that are permitted on a temporary basis; limits applicants to those that have a partnership with the City (i.e. limits exclusively for-profit, commercial activities); and requires clean-up and maintenance of the lots on which they are located for the duration of the use. Furthermore, the uses are only permitted by an action of the Zoning Administrator who has the authority to place conditions on the uses to ensure their compatibility and to revoke such uses if they become a nuisance or violate conditions. Additionally, temporary activating uses are not permanent and are subject to time limitations.

The Project will not increase development potential, rather some of the amendments are more protective of the environment. For example, the proposed "Development Standard" amendment that would exempt changes of use to satellite publicly run, post-secondary educational uses from parking requirements when proposed in existing buildings on commercially zoned properties located within one-half mile of public transit would facilitate reuse of existing vacant storefront and discourage driving to these uses in areas with viable public transportation options, which can reduce vehicle trips. Overall, it is anticipated that the Project will facilitate more efficient land uses and thereby less pollution. For example, under the proposed "Development Standard" amendment, certain non-permanent fabric canopies covering rooftop usable open space would be exempt from height limitations, assisting residents in adapting to the effects of climate change by creating shade structures that could be an alternative to the use of air conditioning and help the City meet state greenhouse gas reduction goals and facilitate adaptation.

The total amount of future development was contemplated in the General Plan, SCAG Regional Transportation Plan/Sustainable Communities Strategy (RTP/SCS), and the resulting AQMP which was based on the RTP/SCS. Buildout consistent with the projections within the AQMP does not create impacts beyond those already analyzed in the RTP/SCS and AQMP. Since this Project does not propose any specific developments or increase the height, density, or intensity of land uses in a matter that would conflict with the SCAG growth forecasts, it would be consistent with the AQMP and therefore no further analysis is required.

b. Result in a cumulatively considerable net increase of any criteria pollutant for which the project region is non-attainment under an applicable federal or state ambient air quality standard?

Negative Declaration ND 16-19
City of Long Beach Omnibus Zoning Code Amendments – December 2019

	Potentlally Significant Impact		Less Than Significant with Mitigation Incorporation	$\boxtimes$	Less Than Significant Impact		No Impact
--	--------------------------------------	--	--	-------------	------------------------------------	--	-----------

Implementation of the Project would not lower air quality standards or contribute to an air guality violation. The purpose of the proposed code amendment is to a) existing standards modernize development (Development Standards amendments); b) update regulations for certain land uses (Land Use amendments); and c) clarify the application of unspecified development standards and new uses in specific plans and planned development districts (Administrative Procedures amendments). This code amendment allows uses similar to those permitted in the Zoning Code and that already exist within the City, and does not increase the allowable density, intensity, or height. Therefore, Project would not impact air quality and no further environmental analysis is required.

#### c. Expose sensitive receptors to substantial pollutant concentrations?

Potentially Significant Impact

Less Than Significant with Mitigation Incorporation Less Than Significant Impact No Impact

The CEQA Air Quality Handbook defines sensitive receptors as children, athletes, elderly and sick individuals that are more susceptible to the effects of air pollution than the population at large. Facilities that serve various types of sensitive receptors, including, schools, hospitals, and senior care centers, are located throughout the City. Generally, the proposed land use provisions clarify use regulations and the zones to which they are applicable and do not introduce new uses that vary significantly from those already found within the City and that are permitted in the respective zones. More specifically, the Project establishes or revises definitions and regulations pertaining to interim housing, such as emergency shelters and bridge or transitional housing, and permanent supportive housing, which are facilities that may serve children and seniors, people with existing health conditions, among others. Any future discretionary project within the City would be evaluated individually and may incorporate conditions including site planning conditions or mitigation measures as appropriate. Any future development projects would also subject to operating standards and conditions specific to their uses and are not generally anticipated to generate substantial pollutants nor increase exposure by sensitive receptors. The proposed "Land Use" amendment that would facilitate aerospace manufacturing restricts these uses to industrial zoning districts in the City. Please see Sections III.a. and b. above for further discussion.

d. Result in other emissions (such as those leading to odors) adversely affecting a substantial number of people?

Negative Declaration ND 16-19	
City of Long Beach Omnibus Zoning Code Amendments – December 2019	

Potentially Significant

Impact

Less Than Significant with Mitigation Incorporation Less Than Significant Impact

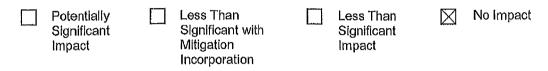
 $\boxtimes$ 

No Impact

Land uses associated with odor complaints typically include agricultural uses, wastewater treatment plants, food processing plants, chemical plants, composting, refineries, landfills, dairies, and fiberglass molding. Potential sources of odors during construction include use of architectural coatings and solvents, and diesel-powered construction equipment. SCAQMD Rule 1113 limits the amount of volatile organic compounds (VOCs) from architectural coatings and solvents, which lowers odorous emissions. The Project would not allow operations that could directly or indirectly result in any significant adverse odors or intensification of odors beyond those typically associated with construction activities. The proposed "Land Use" amendments pertaining to aerospace manufacturing limit these activities to industrial areas of the City, and are not anticipated to impact surrounding residential uses. Additionally, any future discretionary project would include project-specific conditions of approval that minimize its impact on surrounding areas. No further environmental analysis is necessary.

#### IV. BIOLOGICAL RESOURCES. Would the project?

a. Have a substantial adverse impact, either directly or through habitat modifications, on any species identified as a candidate, sensitive, or special status species in local or regional plans, policies, or regulations, or by the California Department of Fish and Game or U.S. Fish and Wildlife Service?



Wildlife habitats within the City are generally limited to parks, nature preserves, and water body areas. The Project would not promote activities that would remove or impact any existing or planned wildlife habitats. No further environmental analysis is required.

b. Have a substantial adverse effect on any riparian habitat or other sensitive natural community identified in local or regional plans, policies, regulations or by the California Department of Fish and Game or U.S. Fish and Wildlife Service?

Potentially Significant Impact


Less Than
Significant with
Mitigation
Incorporation

Less Than Significant Impact

No Impact

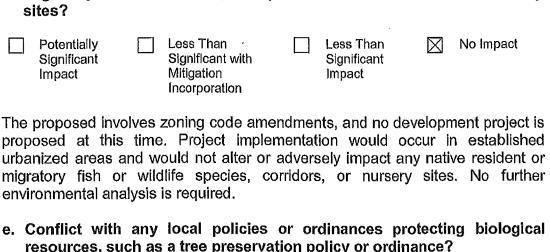
Implementation of the Project would occur in established urbanized areas and would not remove or impact any riparian habitat or other sensitive natural communities. No further environmental analysis is required.

c. Have a substantial adverse effect on federally protected wetlands as defined by Section 404 of the Clean Water Act (including, but not limited to, marsh, vernal pool, coastal, etc.) through direct removal, filling, hydrological interruption, or other means?



Future implementation of the Project would occur in established urbanized areas and would not promote or involve alteration of any protected wetland areas. No further environmental analysis is required.

d. Interfere substantially with the movement of any native resident or migratory fish or wildlife species or with established native resident or



migratory wildlife corridors, or impede the use of native wildlife nursery

#### resources, such as a tree preservation policy or ordinance?




Less	Than
Sign	ificant with
Mitig	ation
Inco	rporation

 $\boxtimes$ No Impact

Project implementation would be consistent with the General Plan and in conformity with all local policies and regulations. It would not alter or eliminate any existing or future policy or ordinance protecting biological resources. No further environmental analysis is required.

#### f. Conflict with the provisions of an adopted Habitat Conservation Plan, or other approved local, regional, or state habitat conservation plan?



The Project would not have any adverse effects on any existing or future habitat conservation plans. Please see Sections IV.a. through e. above for further discussion.

Negative Declaration ND 16-19 City of Long Beach Omnibus Zoning Code Amendments – December 2019

#### V. CULTURAL RESOURCES. Would the project:

#### a. Cause a substantial adverse change in the significance of a historical resource pursuant to Section §15064.5?

- Potentially Significant Impact
- Less Than Significant with Mitigation Incorporation
- Less Than Slgnificant Impact

No Impact

ţ

The City of Long Beach is an urbanized community and nearly all properties within the City (except for areas such as protected park lands) have been previously disturbed and/or developed. The Project would not promote, encourage, or enable activities that could remove, degrade, or in any way adversely impact local historic resources. Instead, the proposed Development Standards amendments related to eliminating prohibitions on storage attics within accessory structures in residential districts would better protect any existing historic resources by allowing greater storage capacity within an accessory structure instead of potentially adding bulk and mass that can negatively impact historic resources, if additional square footage is constructed. Additionally, the amendment involving exempting parking requirements for change of use satellite publicly run, post-secondary educational uses facilitates the use of existing vacant structures which can in some instances have the added benefit of preserving cultural resources. No further environmental analysis is required.

#### b. Cause a substantial adverse change in the significance of an archaeological resource pursuant to Section §15064.5?

Potentially Significant Impact

Less Than	
Significant with	
Mitigation	
Incorporation	

Less Than 🛛 No Impact Significant Impact

Implementation of the Project would not result in any specific construction activities involving extensive excavation, and therefore is not anticipated to affect or destroy any archaeological resources due to its geographic location. The proposed zoning code amendments do not lessen existing legal protections of archaeological resources nor tribal consultation requirements on individual projects. Please see Section V.a. above for further discussion.

c. Disturb any human remains, including those interred outside of formal cemeteries?

Negative Declaration ND 16-19 City of Long Beach Omnibus Zoning Code Amendments – December 2019

Potentially Significant Impact	Less Than Significant with Mitigation Incorporation	Less Than Significant Impact	🔀 No Impact
--------------------------------------	--	------------------------------------	-------------

The Project does not propose any activities that would involve extensive excavation that could result in the disturbance of any designated cemetery or other burial ground or place of interment. Please see Sections V.a. through b. for further discussion.

#### VI. ENERGY. Would the project:

### a. Result in potentially significant environmental impact due to wasteful, inefficient, or unnecessary consumption of energy resources, during project construction or operation?

	nlficant
--	----------

The Project involves Zoning Code amendments; no development project is proposed at this time. The project includes amendments to existing regulations to permit increased height to accommodate non-permanent fabric canopies covering rooftop, usable open space. This facilitates the creation of shade, potentially reducing indoor air temperatures as well as mitigating urban heat island conditions. This could reduce energy demand from air conditioning, and thereby greenhouse gas emissions helping reduce the impacts of climate change. Any future development projects and land use activities subject to the provisions of this Project would be required to comply with all applicable regulations, including Long Beach Municipal Code Title 21 (Long Beach Zoning Ordinance) and Part 6 (California Energy Code) of Title 24 (California Building Standards Code). Since Project implementation would not directly or indirectly result in wasteful, inefficient, or unnecessary consumption of energy resources, during project construction or operation, no further analysis is required.

#### b. Conflict with or obstruct a state or local plan for renewable energy efficiency?

Potentially Significant	Less Than Significant with Mitigation Incorporation		Less Than Significant Impact		No Impact
-------------------------	--	--	------------------------------------	--	-----------

The Project would not conflict with or obstruct a state or local plan for renewable energy or energy efficiency—see Section VI.a. above.

#### VII. GEOLOGY AND SOILS. Would the project:

- a. Directly or indirectly cause potential adverse effects, including the risk of loss, injury, or death involving:
  - i) Rupture of a known earthquake fault, as delineated on the most recent Alquist-Priolo Earthquake Fault Zoning Map Issued by the State Geologist for the area or based on other substantial evidence of a known fault? Refer to Division of Mines and Geology Special Publication 42.
- Potentially Significant Impact

Less Than Significant with Mitigation Incorporation Less Than Significant Impact No Impact

Per Plate 2 of the Seismic Safety Element of the General Plan, the most significant fault system in the City is the Newport-Inglewood fault zone. This fault zone runs in a northwest to southeast angle across the southern half of the City. The Project involves amendments to the City's zoning code and does not involve any construction.

All land uses subject to the provisions of this Project would be required to comply with applicable building codes that account for the possibility of seismic events. No further environmental analysis is necessary.

#### ii) Strong selsmic ground shaking?

Potentially Significant Impact Less Than Significant with Mitigation Incorporation Less Than Significant Impact

No Impact

The proposed project involves Zoning Code amendments; no development project is proposed at this time. The Newport-Inglewood fault zone could create substantial ground shaking if a seismic event occurred along that fault. Similarly, a strong seismic event on any other fault system in Southern California has the potential to create considerable levels of ground shaking throughout the City. However, numerous variables determine the level of damage to a specific location. Given these variables, it is not possible to determine the level of damage that may occur on the site during a seismic event. All land uses must conform to all applicable State and local building codes relative to seismic safety. Please see Section VII.a.i. above for further discussion.

#### iii) Selsmic-related ground failure, including liquefaction?

Potentially Significant

Impact

- Less Than Significant with Mitigation Incorporation
- Less Than Significant Impact

No Impact

Per Plate 7 of the Seismic Safety Element, most of the City is in areas of either minimal or low liquefaction potential. The only exceptions are in the southeastern portion of the City, where there is significant liquefaction potential, and the western portion (most of the area west of Pacific Avenue and south of the 405 freeway), where there is either moderate or significant liquefaction potential. The proposed Project involves Zoning Code amendments and does not propose a development project. Therefore, the proposed project would not result in a seismic-related ground failure, including liquefaction. Please see Section VII.a.i. above for further discussion.

X

#### iv) Landslides?

Potentially Significant Impact Less Than Significant with Mitigation Incorporation Less Than Significant Impact

No Impact

Per the Seismic Safety Element, the City is relatively flat and characterized by slopes that are not high (less than 50 feet) or steep (generally sloping flatter than 1-1/2:1, horizontal to vertical). The State Seismic Hazard Zone map of the Long Beach Quadrangle indicates that the lack of steep terrain (except for a few slopes on Signal Hill and Reservoir Hill) results in only about 0.1 percent of the City lying within the earthquake-induced landslide zone for this quadrangle. Therefore, no impact would be expected and no further environmental analysis is required. Please see Section VII.a.i. above for further discussion.

#### b. Result in substantial soil erosion or the loss of topsoil?

Potentially Significant Impact Less Than Significant with Mitigation Incorporation

Less Than Significant Impact No Impact

The proposed Project involves Zoning Code amendments. No development is proposed at this time. Future development projects would be required to adhere to all applicable construction standards regarding erosion control, including best management practices to minimize runoff and erosion impacts from earth-moving activities such as excavation, recontouring and compaction. No further environmental analysis is necessary.

c. Be located on a geologic unit or soil that is unstable, or that would become unstable as a result of the project, and potentially result in onor off-site landslide, lateral spreading, subsidence, liquefaction or collapse?

Significant Significant with S	Less Than No Impa Significant Impact	CI
--------------------------------	--	----

Please see Section VII.b. above for discussion. All land uses subject to the regulations of the Project would be constructed in compliance with all applicable building code requirements regarding soil stability.

d. Be located on expansive soil, as defined in Table 18-1-B of the Uniform Building Code (1994), creating substantial direct or indirect risks to life or property?

Potentially Significant Impact	Less Than Significant with Mitigation Incorporation	Less Signif Impac	ficant	No Impact
--------------------------------------	--	-------------------------	--------	-----------

Please see Sections VII.b. and c. above for explanation.

e. Have soils incapable of adequately supporting the use of septic tanks or alternative wastewater disposal systems where sewers are not available for the disposal of wastewater?

	Potentlally Significant Impact		Less Than Significant with Mitigation Incorporation		Less Than Significant Impact	$\boxtimes$	No Impact
--	--------------------------------------	--	--	--	------------------------------------	-------------	-----------

The entire City is served by an existing sewer system and therefore, has no need for septic tanks or any other alternative wastewater disposal systems. No further environmental analysis is required.

f. Directly or indirectly destroy a unique paleontological resource or site or unique geologic feature?

Potentially Less Than Significant Significant with Impact Mitigation Incorporation		Less Than Significant Impact
---	--	------------------------------------

No Impact

The Project involves amendments to the City's zoning code and does not propose any excavation or construction and, as such, is not expected to adversely impact any paleontological resources or geologic features.

#### VIII. GREENHOUSE GAS EMISSIONS. Would the project?

- a. Generate greenhouse gas emissions, either directly or indirectly, that may have a significant impact on the environment?
  - Potentially Significant Impact
- Less Than Significant with Mitigation Incorporation
- Less Than Significant Impact

No Impact

California is a substantial contributor of global greenhouse gases (GHGs), emitting over 400 million tons of carbon dioxide per year. Climate studies indicate that California is likely to see an increase of three to four degrees Fahrenheit over the next century. Methane is also an important GHG that potentially contributes to global climate change. GHGs are global in their effect, which is to increase the earth's ability to absorb heat in the atmosphere. As primary GHGs have a long lifetime in the atmosphere, accumulate over time, and are generally well-mixed, their impact on the atmosphere is mostly independent of the point of emission.

The Project would not result in direct or indirect GHG impacts. The Project would not result in any new construction, nor does it increase development potential in the City. By expanding the range of allowable uses and clarifying the applicability of development regulations in Specific Plans and Planned Development Districts, the proposed amendments have the potential to encourage more efficient use of the City's existing commercial, industrial, and institutional zones. This could allow more people to both live and work within the City and potentially contribute to an overall reduction in Vehicle Miles Traveled (VMT). For example, the "Land Use" amendment involving aerospace manufacturing uses encourages the restoration of aerospace manufacturing uses in areas surrounding the Long Beach Airport, potentially creating local jobs as well as supporting the efficient movement of goods, thereby potentially helping reduce VMTs. Likewise, the "Land Use" amendment pertaining to reduced parking requirements related to satellite publicly run, post-secondary educational uses located within one-half mile of public transit may also result in decreased VMT, because it would facilitate reuse of existing vacant storefronts and could discourage driving to these uses in areas with viable public transportation options. Finally, the proposed "Development Standards" amendments would facilitate the use of nonpermanent fabric canopies to shade rooftop usable open space, potentially resulting in a reduction of indoor air temperatures and thus fewer emissions from energy use that would otherwise be needed for air conditioning. No further environmental analysis is needed.

b. Conflict with an applicable plan, policy, or regulations adopted for the purpose of reducing the emissions of greenhouse gases?

	Potentially Significant Impact		Less Than Significant with Mitigation Incorporation		Less Than Significant Impact		No Impact
--	--------------------------------------	--	--	--	------------------------------------	--	-----------

Please see Section VIII.a. above for discussion. The Project would not permit any land use operations that would conflict with any plans, policies or regulations related to the reduction of GHG emissions. No further environmental analysis is needed.

#### IX. HAZARDS AND HAZARDOUS MATERIALS. Would the project:

a. Create a significant hazard to the public or the environment through the routine transport, use, or disposal of hazardous materials?

Potentially Significant Impact

Less Than Significant with Mitigation Incorporation

 $\square$ Less Than Significant Impact

No Impact

Any future land uses or activities subject to the provisions of this Project that involve the handling and disposal of hazardous or potentially hazardous materials would be required to fully comply with Long Beach Municipal Code Sections 8.86 through 8.88, as well as all existing State safety regulations. No further environmental analysis is required.

b. Create a significant hazard to the public or the environment through reasonably foreseeable upset and accident conditions involving the release of hazardous materials into the environment?

Potentially Significant Impact	Less Than Significant with Mitigation Incorporation		₋ess Than Signlficant mpact		No Impact
--------------------------------------	--	--	-----------------------------------	--	-----------

Please see Section IX.a. above for discussion.

c. Emit hazardous emissions or handle hazardous or acutely hazardous materials, substances, or waste within one guarter-mile of an existing or proposed school?

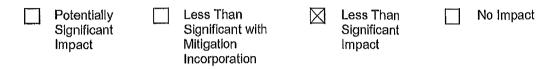
Potentially Less Than М Significant with Significant Impact Mitigation Impact Incorporation

Less Than Significant

No Impact

Please see Section IX.a. and IX.b. above for discussion. The "Land Use" amendments pertaining to aerospace manufacturing do not change the underlying zoning regulations that would apply to any future land uses. These activities continue to be restricted to industrial areas of the City that are generally zoned to be separate from schools, and would be subject to existing operational standards designed to reduce impacts from hazardous emissions.

d. Be located on a site which is included on a list of hazardous materials sites compiled pursuant to Government Code Section 65962.5 and, as a result, would it create a significant hazard to the public or the environment?



The Hazardous Waste and Substances Sites (Cortese) List is a planning document used by the State, local agencies, and developers to comply with CEQA requirements in providing information about the location of hazardous materials release sites. Any future land uses that would be regulated by the provisions of this Project would not be permitted to create any significant hazards to the public or the environment by operating at a location included in the Cortese List. Please see Section IX.a. above for further discussion.

e. For a project located within an airport land use plan or, where such a plan has not been adopted, within two miles of a public airport or public use airport, would the project result in a safety hazard for people residing or working in the project area?

	Potentially Significant Impact		Less Than Signlficant with Mitigation Incorporation		Less Than Slgnificant Impact		No Impact
--	--------------------------------------	--	--	--	------------------------------------	--	-----------

The Long Beach Airport is located within the City, just north of the 405 freeway between Cherry Avenue and Lakewood Boulevard. The Project would not alterair traffic patterns or encourage future developments that could conflict with established Federal Aviation Administration (FAA) flight protection zones. All future development near the Long Beach Airport would be in compliance with all applicable local and FAA requirements. The Project would encourage the establishment of aerospace manufacturing uses in industrial zones and in the Planned Development Districts immediately surrounding the Long Beach Airport, as such uses would be compatible with the airport and appropriate in industrial zones in the City and those Planned Development Districts that are industrial in nature. Please see Section IX.a. above for further discussion.

f. Impair implementation of or physically interfere with an adopted emergency response plan or emergency evacuation plan?

	Potentially Significant Impact		Less Than Significant with Mitigation Incorporation		Less Than Significant Impact	$\boxtimes$	] No Impact
--	--------------------------------------	--	--	--	------------------------------------	-------------	-------------

The Project would not encourage or otherwise set forth any policies or recommendations that could potentially impair implementation of or physically interfere with an adopted emergency response plan or emergency evacuation plan. No further environmental analysis is required.

# g. Expose people or structures, either directly or indirectly, to a significant risk of loss, injury or death involving wildland fires?

Potentially Significant Impact Less Than Significant with Mitigation Incorporation

Less Than Significant	$\triangleright$
Impact	

No Impact

The City is a highly urbanized community and there are no properties located adjacent to wild lands and there is no risk of exposing people or structures to a significant risk of loss, injury or death involving wildland fires. No further environmental analysis is required.

# X. HYDROLOGY AND WATER QUALITY. Would the project:

The Federal Emergency Management Agency (FEMA) has produced a series of Flood Insurance Rate Maps (FIRMs) designating potential flood zones (based on the projected inundation limits as well as the 100-year flood as delineated by the U.S. Army Corps of Engineers).

a. Violate any water quality standards or waste discharge requirements or otherwise substantially degrade surface or groundwater quality?

Potentially Significant Impact Less Than Significant with Mitigation Incorporation

Less Than Significant Impact No Impact

The proposed "Land Use" amendments pertaining to aerospace manufacturing, interim and permanent supportive housing, and temporary uses for community benefit projects on vacant lots remain subject to the regulations of their respective zoning districts, are comparable to the types of uses and intensities typically found in that zoning district, and do not change the development potential. The Project does not introduce uses that are materially different those otherwise permitted in the respective zoning districts. The Project does not change allowable density, intensity, or height in existing zoning districts. The Project would be consistent with all chapters of the General Plan, including the

Conservation Element. activities subject to the provisions of this Project would be required to be in full compliance with all applicable federal, State, and local water quality standards and regulations. No further environmental analysis is required.

b. Substantially decrease groundwater supplies or interfere substantially with groundwater recharge such that the project may impede sustainable groundwater management of the basin?

	Potentially Significant Impact		Less Than Significant with Mitigation Incorporation		Less Than Significant Impact		No Impact
--	--------------------------------------	--	--	--	------------------------------------	--	-----------

Please see Section X.a. above for discussion. The City is a highly urbanized community with the water system infrastructure fully in place to accommodate future development consistent with the General Plan.

- c. Substantially alter the existing drainage pattern of the site or area, including through the alteration of the course of a stream or river or through the addition of impervious surfaces, in a manner which would:
  - i) result in a substantial erosion or siltation on- or off-site;

Potentially Significant Impact

Less Than
Significant with
Mitigation
Incorporation

Less Than Significant Impact No Impact

 $\mathbf{X}$ 

The Project does not encourage or enable any alterations to existing draining patterns or to the course of streams or rivers. Please see Section X.a. above for discussion.

ii) substantially increase the rate or amount of surface runoff in a manner which would result in flooding on- or off-site;

Potentially Significant Impact

Less Than
Significant with
Mitigation
Incorporation

Less Than X Significant Impact

No Impact

Please see Sections X.a. and c. above for discussion. Future development will continue to be subject to all applicable regulations that require new development and redevelopment projects that create, add, or replace 500 square feet or more to comply with Low Impact Development (LID) to manage stormwater runoff.

existing	contribute runoff wate or planned stormw al sources of polluted	ater drainage sys					
Potentially Significant Impact	Less Than Significant with Mitigation Incorporation	Less Than Significant Impact	🔀 No Impact				
Please see Sections X.a. and c. above for discussion. The City's existing storm water drainage system is adequate to accommodate runoff from any future land uses subject to the provisions of this Project. The Project would not adversely affect provisions for retention and infiltration of stormwater consistent with the City's LID policies.							
iv) impede d	or redirect flood flows	?					
Potentially Significant Impact	Less Than Significant with Mitigation Incorporation	Less Than Significant Impact	🔀 No Impact				
Please see S	Section X.a. and c. abov	e for discussion.					
d. In flood hazard, tsunami, or seiche zones, would the project risk release of pollutants due to project inundation?							
Detentially Significant Impact	Less Than Significant with Mitigation Incorporation	Less Than Significant Impact	No Impact				

According to Plate 11 of the Seismic Safety Element, most of Long Beach is not within a zone susceptible to tsunami run up or seiche and strong currents. Potential tsunami hazards would be limited to properties and public improvements near the coastline, while harbor and channel areas would be susceptible to seiche and strong currents. While the identified areas can be susceptible to inundation associated with such natural events, any future development project would be subject the regulations of the zoning district where it is located. Development standards are in place to help mitigate flood risk for development projects located in flood zones, such as measuring height from Base Flood Elevation. The Project itself, which consists of regulatory changes that include a) modernizing existing development standards ("Development Standards" amendments); b) updating regulations for certain land uses ("Land Use" amendments); and c) adding provisions that identify how new uses and unspecified development standards are applicable in specific plans and planned development districts ("Administrative Procedures" amendments) across multiple subsections of the City code, would not risk release of pollutants due to project inundation; therefore, no further environmental analysis is required.

#### e. Conflict with or obstruct implementation of a water quality control plan or sustainable groundwater management plan?

	Potentially Significant Impact		Less Than Significant with Mitigation Incorporation		Less Than Significant Impact		No Impact
--	--------------------------------------	--	--	--	------------------------------------	--	-----------

The Project would not directly or indirectly conflict with or obstruct implementation of a water quality control plan or sustainable groundwater management plan—see Section X.a. above.

# XI. LAND USE AND PLANNING. Would the project:

# a. Physically divide an established community?

Potentially Significant Impact Less Than Significant with Mitigation Incorporation Less Than Significant Impact No Impact

The Project involves zoning code amendments to Title 21 (Zoning Ordinance) of the Long Beach Municipal Code. No development is proposed at this time. As such, the Project would not directly or indirectly divide any established community. Overall, the Project does not introduce uses that are materially different from those otherwise permitted in the respective zoning districts. The Project does not change allowable density, intensity, or height in existing zoning districts. Furthermore, regulations are placed on the uses that are intended to reduce potential impacts. The "Land Use" amendments include limitations and performance standards that ensure compatibility of uses with surrounding uses. For example, the "Land Use" amendment dealing with temporary uses for community benefit projects on vacant lots creates a process in which the Zoning Administrator has the authority to place conditions on temporary uses as appropriate and can revoke a permit if there is a violation of conditions. Additionally, temporary activating uses are subject to time limitations throughout which conditions may be modified to ensure compatibility with surrounding uses. No further environmental analysis is required.

b. Cause a significant environmental impact due to conflict with any land use plan, policy, or regulation adopted for the purpose of avoiding or mitigating an environmental effect?

Negative Declaration ND 16-19	
City of Long Beach Omnibus Zoning Code Amendments – December 2019	

Potentially
 Significant
 Impact

Less Than Significant with Mitigation Incorporation

Less Than Significant Impact

 $\square$ 

No Impact

See Section XI.a. above for discussion. The Project would not conflict with the Citv's General Plan. Local Coastal Program, or any other applicable land use plans and policies. Rather, the Project is consistent with goals and objectives in the existing Land Use Element, specific policies in the Mobility Element pertaining to efficient movement of goods and Vehicle Miles Traveled (VMT) reduction. as well as short-term extreme heat adaptation strategies contained in the City's draft Climate Action and Adaptation Plan (CAAP). By updating and clarifying allowable land uses, the proposed amendments have the potential to encourage more efficient use of the City's existing commercial, industrial, and institutional zoning districts, potentially generating local jobs and facilitating more people both living and working within the City, and thereby, contribute to an overall reduction in VMT. Additionally, the "Development Standards" amendment that involves exemption from parking requirements satellite publicly run, post-secondary educational uses that are located within one-half mile of public transit may facilitate reuse of existing vacant storefront and discourage driving to these uses in areas with viable public transportation options, which can reduce vehicle trips. Finally, the proposed amendments would facilitate the use of non-permanent fabric canopies for shade in rooftop usable open space, potentially resulting in decreased urban heat island conditions and thus fewer emissions from energy consumption for air conditioning. Impacts to existing local regulations would, therefore, be less than significant.

#### XII. MINERAL RESOURCES. Would the project:

Historically, the primary mineral resources within the City of Long Beach have been oil and natural gas. However, oil and gas extraction operations have diminished over the last century as the resources have become depleted. Today, extraction operations continue but on a reduced scale compared to past levels.

#### a. Result in the loss of availability of a known mineral resource that would be of value to the region and the residents of the state?

Potentially Significant Impact	Less Than Significant with Mitigation Incorporation	Less Than Significant Impact	$\boxtimes$	No Impact
	noorporación			

The Project does not propose any alteration of local mineral resource land uses, and there are no mineral resource activities that would be altered or displaced by Project implementation. No further discussion is required.

b. Result in the loss of availability of a locally-important mineral resource recovery site delineated on a local general plan, specific plan or other land use plan?

Potentially Significant Impact Less Than Significant with Mitigation Incorporation Less Than Significant Impact No Impact

1

Please see Section XII.a. above for discussion.

#### XIII. NOISE. Would the project result in:

Noise is defined as unwanted sound that disturbs human activity. Environmental noise levels typically fluctuate over time, and different types of noise descriptors are used to account for this variability. Noise level measurements include intensity, frequency, and duration, as well as time of occurrence.

Some land uses are considered more sensitive to ambient noise levels than other uses due to the amount of noise exposure and the types of activities involved. Residences, motels, hotels, schools, libraries, churches, nursing homes, auditoriums, parks and outdoor recreation areas are more sensitive to noise than are commercial and industrial land uses.

a. Generation of a substantial temporary or permanent increase in ambient noise levels in the vicinity of the project in excess of standards established in the local general plan or noise ordinance, or applicable standards of other agencies? Potentially Significant Impact Less Than Significant with Mitigation Incorporation Less Than Significant Impact No Impact

The Project involves amendments to the City's Zoning Code and does not propose any construction projects at this time. New land uses that would be permitted as a result of the Project are accompanied by operational performance standards and use limitations that are intended to reduce potential impacts of these uses. For example, for the "Land Use" amendment dealing with temporary activating uses, the use is permitted with the approval of the Zoning Administrator who may place conditions on the use as appropriate to address potential impacts, such as noise.

Future construction activities related to the provisions of this Project could involve various types of short-term noise impacts from trucks, earth-moving equipment, and paving equipment. However, all construction activities and land use operations must be performed in compliance with the City's Noise Ordinance. Project implementation would not alter the Noise Ordinance provisions or exempt any future land uses or improvements from local noise controls. The local Noise Ordinance would continue to regulate all future land use construction and operational noise levels. No further environmental analysis of this issue is necessary.

# b. Generation of excessive groundborne vibration or groundborne noise levels?

Potentially Significant Impact Less Than Significant with Mitigation Incorporation Less Than Significant Impact

No Impact

Please see Section XIII.a. above for discussion. Project implementation would occur in compliance with local noise and vibration controls.

c. For a project located within the vicinity of a private airstrip or airport land use plan or, where such a plan has not been adopted, within two miles of a public airport or public use airport, would the project expose people residing or working in the project area to excessive noise levels?

 $\boxtimes$ 

Potentially Significant Impact Less Than Significant with Mitigation Incorporation Less Than Significant Impact No Impact

The Long Beach Airport is located within the City just north of the 405 freeway between Cherry Avenue and Lakewood Boulevard. All future development near the Long Beach Airport would be in compliance with all applicable local and FAA requirements. The Project would not alter air traffic patterns or encourage developments that could conflict with established Federal Aviation Administration (FAA) flight protection zones. No further environmental analysis is necessary.

#### XIV. POPULATION AND HOUSING. Would the project:

The City of Long Beach is the second largest city in Los Angeles County. At the time of the 2000 Census, Long Beach had a population of 461,522, which was a 7.5 percent increase from the 1990 Census. The 2010 Census reported a total City population of 462,257.

# a. Induce substantial population growth in an area, either directly (for example, by proposing new homes and businesses) or indirectly (for example, through extension of roads or other infrastructure)?

Potentially
 Significant
 Impact

Less Than Significant with Mitigation Incorporation Less Than Significant Impact

No Impact

The Project involves various changes to Title 21 of the Long Beach Municipal Code (Zoning Ordinance) to a) modernize existing development standards (Development Standards amendments); b) update regulations for certain land uses (Land Use amendments); and c) add provisions that identify how new uses and unspecified development standards are applicable in specific plans and planned development districts (Administrative Procedures amendments). The proposed "Land Use" amendments allow interim housing in select commercial, industrial and institutional zoning districts and permanent supportive housing in industrial and institutional zoning districts. This Zoning Code amendment does not induce population growth, but rather responds to an existing need for interim and permanent supportive housing to accommodate the existing population and increased homelessness resulting from a well-documented and chronic housing shortage that exists in the City and the region. Otherwise, the Project does not change the development potential of the City's zoning, nor does it represent an increase in density or an intensification of use. Modifications to allow or clarify uses such as aerospace manufacturing, and personal storage will allow uses that are similar to those already permitted in industrial zones. As appropriate the modified land use regulations are accompanied by performance standards and use limitations to minimize potential impacts and also require a discretionary approval in some cases, to further ensure harmony among new and existing development. As such, the Project is not expected to directly or indirectly induce population growth. No further environmental analysis is required.

# b. Displace substantial numbers of existing people or housing, necessitating the construction of replacement housing elsewhere?

 $\square$ 

Potentially Significant
Impact

Less Than Significant with Mitigation Incorporation Less Than \_\_\_\_\_ Significant Impact

No Impact

The Project does not set forth or encourage any policies, activities or implementation measures that would directly or indirectly displace existing residential units in the City. Rather, the "Land Use" amendment that expands the range of zoning districts in which interim and permanent supportive housing are permitted aim to better accommodate the housing needs of the City and low-income residents by facilitating the development of low-income and transitional housing. No further environmental analysis is required.

# XV. **PUBLIC SERVICES.** Would the project:

Fire protection would be provided by the Long Beach Fire Department. The Department has 23 stations in the City. The Department is divided into bureaus of Fire Prevention, Fire Suppression, the Bureau of Instruction, and the Bureau of Technical Services. The Fire Department is accountable for medical, paramedic, and other first aid rescue calls from the community.

Police protection would be provided by the Long Beach Police Department. The Department is divided into bureaus of Administration, Investigation, and Patrol. The City is divided into four Patrol Divisions: East, West, North and South.

The City of Long Beach is served by the Long Beach Unified School District, which also serves the City of Signal Hill, Catalina Island and a large portion of the City of Lakewood. The District has been operating at or over capacity during the past decade.

Result in substantial adverse physical impacts associated with the provision of new or physically altered governmental facilities, need for new or physically altered governmental facilities, the construction of which could cause significant environmental impacts, in order to maintain acceptable service ratios, response times or other performance objectives for any of the public services:

#### a. Fire protection?

	Potentially
<b>⊾</b> ₽	Significant
	Impact

Less Than Significant with Mitigation Incorporation

Less Than Significant Impact No Impact

The Project involves changes to the City's Zoning Ordinance that are not intended to directly or indirectly induce population growth that could result in increased demand for fire protection services or fire protection facilities. All new development subject to the code changes will continue to be subject to fire code review during the building plan check process as well as subject to fire facilities impact fees. No further environmental analysis is required.

## b. Police protection?

- Potentially Significant Impact
- Less Than Significant with Mitigation Incorporation

Less Than Significant Impact

No Impact

Similar to Section XV.a. above, since the Project is not intended to directly or indirectly induce population growth, the Project would not significantly increase demands for police protection service, nor require provision of new police facilities. New development projects will continue to be subject to police facilities impact fees.

#### c. Schools?

PotentiallyLess ThanLess ThanNo ImpactSignificantSignificant withSignificantSignificantImpactMitigationImpactIncorporationImpact

Since the Project is not intended to directly or indirectly induce population growth, the Project would not result in any significant increased demand for public school services or facilities. New development projects will continue to be subject to School Impact Fees.

d. Parks?

PotentiallyLess ThanLess ThanNo ImpactSignificantSignificant withSignificantImpactMitigationImpactIncorporationImpact

Since the Project is not intended to directly or indirectly induce population growth, the Project would not generate any significant additional demand for provision of park services or facilities by the City. New development projects will continue to be subject to Park Impact Fees.

e. Other public facilities?

Negative Declaration ND 16-19	
City of Long Beach Omnibus Zoning Code Amendments – December 2019	

Potentially Significant Impact	Less Than [ Significant with Mitigation Incorporation	Less Than Significant Impact	$\boxtimes$	No Impact
--------------------------------------	--	------------------------------------	-------------	-----------

No other impacts have been identified that would require the provision of new or physically-altered governmental facilities. New development projects will continue to be subject to sewer, transportation, and storm water impact fees and review by the applicable departments during the development review process to upgrade facilities, as necessary.

## XVI. RECREATION

a. Would the project increase the use of existing neighborhood and regional parks or other recreational facilities such that substantial physical deterioration of the facility would occur or be accelerated?

Potentially Significant Impact

Less Than
Significant with
Mitigation
Incorporation

Less Than  $\square$ Significant Impact

No Impact

The Project does not alter land use regulations related to population density or growth and is not intended to directly or indirectly induce population growth that could result in increased demand for recreational facilities. No further environmental analysis is required.

b. Does the project include recreational facilities or require the construction or expansion of recreational facilities which might have an adverse physical effect on the environment?

	Potentially Significant Impact		Less Than Significant with Mitigation Incorporation	$\boxtimes$	Less Than Significant Impact		No Impact
--	--------------------------------------	--	--	-------------	------------------------------------	--	-----------

Please see Section XVI.a. above. No further environmental analysis is required.

#### XVII. TRANSPORTATION. Would the project:

a. Conflict with a program, plan, ordinance or policy addressing the circulation system, including transit, roadway, bicycle and pedestrian facilities?

Negative Declaration ND 16-19	
City of Long Beach Omnibus Zoning Code Amendments - December 2019	

Potentially
 Significant

Impact

$\square$	Less Than
h	Significant with
	Mitigation
	Incorporation

Less Than Significant Impact No Impact

The Project involves zoning code amendments to update code regulations consistent with current land use trends and best practices and will not conflict with a program plan, ordinance or policy addressing the circulation system. Overall, the Project allows for a wider array of uses in commercial, industrial, and institutional zoning districts, helping create more efficient land use patterns and a compatible mix of land uses the encourage opportunities for multi-modal transportation use by community members. For example, the "Land Use" amendment involving aerospace manufacturing uses encourages the restoration of aerospace manufacturing uses in areas surrounding the Long Beach Airport, potentially creating local jobs as well as supporting the efficient movement of goods which may help reduce Vehicle Miles Traveled (VMTs). The "Development Standards" amendment that decreases the parking requirements for changes of use to satellite publicly run, post-secondary educational uses when proposed in existing buildings on commercially zoned properties located within one-half mile of public transit is limited to a narrow use to expand access to educational opportunities. Given this limited exemption, it is anticipated to have minimal impact and may help reduce VMT by reducing the distances students must travel for education, potentially making public transit and active transportation more viable transportation options. The Project is intended to implement the City's Land Use strategies/policies, the Mobility Element, and strategies contained in the Sustainable City Action Plan. No further environmental analysis is required.

# b. Conflict with or be inconsistent with CEQA Guidelines § 15064.3, subdivision (b)?

Potentially Less Than Significant Significant with Impact Mitlgation Incorporation	Less Than Significant Impact		No Impact
---	------------------------------------	--	-----------

Please see Section XVII.a. for discussion. Since the Project would not encourage or plan for significant traffic growth, there would be no significant impacts on Vehicle Miles Traveled (VMT). The proposed Zoning Code amendment will exempt changes of use to satellite publicly run, post-secondary educational uses when proposed in existing buildings on commercially zoned properties located within one-half mile of public transit, which may lead to a decrease in VMT and idling of local traffic. Generally, the Project would encourage more efficient land use patterns that allow a mix of uses that include housing and a wide array of neighborhood-serving commercial uses to locate on the City's commercial corridors and to improve multi-modal access to such uses by City residents.

- c. Substantially increase hazards due to a geometric design feature (e.g., sharp curves or dangerous intersections) or incompatible uses (e.g., farm equipment)?
  - Potentially Significant Impact
- Less Than Significant with Mitigation Incorporation
- ] Less Than Significant Impact

No Impact

The Project would not create or encourage any hazardous transportation-related design features or incompatible uses. No further environmental analysis is required.

#### d. Result in inadequate emergency access?

- Potentially
   Significant
   Impact
- Less Than Significant with Mitigation Incorporation

] Less Than Significant Impact No Impact

The Project does not propose or encourage any specific land uses or developments or transportation network modifications that would have the potential to result in deficient or inadequate emergency access routes. Additionally, any future land uses within the City would be evaluated individually and would comply with existing development standards that ensure emergency access. No further environmental analysis is required.

## XVIII. TRIBAL CULTURAL RESOURCES

- a. Would the project cause a substantial adverse change in the significance of a tribal cultural resource, defined in Public Resources Code Section § 21074 as either a site, feature, place, cultural landscape that is geographically defined in terms of the size and scope of the landscape, sacred place, or object with cultural value to a California Native American tribe, that is:
  - i. Listed or eligible for listing in the California Register of Historic Resources, or in a local register of historic resources as defined in Public Resources Code Section 5020.1(k), or

Potentially
 Significant
Impact

Less Than	
Significant with	
Mitigation	
Incorporation	

Less Than Significant Impact

No Impact

Please see Section V. (Cultural Resources) above. Project implementation would not result in any specific construction activities involving extensive excavation, and therefore would not be anticipated to

significantly affect or destroy any Native American tribal cultural resources. The proposed "Land Use" amendments potentially involve changes of use within existing buildings and temporary use of vacant lots with the types of uses and intensities comparable to those found in the respective zoning districts. While the probability of encountering a tribal cultural resource or human remains is low, any occurrence or discovery is subject to existing protections under California law. No further environmental analysis is required.

ii. A resource determined by the lead agency, in its discretion and supported by substantial evidence, to be significant pursuant to criteria set forth in subdivision (c) of Public Resources Code Section 5024.1? In applying the criteria set forth in subdivision (c) of Public Resources Code Section 5024.1, the lead agency shall consider the significance of the resource to a California Native American tribe.

Potentially Significant Impact

Less Than	
Significant with	
Mitigation	
Incorporation	

Less Than Significant Impact

] No Impact

Please see Section XVIII.a. above. The City has no substantial evidence of any significant resource impacted by this change to the Zoning Code. During the discretionary review of development projects, the City will provide locational information to potentially impacted tribal officials and will conduct formal consultation, as may be required. No further environmental analysis is required at this time.

# XIX. UTILITIES AND SERVICE SYSTEMS. Would the project:

a. Require or result in the relocation or construction of new or expanded water, wastewater treatment or storm water drainage, electric power, natural gas, or telecommunications facilities, the construction or relocation of which could cause significant environmental effects?

Potentially Significant Impact

Less Than
Significant with
Mitigation
Incorporation

Less Than Significant Impact No Impact

b. Have sufficient water supplies available to serve the project and reasonably foreseeable future development during normal, dry and multiple dry years? Negative Declaration ND 16-19 City of Long Beach Omnibus Zoning Code Amendments – December 2019

Potentially Significant Impact	Less Than Significant with Mitigation Incorporation	Less Than Significant Impact	No Impact
which serve the	a determination by ves or may serve the project's projected ommitments?	project that has ad	equate capacity to
Potentially Significant Impact	Less Than Significant with Mitigation Incorporation	Less Than Significant Impact	No Impact
excess of	solid waste in exce the capacity of local t of solid waste reduc	infrastructure, or of	•
Potentially Significant Impact	Less Than Significant with Mitigation Incorporation	Less Than Significant Impact	No Impact
e. Comply with federal, state, and local management and reduction statutes and regulations related to solid waste?			
Potentially Significant Impact	Less Than Significant with Mitigation Incorporation	Less Than Significant Impact	No Impact

For Sections XIX.a. through e.: The Project does not change the development potential of the City's zoning, nor does it represent an increase in density, intensity or height. Land uses such as aerospace manufacturing, personal storage, and interim and permanent supportive housing are similar to those permitted in the respective zoning districts in which they will be permitted. Overall, the Project does not introduce uses that are materially different from those otherwise permitted in the respective zoning districts. Furthermore, performance standards and use limitations are placed on the uses that are intended to ensure compatibility of proposed uses with surrounding uses and thus reduce potential impacts. For example, the "Land Use" amendment dealing with temporary uses for community benefit projects on vacant lots requires approval by the Zoning Administrator who has the authority to place conditions on temporary uses as appropriate and to revoke a permit if there is a violation of conditions. Additionally, temporary activating uses are subject to time limitations. Overall, the Project is not be expected to place an undue burden on any utility or service system.

The City of Long Beach is an urbanized setting with all utilities and services fully in place. Future demands for utilities and service systems have been anticipated in the General Plan goals, policies, and programs for future growth. Additionally, any future discretionary project would be evaluated individually and as appropriate, would require project-specific utilities and service systems modifications. The City's Urban Water Management Plan (UWMP) anticipates a level of population growth in excess of the General Plan, therefore the buildout of the General Plan, including any future development projects, will result in water demand equal to or less than that already anticipated in the UWMP. No further environmental analysis is necessary.

#### XX. WILDFIRE

If located in or near state responsibility areas or lands classified as very high fire hazard severity zones, would the project:

a. Substantially impair an adopted emergency response plan or emergency evacuation plan?

Potentially Significant Impact		Less Than Significant with Mitigation Incorporation		Less Than Significant Impact	$\boxtimes$	No
--------------------------------------	--	--	--	------------------------------------	-------------	----

b. Due to slope, prevailing winds, and other factors, exacerbate wildfire risks, and thereby expose project occupants to pollutant concentrations from a wildfire or the uncontrolled spread of a wildfire?

	Potentially Significant Impact		Less Than Significant with Mitigation Incorporation		Less Than Significant Impact	$\boxtimes$	No Impact
--	--------------------------------------	--	--	--	------------------------------------	-------------	-----------

c. Require the installation or maintenance of associated infrastructure (such as roads, fuel breaks, emergency water sources, power lines or other utilities) that may exacerbate fire risk or that may result in temporary or ongoing impacts to the environment?

	entially 🔄 nificant act	Less Than Significant with Mitigation Incorporation		Less Than Significant Impact		No Impact
--	-------------------------------	--	--	------------------------------------	--	-----------

d. Expose people or structures to significant risks, including downslope or downstream flooding or landslides, as a result of runoff, post-fire slope instability, or drainage changes?

Impact


Negative Declaration ND 16-19	
City of Long Beach Omnibus Zoning Code Amendments – December 2019	

	Potentially Significant Impact		Less Than Signlficant with Mitlgation Incorporation	$\boxtimes$	Less Than Significant Impact		No Impact
--	--------------------------------------	--	--	-------------	------------------------------------	--	-----------

For Sections XX.a. through d.: The City of Long Beach has not been identified as a Very High Fire Hazard Severity Zone Project by CAL Fire, nor is the City in or near a State Responsibility Area. The Project involves a) modernizing existing development standards (Development Standards amendments); b) updating regulations for certain land uses (Land Use amendments); and c) clarifying the application of unspecified development standards and new uses in specific plans and planned development districts (Administrative Procedures amendments) across multiple subsections of the City's Zoning Code, and would not be expected to impair emergency plans, exacerbate wildfire risks and expose project occupants to pollutant concentrations from a wildfire or the uncontrolled spread of a wildfire place. The Project would not require the installation or maintenance of associated infrastructure (such as roads, fuel breaks, emergency water sources, power lines or other utilities) that may exacerbate fire risk or that may result in temporary or ongoing impacts to the environment. Lastly, as discussed in Section VII.iv. above, the City is relatively flat and characterized by slopes that are not high (less than 50 feet) or steep (generally sloping flatter than 1-1/2:1, horizontal to vertical). The Project would not be expected to expose people or structures to significant risks, including downslope or downstream flooding or landslides, as a result of runoff, post-fire instability, or drainage changes. No further environmental analysis is necessary.

#### XXI. MANDATORY FINDINGS OF SIGNIFICANCE


a. Does the project have the potential to degrade the quality of the environment, substantially reduce the habitat of a fish or wildlife species, cause a fish or wildlife population to drop below self-sustaining levels, threaten to eliminate a plant or animal community, reduce the number or restrict the range of a rare or endangered plant or animal or eliminate important examples of the major periods of California history or prehistory?



As determined in Section IV. Biological Resources and Section V. Cultural Resources, the Project would have no significant adverse impacts on biologicalor cultural resources. The Project would not degrade the quality of the environment, impact any natural habitats, effect any fish or wildlife populations, threaten any plant or animal communities, alter the number or restrict the range of any rare or

endangered plants or animals, or eliminate any examples of the major periods of California history or prehistory.

b. Does the project have impacts that are individually limited, but cumulatively considerable? ("Cumulatively considerable" means that the incremental effects of a project are considerable when viewed in connection with the effects of past projects, the effects of other current projects, and the effects of probable future projects)?



The Project would not contribute to any cumulative growth effects beyond what is anticipated for the City's future in the General Plan.

- c. Does the project have environmental effects which will cause substantial adverse effects on human beings, either directly or indirectly?
- PotentiallyLess ThanLess ThanNo ImpactSignificantSignificant withSignificantImpactImpactMitigationImpactIncorporationImpact

The Project would not directly or indirectly cause any substantial adverse effects on human beings. For this reason, the City has concluded that this Project can be implemented without causing significant adverse environmental effects and determined that the Negative Declaration is the appropriate type of CEQA documentation.

## REFERENCES

Board of Forestry and Fire Protection. 2019. State Responsibility Area Viewer. <u>https://bofdata.fire.ca.gov/projects-and-programs/state-responsibility-area-viewer/</u> (accessed November 22, 2019).

California Building Standards Code. 2019 Triennial Edition of Title 24.

- California Department of Forestry and Fire Protection (CAL FIRE). 2019. Fire Hazard Severity Zones Map. <u>https://osfm.fire.ca.gov/divisions/wildfire-prevention-</u> <u>planning-engineering/wildland-hazards-building-codes/fire-hazard-severity-</u> <u>zones-maps/</u> (accessed November 22, 2019).
- California Department of Toxic Substances Control (DTSC). 2019. <u>https://dtsc.ca.gov/dtscs-cortese-list/</u> (accessed November 22, 2019).

City of Long Beach. 2019. Draft Climate Action and Adaptation Plan. May.

City of Long Beach. 1973. General Plan Conservation Element. April.

City of Long Beach. 1990. General Plan Land Use Element. March.

City of Long Beach. 2013. General Plan Mobility Element. October.

City of Long Beach. 1988. General Plan Seismic Safety Element. October.

City of Long Beach. 1980. Local Coastal Program (LCP). February.

City of Long Beach. 2010. Sustainable City Action Plan. February.

City of Long Beach. 2016. Urban Water Management Plan. June.

City of Long Beach Municipal Code. Section 18.74. Low Impact Development Standards.

City of Long Beach Municipal Code. Section 8.80. Noise Ordinance.

City of Long Beach Municipal Code. Section 8.86. Hazardous Materials Release Response Plans and Inventory.

City of Long Beach Municipal Code. Section 8.88. Hazardous Materials—Cleanup.

South Coast Air Quality Management District (SCAQMD). 1993. CEQA Air Quality Handbook. April 1993, currently being revised).

Southern California Association of Governments (SCAG). 2012. Transportation Plan/Sustainable Communities Strategy (RTP/SCS) 2012-2035.

State of California Environmental Quality Act (CEQA) Guidelines.

.450