

Planning Commission

2828 E. 70th street
Tentative Parcel Map
Application No. 2208-03 (TPM22-003)

March 2, 2023





Location & Site Info




- Location 2828 E. 70th street
- Zoning Residential Two Family Zone (R-2-N)
- Land Use PlaceType
 – Founding and Contemporary Neighborhood (FCN/2 ST)
- **Site Area** 13,238 Square Feet(proposed to be subdivided into 6,698 s.f. lots)
- Current Development Existing duplex, detached studio unit, garages
- Surrounding Land Uses
 - North –Residential(In Paramount)
 - **South** –Residential
 - **East** Residential
 - West Residential





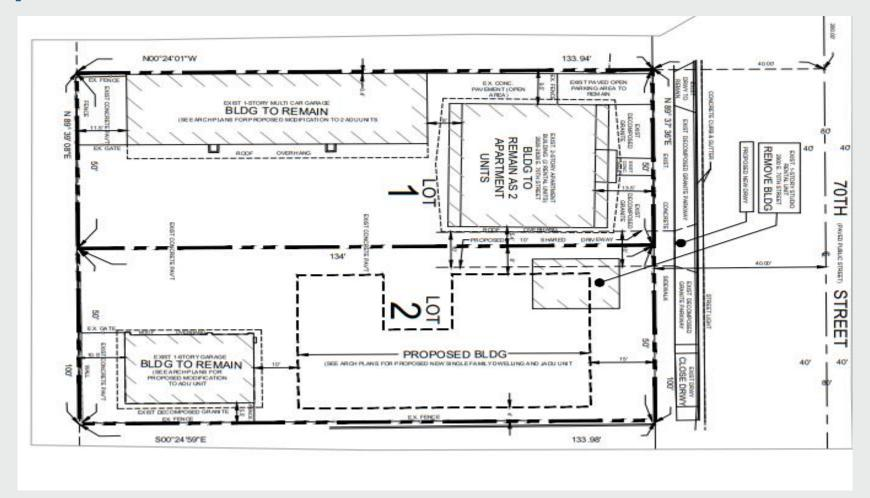
Existing Conditions









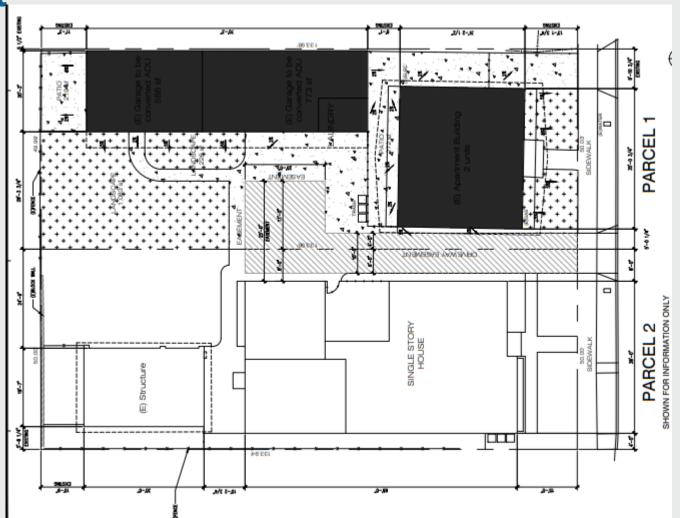








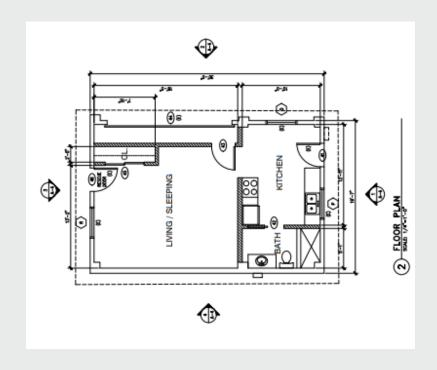
Project Proposal

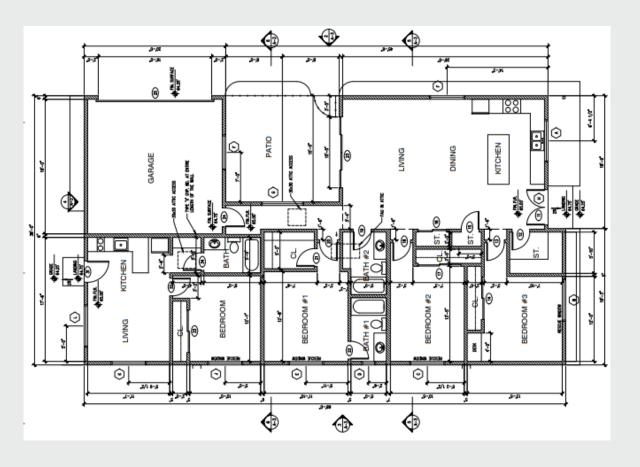






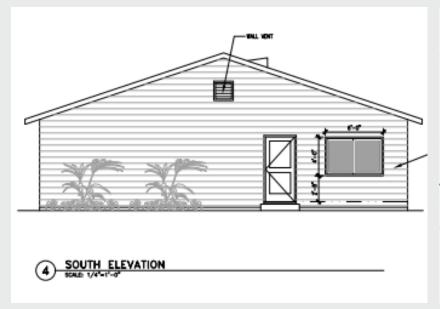
Z

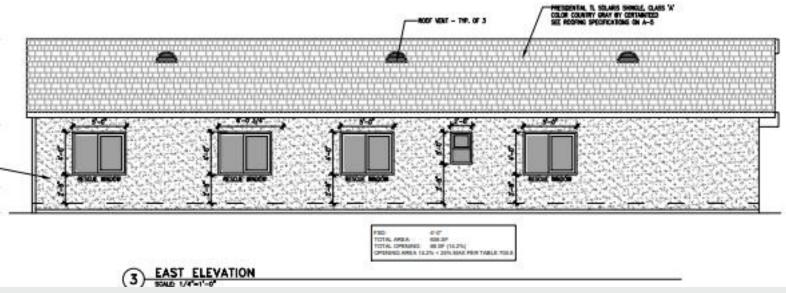






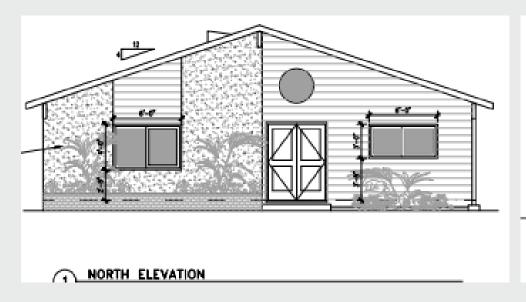


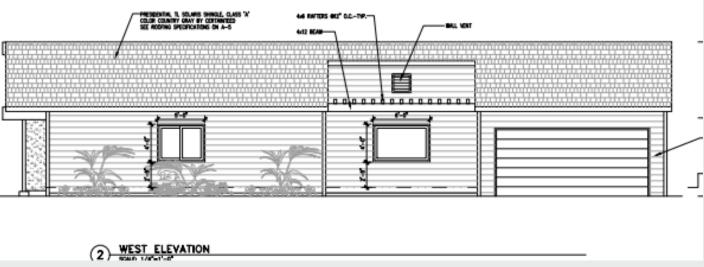












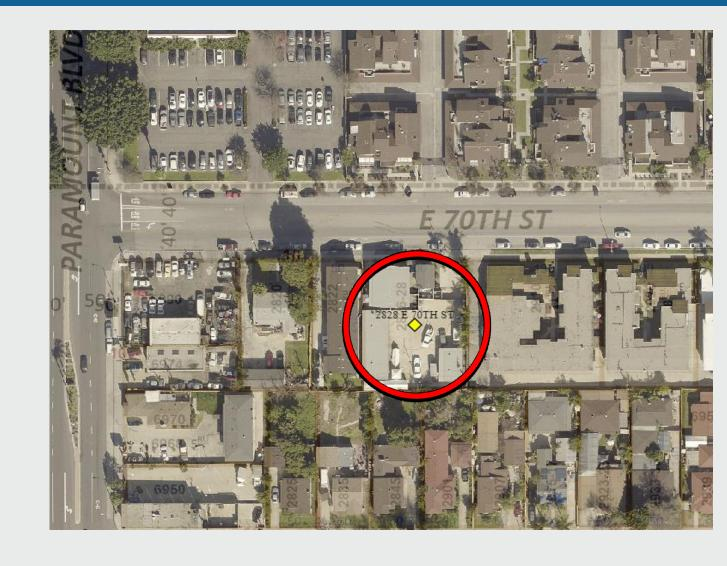




7250 E. Carson Street

Noticing, Conditions, CEQA

- Noticing was carried our on February 13, 2023 to 115 property owners and at the subject site. No comments have been received at this time.
- The project includes standard conditions of approval for land subdivisions, as well as conditions to ensure adherence to the no net loss ordinance and proper development of the site.
- The proposed project is exempt from CEQA per the In-Fill development (Section 15332) exemption.







Required Findings

- The proposed map is consistent with the General Plan and Zoning.
- The site is appropriate for the type and density of development
- Currently developed site so no environmental damage.
- No impact on health and safety
- No conflict with public easements.
- Additional findings for a Waived Parcel Map can also be made in the affirmative.

