RESOLUTION NO. RES-09-0156

A RESOLUTION OF INTENTION TO VACATE DAISY AVENUE AND THE ALLEYS BOUNDED BY THIRD STREET, BROADWAY, AND MAINE AND MAGNOLIA AVENUES, IN THE CITY OF LONG BEACH, COUNTY OF LOS ANGELES, STATE OF CALIFORNIA, PURSUANT TO THE PUBLIC STREET, HIGHWAYS AND SERVICE EASEMENTS LAW (DIVISION 9, PART 3, CALIFORNIA STREETS AND HIGHWAYS CODE); FIXING A TIME AND PLACE FOR HEARING ALL PERSONS INTERESTED IN OR OBJECTING TO THE PROPOSED VACATION

The City Council of the City of Long Beach resolves as follows:

Section 1. The City Council of the City of Long Beach hereby elects to proceed under Division 9, Part 3, Chapter 3, of the California Streets and Highways Code (Section 8320 *et seq.*), as amended, generally known and referred as the "Public Street, Highways and Service Easements Law", and hereby declares its intention to vacate Daisy Avenue and the alleys bounded by Third Street, Broadway, and Maine and Magnolia Avenues, in the City of Long Beach, County of Los Angeles, State of California, described more particularly as follows:

> The rights-of-way in Blocks 121 and 122, Town Site of Long Beach, in the City of Long Beach, County of Los Angles, State of California, as per map recorded in Book 19, Pages 91 through 96, inclusive, of Miscellaneous Records in the Office of the County Recorder of said county, described as follows:

1

2

3

4

5

6

7

8

9

10

11

12

13

14

15

16

17

18

19

20

21

22

23

24

25

26

27

28

ROBERT E. SHANNON, City Attorney 333 West Ocean Boulevard, 11th Floor Long Beach, CA 90802-4664

OFFICE OF THE CITY ATTORNEY

PARCEL 1 (DAISY AVENUE)

That portion of Daisy Avenue bordered on the north by the easterly prolongation of the northerly line of Lot 1 in said Block 122, Town Site of Long Beach, and on the south by the easterly prolongation of the southerly line of Lot 28 in said Block 122, Town Site of Long Beach.

PARCEL 2 (MAPLE WAY AND CRYSTAL COURT)

The alleys within said Block 121 of the Town Site of Long Beach, bounded on the north by the north line of said block, and on the east by the east line of said block, and on the south by the south line of said block and on the west by the west line of said block.

PARCEL 3 (MAPLE WAY AND NYLIC COURT)

The alleys within said Block 122 of the Town Site of Long Beach, bounded on the north by the north line of said block, and on the east by the east line of said block, and on the south by the south line of said block and on the west by the west line of said block.

Reserving unto the City of Long Beach, its successors and assigns a perpetual easement and right-of-way, at any time or from time to time, to lay, construct, maintain, operate, repair, renew, replace, change the size of and remove the existing utility lines, including, but not limited to, sanitary sewers, storm drains and appurtenant structures, together

1

2

3

4

5

6

7

8

9

10

11

12

13

14

15

16

17

18

19

20

21

22

23

24

25

26

27

with all necessary gates, valves, fittings, hydrants and appurtenances for the transportation of water and gas, with the right of ingress to and egress from the same, over, through, under, along and across that certain property vacated herewith; and pursuant to any existing franchises or renewals thereof, or otherwise, to construct, maintain, operate, replace, remove, renew and enlarge lines of conduits. cables, wires, poles and other convenient structures, equipment and fixtures for the operation of telephone lines and other communication lines, and for the transportation or distribution of electric energy, and incidental purposes including access and the right to keep the property free from inflammable materials, and wood growth, and otherwise protect the same from all hazards in, upon and over the part vacated. Access for maintenance of the above-mentioned facilities must be maintained at all times. No improvements shall be constructed within the easement which would impede the operation, maintenance or repair of said facilities. Construction of any improvements, including changes of grade, shall be subject to the prior written approval of all the City departments and public utilities responsible for the above said facilities.

Section 2. All of the foregoing real property is shown on the map or plan
thereof, attached hereto as Exhibit "A", and on file in the office of the City Clerk, which
map or plan is known and referred to as "City of Long Beach Department of Public Works
Vacation Sketch No. 995V".

Section 3. The City Council hereby fixes the <u>10th</u> day of

3

1

2

3

4

5

6

7

8

9

10

11

12

13

14

15

16

17

18

19

20

21

22

23

January , 20<u>10</u> at the hour of <u>5:00</u> p.m., as the time and the City
 Council Chamber, Plaza Level of the City Hall, 333 West Ocean Boulevard, in the City of
 Long Beach, California, as the place for hearing all persons interested in or objecting to
 the proposed vacation.

Section 4. The City Council hereby directs that notice of said hearing on this proposed street vacation be published for at least two (2) successive weeks prior to the hearing and in the manner provided by Section 8322 of the State Streets and Highways Code.


9 Section 5. The City Council hereby directs that notice of this street
10 vacation be posted conspicuously along the street proposed to be vacated at least two
11 (2) weeks before the date set for hearing and in the manner provided by Section 8323 of
12 the State Streets and Highways Code.

13 Section 6. This resolution shall take effect immediately upon its adoption by the City Council, and the City Clerk shall certify to the vote adopting this resolution. 14 15 /// 16 /// 17 ||| 18 /// 19 /// 20 /// 21 ||| 22 $\parallel \parallel$ 23 $\parallel \parallel$ 24 $\parallel \parallel$ 25 $\parallel \parallel$ 26 /// 27 /// 28 /// 4 LT:ba A09-03709

OFFICE OF THE CITY ATTORNEY ROBERT E. SHANNON, City Attorney 333 West Ocean Boulevard, 11th Floor Long Beach, CA 90802-4664 5

6

7



OFFICE OF THE CITY ATTORNEY ROBERT E. SHANNON, City Attorney 333 West Ocean Boulevard, 11th Floor Long Beach, CA 90802-4664



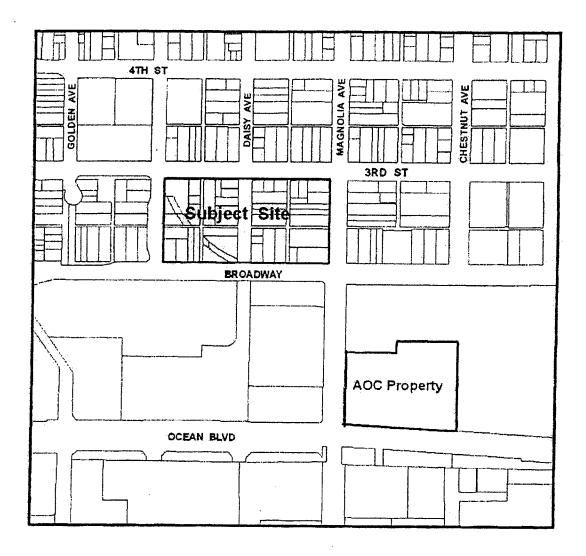


EXHIBIT A Page 1 of 2

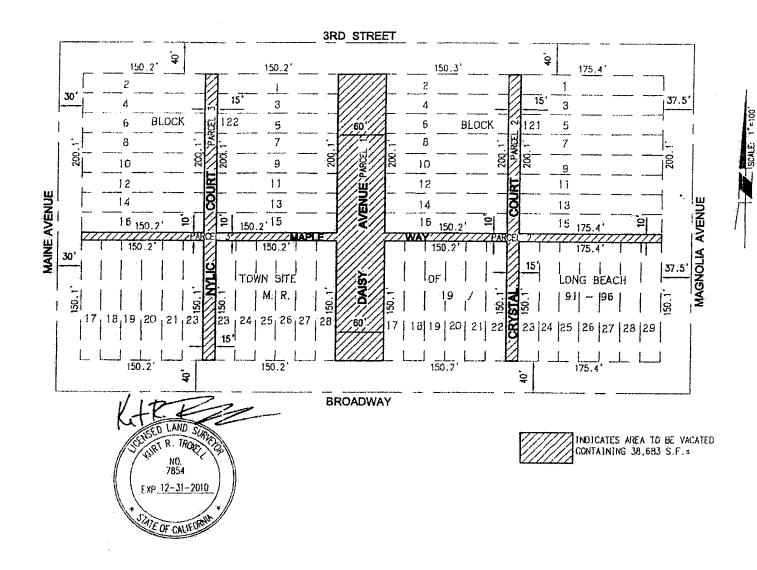


EXHIBIT A Page 2 of 2