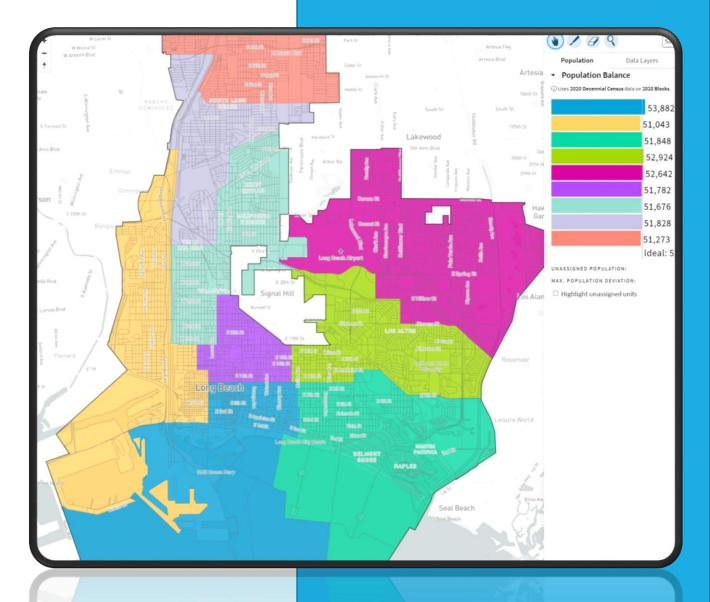


City of Long Beach Draft Maps

OCTOBER 20, 2021

The City of Long Beach Independent Redistricting Commission obtained dozens of public map submissions.

- Use of two tools Maptitude Online and DistrictR to solicit input.
- Several in-person mapping workshops.
- Online training in use of both programs at outreach hearings.
- Dozens of full citywide plans and community of interest submissions.





We have converted dozens of full and partial plans to our "Atlas" format which includes:

- Cover page with full districting plan overview.
- Data table with population, deviation, ethnic population, Citizen Voting Age Population (CVAP)Ethnicity and breakdowns for each district (numbered 0-8 for a complete plan)
- Individual district maps with street-details and data tables and charts.





We have converted dozens of full and partial plans to our "Atlas" format which includes:

- Cover page with full districting plan overview.
- Data table with population, deviation, ethnic population, Citizen Voting Age Population (CVAP)Ethnicity and breakdowns for each district (numbered 0-8 for a complete plan)
- Individual district maps with street-details and data tables and charts.





We have converted dozens of full and partial plans to our "Atlas" format which includes:

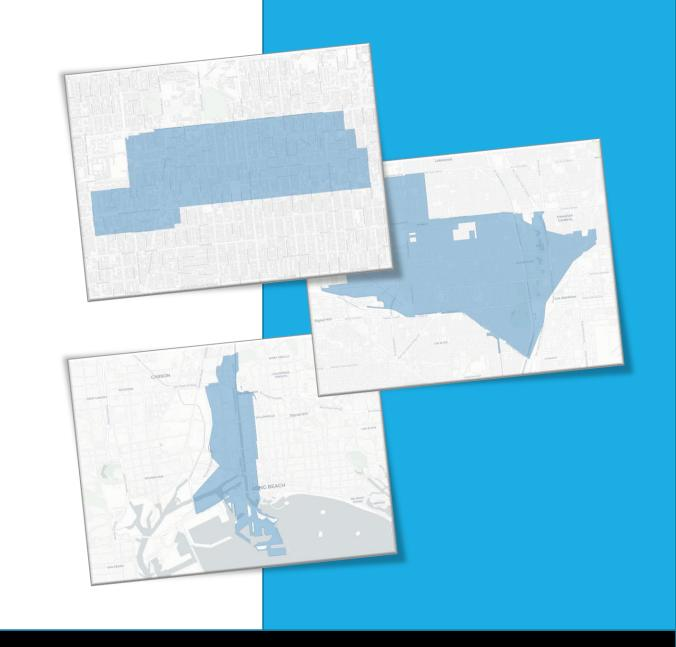
- Cover page with full districting plan overview.
- Data table with population, deviation, ethnic population, Citizen Voting Age Population (CVAP)Ethnicity and breakdowns for each district (numbered 0-8 for a complete plan)
- Individual district maps with street-details and data tables and charts.





There were dozens of Community of Interest maps drawn by the public, each also converted to Atlas format.

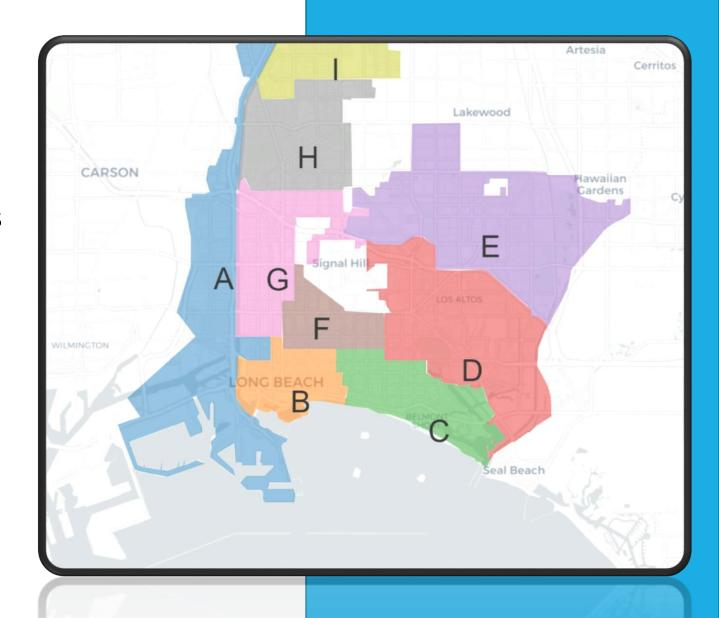
- Community of Interest submissions provided to commission with descriptions provided by the public.
- All COI submissions are available on DistrictR site with points of interest and descriptions.
- Communities of Interest used to develop draft plans based on commission direction.





In addition to PDF maps of all submissions, there are also web maps provided.

These allow the user to zoom in to street level for a closer inspection.





In addition to PDF maps of all submissions, there are also web maps provided.

These allow the user to zoom in to street level for a closer inspection of where district lines are placed.





Plans Report

The Submitted Public Plans Report provides public submissions, modified public submissions and staff drawn maps, with the following summary data:

- Submission date
- Thumbnail image of plan
- Checks for completeness, contiguity
- Total plan deviation
- Provided for draft plans and public submissions.





Draft Plans A - E

Commissioners were provided a packet with five consultant created plans based on versioning requests. These maps were posted to the commission website for the public a week prior to Draft Map hearing.

- Districts are letters, not numbers. This is a temporary structure for identifying seats as the final draft plan is required to be numbered based on a formula in the charter.
- Each draft has been created with a less than 10% total deviation. For each of the five draft plans in this packet, there is an accompanying version of that plan but with a less than 5% deviation.







RP Draft Plans

We have created draft plans based on the commission criteria and requests for elements to include in multiple versions.

- Consider ethnic and cultural communities not within the existing neighborhood structure
- Plans with three or more districts adjacent to the airport
- Combine 710 / Western / Port / LA river into a district, including one plan that goes all the way north along the west side of the LA River
- Keep Los Altos, Puvunga and CSULB in the same district







RP Draft Plans

We have created draft plans based on the commission criteria and requests for elements to include in multiple versions.

- Eliminate the "whale tail"
- California Heights / Bixby / Country Club / Los Cerritos
- District with downtown neighborhoods
- LGBT Community of Interest
- Plans under 10% deviation but at least one that is under 5%



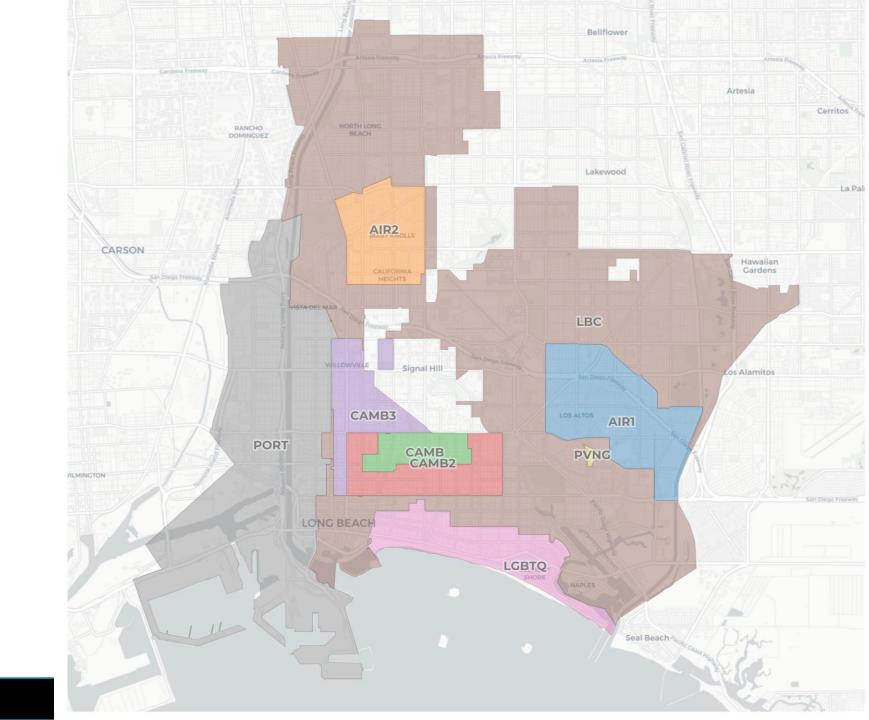




Mapping COI

Several of the COI had related maps from the DistrictR site.

- Airport community
- Puvunga
- Cambodian Community
- Ports
- LGBTQ

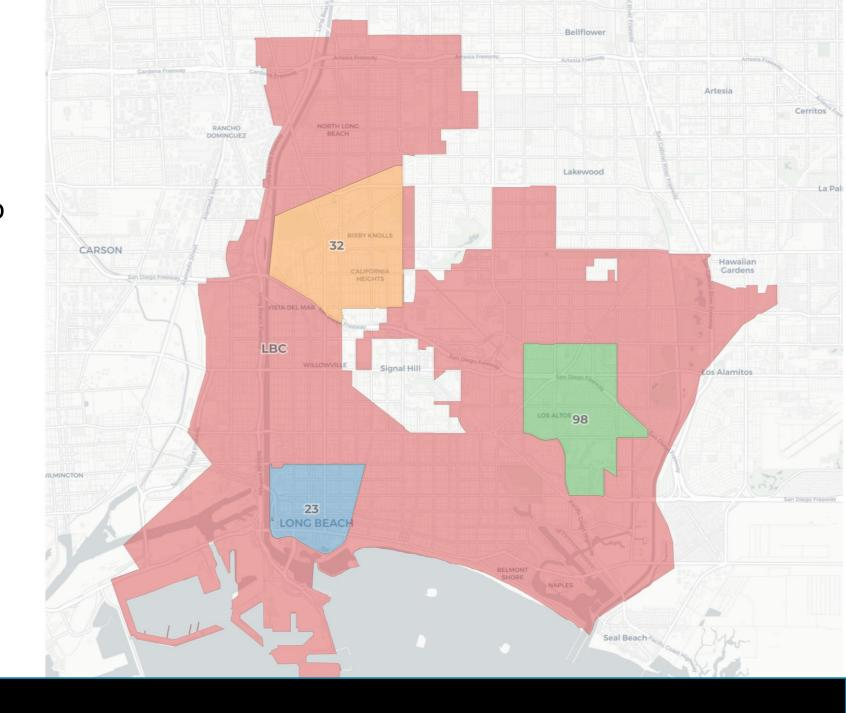




Mapping COI

Neighborhoods identified to keep together were also mapped and can be seen as overlays of the maps.

- Bixby Knolls / Los Cerritos
- Los Altos / CSULB
- Downtown Neighborhoods





First Draft Maps Packet October 13, 2021 Page 1 Artesia Cerritos Lakewood H CARSON Hawaiian Gardens G F D LONG BEB-H C Seal Beach

Plan A

- Deviation of 8.2%
- Preserves 93 of 102 whole neighborhoods
- Takes District A up the west side of the LA River including port with inclusion of Willmore neighborhood for population equality.
- Three districts touching the airport.

Cerritos Lakewood BIXBY KNOLLS CARSON Gardens LONG BEACH

Plan A

- Airport Departure Community of interest largely whole in single district. Three other districts touching the airport.
- Entirety of Cambodia Town primary community of interest in single district with elements of two additional Cambodian COI interpretations.
- District on western side goes all the way north along west of LA River.

Artesia Cerritos Lakewood CARSON Hawaiian Gardens LONG BEACH

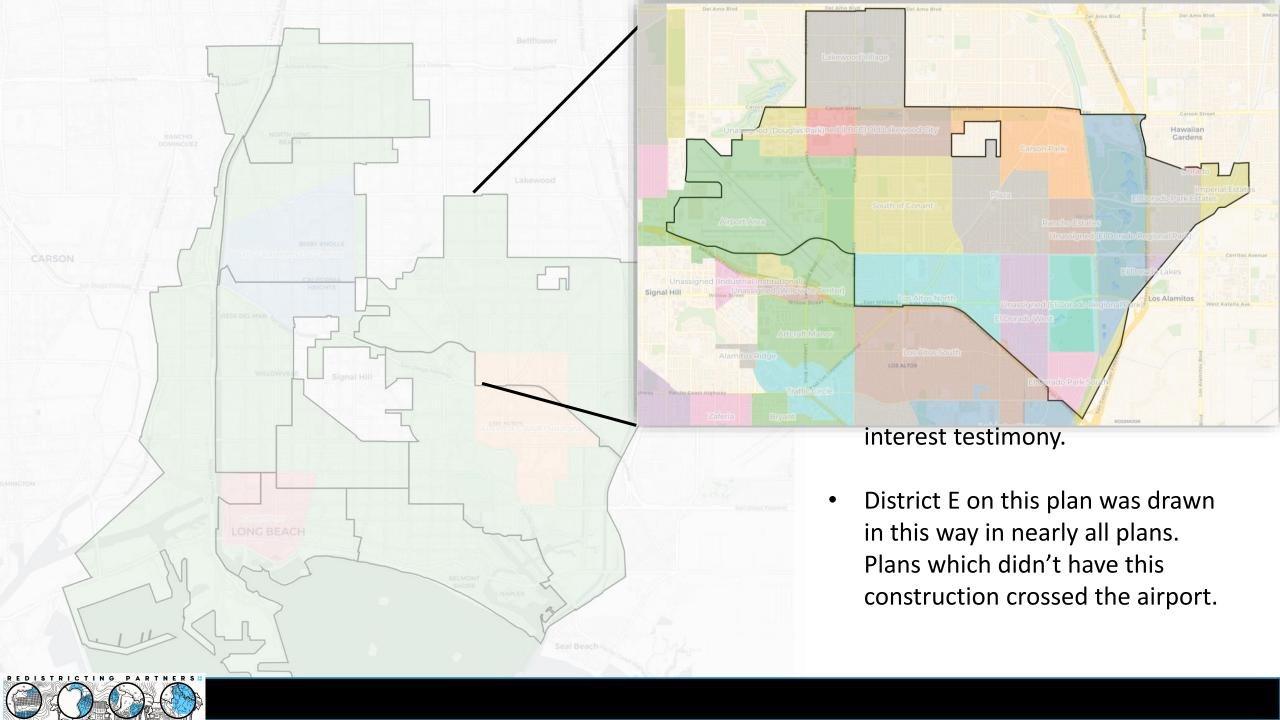
Plan A

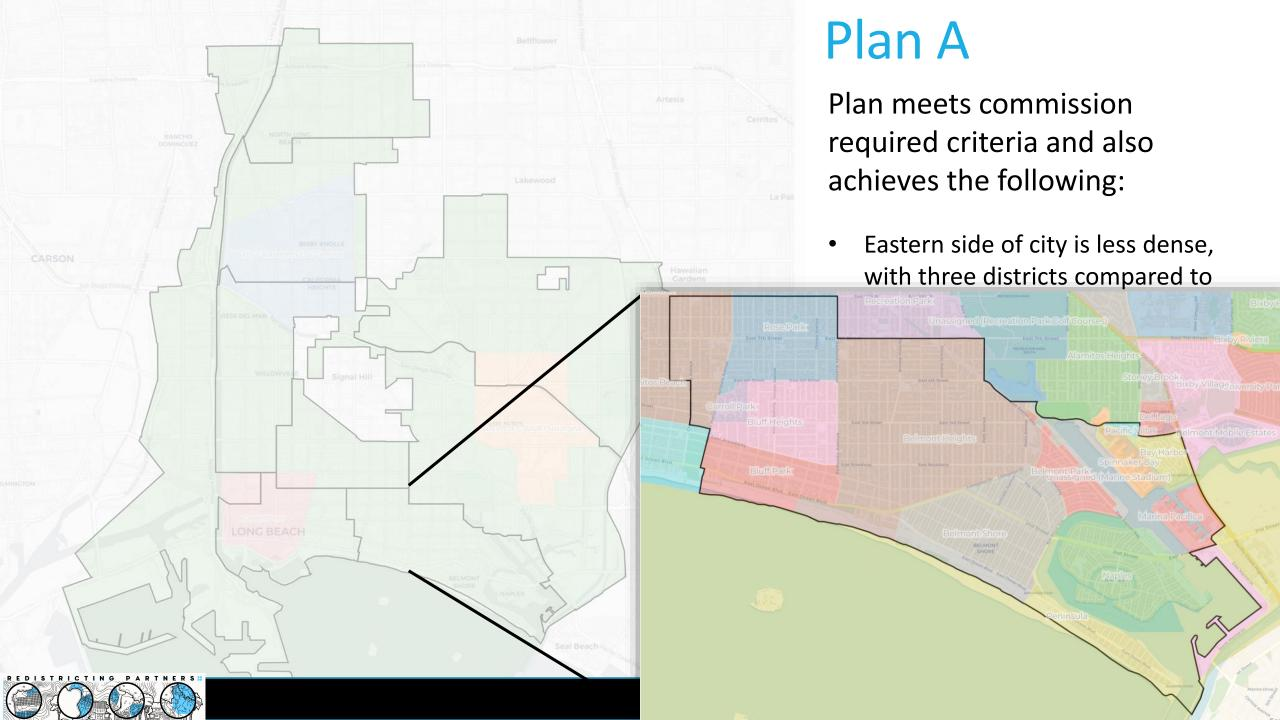
- Downtown encroached from the west, taking entire Whilmore neighborhood due to the need for population in Port district
- CSULB and Puvunga in district with Los Altos, split at boundary with North Los Altos
- Bixby Knolls / California Heights and Los Cerritos split for population.

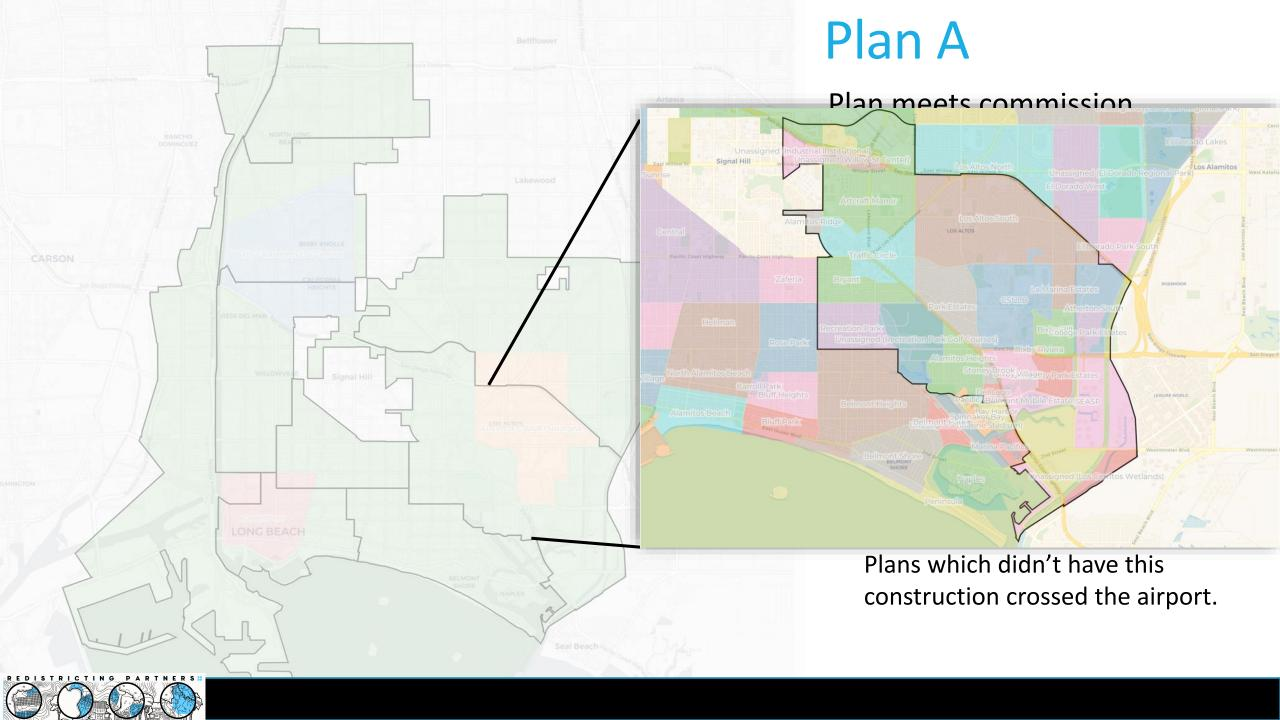
Artesia Cerritos Lakewood CARSON Gardens LONG BEACH

Plan A

- Eastern side of city is less dense, with three districts compared to six on the western side.
- Three districts were constructed with high levels of community of interest testimony.
- District E on this plan was drawn in this way in nearly all plans.
 Plans which didn't have this construction crossed the airport.







Artesia Cerritos Lakewood CARSON Hawaiian Gardens LONG BEACH

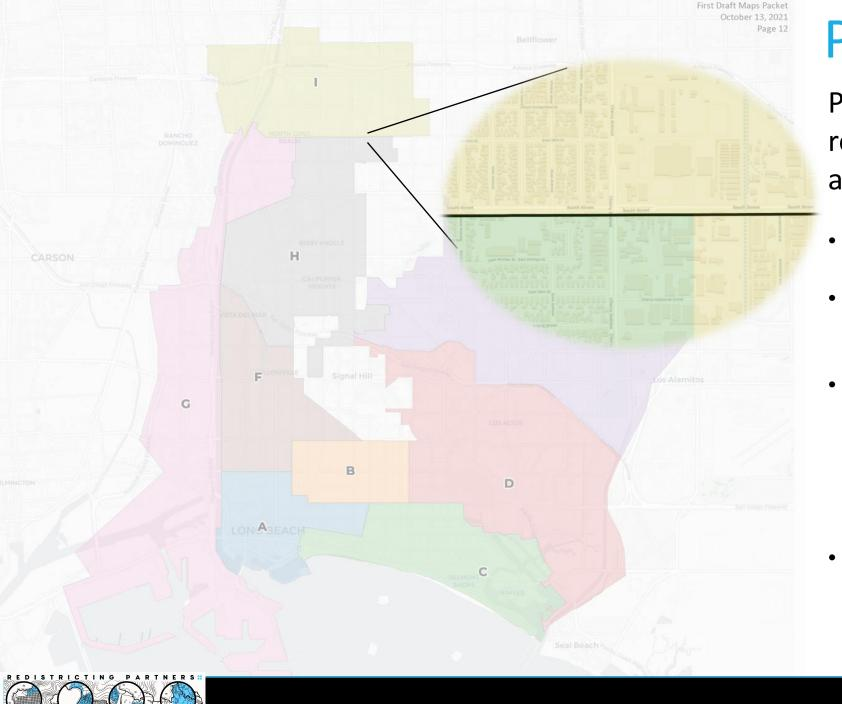
Plan A

- Downtown encroached from the west, taking entire Whilmore neighborhood due to the need for population in Port district
- CSULB and Puvunga in district with Los Altos, split at boundary with North Los Altos
- Bixby Knolls / California Heights and Los Cerritos split for population.

First Draft Maps Packet October 13, 2021 Page 12 Artesia Cerritos Lakewood La Pal H CARSON Hawaiian Gardens G В D LONGBEACH Seal Beach

Plan B

- Deviation of 9.2%
- Preserves 92 of 102 whole neighborhoods
- Western Port district goes up to North Long Beach, but not all the way – allowing a district that goes horizontally at South Street in North Long Beach.
- Three districts touching the airport



Plan B

- Deviation of 9.2%
- Preserves 92 of 102 whole neighborhoods
- Western Port district goes up to North Long Beach, but not all the way – allowing a district that goes horizontally <u>at South Street in North</u> <u>Long Beach.</u>
- Three districts touching the airport

First Draft Maps Packet October 13, 2021 Page 12 Artesia Cerritos Lakewood La Pal H CARSON Hawaiian Gardens G В D LONGBEACH Seal Beach

Plan B

- Deviation of 9.2%
- Preserves 92 of 102 whole neighborhoods
- Western Port district goes up to North Long Beach, but not all the way – allowing a district that goes horizontally at South Street in North Long Beach.
- Three districts touching the airport

Artesia Cerritos Lakewood BIXBY KNOLLS CARSON Hawaiian Gardens LONG BEAC

Plan B

- Airport Departure Community of interest whole in single district.
- Entirety of Cambodia Town primary community of interest in single district with elements of one larger interpretation of that COI
- Largest overlap of LGBTQ
 Community of Interest in this plan, including LGBTQ businesses in Alamitios Beach Neighborhood.

Artesia Cerritos Lakewood CARSON Hawaiian Gardens LONG BEAC

Plan B

- Downtown and surrounding neighborhoods largely within single district.
- CSULB and Puvunga in district with Los Altos, split at boundary with North Los Altos
- Bixby Knolls / California Heights and Los Cerritos whole in single district.
- Three districts touching the airport.

Plan B

- Downtown and surrounding neighborhoods largely within single district.
- CSULB and Puvunga in district with Los Altos, split at boundary with North Los Altos
- Bixby Knolls / California Heights and Los Cerritos whole in single district.
- Three districts touching the airport.

Artesia Cerritos Lakewood CARSON Hawaiian Gardens LONG BEAC

Plan B

- Downtown and surrounding neighborhoods largely within single district.
- CSULB and Puvunga in district with Los Altos, split at boundary with North Los Altos
- Bixby Knolls / California Heights and Los Cerritos whole in single district.
- Three districts touching the airport.

Bellflower Artesia Cerritos Lakewood CARSON Hawaiian Gardens D LONG BEACH B Seal Beach

Plan C

- Deviation of 9.1%
- Preserves 92 of 102 whole neighborhoods
- More Compressed West Side / Port District
- Creates a district that is 50%+ Latino
 Citizen Voting Age Population in "I"

Plan C

- Deviation of 9.1%
- Preserves 92 of 102 whole neighborhoods
- More Compressed West Side / Port District
- Creates a district that is 50%+ Latino
 Citizen Voting Age Population in "I"

Bellflower Artesia Cerritos Lakewood CARSON Hawaiian Gardens D LONG BEACH B Seal Beach

Plan C

- Deviation of 9.1%
- Preserves 92 of 102 whole neighborhoods
- More Compressed West Side / Port District
- Creates a district that is 50%+ Latino
 Citizen Voting Age Population in "I"

Artesia Cerritos Lakewood CARSON Hawaiian Gardens BEACH Seal Beach

Plan C

- Airport Departure Community of interest whole in single district.
- Entirety of Cambodia Town primary community of interest in single district with elements of one larger interpretation of that COI
- Largest portion of LGBTQ COI in this plan, including Los Altos Beach neighborhood

Plan C

- Airport Departure Community of interest whole in single district.
- Entirety of Cambodia Town primary community of interest in single district with elements of one larger interpretation of that COI
- Largest portion of LGBTQ COI in this plan, including Los Altos Beach neighborhood

Artesia Cerritos Lakewood CARSON Hawaiian Gardens BEACH Seal Beach

Plan C

- Airport Departure Community of interest whole in single district.
- Entirety of Cambodia Town primary community of interest in single district with elements of one larger interpretation of that COI
- Largest portion of LGBTQ COI in this plan, including Los Altos Beach neighborhood

Artesia Cerritos Lakewood La Pal CARSON Hawaiian Gardens Seal Beach

Plan C

- Downtown and surrounding neighborhoods largely within single district.
- CSULB and Puvunga in district with Los Altos, split at boundary with North Los Altos
- Bixby Knolls / California Heights and Los Cerritos whole in single district.
- Three districts touching the airport.

Lakewood CARSON Cardens D

Plan D

- Deviation of 8.2%
- Preserves 93 of 102 whole neighborhoods
- Takes District A up the west side of the LA River including port with inclusion of Whillmore, West Village, Washington School and Magnolia District neighborhoods for population equality.

Artesia Cerritos Lakewood CARSON Hawaiian Gardens

Plan D

- Airport Departure Community of interest largely in single district.
- Entirety of Cambodia Town primary community of interest in single district with portions of two larger interpretation of that COI
- Largest portion of LGBTQ COI in this plan, including Los Altos Beach neighborhood

Artesia Cerritos Lakewood CARSON Hawaiian Gardens

Plan D

- Downtown and surrounding neighborhoods largely within single district.
- CSULB and Puvunga in district with Los Altos, split at boundary with North Los Altos
- Bixby Knolls / California Heights and Los Cerritos divided at northern part of Bixby Knolls for population.
- Three districts touching the airport.

Bellflower Artesia Cerritos Lakewood La Pal CARSON Hawaiian Gardens D LONG BEACH Seal Beach

Plan E

- Deviation of 8.6
- Preserves 91 whole neighborhoods
- Based on D, but with different construction of North Long Beach.
- Creates a district that is 50%+ Latino Citizen Voting Age Population in "I"



Artesia Cerritos Lakewood CARSON Hawaiian Gardens

Plan E

- Airport Departure Community of interest split to allow a fourth district to touch the airport
- Entirety of Cambodia Town primary community of interest in single district with elements of two larger interpretations of that COI
- Largest portion of LGBTQ COI in this plan, including Los Altos Beach neighborhood

Artesia Cerritos Lakewood CARSON Hawaiian Gardens

Plan E

- Downtown and surrounding neighborhoods largely within single district.
- CSULB and Puvunga in district with Los Altos, split at boundary with North Los Altos
- Downtown neighborhoods split into three districts with one arm reaching far to the east.
- Three districts touching the airport.

Reduced Deviation Plans

Commission requested that Redistricting Partners provide at least one version of a plan at under 5%. We ended up making under 5% versions of all A - E

- 1) Reduced deviations better meets equal population goals
- 2) Increased splitting of neighborhoods 2-3 in each plan.
- No appreciable impact on the ability to improve representation for any community of interest.







Bellflower Artesia Cerritos Lakewood Н CARSON Hawaiian Gardens D LONG BEACH C Seal Beach

>5% Versions

Each plan has a related version that is under 5% total deviation

Plan A

- Changes increase neighborhood splits through the course of improved balancing.
- Makes it harder to achieve some of the priorities, such as having three districts touch the airport.
- Reduces compactness

Bellflower Artesia Cerritos Lakewood H CARSON Hawaiian Gardens GALLOWVILLE Signal Hill LONG BEACH C Seal Beach

>5% Versions

Each plan has a related version that is under 5% total deviation

Plan A5

- Changes increase neighborhood splits through the course of improved balancing.
- Makes it harder to achieve some of the priorities, such as having three districts touch the airport.
- Reduces compactness

Bellflower Artesia Cerritos Lakewood CARSON Hawaiian Gardens Signal Hill G В D LONABEACH Seal Beach

>5% Versions

Each plan has a related version that is under 5% total deviation

Plan B

- Changes increase neighborhood splits through the course of improved balancing.
- Makes it harder to achieve some of the priorities, such as having three districts touch the airport.
- Reduces compactness

Bellflower Artesia Cerritos Lakewood H CARSON Hawaiian Gardens G В LONABEACH Seal Beach

>5% Versions

Each plan has a related version that is under 5% total deviation

Plan B5

- Changes increase neighborhood splits through the course of improved balancing.
- Makes it harder to achieve some of the priorities, such as having three districts touch the airport.
- Reduces compactness

Bellflower Artesia Cerritos Lakewood CARSON Hawaiian Gardens D LONG BEACH B Seal Beach

>5% Versions

Each plan has a related version that is under 5% total deviation

Plan C

- Changes increase neighborhood splits through the course of improved balancing.
- Makes it harder to achieve some of the priorities, such as having three districts touch the airport.
- Reduces compactness

Bellflower Artesia Cerritos Lakewood CARSON Hawaiian Gardens D LONG BEACH B Seal Beach

>5% Versions

Each plan has a related version that is under 5% total deviation

Plan C5

- Changes increase neighborhood splits through the course of improved balancing.
- Makes it harder to achieve some of the priorities, such as having three districts touch the airport.
- Reduces compactness

Bellflower Artesia Cerritos Lakewood CARSON Hawaiian Gardens D Seal Beach

>5% Versions

Each plan has a related version that is under 5% total deviation

Plan D

- Changes increase neighborhood splits through the course of improved balancing.
- Makes it harder to achieve some of the priorities, such as having three districts touch the airport.
- Reduces compactness

Bellflower Artesia Cerritos Lakewood CARSON Hawaiian Gardens LONG BEACH Seal Beach

>5% Versions

Each plan has a related version that is under 5% total deviation

Plan D5

- Changes increase neighborhood splits through the course of improved balancing.
- Makes it harder to achieve some of the priorities, such as having three districts touch the airport.
- Reduces compactness

Bellflower Artesia Cerritos Lakewood CARSON Hawaiian Gardens D LONG BEACH Seal Beach

>5% Versions

Each plan has a related version that is under 5% total deviation

Plan E

- Changes increase neighborhood splits through the course of improved balancing.
- Makes it harder to achieve some of the priorities, such as having three districts touch the airport.
- Reduces compactness

Bellflower Artesia Cerritos Lakewood CARSON Hawaiian Gardens Signal Hill D Seal Beach

>5% Versions

Each plan has a related version that is under 5% total deviation

Plan E5

- Changes increase neighborhood splits through the course of improved balancing.
- Makes it harder to achieve some of the priorities, such as having three districts touch the airport.
- Reduces compactness

Total Splits and Deviations

	Whole NH	Total Splits
А	93	22
A5	90	28
В	92	25
B5	89	31
С	92	21
C 5	90	21
D	93	21
D5	91	23
Е	91	26
E5	87	33







Amendments to Plans

Changes to plans may need balancing and understanding of tradeoffs. Three types of changes.

- 1) Keeps within deviation and doesn't necessitate other changes.
- 2) Identifying a change and a possible tradeoff with that same district a "one to one swap"
- 3) Identify a change and a set of districts that involves multiple districts a "rotation"

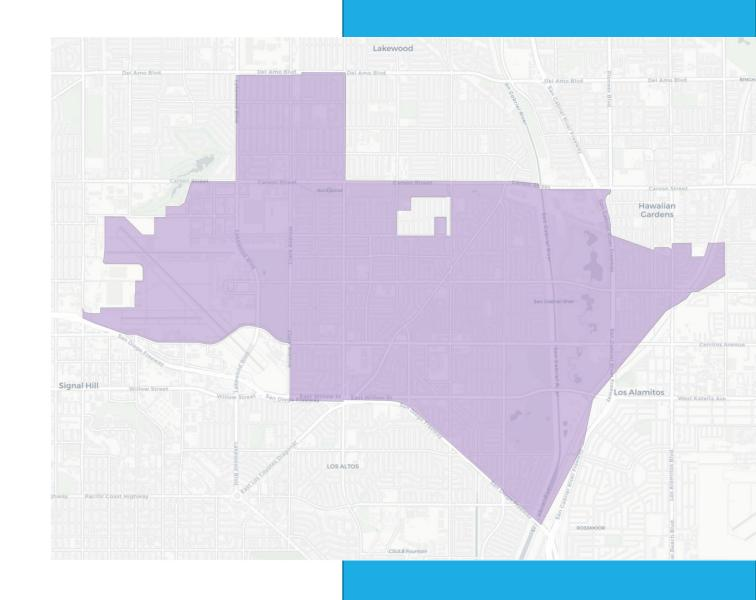






Simple Change

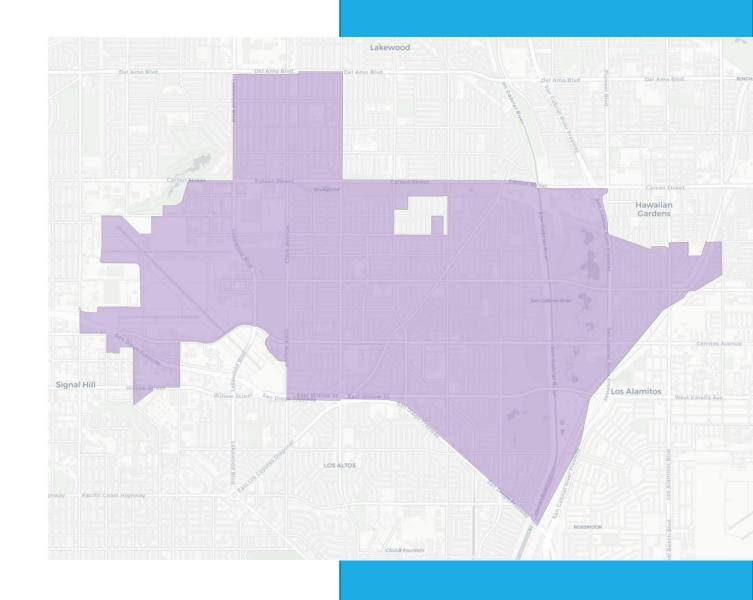
- This district with a portion of the western end that reaches to the airport.
- Could shift airport connection without an impact on the overall plan.





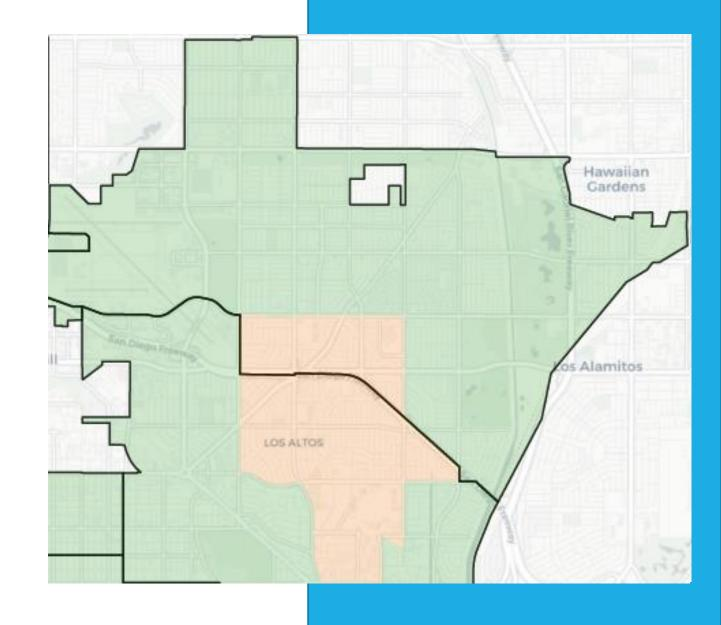
Simple Change

- This district with a portion of the western end that reaches to the airport.
- Could shift airport connection without an impact on the overall plan.



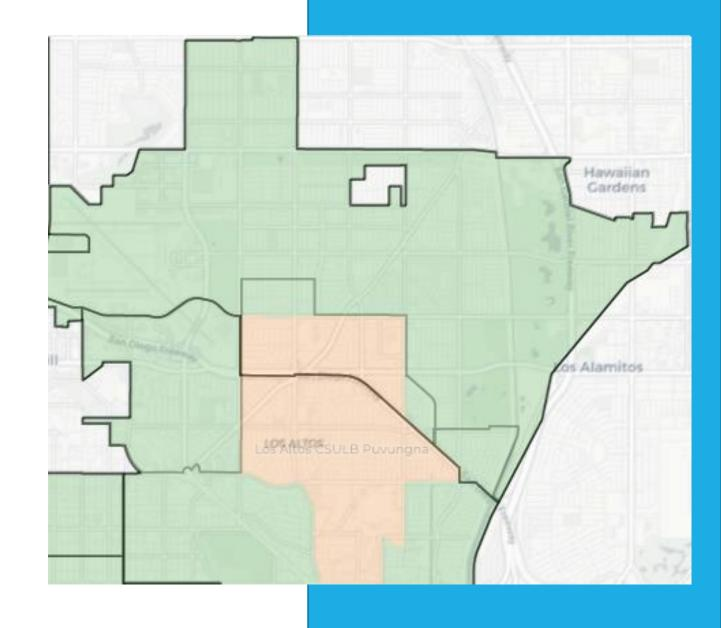


- This border with Los Altos splits between Los Altos and North Los Altos
- Splits Airport COI



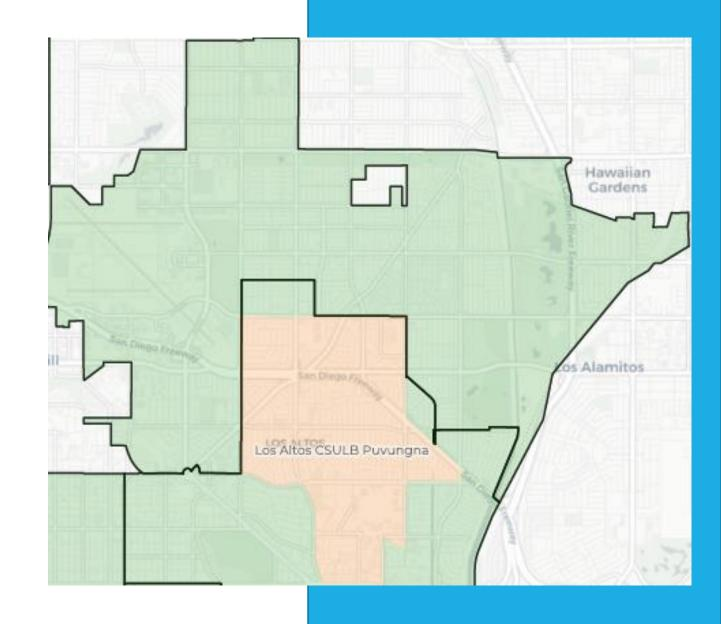


- This border with Los Altos splits between Los Altos and North Los Altos
- Splits Airport COI



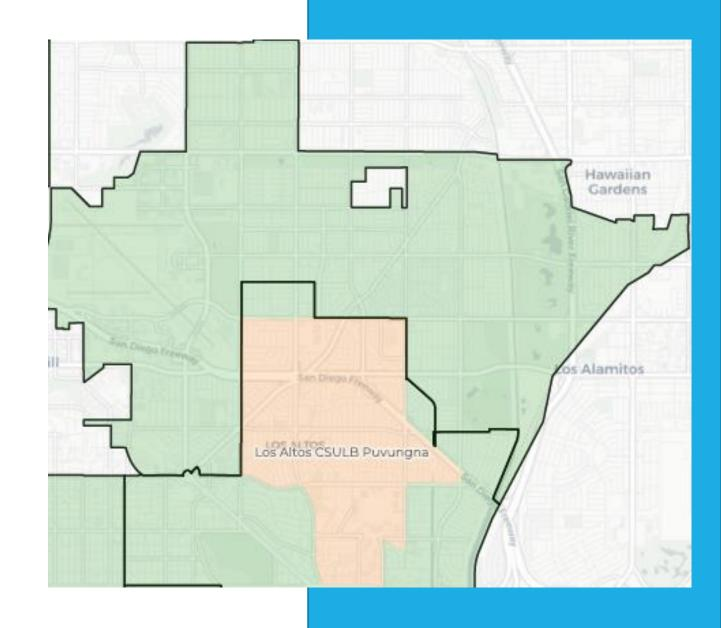


- This border with Los Altos splits between Los Altos and North Los Altos
- Splits Airport COI

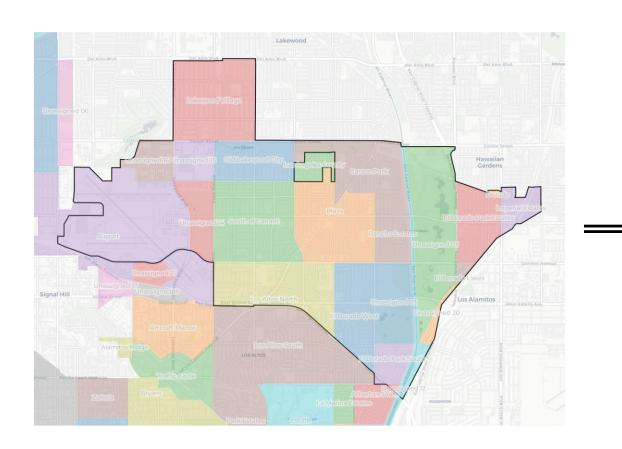


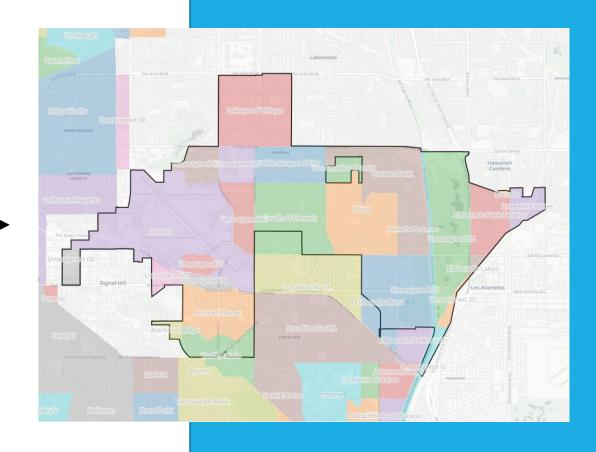


- Can be resolved by changing each district
- Commission can determine if this improves the districts.











Cerritos Lakewood Hawaiian Gardens Los Alamitos F D LONG BEACH B

Rotation Example

- Same border with Los Altos splits between Los Altos and North Los Altos
- This time, going across the airport.

Cerritos Lakewood Hawaiian Gardens Los Alamitos F D LONG BEACH B

Rotation Example

- Same border with Los Altos splits between Los Altos and North Los Altos
- This time, going across the airport.

Cerritos Lakewood Hawaiian Gardens Los Alamitos F D LONG BEACH B

Rotation Example

- Same border with Los Altos splits between Los Altos and North Los Altos
- This time, going across the airport.

Cerritos Lakewood Hawaiian Gardens Los Alamitos D LONG BEACH B

Rotation Example

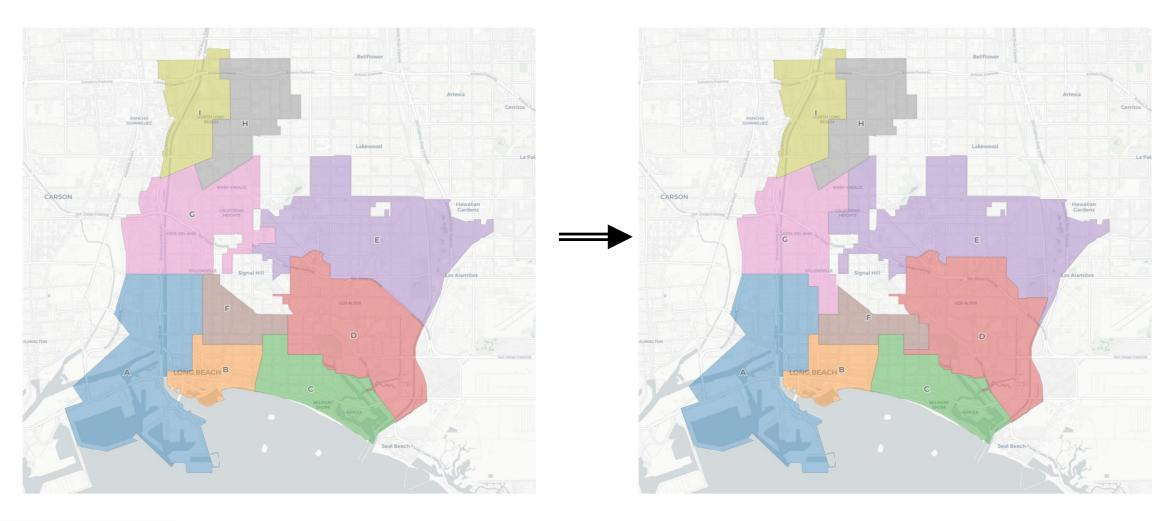
- Same border with Los Altos splits between Los Altos and North Los Altos
- This time, going across the airport.

Cerritos Lakewood Hawaiian Gardens Los Alamitos LONG BEACH B

Rotation Example

- Same border with Los Altos splits between Los Altos and North Los Altos
- This time, going across the airport.

Rotation Example

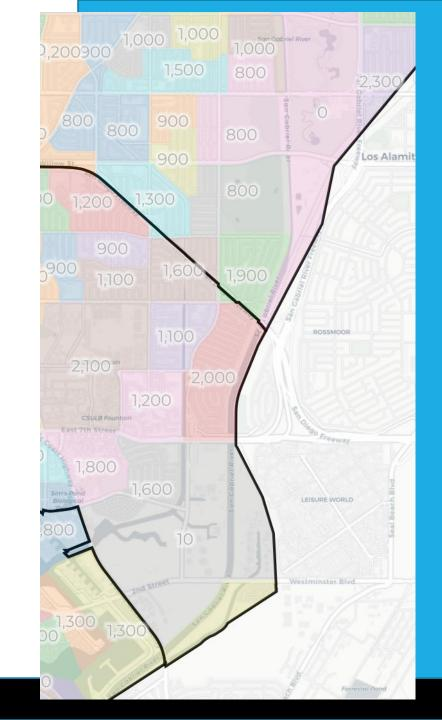




Amendments to Plans

If there are proposed changes we can look at those individually and provide input on if they can be achieved easily or require more adjustments.

- We have access to the population counts by census block group so we can quickly provide an estimated impact of any change.
- The Margin of Error should be ample to provide for small changes without additional steps.






Amendments to Plans

If there are proposed changes we can look at those individually and provide input on if they can be achieved easily or require more adjustments.

- If major changes need to be seen before consideration, we can take a break to perform those changes.
- Any changes that are approved can be completed and made public after the hearing.





What's Next

- Official commission drafts will be made public in advance of a citywide public draft feedback hearing.
- All commission draft plans will go to a final plan selection hearing.
- Final Plan selection hearing will consider only draft plans that have been made public for seven days.
- Numbering of districts is done at the end of the process by the commission using a formula of minimizing the number of residents who have to change district numbers.







