APPEAL OF PLANNING COMMISSION DECISION DEC 17 2020

FOUR PARCELS KNOWN AS 3701 PACIFIC PLACE AND FOUR PARCELS KNOWN AS 3916-4021 AMBECO ROAD

APPELLANT: CARP CITIZENS ABOUT RESPONSIBLE PLANNING

PRESENTER: CORLISS LEE

APRIL 13,2021



THE ASK - TODAY

• Require an Environmental Impact Report (EIR) for the project location - four parcels known as 3701 Pacific Place and four parcels known as 3916-4021 Ambeco Road.

- Deny all requests for
 - Zoning changes
 - Conditional use permit (CUP)
 - Height variance
 - Approval of the Mitigated Negative Declaration (MND)

CONSIDER BEST USE FOR THE GREATEST GOOD

THE ASK - GOING FORWARD

- Deny all approvals and permits for construction
- Considering land-use options as part of an EIR study
- Consider purchasing the properties (or use eminent domain) to meet the dire need for green space along the lower LA River
- Access the many millions of dollars available from local, state, and federal agencies for land acquisition and remediation of river adjacent land in west Long Beach





PARK OR PARKING LOT?



THE PLUS SIDE FOR OPEN SPACE

+ Remediation of this site for OPEN SPACE is simpler than for the proposed development (like Davenport Park)

+ Open space allows emissions to be harmlessly released into the air.



THE DOWNSIDE FOR BUILDING STRUCTURES ON THE SITE

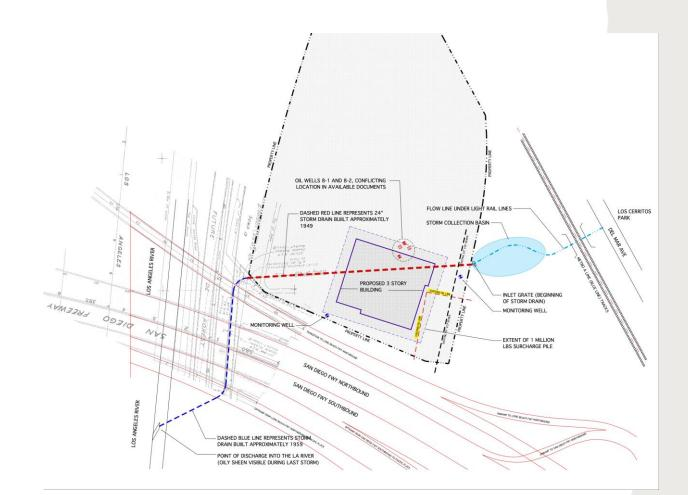
The proposed 1 Million pound self storage facility

- Would cause significant soil displacement of highly contaminated soil
 - Toxins released will travel into the storm drain pipe under the building and that pipe drains into the LA River

TAKE AWAY: Either way, we need an EIR

SUBSTANTIAL ISSUE:

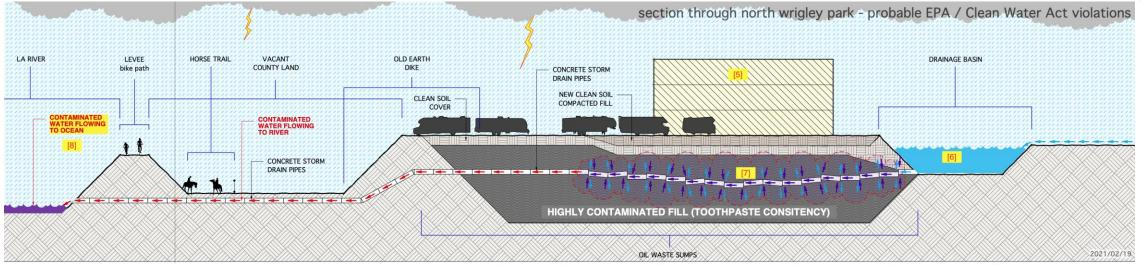
STORM DRAIN PIPE RUNS UNDER SURCHARGE TEST/ PROPOSED BUILDING SITE



THIS ISSUE WAS NOT STUDIED IN THE MND

The pipe is probably already damaged and will allow soil contaminants to be transported into the LA River

CROSS SECTION VIEW OF STORM PIPE



and via the LA River, down to the ocean, contaminating everything in its path, including the beaches. [25]

This view shows the pipe under the weight of the surcharge test soil mound – probably being crushed and damaged under the weight.

A damaged pipe will allow the contaminated soil to enter and flow with water into the LA River

REQUEST FOR HEIGHT VARIANCE

- Request for zone change from light industrial to commercial storage CS
 - Normal commercial storage maximum height is 28'
- Developer applied for height variance of 44 ft (but Public Notice shows 42 ft high) so 16 ft higher than the standard of 28 feet

HOWEVER

- <u>When grading was done, ground level was raised 9 ft</u> at the building location. This addition was not calculated into the height variance.
- 9 ft + 44 ft = 53 ft which is almost twice as high as the standard of 28 ft
- Also note <u>a story pole was not erected</u> on the site showing the proposed building height

In a neighborhood that is mainly two stories, this building will not fit in, and promises to be an eyesore.

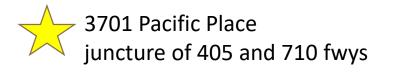
PLEASE DENY HEIGHT VARIANCE



7

THE LOCATION & ITS HISTORY

In 1923 alone the field produced over 68 million barrels of oil





LongBeachOF.jpg (3300×2550) (wikimedia.org)



OIL WELL IN BACKYARD 1928 3841 PACIFIC AVENUE



OIL WELLS ALL OVER THE NEIGHBORHOOD

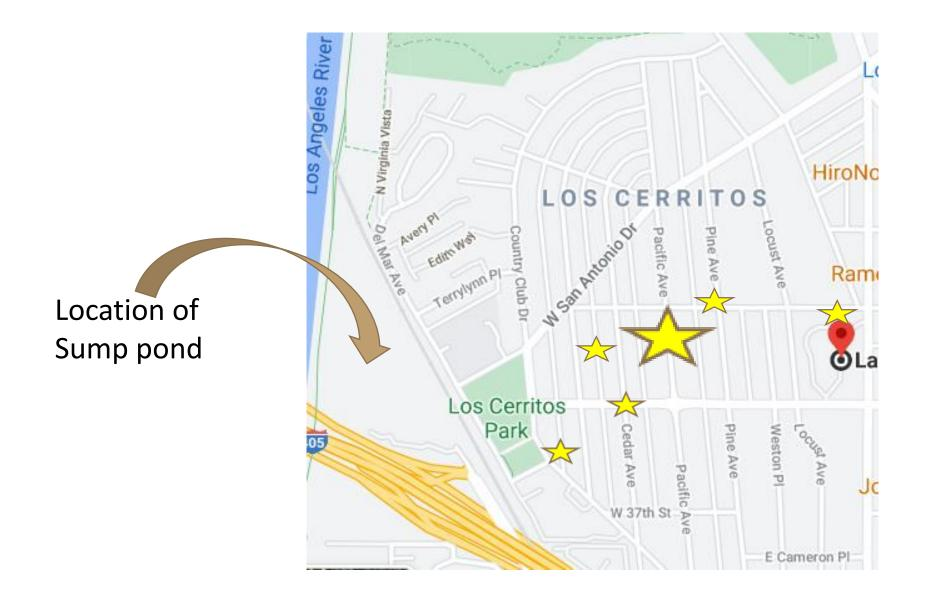


PHOTO OF A SUMP POND 1941 – LONG BEACH OIL FIELDS



3701 PACIFIC PLACE was an oil brine treatment facility from 1926 – 1950s

An estimated 30 - 50 ft of 12 contaminants are still in ground said to be "the consistency of toothpaste."

TAKE AWAY: If ever there was a location deserving of an EIR, this is it.

Photo of Signal Hill Oil Field Sump Pond



The pie shaped property is the location of an old sump pond.

It is less than 200 yards from Los Cerritos School and Los Cerritos Park

13

Residences are also adjacent to this property

KNOWN CONTAMINANTS

MAP OF SAMPLES TAKEN

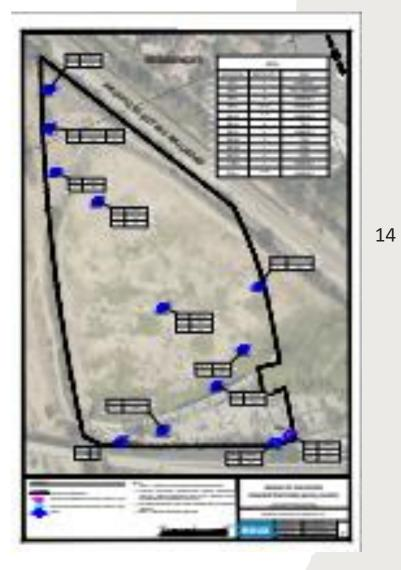
AREAS OF ELEVATED CONCENTRATIONS (AECs) IN SOIL^[1]

AECs		
LOCATION	DEPTH (FT)	срс
SB-1	1	ARSENIC
SB-2	4	TPH, ARSENIC
SB-4	0	ARSENIC
SB-8	8, 13	ARSENIC
SB-22	1, 3	ARSENIC
SB-24	9	TPH
SB-31	2	ARSENIC
SB-36	5	TPH
SB-38	1	LEAD
SB-45	0	LEAD
T-SB1	1	ARSENIC
RTB-1	5, 20	ARSENIC

LEAD

ARSENIC

TPH Total petroleum hydrocarbons



CONCENTRATIONS ARE IN MILLIGRAMS PER KILOGRAM (MG/KG

HAZARDOUS SUBSTANCES - ARSENIC

ELEVATED CONCENTRATIONS:

- All the samples recorded on the map on the prior page **exceed EPA standards** for arsenic and they are distributed across the site.
- A few examples from the site are provided below:
 - Sample SB1 westside/ north corner of the site at 1 ft depth 53.4 mg/kg
 53400 ppb divided by 390 ppb = 139 139X the acceptable limit
 - Sample SB22 middle of the site *at one 1ft depth* 18.9 mg/kg
 18900 ppb divided by 390 ppb = 48.46 48X the acceptable level
 - Sample SB22 at 3 ft depth 29.9 mg/kg
 29900 ppb divided by 390 ppb = 76.67 77X the acceptable level



Taken from Earth Magazine "For soils, federal EPA guidelines for standards of concern begin at 390 ppb,or 0.39 parts per million (ppm)." https://www.earthmagazine.org/article/natural-arsenic-levels-ohio-soils-exceed-regulatory-standards Aug 2014

HAZARDOUS SUBSTANCES - LEAD, BENZENE

LEAD:

- Sample SB38 2260 mg/kg
- OEHHA Acceptable level: 80 mg/kg soil for residential property and 320 mg/kg soil for commercial/industrial property7 7X the acceptable limit for industrial

28X for residential

BENZENE

 One TPH compound (benzene) has been shown to cause cancer (leukemia) in people. The International Agency for Research on Cancer (IARC) has determined that benzene is carcinogenic to humans (Group 1 classification).

Elevated concentrations of benzene and methane were detected in soil vapor at nine locations

THIS SIGN WAS POSTED AT THE SITE BY THE SO COAST AIR QUALITY MGMT. DISTRICT

THIS SITE CONTAINS SOILS THAT CONTAIN THE FOLLOWING CHEMICALS: [LEAD & ARSENIC] TO REPORT ANY DUST LEAVING THE SITE PLEASE CALL BOB BOYLE 949-903-9690 OR THE SOUTH COAST AIR QUALITY MANAGEMENT DISTRICT AT 1-800-CUT-SMOG





• Neighbors reported seeing billowing clouds of dust from the freeway on their way home (Aug 24, 2020)

THE PURPOSE OF A CEQA EIR IS TO:


- Disclose to the public the significant environmental effects of a proposed discretionary project
- Disclose to the public the agency decision making process
- Enhance public participation in the environmental review process through scoping meetings, public notice, public review, hearings, and the judicial process;
- Improve interagency coordination through early consultations, scoping meetings, notices of preparation, and State Clearinghouse review;
- Prevent or minimize damage to the environment through development of project alternatives, mitigation measures, and mitigation monitoring.

CalEnviroScreen is a mapping tool that helps identify California communities that are most affected by <u>many sources of</u> pollution

Legend

Draft CalEnviroScreen 4.0 Results

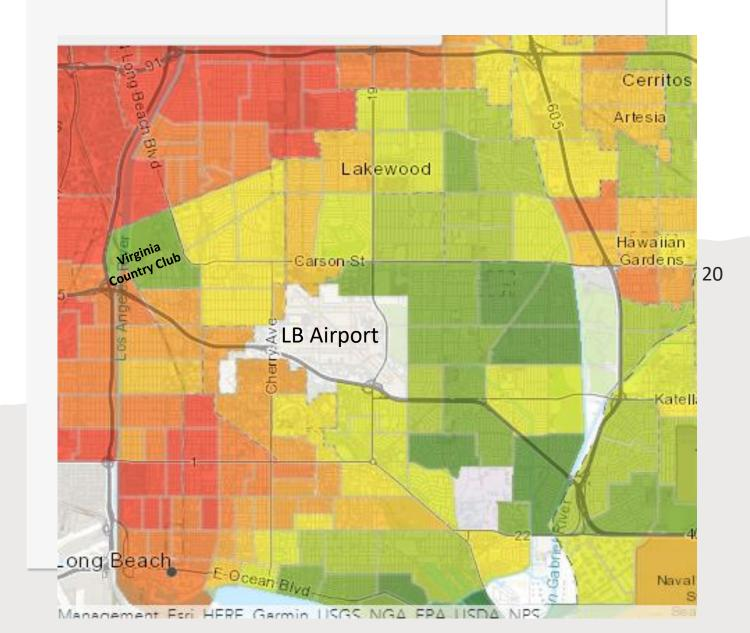
> 90 - 100 (Highest Scores) > 80 - 90 > 70 - 80



> 30 - 40 > 20 - 30 > 10 - 20

0 - 10 (Lowest Scores)

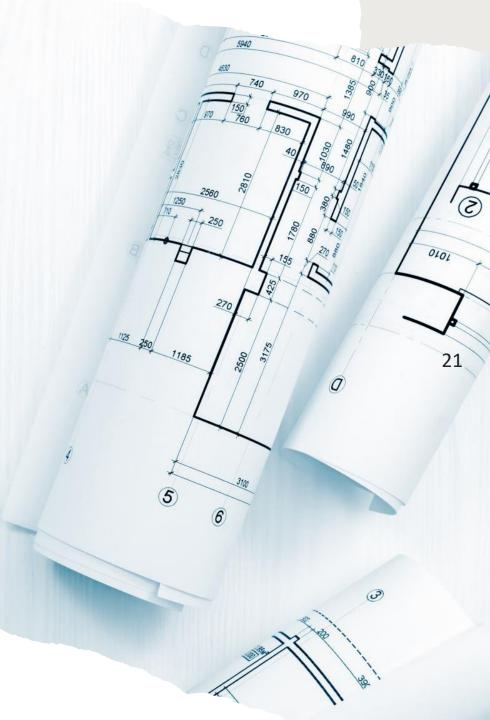
CAL ENVIROSCREEN 4.0



CEQA REQUIREMENTS

No projects which would cause significant environmental effects should be approved as proposed if there are feasible alternatives or mitigation measures that would lessen those effects.

SEE LIST OF CEQA ISSUES FROM MULTIPLE PERSONS AND ORGANIZATIONS INCLUDING CALIFORNIA FISH AND WILDLIFE



SUMMARY

Adverse impacts expected are numerous and require an EIR

- air quality
- aesthetics
- biological resources
- geology/soils
- hazards/hazardous materials
- historic and cultural resources, tribal resources
- hydrology and water quality, stormwater issues*
- Recreational opportunities
- and other impacts

A NO VOTE ON THE MND HAS MANY BENEFITS

- Requires an EIR which provides full disclosure to the public on environmental and cultural issues
- Allows the discussion on alternative uses
 The land use plan
 Riverlinks Plan
 LA River Masterplan

