

#### CITY OF LONG BEACH

DEPARTMENT OF PARKS, RECREATION & MARINE



2760 N. Studebaker Road, Long Beach, CA 90815-1697 (562) 570-3100 • FAX (562) 570-3109 www.LBParks.org

best in nation

July 16, 2019

HONORABLE MAYOR AND CITY COUNCIL City of Long Beach California

#### **RECOMMENDATION:**

Receive and file the Drake Chavez Vision Plan;

Adopt a Resolution authorizing the City Manager, or designee, to submit a grant application to the California Department of Parks and Recreation for the first phase of the Drake Chavez Vision Plan Implementation Project; accept said grant, if awarded, in an amount of \$8,500,000 in Statewide Park Development and Community Revitalization Program funding; execute all documents necessary to accept the funds for the implementation of the Drake Chavez Vision Plan; and,

Accept Statutory Exemption SE-19-191. (District 1)

#### DISCUSSION

On June 5, 2018, California voters passed the Parks, Environment, and Water Bond (Proposition 68), which authorized \$4 billion in general obligation bonds for state and local parks. The measure required that between 15 and 20 percent of the bond funds, depending on the type of project, be dedicated to projects in communities with median household incomes less than 60 percent of the statewide average; that 60 percent threshold amounted to about \$39,980 in 2016. The largest amount of bond revenue, \$725 million, was earmarked for neighborhood parks in park-poor neighborhoods in accordance with the Statewide Park Development and Community Revitalization Act of 2008's competitive grant program. The California Department of Parks and Recreation (DPR) has notified applicants that \$650,275,000 will be distributed throughout multiple rounds. Grant awards are anticipated to be announced in January 2020.

In 2010, the Drake Chavez Greenbelt Master Plan was completed, following a series of stakeholder discussions and community meetings. This community engagement effort, and ultimately the Master Plan, focused on amassing properties for park purposes that would connect Cesar E. Chavez Park to Drake Park, through the development of wetlands and passive and active open space (Attachment A). The City had received a series of grants from the Safe Neighborhood Parks, Clean Water, Clean Air and Coastal Protection Bond Act of 2000 (Proposition 12), the Safe Drinking Water, Clean Water, Watershed Protection and Flood Protection Act (Proposition 13), the California Clean Water, Clean Air, Safe Neighborhood Parks, and Coastal Protection Act of 2002 (Proposition 40), and Redevelopment Agency Central Project Area Revenue Bond proceeds to purchase a 1.20-acre property at 903 Fairbanks Avenue, the 5.05-acre Los Angeles

HONORABLE MAYOR AND CITY COUNCIL July 16, 2019 Page 2

Metropolitan Transportation Authority Bus Lot, and 8.9 acres previously owned by the Union Pacific Railroad Company.

Since the completion of the Drake Chavez Master Plan, many new projects have begun to impact these future park parcels, including Long Beach Municipal Urban Stormwater Treatment Facility (LB MUST), the I-710 Realignment Project proposed by the California Department of Transportation, and the Shoemaker Bridge Replacement Project. The Drake Chavez Vision Plan (Vision Plan) incorporates these new projects, new feedback from the community, and updates the original Drake Chavez Master Plan.

The Vision Plan serves as a visionary document to guide future improvements at the acquired, undeveloped park parcels as well as future improvements to Drake and Cesar E. Chavez Parks to address the needs of the community (Attachment B).

In 2016, the Los Angeles County Department of Parks and Recreation completed a Needs Assessment for parks throughout the region, including Long Beach, using indicators such as socioeconomics, public health, and land use. The Needs Assessment results showed that there is 1.65 park acres per 1,000 residents at Cesar E. Chavez Park and 1.98 park acres per 1,000 residents at Drake Park, and 22 percent of the population surrounding these parks need park space and are categorized as a critically-underserved areas. This competitive grant will provide an opportunity to develop an undeveloped park parcel into a multi-benefit project with new and renovated recreation features, and integration of environmental design features that would promote water conservation, reduce energy consumption, improve air quality, improve human health and increase outdoor recreation opportunities. Funds awarded through the Proposition 68 would fund projects designed to contribute to the success of the City's efforts to provide a healthy, and safe park spaces within underserved areas.

The City's Parks, Recreation, and Marine Department partnered with the First Council District, the Willmore Heritage Neighborhood Association, Communities with Power to Change, the nonprofit Kounkuey Design Initiative, and Public Health Advocates to conduct community engagement for the Vision Plan. So far, these groups have conducted nine public workshops, and developed three community-sourced vision concepts for the park. The public workshops examined desired amenities, prioritized community feedback and voted on top park improvement ideas. The Vision Plan is a plan for future park investment, anticipated over a long-term horizon, which will be implemented incrementally over time as capital, maintenance and operating resources allow.

The first opportunity for funding the first phase of the Vision Plan is the first round of Proposition 68 funding. The Parks, Recreation and Marine and Public Works Departments are requesting authorization to submit an application for the Drake Chavez Vision Plan Implementation Project (Project) to request \$8,500,000 in grant funds from the California Department of Parks and Recreation, Statewide Park Development and Community Revitalization Program. The Project proposes a variety of family-oriented amenities, from passive to active, that promote physical health and well-being for all ages, including a running trail with mile markers around the site; centralized active area with sport courts and exercise machines; landscaped buffers; community garden to mitigate noise for neighbors; and, outdoor performance and picnic area, a playground, skate park, dog park, restrooms, parking and site furnishing.

HONORABLE MAYOR AND CITY COUNCIL July 16, 2019 Page 3

This Project was determined to best fit Proposition 68 requirements and maximize competitiveness because it: (1) is located in a park-deficient area and serves identified populations needing access to open space; (2) is in an area with significant poverty; (3) has been developed from significant community engagement and a community-based planning process; and, (4) leverages partnerships with the neighborhood association. The Project is also consistent with: (1) the City's 2003 Open Space and Recreation Element that adopted a citywide goal of eight acres of parkland per 1,000 residents; (2) the County of Los Angeles' 2016 Countywide Comprehensive Parks and Recreation Needs Assessment; and, (3) the City's Economic Blueprint that identifies Quality of Life as a focus area with an objective to increase public parkland per 1,000 people with an emphasis on "park poor" areas; (4) Los Angeles River Master Plan; and, (5) the Long Beach RiverLink plan developed by the City in 2003-2007.

The Project has been reviewed under the California Environmental Quality Act and Statutory Exemption SE 19-191 (Attachment C) was issued for this recommendation.

This matter was reviewed by Deputy City Attorney Arturo D. Sanchez on June 19, 2019 and by Revenue Management Officer Geraldine Alejo on June 24, 2019.

#### SUSTAINABILITY

Project funding will support the implementation of the first phase of the Vision Plan, increasing access to open space that reduces greenhouse gas emissions and improves air quality. Any exercise loops, sports fields, and fitness equipment purchased through this grant will provide new passive walking trails that encourage healthy outdoor exercise, which help to decrease obesity and other adverse health impacts. This Project will use and feature sustainable materials. This Project is consistent with the City's sustainable construction practices and Livability Initiative and increases the amount of open space acres, consistent with the City's Open Space Element.

#### TIMING CONSIDERATIONS

City Council action is requested on July 16, 2019, to submit the Resolution to DPR prior to the grant deadline of August 5, 2019.

#### FISCAL IMPACT

If the grant is awarded, up to \$8,500,000 in project costs will be eligible for reimbursement by the grant. The grant does not require matching funds or in-kind services. Upon grant award and prior to Project initiation, the Parks, Recreation and Marine Department will return with a request for appropriation, offset by grant funds. The total first phase Project costs are estimated at \$8,500,000, which includes direct Project costs including construction contingency, design, construction support, labor compliance, and related project oversight. The Project will include renovating the community center, an open grass area, a playground area, adding a walking/jogging trail, a picnic area, a shade structure, outdoor fitness equipment, outdoor seating, and sports field. Upon Project completion, the Parks, Recreation, and Marine Department will be responsible for ongoing operating and maintenance costs, which are unknown at this time and will be estimated based on the scope awarded. Ongoing operating and maintenance costs are not budgeted and will be requested as part of the budget process. This recommendation has no staffing impact beyond the normal budgeted scope of duties and is consistent with existing City Council priorities. This recommendation will result in a positive impact on jobs, although the exact number is unknown at this time.

HONORABLE MAYOR AND CITY COUNCIL July 16, 2019 Page 4

#### SUGGESTED ACTION:

Approve recommendation.

Respectfully submitted,

**Gerardo Mouet** 

DIRECTOR OF PARKS, RECREATION AND MARINE

Craig Beck

**DIRECTOR OF PUBLIC WORKS** 

GM:SS:MR:vhd

Attachments:

Resolution

A - 2010 Drake Chavez Master Plan B - Drake Chavez Vision Plan C - Statutory Exemption SE-19-191

APPROVED:

ATRICK H. WEST

### OFFICE OF THE CITY ATTORNEY CHARLES PARKIN, City Attorney 333 West Ocean Boulevard, 11th Floor Long Beach. CA 90802-4664

#### RESOLUTION NO.

A RESOLUTION OF THE CITY COUNCIL OF THE CITY OF LONG BEACH APPROVING THE APPLICATION FOR STATEWIDE PARK DEVELOPMENT AND COMMUNITY REVITALIZATION PROGRAM GRANT FUNDS

WHEREAS, the State Department of Parks and Recreation has been delegated the responsibility by the Legislature of the State of California for the administration of the Statewide Park Development and Community Revitalization Grant Program, setting up necessary procedures governing the application; and

WHEREAS, said procedures established by the State Department of Parks and Recreation require the applicant to certify by resolution the approval of the application before submission of said application to the State; and

WHEREAS, successful applicants will enter into a contract with the State of California to complete the Grant Scope project;

NOW, THEREFORE, the City Council of the City of Long Beach resolves as follows:

Section 1. Certifies that the City of Long Beach ("Applicant") has or will have available, prior to commencement of any work on the project included in this application, the sufficient funds to complete the project.

Section 2. Certifies that if the project is awarded, Applicant has or will have sufficient funds to operate and maintain the project.

Section 3. Certifies that Applicant has reviewed, understands, and agrees to the General Provisions contained in the contract shown in the Grant Administration Guide.

Section 4. Delegates the authority to the City Manager or designee to

OFFICE OF THE CITY ATTORNEY CHARLES PARKIN, City Attorney 333 West Ocean Boulevard, 11th Floor Long Beach. CA 90802-4664

1

2

3

4

5

6

7

8

9

10

11

12

13

14

15

16

17

18

19

20

21

22

23

24

25

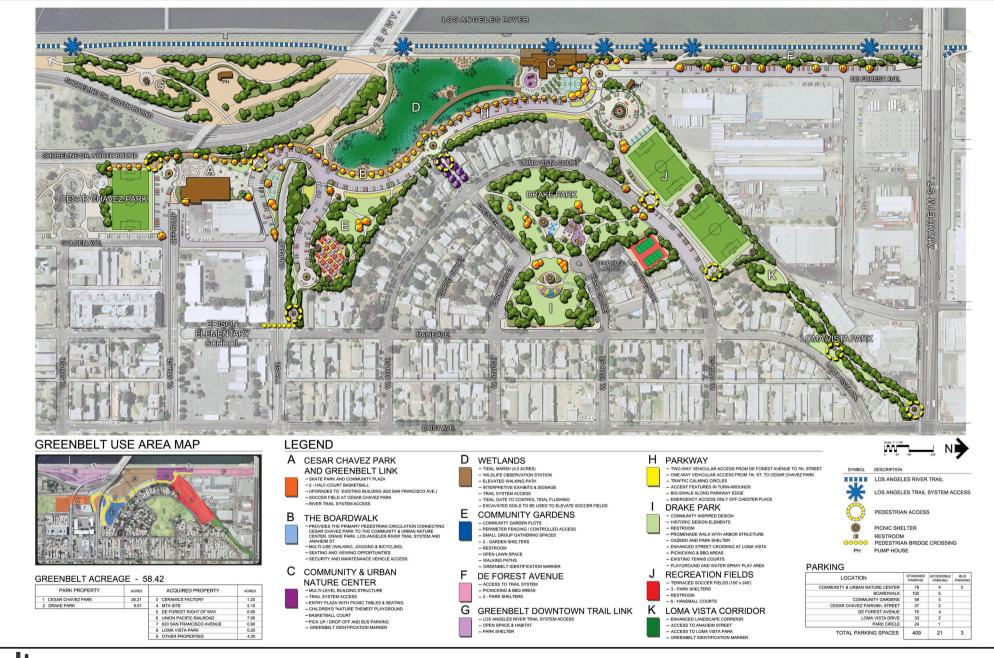
26

27

28

conduct all negotiations, sign and submit all documents, including, but not limited to applications, agreements, amendments, and payment requests, which may be necessary for the completion of the Grant Scope. Section 5. Agrees to comply with all applicable federal, state and local laws, ordinances, rules, regulations and guidelines. Will consider promoting inclusion per Public Resources Code Section 6. §80001(b)(8 A-G). This resolution shall take effect immediately upon its adoption Section 7. by the City Council, and the City Clerk shall certify the vote adopting this resolution. I hereby certify that the foregoing resolution was adopted by the City Council of the City of Long Beach at its meeting of \_\_\_\_\_\_, 2019 b by the following vote: Councilmembers: Ayes: Noes: Councilmembers: Absent: Councilmembers: City Clerk

#### ATTACHMENT A







### DRAKE CHAVEZ VISION PLAN

**JULY 16, 2019** 



### CONTEXT MAPS FROM MEETING #1

MAPAS CONTEXTUALES DE JUNTA #1

# A community process was conducted in the early 2000s to create the Drake Chavez Master Plan.

Hubo un proceso comunitario en los años 2000 para crear el Plan Maestro Drake Chavez.

# Since that time, several new projects have been planned for the area, including:

Desde ese entonces, se han planeado varios projectos nuevos para el área, incluyendo:

1. The Long Beach Municipal Urban Stormwater Facility (LB-MUST) and associated wetlands

Instalaciones de Tratamiento de Aguas Pluviales Urbanas Long Beach (LB-MUST) y humedales asociadas

2. A Shoemaker Bridge realignment to the south of its current location, which will place Shoreline Drive closer to the river and make new areas of Chavez Park accessible to the community

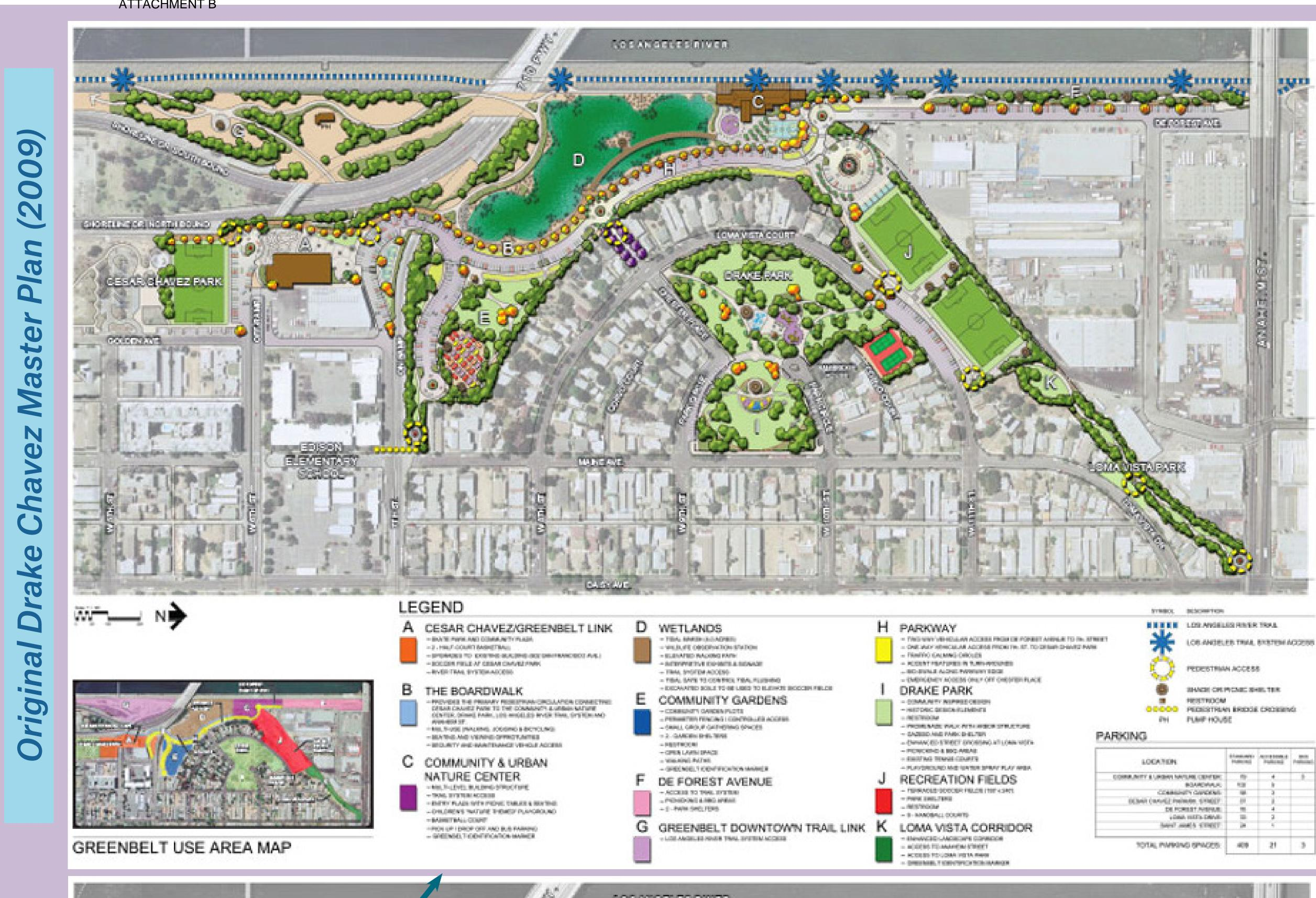
Realineación del Puente Shoemaker as sur de su ubicación presente, lo cual colocará a Shoreline Drive junto al rio y hará nuevas areas del Parque Chavez accessibles a la comunidad

3. An I-710 realignment to the south of Chavez Park (details still forthcoming)

Realineación del I-710 al sur del Chavez Park (detalles en preparación)

We are now updating the Master Plan to apply for a grant from the Statewide Parks Program (SPP) to develop the city-owned MTA lot into a new park!

Estamos actualizando el Plan maestro para aplicar a una subvención del Programa Estatal de Parques (SPP) para desarrollar el lote MTA en un nuevo parque!





- SCIENAPSID NACIONG PARK

- TRIAL SYSTEM ADDESS:

2 - GARCIEN B-61/1096

- PROFESSION ...

- CIPER LAWREDPACE

- Year Albert Politics

- BUTENMETTAL DISHBELL SIGNADE

CORRESPOND CARDEN PLOTS

- SMINLL GROUP GATHERING SPACES

- GRECNOELT KNEWFIFTCH/TICK MARKETER

LOS ANGUES PAUS TWAL SYSTEM ACCESS

DE FOREST AVENUE

- ACCESS TO THAT, SYSTEM

PROHODOWS A REGISTRAS

- S - PWW SMCLTERS

- TISA, SAPE TO CONTROL FISA, PURSHING

COMMUNITY GARDENS

PERMETER PENCHALL CONTROLLES ACCESS.

- DECAMPED BOILE TO BE LIBED TO BLEWATE BROKKER FIELDS

- IPORKES TO EXETTIG SUCCING DOCUMERANCED FAIL)

- PROVIDES THE PROBABLY PROSESTRAN-ORGANICA CONSECTIVE

CONTEX. DEGREE PARK, 105 HIGGS ES RVEX THAI, DYSTORIAGO.

DESAR CAUSED PAIN TO THE DOMBANCY & URBAN MATURE.

- BODDER FIELE AF CEBAR CHAYEZ FRANC

HIS, THOSE PAYANNE, JOSEPHO EBICYCLANS

- BEQUARTY AND HARDENANCE VEHICLE ACCESS

- BATEL PLACE WITH PROVE THRUST & BAYENG

- PROCEPT DROP OFF AND BUS PARKING - SPEEMSD, TICROTOPICATION MARKET.

- OHLORENS TWO LIFE THEMED PLANCEOUNG

- SEATING AND VERNIS OFFICE ANTIES

COMMUNITY & URBAN

- Mar, Ti-LEVEL BLALDING-STRUCTURE

- TRAIL SYSTEM ACCION

GREENBELT USE AREA MAP

-- BIVER TRAK SYSTEMACCESO

THE BOARDWALK

- PRINTING GALMING-DRIVUES

- ACCUST PRATURES IN TURN WICKINGS

- COMMANTY NUPREE CROSSIN

HISTORIC DEBICH FLEMBRITE

- GAZEGO AND PARK B-ELTEN

- PICHICKING & BIIQ ANEAS.

- EMILTING TENNIS COURTS

- PRINCESHOLTERS

- 9057900W

"would - 9 - BANOBALL DODATS

- PROBLEMS: MAJOR STRUCKS STRUCKS

DRAKE PARK

- NOT THE REAL PROPERTY.

... BO-BINLE ACKS NAMED IN TOOL

EMBRGENEY ACCESS ONLY OFF CHESTER PLACE.

ENHANCED STREET EROSEING AT LONG VESTIG

- PLEYDROUND MIC WATER SPRAY PLAY WEA

RECREATION FIELDS

- PSHRADED GOODER PELCE (1951 x 340)

LOMA VISTA CORRIDOR

ENEWWORLD-MICHIGHT COMMISSION

- NODERS TO JAMANESI STREET - NODERS TO JORA HETA RIVE - DIESIMIE, T DENTIFICATION JAMANES PEDESTRIAN ACCESS

ODODO PEDESTRIAN ERDOE CROSSING

PERTUGNA

BOARDINALIU

101AL PM90NG (\$PACES: 409 21

COMMUNITY GARDENS

DEPOREST NORMALIS

SANT MACS CINCIL

PH PUMP HOUSE

CORRUNTY EUROPI MYUNE CENTER:

DCSHR CHAVEZ PHONON, STREET

SHACK OF PICKED SHELTER

# SURVEY RESULTS

RESULTADOS DEL CUESTIONARIO

We conducted a survey with residents over the course of a month to see what priorities the community had for the new park space. This is what we heard.

Administramos un cuestionario con residentes durante un mes para ver cuales prioridades tiene la comunidad para el nuevo espacio del parque. Esto es lo que escuchamos.

# TOP 5 PRIORITIES TO GUIDE THE DESIGN PROCESS?

5 MAYORES PRIORIDADES PARA GUIAR EL PROCESO DE DISEÑO

1 SAFETY	SEGURIDAD
2 © EDUCATION	EDUCACIÓN
3 C HEALTH	SALUD
4 EQUITY	EQUIDAD
5 SUSTAINABILITY	SUSTENTABILIDAD

# TOP 5 USER GROUPS TO BE MOST MINDFUL OF IN THE DESIGN

5 MAYORES GRUPOS DE USUARIOS DE QUIENES SER MÁS CONSCIENTES EN EL DISEÑO DEL PARQUE

1 FAMILIES	FAMILIAS
2 CHILDREN	NIÑOS
3 ACCESSIBILITY	ACCESIBILIDAD
4 SENIORS	GENTE MAYOR
5 TEENS	ADOLECENTES

# TOP 10 PROGRAMS FOR THE NEW PARK SPACE

10 MAYORES PROGRAMAS PARA EL NUEVO ESPACIO DEL PARQUE

ATTACHMENT B

EDUCACIÓN
ARTES
COCINA
CULTURA
DEPORTES
ADOLECENTES
TECNOLOGÍA
GENTER MAYOR
BAILE
MÚSICA

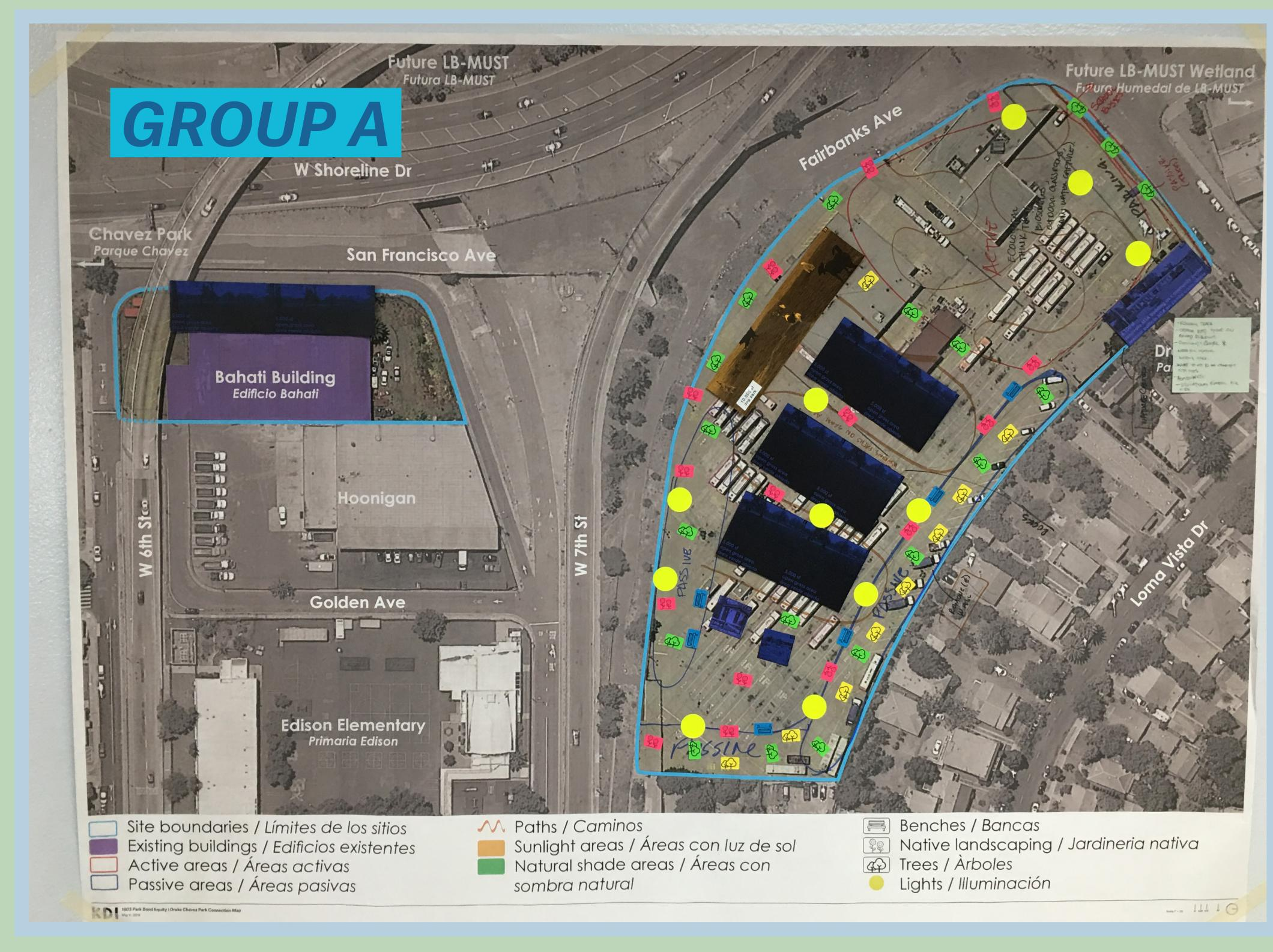
# TOP 10 AMENITIES FOR THE NEW PARK SPACE

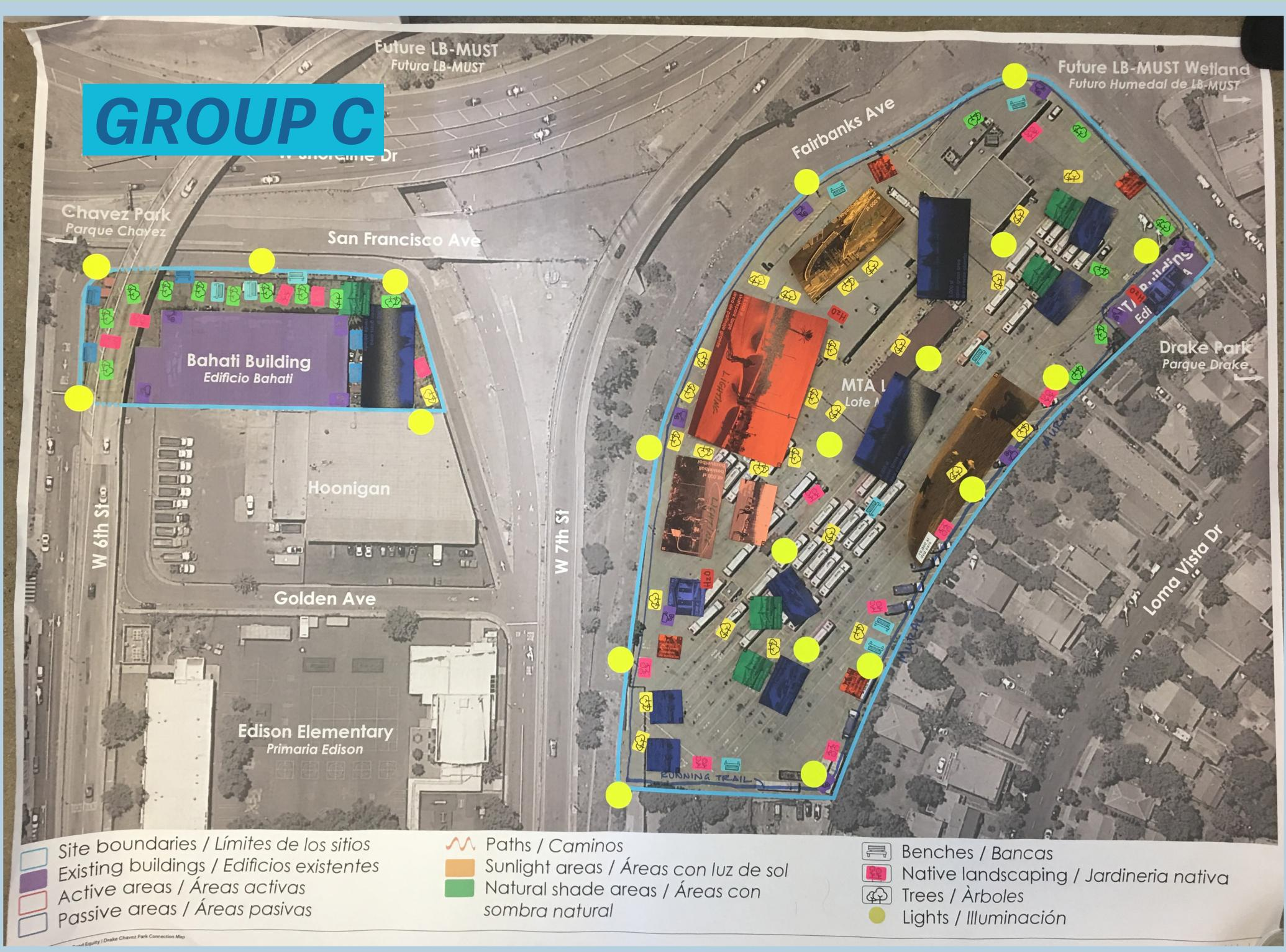
10 MAYORES ELEMENTOS PARA EL NUEVO ESPACIO DEL PARQUE

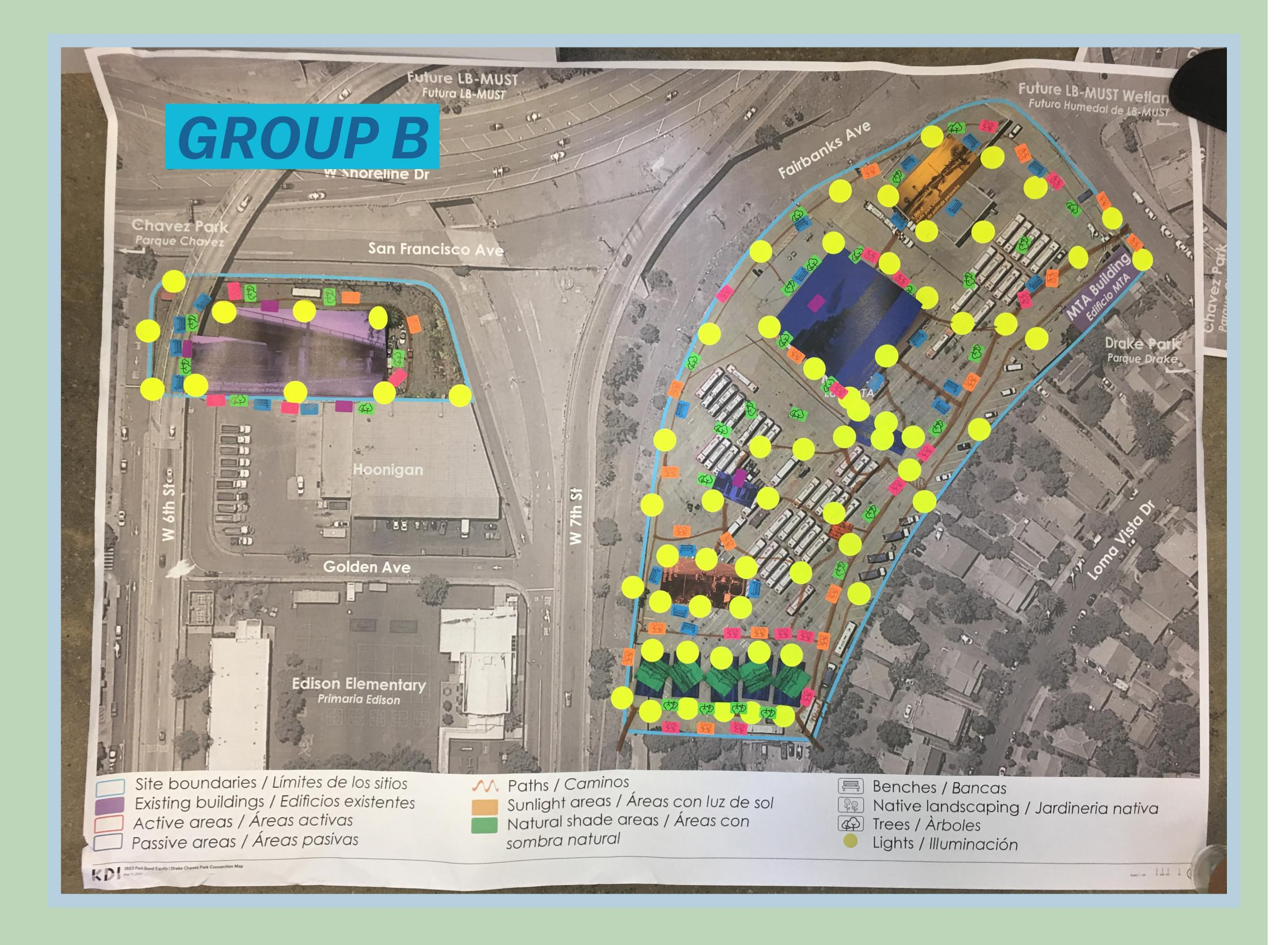
1 BATHROOMS	BAÑOS
2 PLAYGROUND	JUEGOS PARA NIÑOS
3 WALKING / JOGGING TRAILS	CAMINOS
4 SPORTS FIELD	CAMPO DE DEPORTES
5 COMMUNITY CENTER	CENTRO COMUNITARIO
6 COMMUNITY GARDEN	JARDÍN COMUNITARIO
7 COMMUNITY ART / MURALS	ARTE COMUNITARIO / MURALES
8 OUTDOOR FITNESS EQUIPMENT	MAQUINAS DE EJERCISIO
9 SHADE STRUCTURES	ESTRUCTURAS DE SOMBRA
10 DOG PARK	ESPACIO PARA PERROS

## COMMUNITY MAPS FROM WORKSHOP #3

MAPAS COMUNITARIOS DE TALLER #3







## DRAFT CONCEPTS FROM WORKSHOP #4

CONCEPTOS BORRADOR DE TALLER #4

### CONCEPT 1

# ECOLOGICAL THINK-TANK

Large expanses of open space that are both inviting and educational.

#### **KEY FEATURES:**

- 1. Large amount of open space to serve as an outdoor learning space of all things ecological
- 2. Community gardens and dog park
- 3. Winding paths and tracks for recreation
- 4. Green buffers on the perimeter of site to protect home owners from noise

#### **BUILDINGS:**

- 1. Community Center from renovated MTA Building
- 2. Bahati building to be retained for possible future renovation, with open green spaces added

#### **AMENITIES INCLUDED:**

- **☑** Restrooms
- ☑ Hydration station
- ☑ Parking lot
- ☑ Walking and running paths

**ATTACHMENT B** 

- ✓ Open grass area
- ☑ Community garden
- □ Playground
- ☐ Picnic area with shade
- □ Indoor sports center
- □ Basketball court
- □ Volleyball court
- □ Exercise equipment
- □ Skate park
- ☑ Dog park
- **☑** Community center
- ✓ Outdoor classroom
- □ Outdoor performance space

### CONCEPTO 1

# LABORATORIO ECOLÓGICO

Grandes áreas de espacio abierto que son tanto cómodas como educacionales.

### CARACTERÍSTICAS PRINCIPALES:

- 1. Gran cantidad de espacio abierto para el aprendizaje de temas ecológicos
- 2. Jardines comunitarios y parque para perros
- 3. Caminos serpenteantes para caminar y correr
- 4. Zonas verdes en el perímetro del sitio para proteger a los vecinos del ruido

#### **EDIFICIOS:**

- 1. Edificio MTA renovado como un centro comunitario
- 2. Edificio Bahati se preserva para una posible renovación futura, con espacios verdes abiertos añadidos

#### **ELEMENTOS INCLUIDOS:**

- **☑** Baños
- ☑ Estación de hidratación
- ☑ Estacionamiento
- **☑** Caminos para correr y caminar
- ☑ Área verde
- ☑ Jardín comunitario
- □ Juegos para niños
- ☐ Área de picnic con sombra
- □ Centro de deportes bajo techo
- □ Cancha de basquetbol
- □ Cancha de voleibol
- ☐ Máquinas de ejercicio
- □ Parque de patinaje
- ☑ Parque para perros
- ☑ Centro comunitario
- ☑ Salón al aire libre
- □ Escenario al aire libre



## DRAFT CONCEPTS FROM WORKSHOP #4

CONCEPTOS BORRADOR DE TALLER #4

### CONCEPT 2

## THE HANGOUT

A safe space for youth and teens with amenities ranging from sport courts to performance spaces.

#### **KEY FEATURES:**

- 1. Large flexible space for performances or other outdoor passive activities
- 2. Opportunity for community members to organize, design, and maintain a large community garden.

#### **BUILDINGS:**

- 1. MTA Building to be retained for bathroom use
- 2. Bahati building renovated as an indoor sports complex

#### **AMENITIES INCLUDED:**

**ATTACHMENT B** 

- **☑** Restrooms
- ☑ Hydration station
- ☑ Parking lot
- Walking and running paths
- ☑ Open grass area
- ☑ Community garden
- □ Playground
- ☑ Picnic area with shade
- ☑ Indoor sports center
- ☑ Basketball court
- ☑ Volleyball court
- **☑** Exercise equipment
- ☑ Skate park
- ☑ Dog park
- □ Community center
- □ Outdoor classroom
- **☑** Outdoor performance space

### CONCEPTO 2

# PUNTO DE REUNIÓN

Un espacio seguro para jóvenes y adolescentes con elementos variados desde canchas deportivas hasta espacios multiusos al aire libre.

#### CARACTERÍSTICAS PRINCIPALES:

- 1. Amplio espacio flexible para actuaciones u otras interpretaciones al aire libre
- 2. Oportunidad para que los miembros de la comunidad organicen, diseñen y mantengan un gran jardín comunitario

### **EDIFICIOS:**

- 1. Edificio MTA se mantiene para uso del baño
- 2. Edificio Bahati renovado como un centro de deportes bajo techo

#### **ELEMENTOS INCLUIDOS:**

- **☑** Baños
- ☑ Estación de hidratación
- **☑** Estacionamiento
- ☑ Caminos para correr y caminar
- ☑ Área verde
- **☑** Jardín comunitario
- □ Juegos para niños
- ☑ Área de picnic con sombra
- ☑ Centro de deportes bajo techo
- ☑ Cancha de basquetbol
- ☑ Cancha de voleibol
- ☑ Máquinas de ejercicio
- ☑ Parque de patinaje
- ☑ Parque para perros
- □ Centro comunitario
- □ Salón al aire libre

☑ Escenario al aire libre





### DRAFT CONCEPTS FROM WORKSHOP #4

CONCEPTOS BORRADOR DE TALLER #4

### CONCEPT 3

# THE PLAYGROUND

A variety of family oriented amenities, from passive to active, that promote physical health and well-being for all ages.

#### **KEY FEATURES:**

- 1. Running trail with mile markers around the site
- 2. Centralized active area with sport courts and exercise machines
- 3. Green amenities along east and north property line to mitigate noise for neighbors

#### **BUILDINGS:**

- 1. MTA Building to be retained for bathroom use
- 2. Bahati building to be retained for possible future renovation, with open green spaces added

#### **AMENITIES INCLUDED:**

ATTACHMENT B

- **☑** Restrooms
- ☑ Hydration station
- ☑ Parking lot
- ☑ Walking and running paths
- **☑** Open grass area
- ☑ Community garden
- **☑** Playground
- ☑ Picnic area with shade
- ☑ Indoor sports center
- **☑** Basketball court
- ☑ Volleyball court
- **☑** Exercise equipment
- **☑** Skate park
- ✓ Dog park
- □ Community center
- □ Outdoor classroom
- □ Outdoor performance space

### CONCEPTO 3

## LOS JUEGOS

Variedad de servicios orientados a la familia, desde pasivos hasta activos, que promueven la salud física y el bienestar para todas las edades.

#### CARACTERÍSTICAS PRINCIPALES:

- 1. Pista para correr alrederor del sitio con marcadores de millas
- 2. Zona activa centralizada con canchas deportivas y máquinas de ejercicio
- 3. Espacios verdes a lo largo del perimetro este y norte para mitigar el ruido para vecinos

#### **EDIFICIOS:**

- 1. Edificio MTA se mantiene para uso del baño
- 2. Edificio Bahati se preserva para una posible renovación futura, con espacios verdes abiertos añadidos

#### **ELEMENTOS INCLUIDOS:**

- **☑** Baños
- ☑ Estación de hidratación
- **☑** Estacionamiento
- ☑ Caminos para correr y caminar
- ☑ Área verde
- ☑ Jardín comunitario
- ✓ Juegos para niños
- Área de picnic con sombra
- ☑ Centro de deportes bajo techo
- ☑ Cancha de basquetbol
- ☑ Cancha de voleibol
- ☑ Máquinas de ejercicio
- ☑ Parque de patinaje
- ☑ Parque para perros
- □ Centro comunitario

□ Salón al aire libre

☐ Escenario al aire libre



## PROPOSED CONCEPT DESIGN

DISEÑO CONCEPTUAL PROPUESTO

## WHERE NATURE MEETS PLAY

A variety of family oriented amenities, from passive to active, that promote physical health and well-being for all ages.

#### **KEY FEATURES:**

- 1. Running and walking trail with mile markers around the site
- 2. Centralized active area with sport courts and exercise machines
- 3. Centralized passive area with an outdoor performance area, shaded picnic area, and playground
- 4. Nature buffers along east and north property line to mitigate noise for neighbors
- 5.MTA Building rehabilitated for use of bathrooms and as meeting / class space (ADA access, code upgrades)

### **AMENITIES INCLUDED:**

☑ Community room and restrooms

**ATTACHMENT B** 

- ☑ Hydration stations
- ☑ Parking lot
- ☑ Walking and running paths
- ☑ Open grass area
- ☑ Community garden
- **☑** Playground
- ☑ Picnic area with shade
- ☑ Basketball court
- **☑** Volleyball court
- **☑** Exercise equipment
- **☑** Skate park
- ✓ Dog park
- **☑** Outdoor performance space
- **☑** Community murals

### DONDE NATURALEZA ENCUENTRA JUEGO

Variedad de servicios orientados a la familia, desde pasivos hasta activos, que promueven la salud física y el bienestar para todas las edades.

#### CARACTERÍSTICAS PRINCIPALES:

- 1. Pista para caminar y correr alrederor del sitio con marcadores de millas
- 2. Zona activa centralizada con canchas deportivas y máquinas de ejercicio
- 3. Zona pasiva centralizada con un escenario al aire libre, área de picnic con sombra, y juegos
- 4. Filtros naturales a lo largo del perimetro este y norte para mitigar el ruido para vecinos
- 5. Edificio MTA se rehabilita para uso del baño y como espacio para juntas / clases (acceso ADA, actualizaciones de codigo)

#### **ELEMENTOS INCLUIDOS:**

- ☑ Salón comunitario y baños
- ☑ Estaciones de hidratación
- **☑** Estacionamiento
- **☑** Caminos para correr y caminar
- ☑ Jardín comunitario
- ✓ Juegos para niños
- ☑ Área de picnic con sombra
- ☑ Cancha de basquetbol
- ☑ Cancha de voleibol
- ☑ Máquinas de ejercicio☑ Parque de patinaje
- **☑** Parque para perros
- ☑ Escenario al aire libre



#### ATTACHMENT C



Signature:

#### CEOA NOTICE of EXEMPTION

CITY OF LONG BEACH | DEPARTMENT OF DEVELOPMENT SERVICES 333 W. OCEAN BLVD., 5<sup>TH</sup> FLOOR, LONG BEACH, CA 90802 FAX: (562) 570-6068 (562) 570-6194

lbds.longbeach.gov Department of Development Services FROM: Office of Planning & Research 333 W. Ocean Blvd, 5th Floor 1400 Tenth Street, Room 121 Long Beach, CA 90802 Sacramento, CA 95814 L.A. County Clerk **Environmental Fillings** 12400 E. Imperial Hwy., Room 1201 Norwalk, CA 90650 Exemption Number: SE-19-191 Project Title (Application Number): Drake Chavez Park Vision Plan Project Location - Specific: 970 W. Chester Place Project Location - City/County: City of Long Beach, Los Angeles County, California Description of Nature, Purpose and Beneficiaries of Project: The Drake Chavez Park Vision Plan is a conceptual planning document that establishes goals for the future development of the undeveloped park-owned parcels that constitute the Drake Chavez Park based on community engagement. Public Agency Approving Project: City of Long Beach, California Person or Agency Carrying Out Project: Meredith Reynolds (City of Long Beach, Parks, Rec, and Marine Dept.) Exempt Status: (Check One) Ministerial (Sec 21080(b)(1); 15268); Declared Emergency (Sec 21080(b)(3); 15269(a)); Emergency Project (Sec 21080(b)(4); 15269(b)(c)); Categorical Exemption. State type and section number: Statutory Exemption. State code number: 15262, Feasibility and Planning Studies Reasons why project is exempt: The vision plan is a planning study for possible future actions which the agency has not approved. adopted, or funded. Potential future development or funding of projects requires subsequent review. **Lead Agency** Contact Phone: (562) 570-5683 Contact Person: Maryanne Cronin Title: Planner

Date: