

I-710 Corridor Project EIR/EIS

metro.net

I-710 Project Update

September 2017















I-710 Corridor Project Update



Public Review:

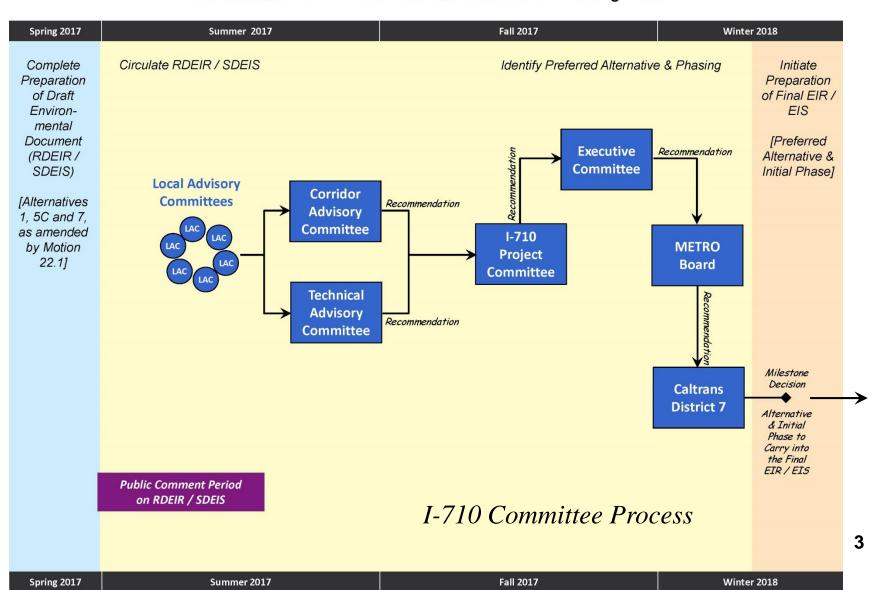
- Recirculated DED released to public on July 21, 2017
- Extended comment period ends 10/23/17
- Public Hearings:
 - 8/23/17 Commerce
 - 8/26/17 Paramount
 - 8/31/17 Long Beach



Decision Process



Identification of a Preferred Alternative and Phasing Plan



I-710 Alternatives

Alternative 1: Future Travel Conditions without

(No Build) Further Transportation Improvements

Alternative 5C: Modernizes and Widens the I-710

Freeway (\$6 Billion)

Alternative 7: Modernizes I-710 and Adds "Clean

Emissions" Freight Corridor (\$10

Billion)



I-710 Build Alternatives


Both Alternative 5C and Alternative 7 include:

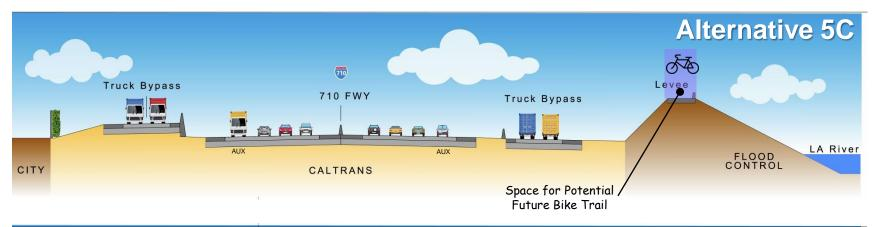
- Maximum Goods Movement by Rail
- TSM/TDM/ITS Improvements
- Transit Improvements
- Active Transportation Improvements (Bike / Ped. Connections)
- Consideration of a Public-Private Partnership (PPP) for Financing, Delivery, and Operation
- I-710 Zero-/Near Zero- Emissions Truck Deployment Program
- I-710 Community Health & Benefit Program

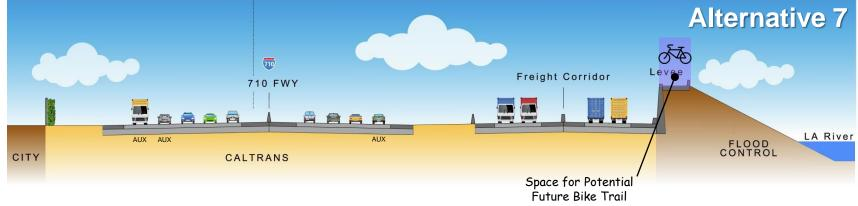


A

Between Willow St. and I-405



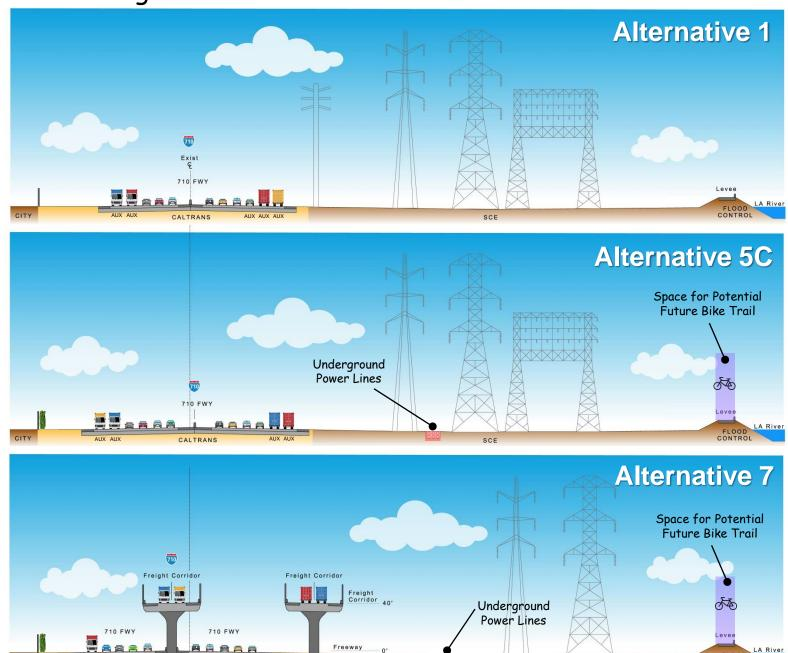




Between Long Beach Blvd. and SR-91

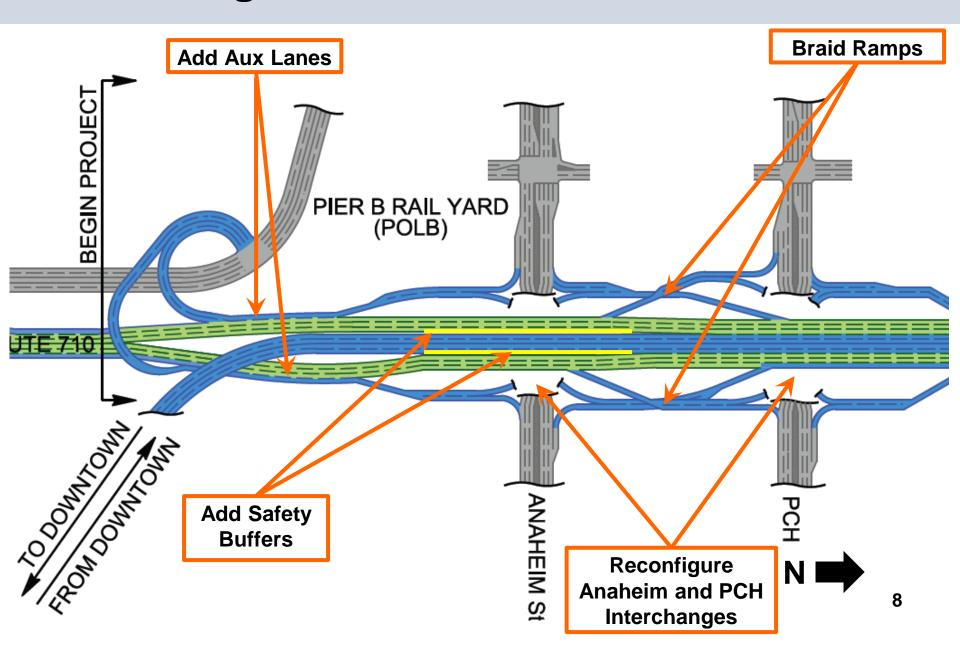
AUX AUX TRANS

CALTRAUX AUX

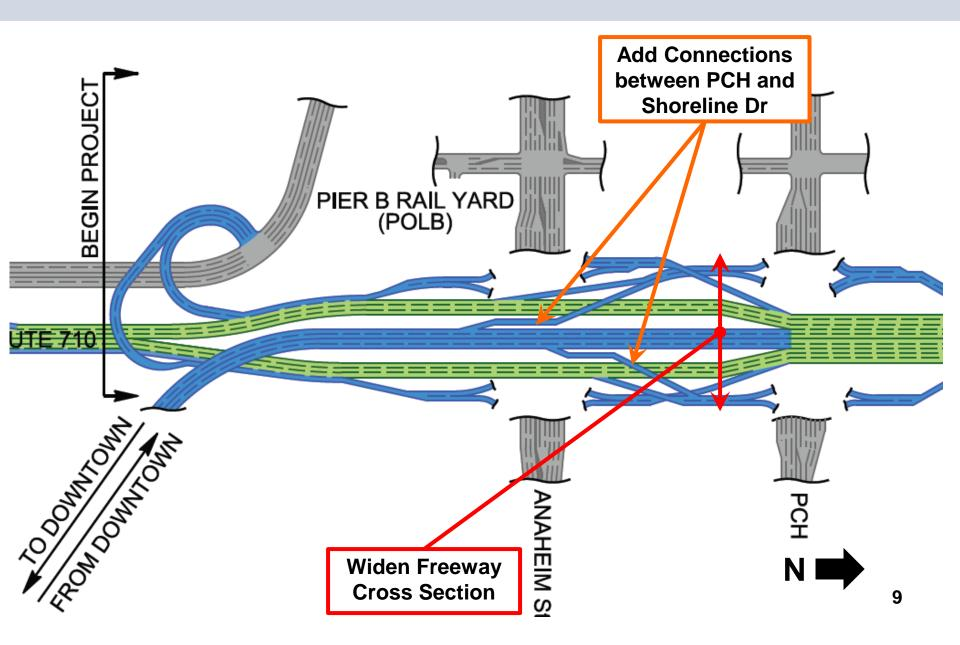


SCE

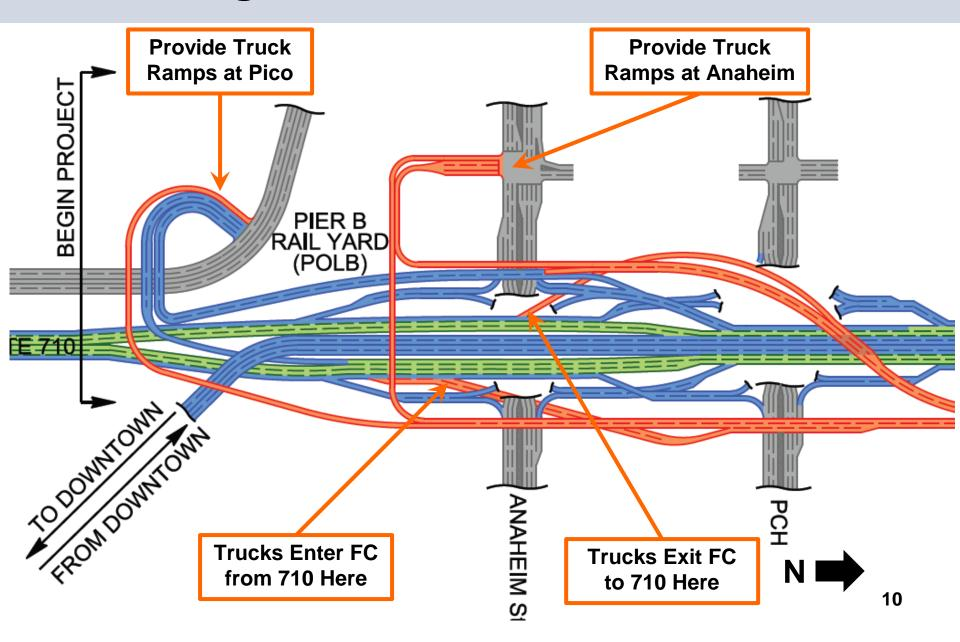
I-710 Design – Alternative 5C



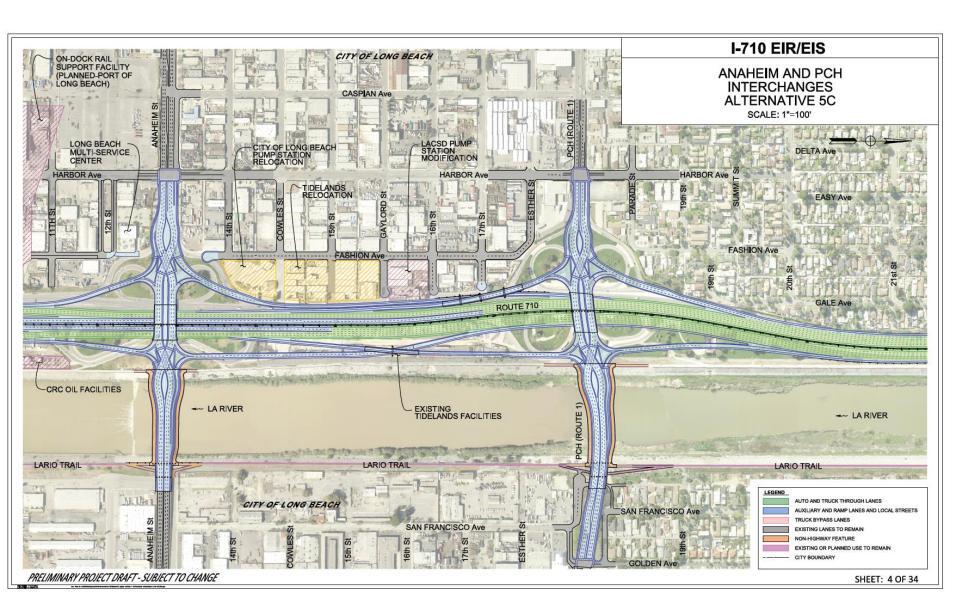
I-710 Design – Alternative 5C Design Option



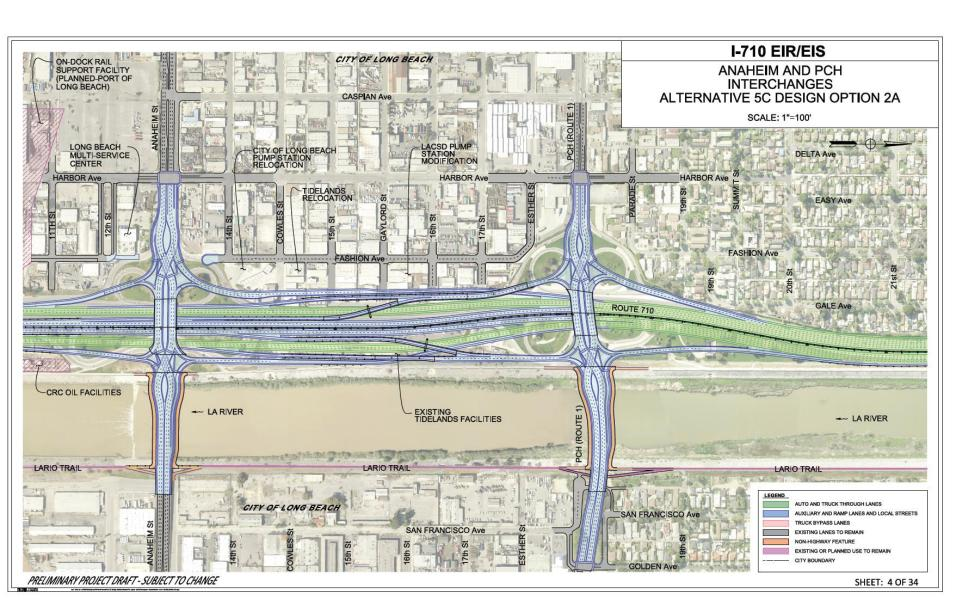
I-710 Design – Alternative 7



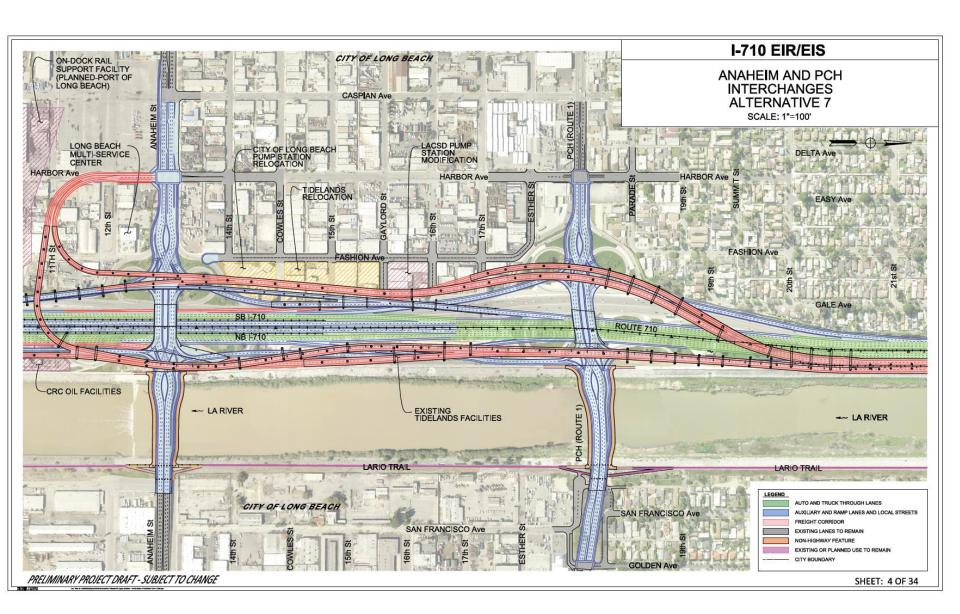
Anaheim/PCH - 5C



Anaheim/PCH – 5C Design Option



Anaheim/PCH - 7



Motion 22.1 – Additional Study Items

Examples:

- Evaluated right-of-way avoidance designs (Alternative 7)
- ZE Truck—Only Option for Freight Corridor (Alternative 7)
- Evaluated high frequency Express Bus Transit along I-710
- Evaluated separate Bike Path Projects within the Study Area
- Integrated five new pedestrian/bike bridges in alternatives
- Verified application of Complete Streets treatments
- Considers other elements to maximize mobility and minimize impacts within study area

Applicable Studies
Completed and Integrated
into RDEIR/SDEIS.



Crossing Locations

Humphreys Avenue

- Crosses I-710
- Applicable to Alternatives 5C & 7
- Located in East Los Angeles

Clara Street

- Crosses I-710 and LA River
- Applicable to Alternatives 5C & 7
- Located in Bell Gardens / Cudahy

Pacific Place

- Crosses I-405 and Metro
- Applicable to Alternatives 5C & 7
- Located in Long Beach

Spring Street

- Crosses I-710 and LA River
- Applicable to Alternative 5C Only
- Located in Long Beach



Hill Street

- Crosses I-710 and LA River
- Applicable to Alternative 5C Only
- Located in Long Beach

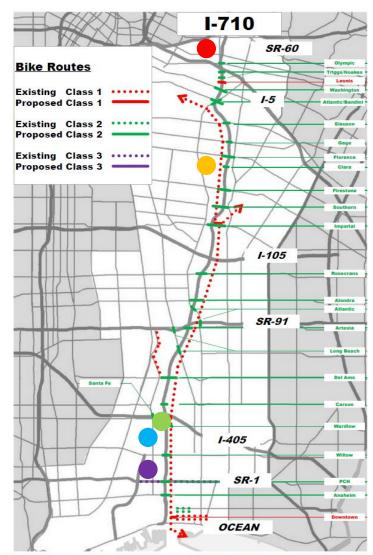
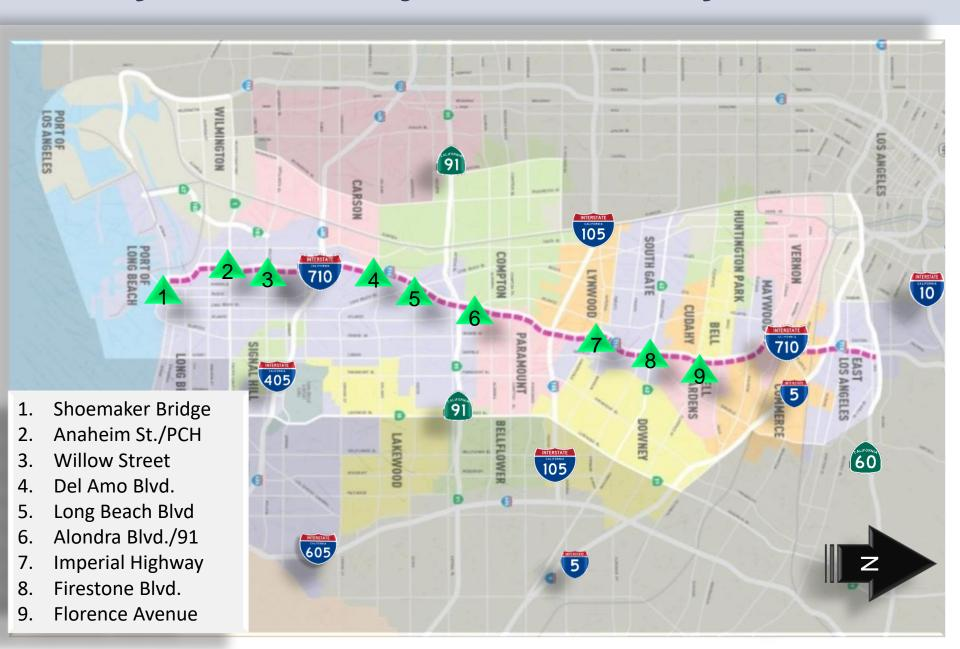


FIGURE 1 – I-710 BIKE/PED CROSSING UPGRADES

Early Action Projects - Freeways



Early Action Projects - Freeways

Project	Current Phase	Could be ready for Construction by:
Florence Ave. Interchange		
Firestone Boulevard Interchange		
Imperial Highway Interchange		
Alondra Boulevard Interchange		
Long Beach Boulevard Interchange	Environmental	Late 2021
Del Amo Boulevard Interchange		
Willow Street Interchange		
Anaheim/PCH		
Shoemaker Bridge		

