

CITY OF LONG BEACH

OFFICE OF THE CITY MANAGER

333 WEST OCEAN BOULEVARD • LONG BEACH, CALIFORNIA 90802 • (562) 570-6711 • FAX (562) 570-6583

4_7

PATRICK H. WEST CITY MANAGER

November 8, 2011

HONORABLE MAYOR AND CITY COUNCIL City of Long Beach California

RECOMMENDATION:

Receive the supporting documentation into the record, conclude the public hearing and declare the Ordinance pre-zoning three areas at the east Long Beach city limit along the San Gabriel River to be annexed as part of the proposed boundary adjustment between the Cities of Long Beach, Seal Beach and Los Alamitos and Los Angeles and Orange Counties, read the first time and laid over to the next regular meeting of the City Council for final reading (Case No. 1109-05). (Districts 3 and 5)

DISCUSSION

The cities of Long Beach, Seal Beach and Los Alamitos have been working cooperatively over the last few years to adjust the county and city limit lines along the San Gabriel River and the Los Coyotes flood control channel to better align them with service delivery boundaries and physical barriers. Originally, there were a total of seven areas included in the proposed adjustment. However, as the process progressed, one of the areas was dropped from consideration by the City Council due to concerns regarding potential land use issues. The other two areas are progressing under a different timeframe. For the remaining four areas, no residential neighborhoods are impacted, and the adjustment will effectively clean up the inconsistencies (Exhibit A – Adjustment Areas).

On April 5, 2011, the City Council adopted a resolution to make formal application and request the Local Agency Formation Commission (LAFCO) of Los Angeles County to initiate annexation/detachment proceedings for the adjustment. One of the last steps required in the process is to pre-zone areas 1, 2 and 3 that will be annexed to Long Beach from Seal Beach. Since Area 4 will be detached from Long Beach to Los Alamitos, no additional action is required.

The proposed pre-zoning for the areas to be annexed to Long Beach is as follows:

Area 1- A 10.54-acre area south of Marina Drive, east of Ocean Boulevard located in the San Gabriel River Channel water area with a small portion of the Alamitos Bay Marina and Khoury's parking lot. The parking lot will be zoned PD-4 (Planned Development for Long Beach Marina) Subarea 1, to be consistent with the adjacent property. The channel area will not have a zoning designation, which is consistent with the other waterways in the City.

HONORABLE MAYOR AND CITY COUNCIL November 8, 2011 Page 2

- Area 2- A 4.97-acre area north of Pacific Coast Highway between the San Gabriel River Channel and 1st Street. This area will take the adjacent zoning designation of PD-1 (SEADIP), Subarea 27.
- Area 3- A 19.58-acre area north of 7th Street located in the San Gabriel River Channel. The park portion of the area has a zoning designation of P (Park). The channel area will not have a zoning designation, which is consistent with other waterways in the City.

At its meeting of October 20, 2011, the Planning Commission unanimously recommended that the City Council approve the pre-zoning.

Once the City adopts the pre-zoning, the annexation/detachment process will continue with LAFCO of Los Angeles County and the years of cooperative work between the Cities of Long Beach, Seal Beach, Los Alamitos, Los Angeles County and Orange County will result in a better defined and more functional city/county boundary.

This letter was reviewed by Assistant City Attorney Michael Mais and by Budget Management Officer Victoria Bell on October 25, 2011.

TIMING CONSIDERATIONS

City Council action on this matter is requested on November 8, 2011, as LAFCO is scheduled to take action on the previously submitted application on November 9, 2011.

FISCAL IMPACT

There is no fiscal impact and no known jobs impact associated with the recommended action.

SUGGESTED ACTION:

Approve recommendation.

Respectfully submitted.

REGINALD I. HARRISON DEPUTY CITY MANAGER

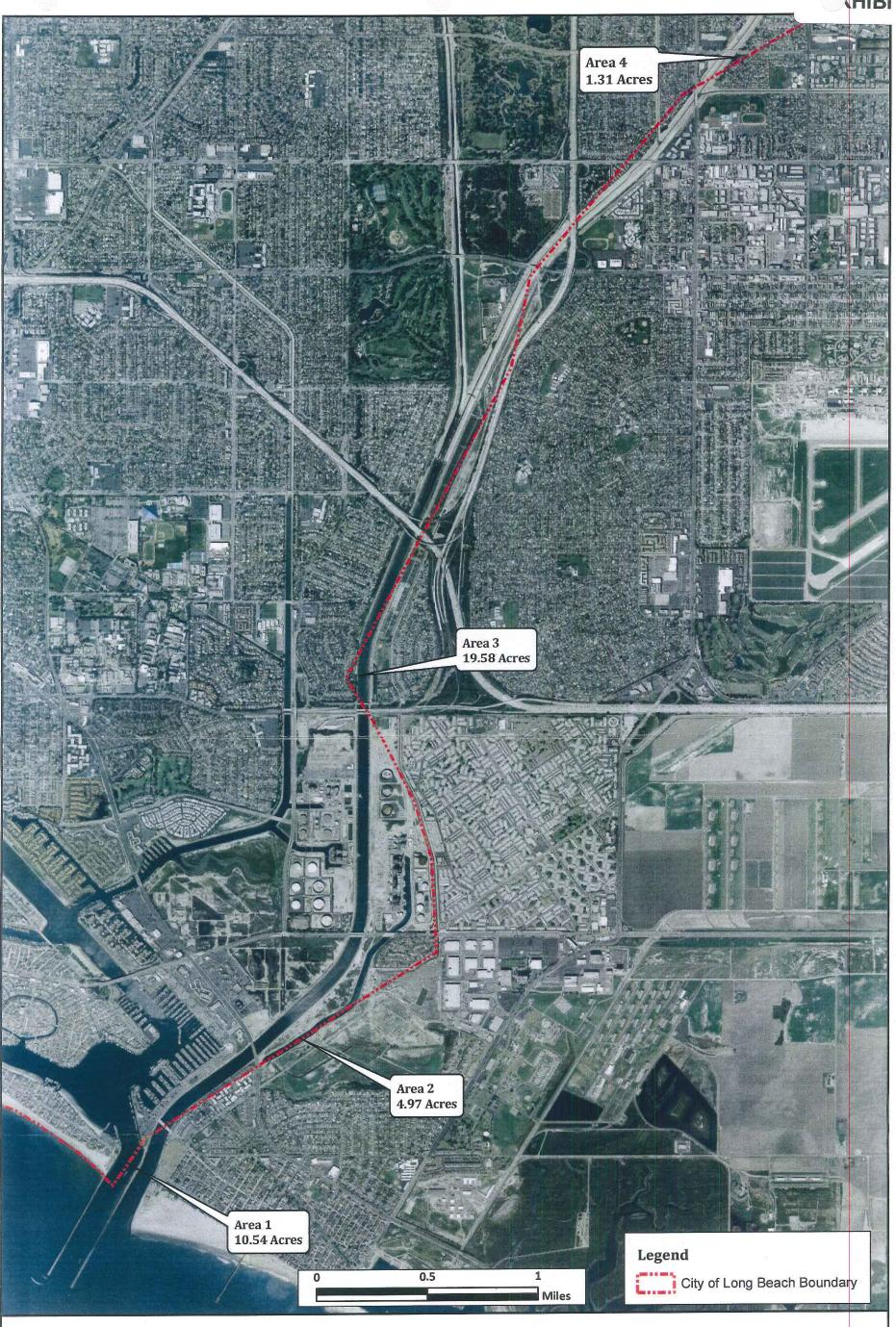
APPROVED:

PATRICK H. WEST CITY MANAGER

RH:jw

P:\Planning\City Council Items (Pending)\Council Letters\2011-11-08\Boundary.CCL11082011.doc Attachments: Exhibit A – Adjustment Areas Ordinance

(HIBIT A

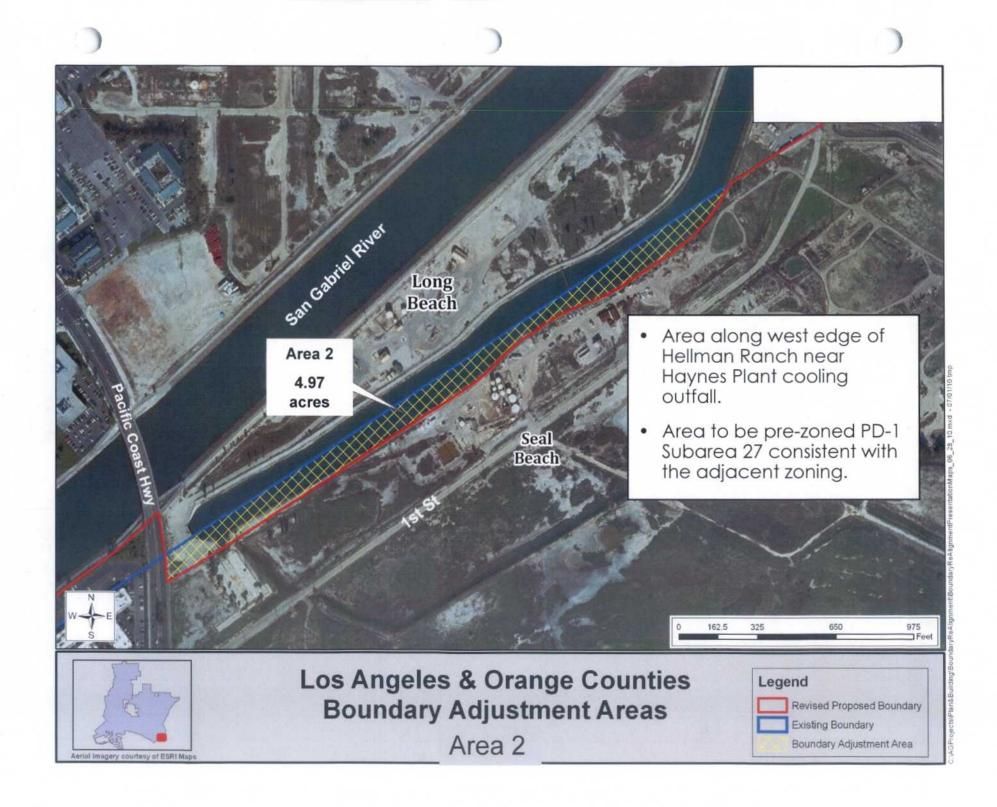




Los Angeles & Orange County Potential Boundary Adjustments Cities of Long Beach, Seal Beach & Los Alamitos

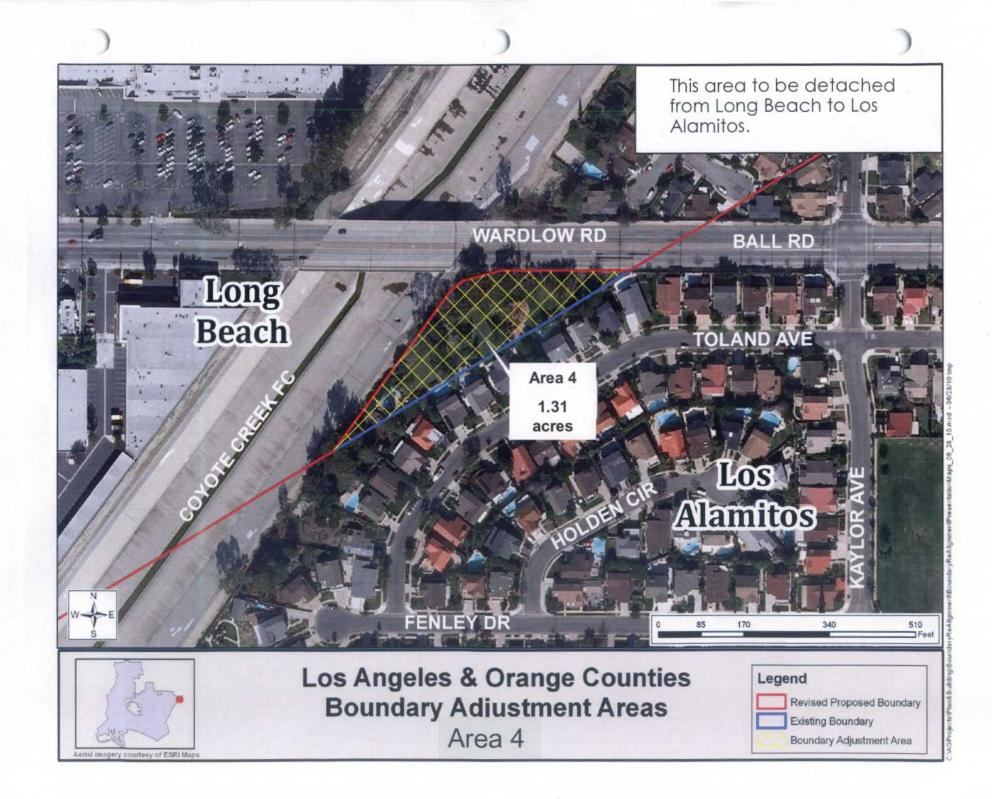
C:\drive_d\planning\BoundaryAdjustments.mxd







'AGProjects/Plan&Building\BoundaryReAlignment(BoundaryReAlignmentPresentationMaps_06_28_10 mxd - 06/28/10



ORDINANCE NO.

AN ORDINANCE OF THE CITY COUNCIL OF THE CITY OF LONG BEACH AMENDING THE USE DISTRICT MAP OF THE CITY OF LONG BEACH AS SAID MAP HAS BEEN ESTABLISHED AND AMENDED BY PREZONING PREVIOUSLY UNDESIGNATED LAND AREAS AS PD-4 AND PD-1, RESPECTIVELY

The City Council of the City of Long Beach ordains as follows:

12 Section 1. Environmental documentation having been prepared, certified, 13 received and considered as required by law, and the City Council hereby finding that the 14 proposed change will not adversely affect the character, livability or appropriate development of the surrounding area and that the proposed change is consistent with the 15 goals, objectives and provisions of the General Plan, the official Use District Map of the 16 City of Long Beach, as established and amended, is further amended by amending 17 18 portions of Parts 6 and 7 of said Map to prezone the subject properties as PD-4 and PD-1, respectively. Those portions of Parts 6 and 7 of said map that are amended by this 19 ordinance are depicted on Exhibits "A" and "B" which are attached hereto and by this 20 21 reference made a part of this ordinance and the official Use District Map.

22 Section 2. All ordinances and parts of ordinances in conflict herewith are 23 hereby repealed.

24 Section 3. The City Clerk shall certify to the passage of this ordinance by 25 the City Council and cause it to be posted in three conspicuous places in the City of Long 26 Beach, and it shall take effect on the thirty-first day after it is approved by the Mayor.

OFFICE OF THE CITY ATTORNEY ROBERT E. SHANNON, City Attorney 333 West Ocean Boulevard, 11th Floor Long Beach, CA 90802-4664 1

2

3

4

5

6

7

8

9

10

11

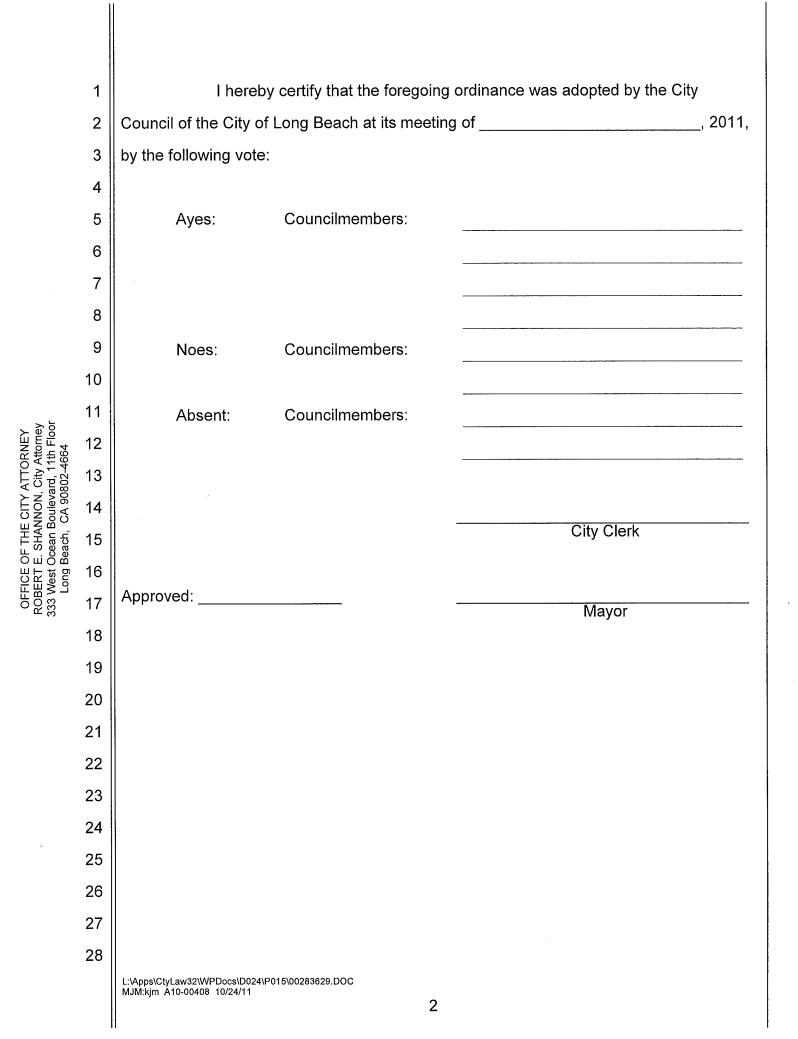
27

28

 \parallel

 \parallel

1



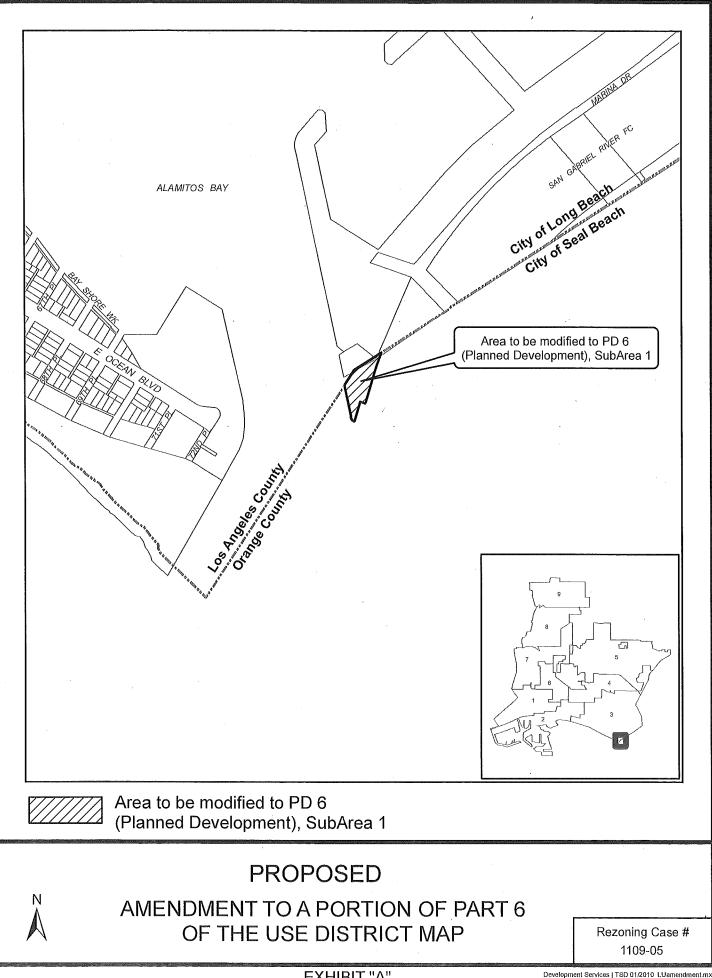


EXHIBIT "A"

Development Services | TSD 01/2010 LUamendment.mxd

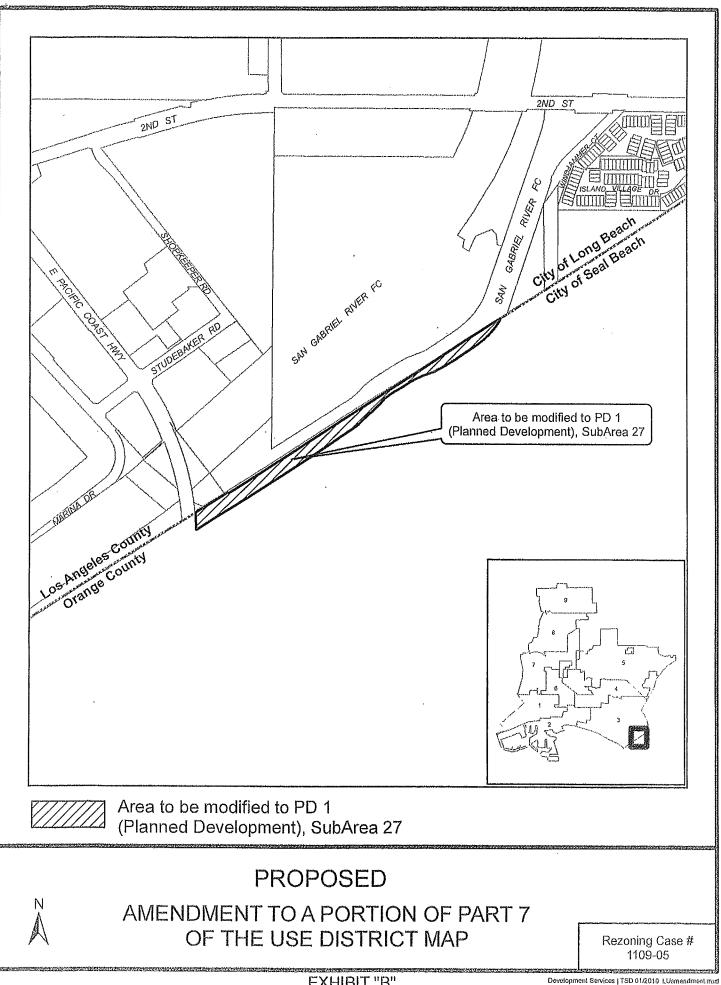


EXHIBIT "B"