

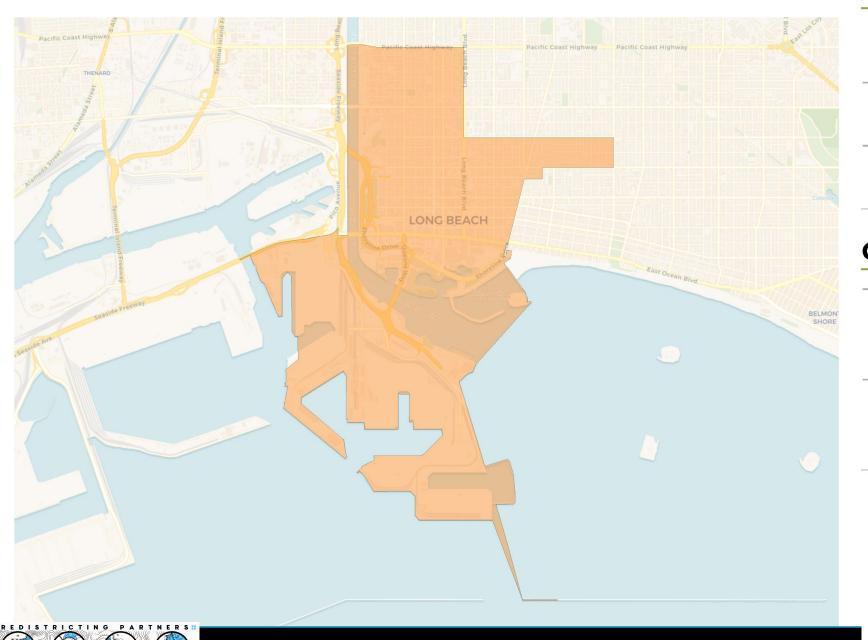
City of Long Beach Proposed Final Map Hearing

NOVEMBER 18, 2021

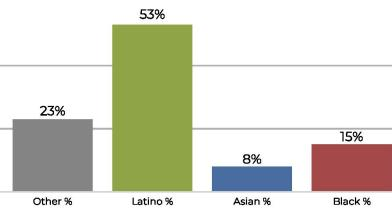
Proposed Final Map 1

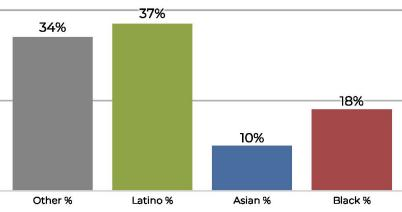
Plan meets commission required criteria and also achieves the following:

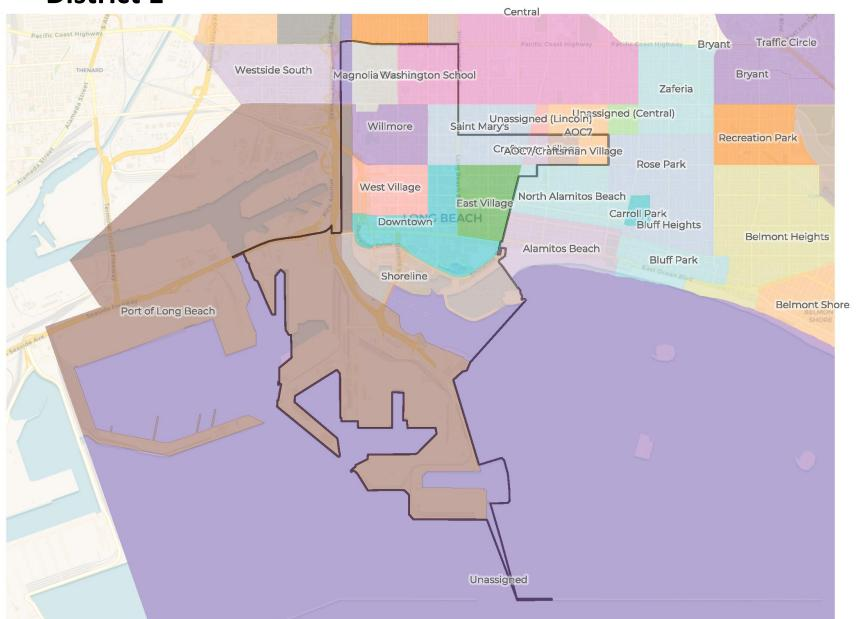
- Deviation of 8.6%
- Reduces neighborhood splits
- Unifies multiple communities of interest



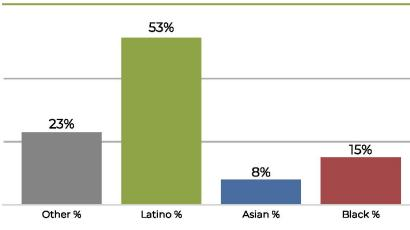
2020 Census

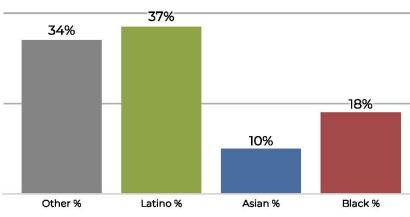




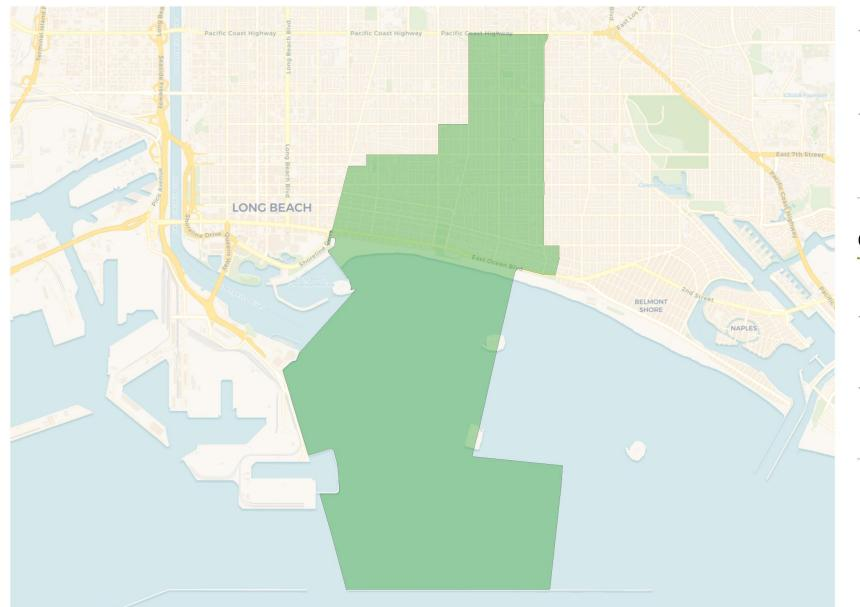


2020 Census

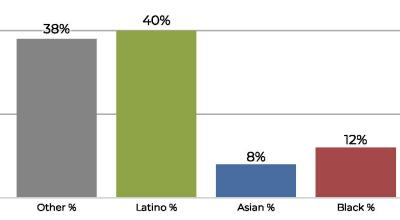


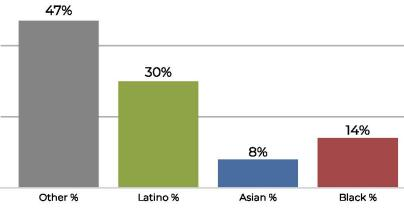




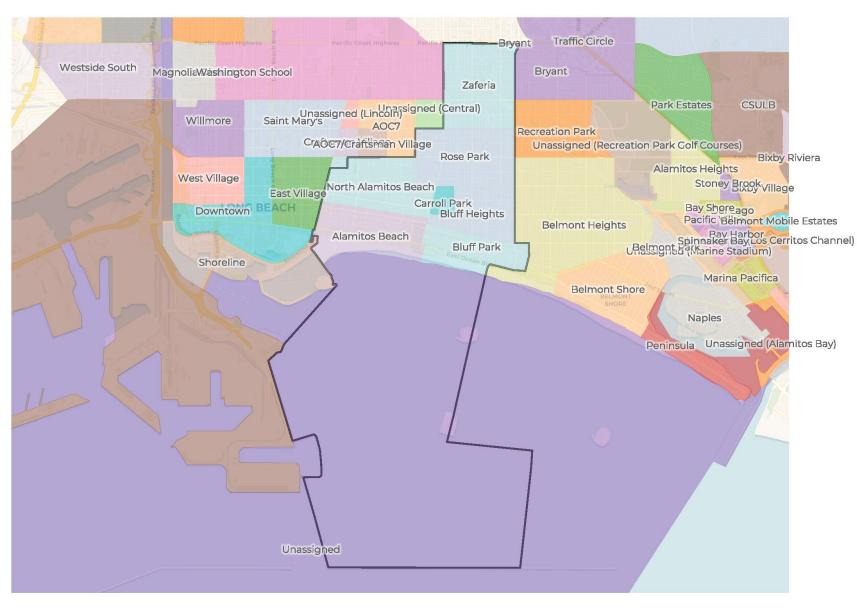


2020 Census

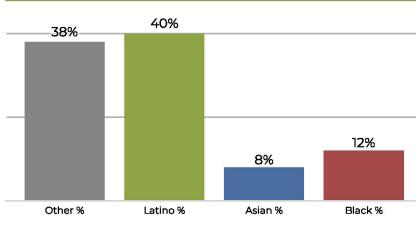


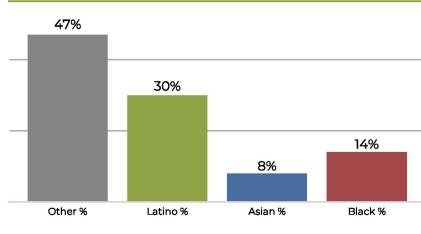




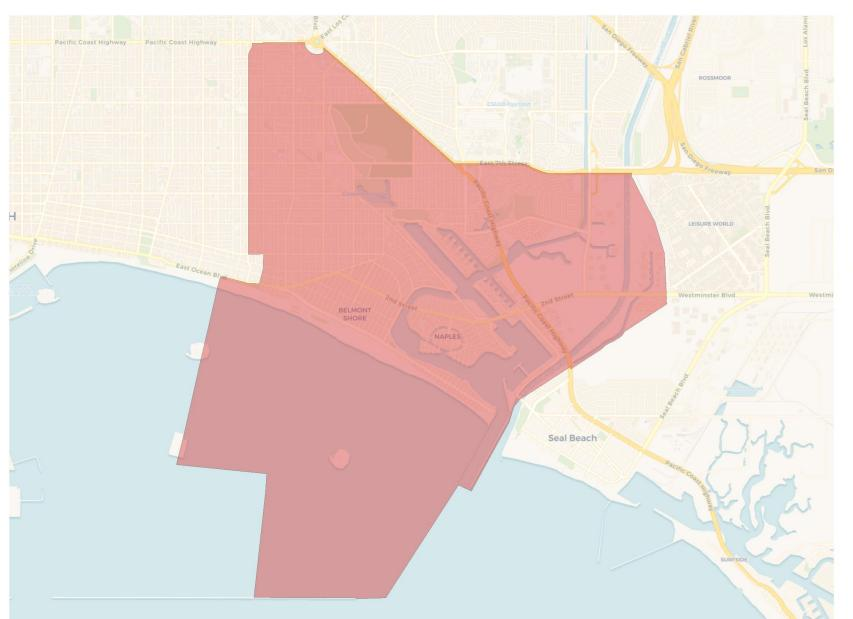


2020 Census

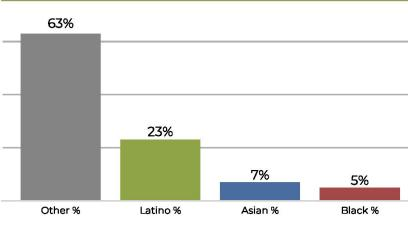


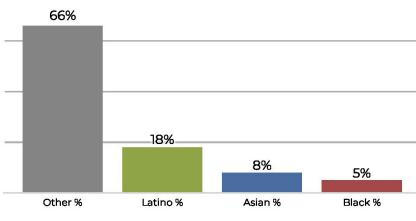




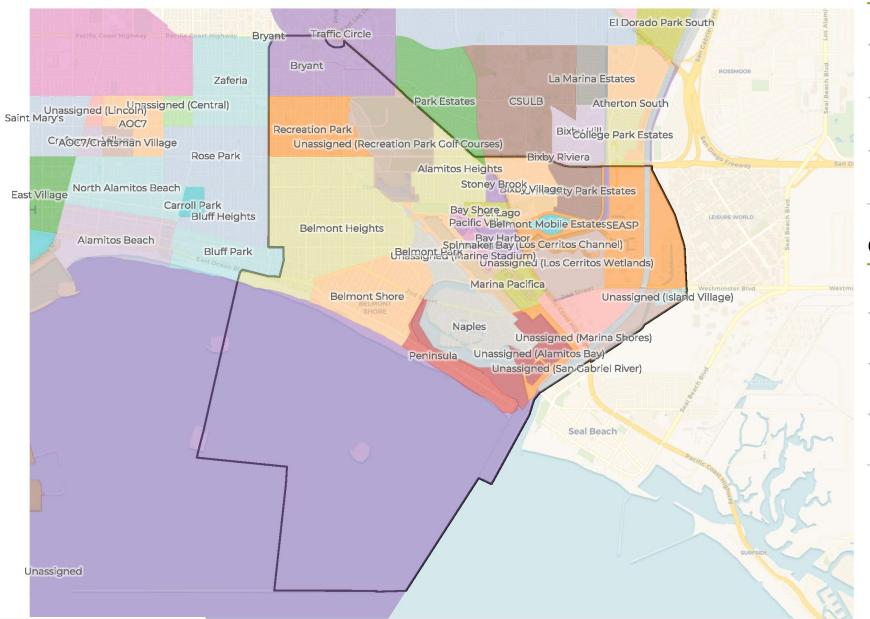


2020 Census

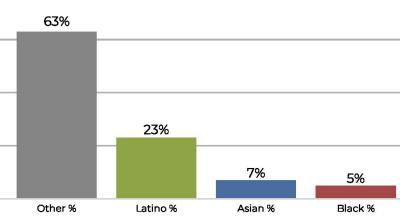


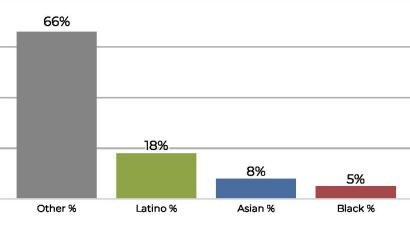




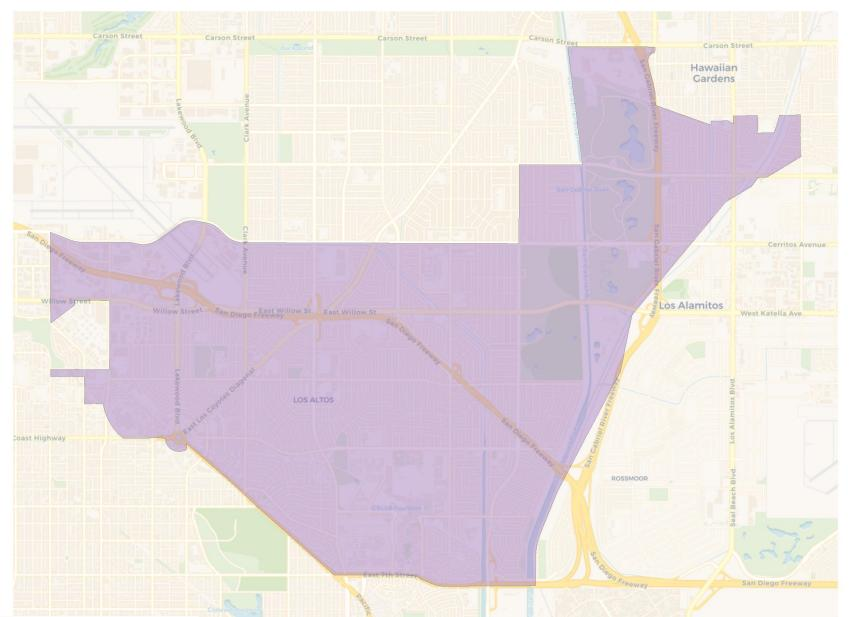


2020 Census

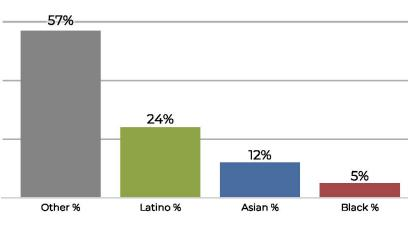


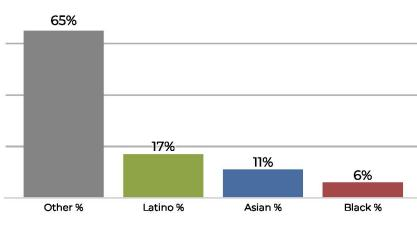




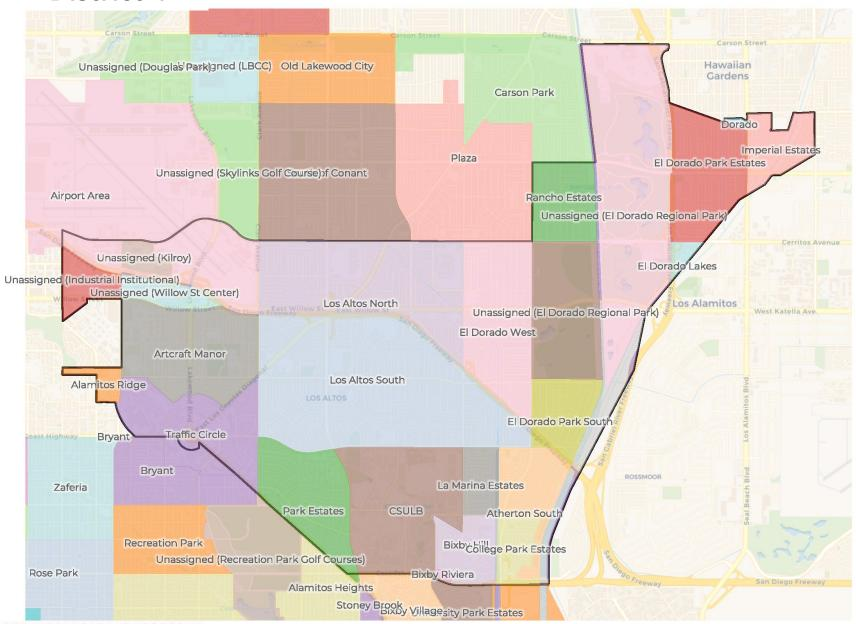


2020 Census

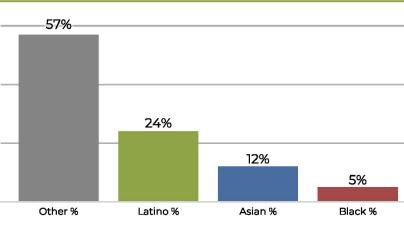


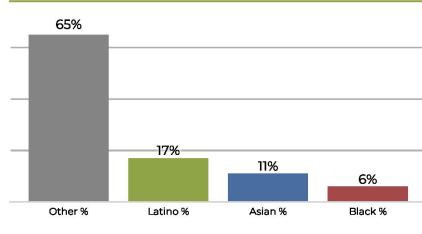




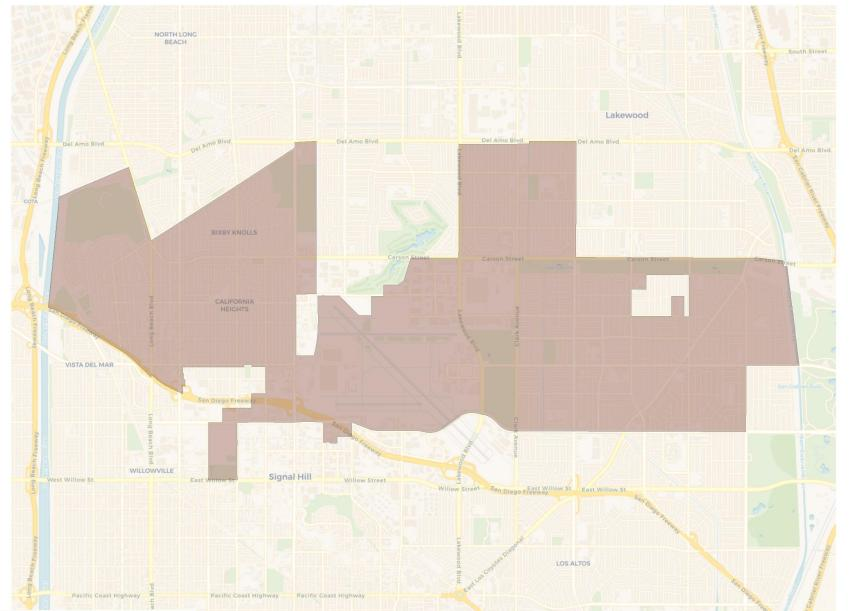


2020 Census

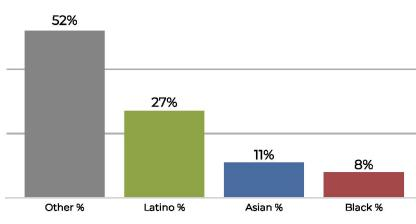


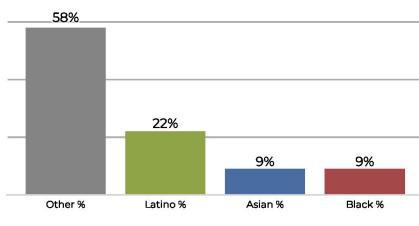




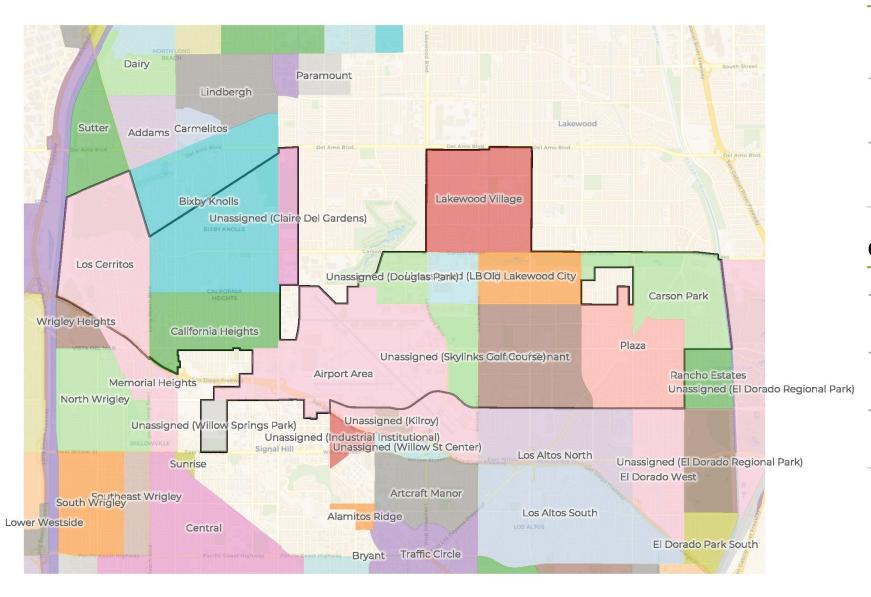


2020 Census

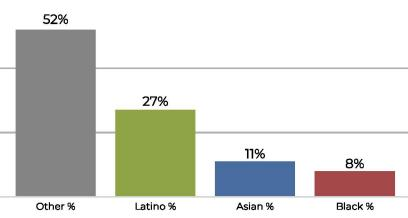


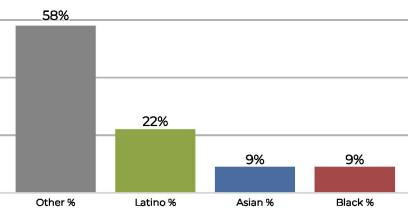




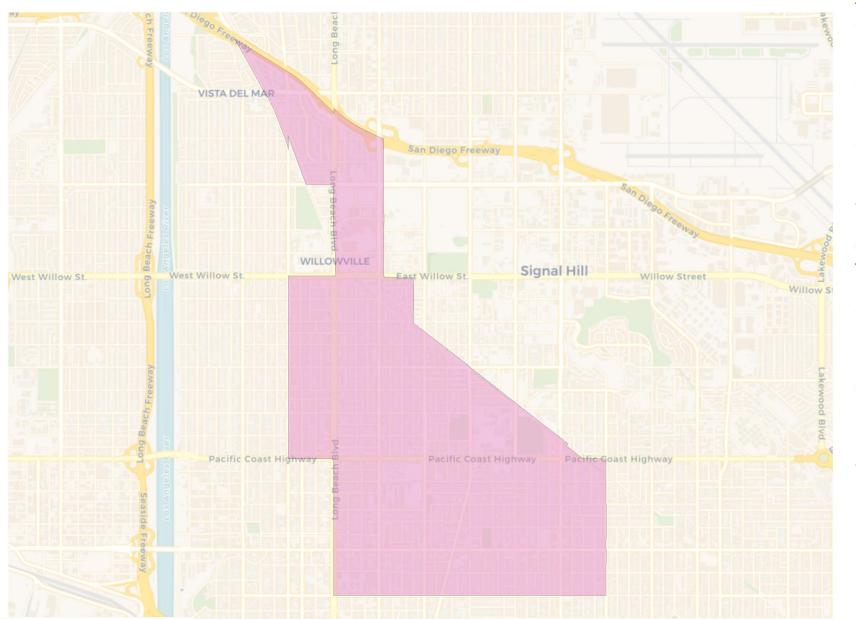


2020 Census

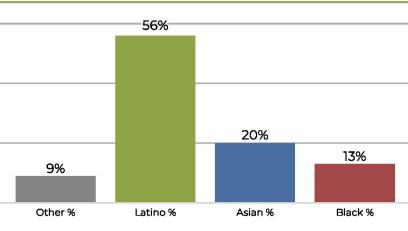


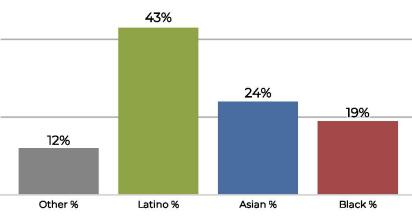




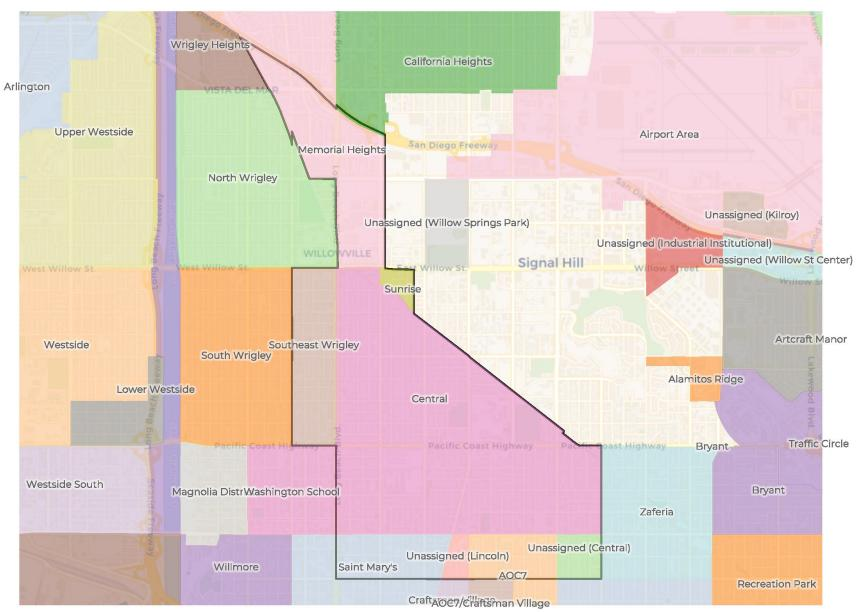


2020 Census

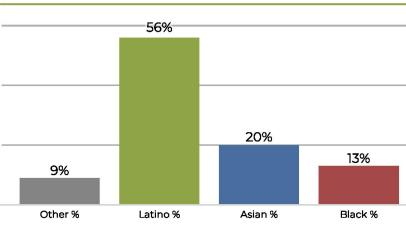


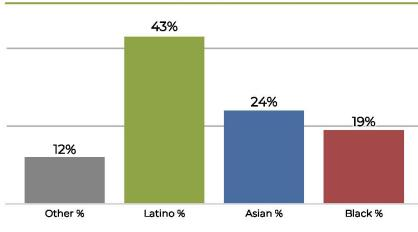




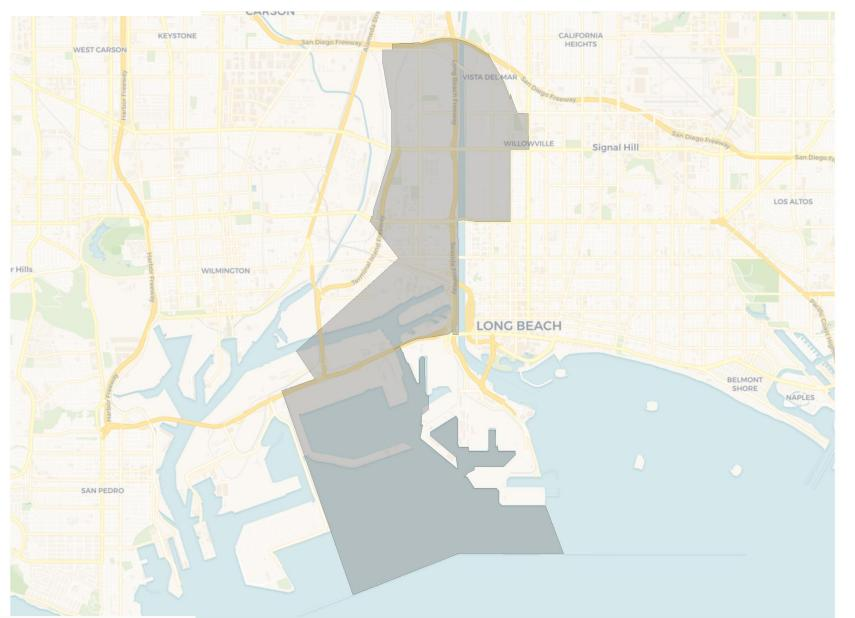


2020 Census

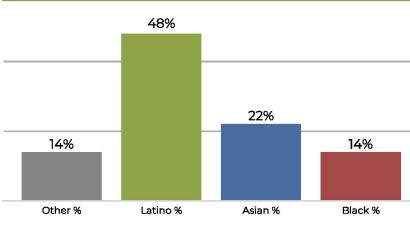


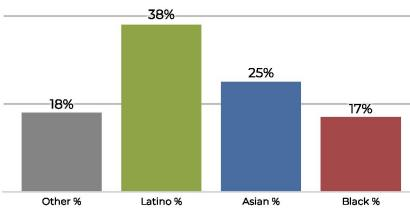




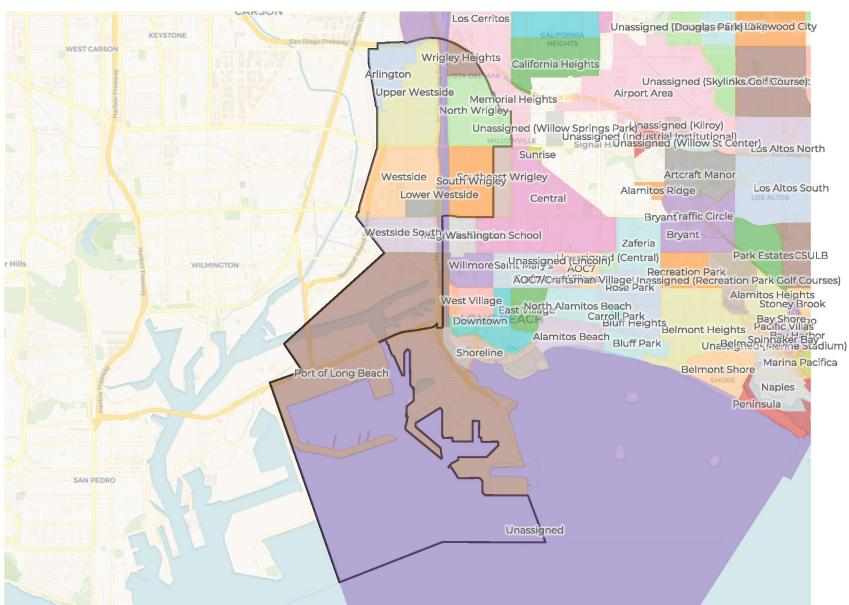


2020 Census

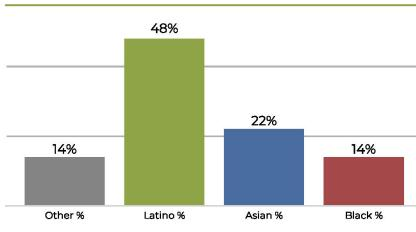


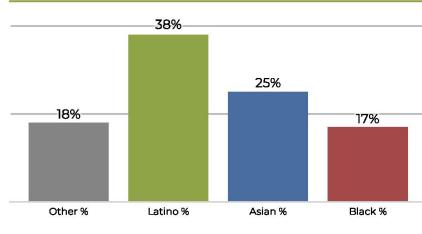




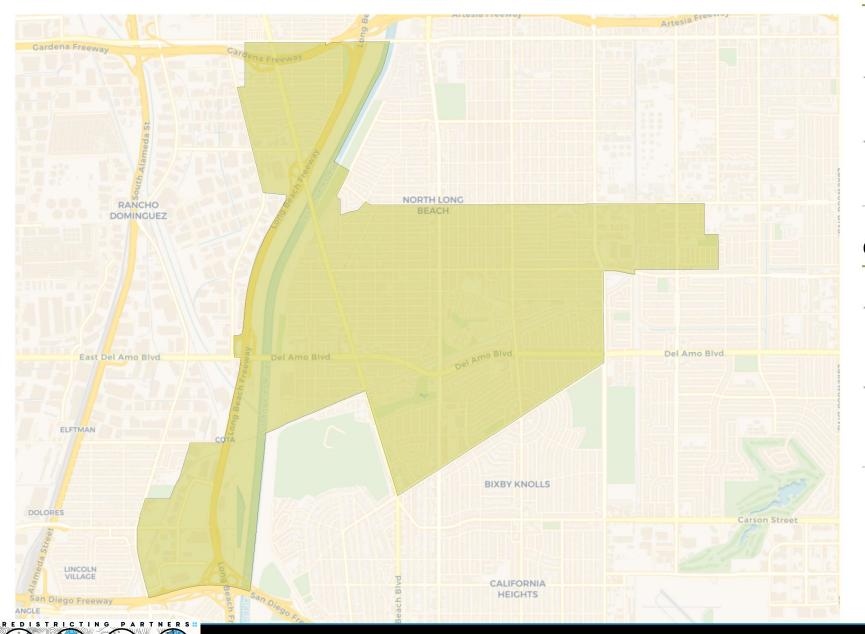


2020 Census

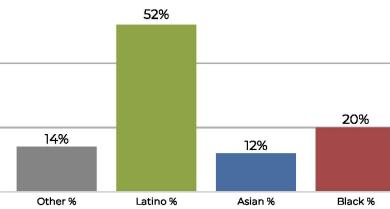


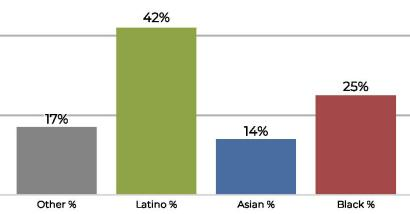


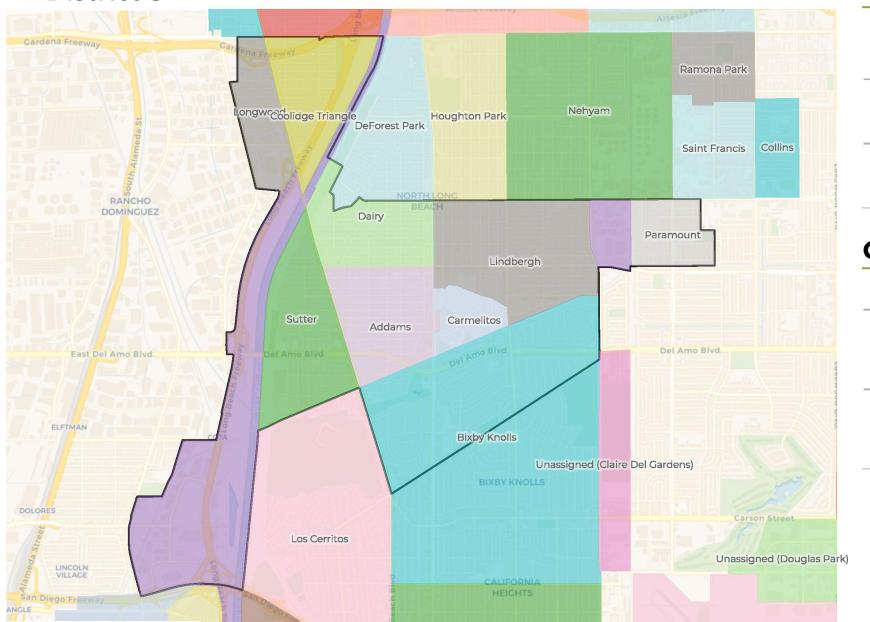




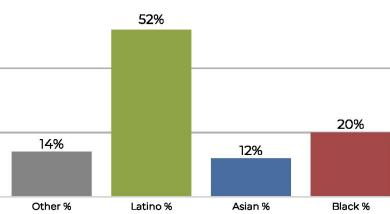
2020 Census

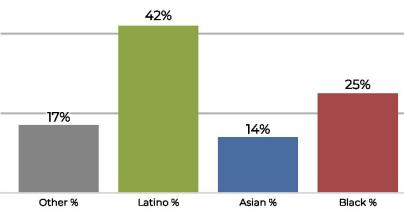




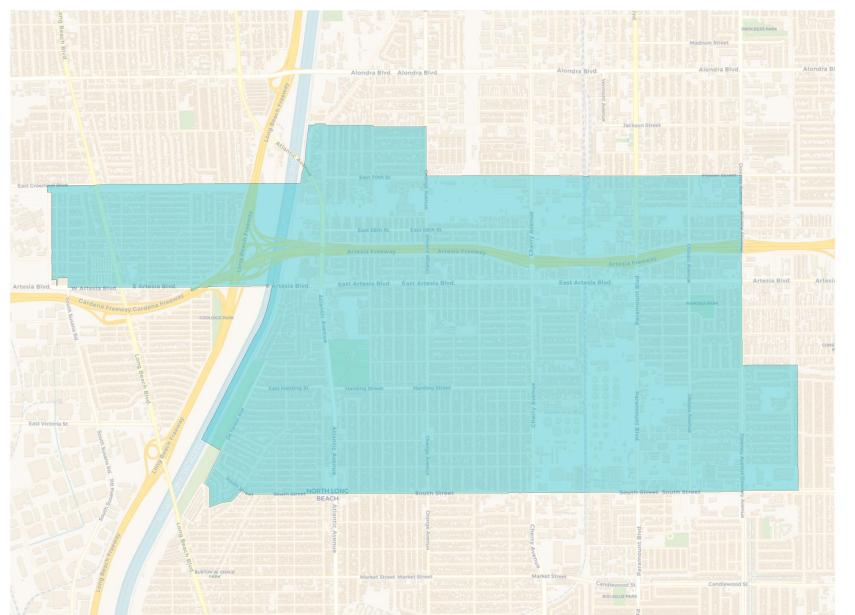


2020 Census

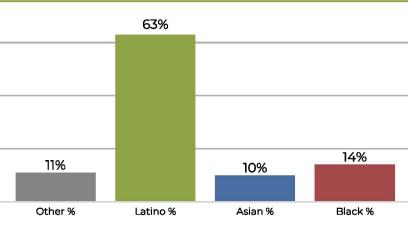


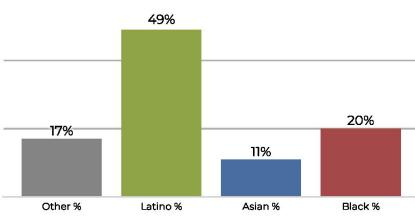




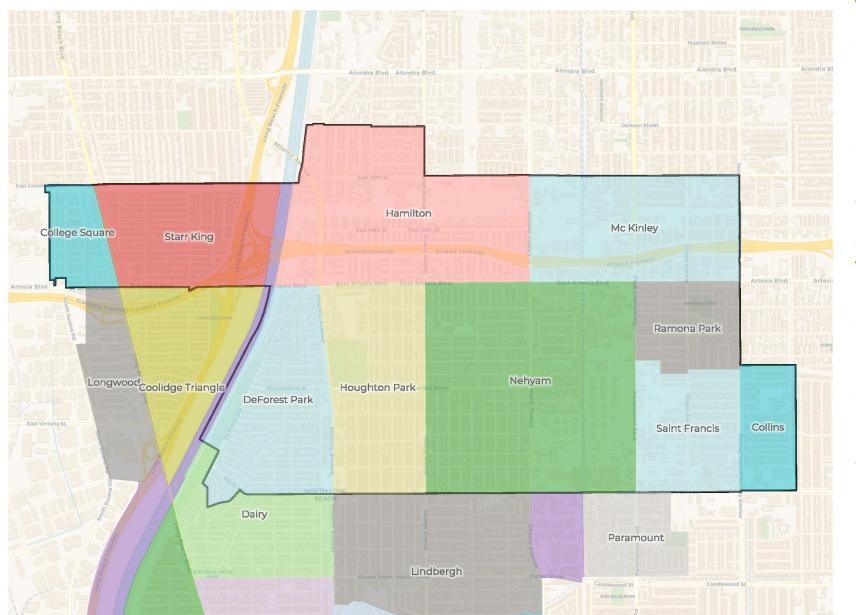


2020 Census

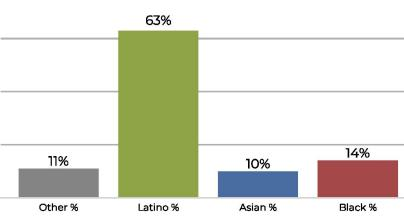


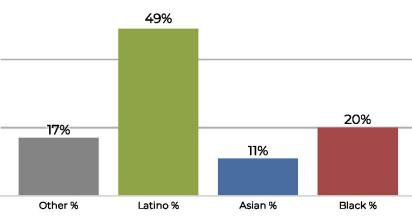






2020 Census



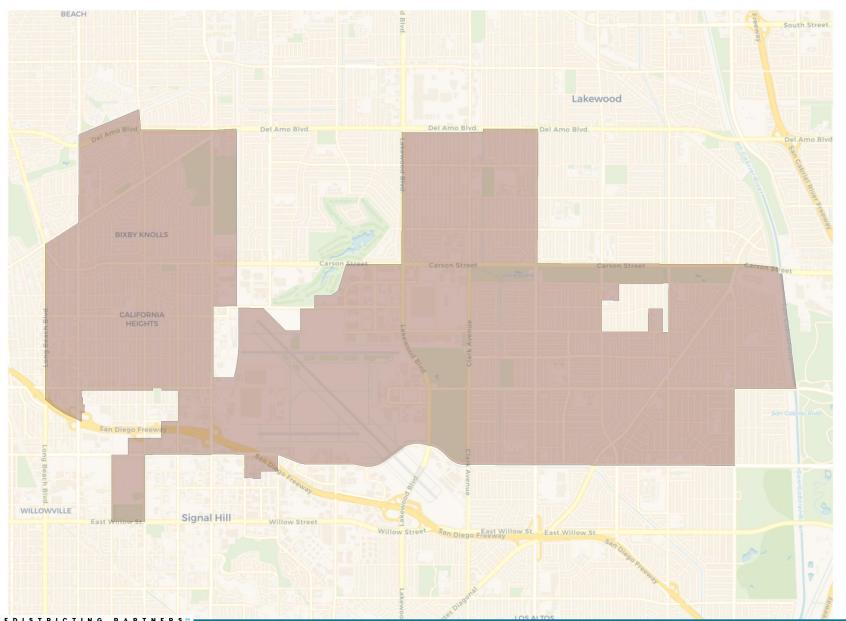




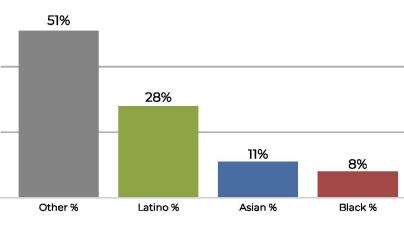
Proposed Final Map 2

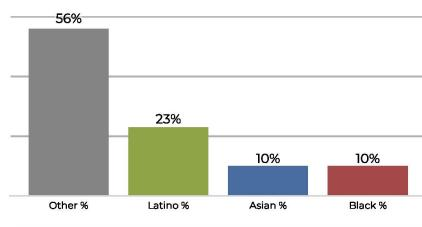
Adjustment of Proposed Final Map 1 with just two neighborhoods impacted.

- Deviation of 7%
- Reduces neighborhood splits
- Unifies multiple communities of interest
- Changes are to Bixby Knolls and Los Cerritos.

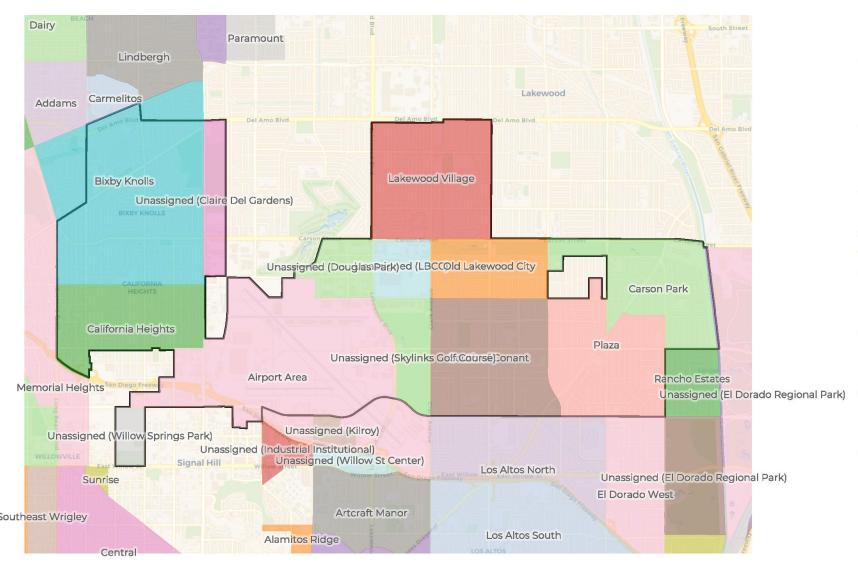


2020 Census

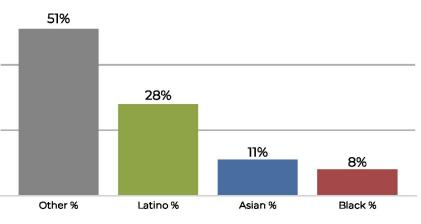


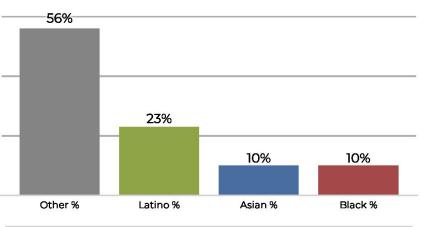




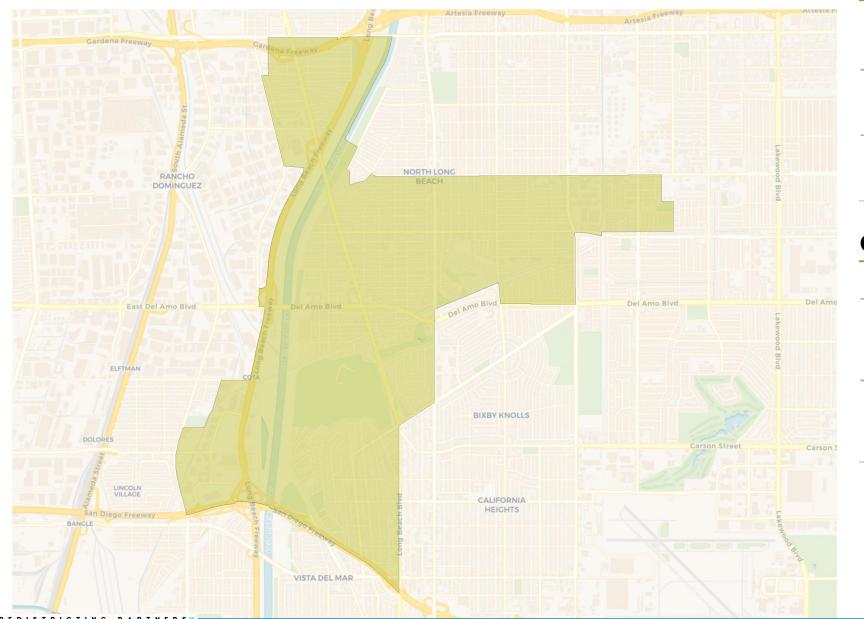


2020 Census

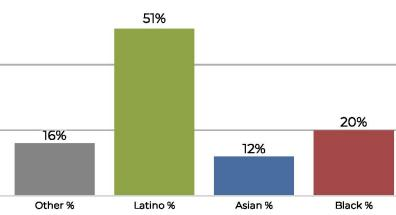


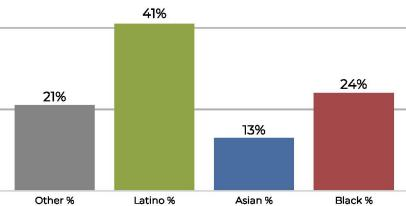


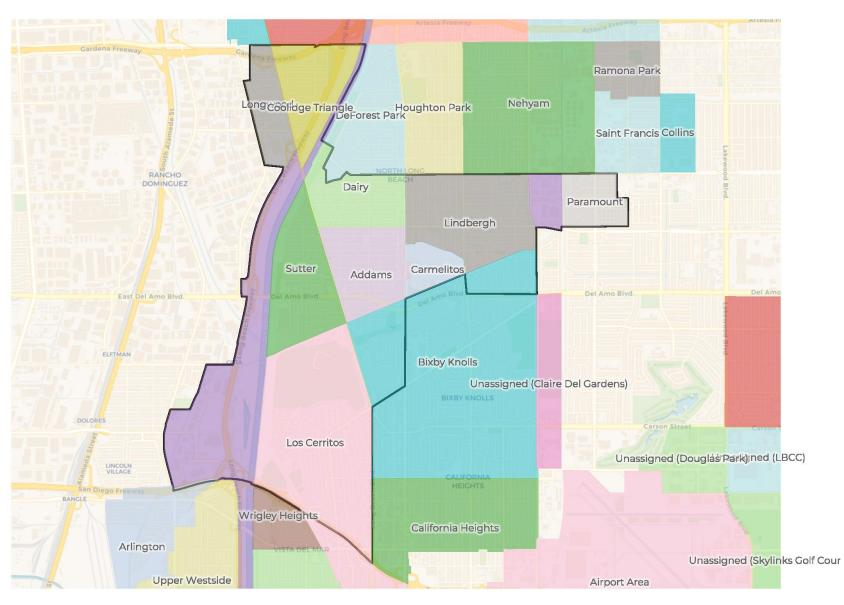




2020 Census







2020 Census

