Integral Daisy Avenue

4747 Daisy Avenue Long Beach, CA 90805

Inquiry Number: 3650608.5 July 01, 2013

The EDR Aerial Photo Decade Package



440 Wheelers Farms Road Milford, CT 06461 800.352.0050 www.edrnet.com

EDR Aerial Photo Decade Package

Environmental Data Resources, Inc. (EDR) Aerial Photo Decade Package is a screening tool designed to assist environmental professionals in evaluating potential liability on a target property resulting from past activities. EDR's professional researchers provide digitally reproduced historical aerial photographs, and when available, provide one photo per decade.

When delivered electronically by EDR, the aerial photo images included with this report are for ONE TIME USE ONLY. Further reproduction of these aerial photo images is prohibited without permission from EDR. For more information contact your EDR Account Executive.

Thank you for your business. Please contact EDR at 1-800-352-0050 with any questions or comments.

Disclaimer - Copyright and Trademark Notice

This Report contains certain information obtained from a variety of public and other sources reasonably available to Environmental Data Resources, Inc. It cannot be concluded from this Report that coverage information for the target and surrounding properties does not exist from other sources. NO WARRANTY EXPRESSED OR IMPLIED, IS MADE WHATSOEVER IN CONNECTION WITH THIS REPORT. ENVIRONMENTAL DATA RESOURCES, INC. SPECIFICALLY DISCLAIMS THE MAKING OF ANY SUCH WARRANTIES, INCLUDING WITHOUT LIMITATION, MERCHANTABILITY OR FITNESS FOR A PARTICULAR USE OR PURPOSE. ALL RISK IS ASSUMED BY THE USER. IN NO EVENT SHALL ENVIRONMENTAL DATA RESOURCES, INC. BE LIABLE TO ANYONE, WHETHER ARISING OUT OF ERRORS OR OMISSIONS, NEGLIGENCE, ACCIDENT OR ANY OTHER CAUSE, FOR ANY LOSS OF DAMAGE, INCLUDING, WITHOUT LIMITATION, SPECIAL, INCIDENTAL, CONSEQUENTIAL, OR EXEMPLARY DAMAGES. ANY LIABILITY ON THE PART OF ENVIRONMENTAL DATA RESOURCES, INC. IS STRICTLY LIMITED TO A REFUND OF THE AMOUNT PAID FOR THIS REPORT. Purchaser accepts this Report AS IS. Any analyses, estimates, ratings, environmental risk levels or risk codes provided in this Report are provided for illustrative purposes only, and are not intended to provide, nor should they be interpreted as providing any facts regarding, or prediction or forecast of, any environmental risk for any property. Only a Phase I Environmental Site Assessment performed by an environmental professional can provide information regarding the environmental risk for any property. Additionally, the information provided in this Report is not to be construed as legal advice.

Copyright 2013 by Environmental Data Resources, Inc. All rights reserved. Reproduction in any media or format, in whole or in part, of any report or map of Environmental Data Resources, Inc., or its affiliates, is prohibited without prior written permission.

EDR and its logos (including Sanborn and Sanborn Map) are trademarks of Environmental Data Resources, Inc. or its affiliates. All other trademarks used herein are the property of their respective owners.

Date EDR Searched Historical Sources:

Aerial Photography July 01, 2013


Target Property:

4747 Daisy Avenue Long Beach, CA 90805

<u>Year</u>	Scale	<u>Details</u>	<u>Source</u>
1928	Aerial Photograph. Scale: 1"=500'	Flight Year: 1928	Fairchild
1938	Aerial Photograph. Scale: 1"=500'	Flight Year: 1938	Laval
1947	Aerial Photograph. Scale: 1"=500'	Flight Year: 1947	Fairchild
1956	Aerial Photograph. Scale: 1"=500'	Flight Year: 1956	Fairchild
1960	Aerial Photograph. Scale: 1"=500'	Flight Year: 1960	Fairchild
1968	Aerial Photograph. Scale: 1"=500'	Flight Year: 1968	Teledyne
1976	Aerial Photograph. Scale: 1"=500'	Flight Year: 1976	Teledyne
1989	Aerial Photograph. Scale: 1"=500'	Flight Year: 1989	USGS
1994	Aerial Photograph. Scale: 1"=500'	/DOQQ - acquisition dates: 1994	EDR
2005	Aerial Photograph. Scale: 1"=500'	Flight Year: 2005	EDR
2009	Aerial Photograph. Scale: 1"=500'	Flight Year: 2009	EDR
2010	Aerial Photograph. Scale: 1"=500'	Flight Year: 2010	EDR
2012	Aerial Photograph. Scale: 1"=500'	Flight Year: 2012	EDR





























Integral Daisy Avenue

4747 Daisy Avenue Long Beach, CA 90805

Inquiry Number: 3650608.4 June 27, 2013

EDR Historical Topographic Map Report



440 Wheelers Farms Road Milford, CT 06461 800.352.0050 www.edrnet.com

EDR Historical Topographic Map Report

Environmental Data Resources, Inc.s (EDR) Historical Topographic Map Report is designed to assist professionals in evaluating potential liability on a target property resulting from past activities. EDRs Historical Topographic Map Report includes a search of a collection of public and private color historical topographic maps, dating back to the early 1900s.

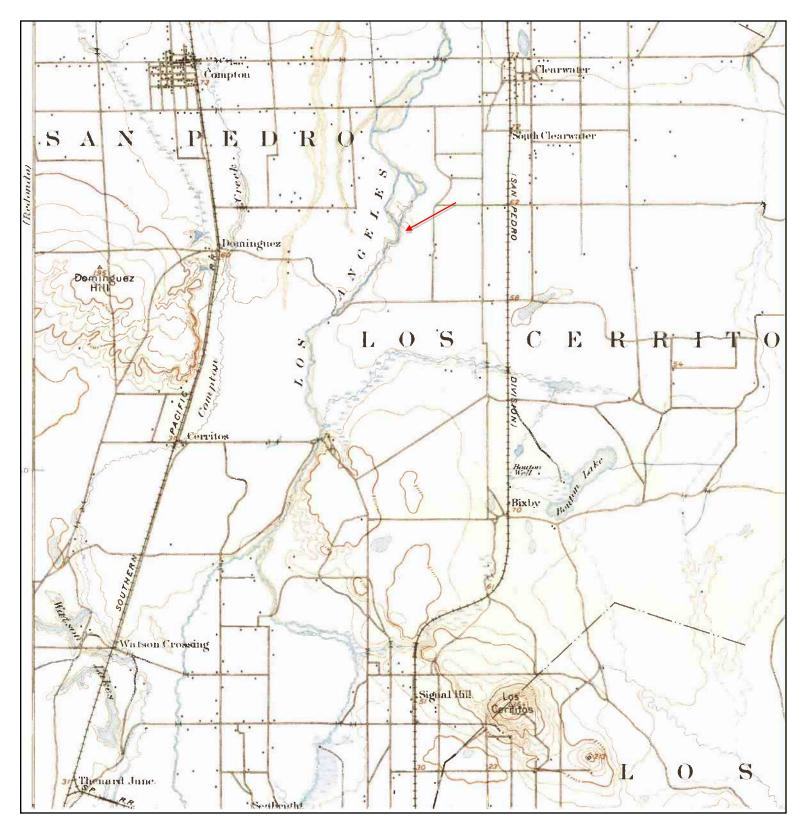
Thank you for your business. Please contact EDR at 1-800-352-0050 with any questions or comments.

Disclaimer - Copyright and Trademark Notice

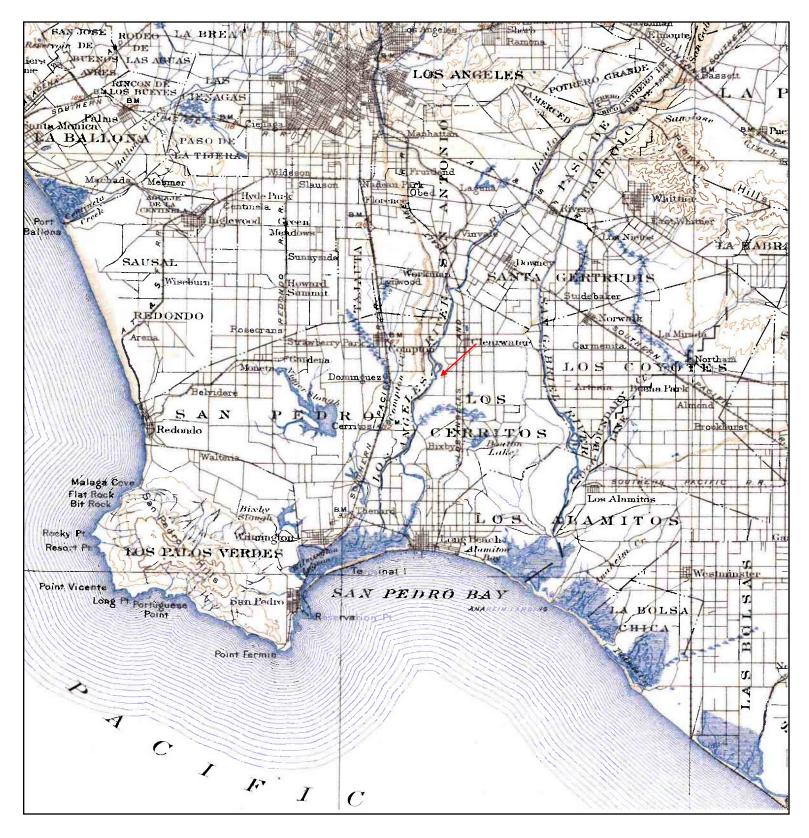
This Report contains certain information obtained from a variety of public and other sources reasonably available to Environmental Data Resources, Inc. It cannot be concluded from this Report that coverage information for the target and surrounding properties does not exist from other sources. **NO WARRANTY EXPRESSED OR IMPLIED, IS MADE WHATSOEVER IN CONNECTION WITH THIS REPORT. ENVIRONMENTAL DATA RESOURCES, INC. SPECIFICALLY DISCLAIMS THE MAKING OF ANY SUCH WARRANTIES, INCLUDING WITHOUT LIMITATION, MERCHANTABILITY OR FITNESS FOR A PARTICULAR USE OR PURPOSE. ALL RISK IS ASSUMED BY THE USER. IN NO EVENT SHALL ENVIRONMENTAL DATA RESOURCES, INC. BE LIABLE TO ANYONE, WHETHER ARISING OUT OF ERRORS OR OMISSIONS, NEGLIGENCE, ACCIDENT OR ANY OTHER CAUSE, FOR ANY LOSS OF DAMAGE, INCLUDING, WITHOUT LIMITATION, SPECIAL, INCIDENTAL, CONSEQUENTIAL, OR EXEMPLARY DAMAGES. ANY LIABILITY ON THE PART OF ENVIRONMENTAL DATA RESOURCES, INC. IS STRICTLY LIMITED TO A REFUND OF THE AMOUNT PAID FOR THIS REPORT.** Purchaser accepts this Report AS IS. Any analyses, estimates, ratings, environmental risk levels or risk codes provided in this Report are provided for illustrative purposes only, and are not intended to provide, nor should they be interpreted as providing any facts regarding, or prediction or forecast of, any environmental risk for any property. Only a Phase I Environmental Site Assessment performed by an environmental professional can provide information regarding the environmental risk for any property. Additionally, the information provided in this Report is not to be construed as legal advice.

Copyright 2013 by Environmental Data Resources, Inc. All rights reserved. Reproduction in any media or format, in whole or in part, of any report or map of Environmental Data Resources, Inc., or its affiliates, is prohibited without prior written permission.

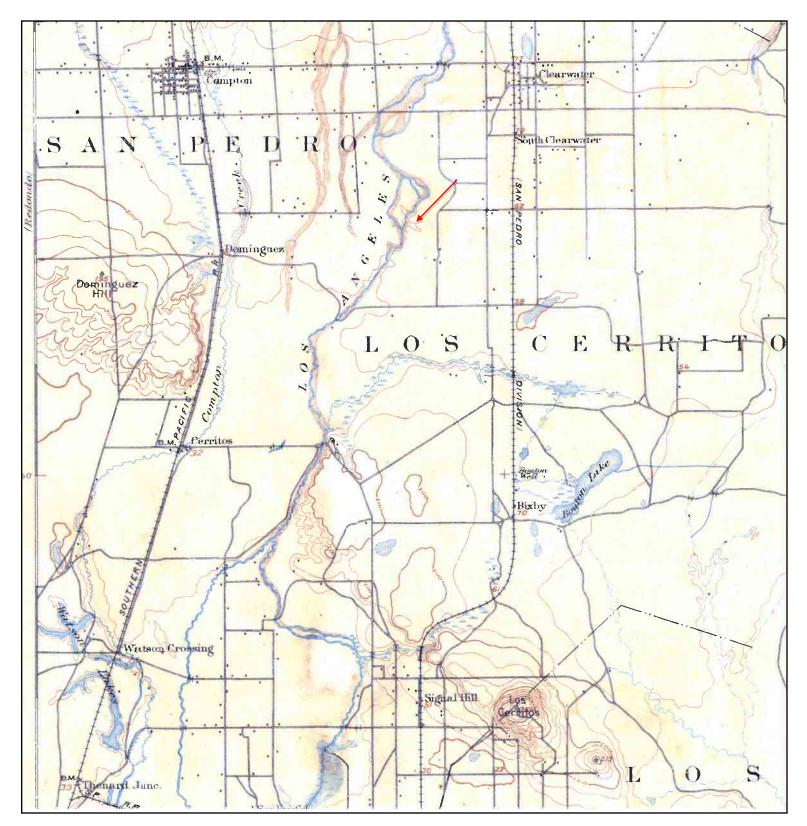
EDR and its logos (including Sanborn and Sanborn Map) are trademarks of Environmental Data Resources, Inc. or its affiliates. All other trademarks used herein are the property of their respective owners.



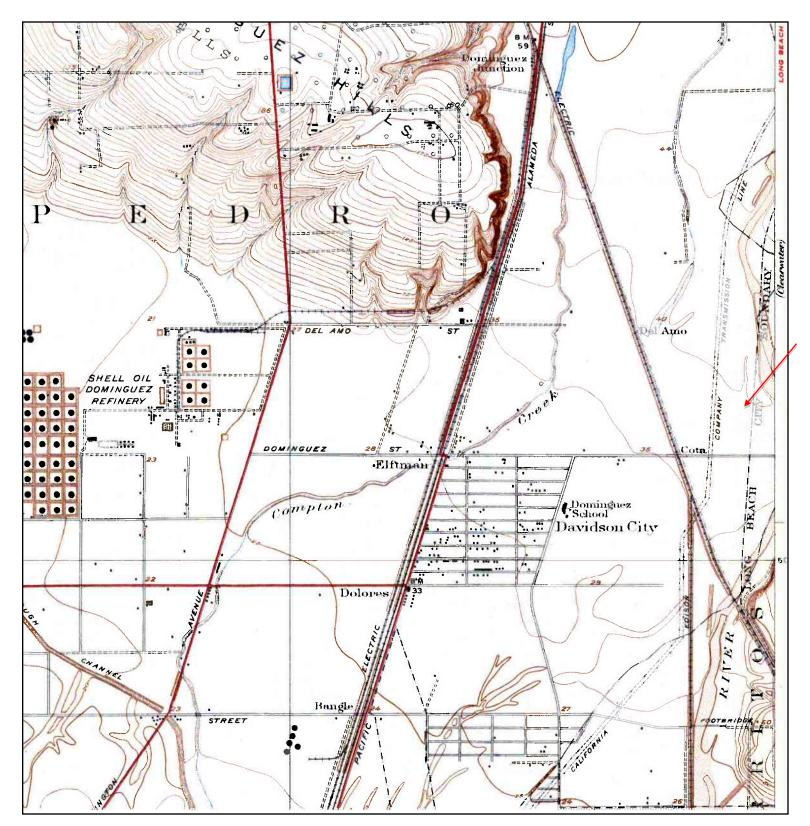
≥	TARGET QUAD NAME: DOWNEY MAP YEAR: 1896 SERIES: 15 SCALE: 1:62500	SITE NAME: Integral Daisy Avenue ADDRESS: 4747 Daisy Avenue Long Beach, CA 90805 LAT/LONG: 33.8417 / -118.2009	CLIENT: Haley & Aldrich, Inc. CONTACT: David Schlotterbeck INQUIRY#: 3650608.4 RESEARCH DATE: 06/27/2013
----------	---	---	---



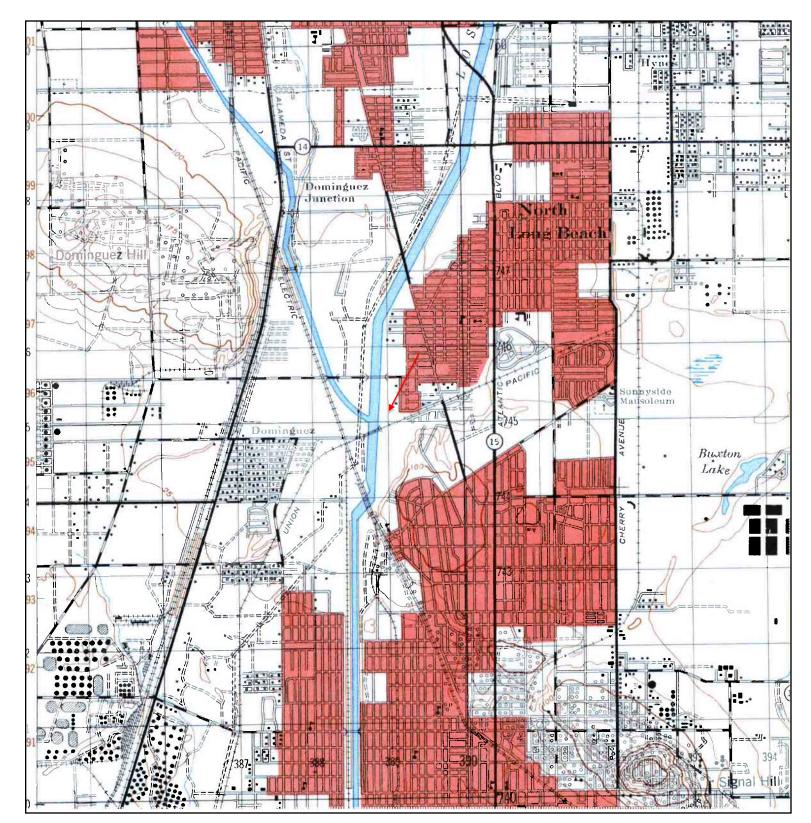
	TARGET QU	JAD	SITE NAME:	Integral Daisy Avenue	CLIENT:	Haley & Aldrich, Inc.
N	NAME:	SOUTHERN CA SHEET 1	ADDRESS:	4747 Daisy Avenue	CONTACT:	David Schlotterbeck
	MAP YEAR:	1901		Long Beach, CA 90805	INQUIRY#:	3650608.4
			LAT/LONG:	33.8417 / -118.2009	RESEARCH	DATE: 06/27/2013
	SERIES:	60				
	SCALE:	1:250000				



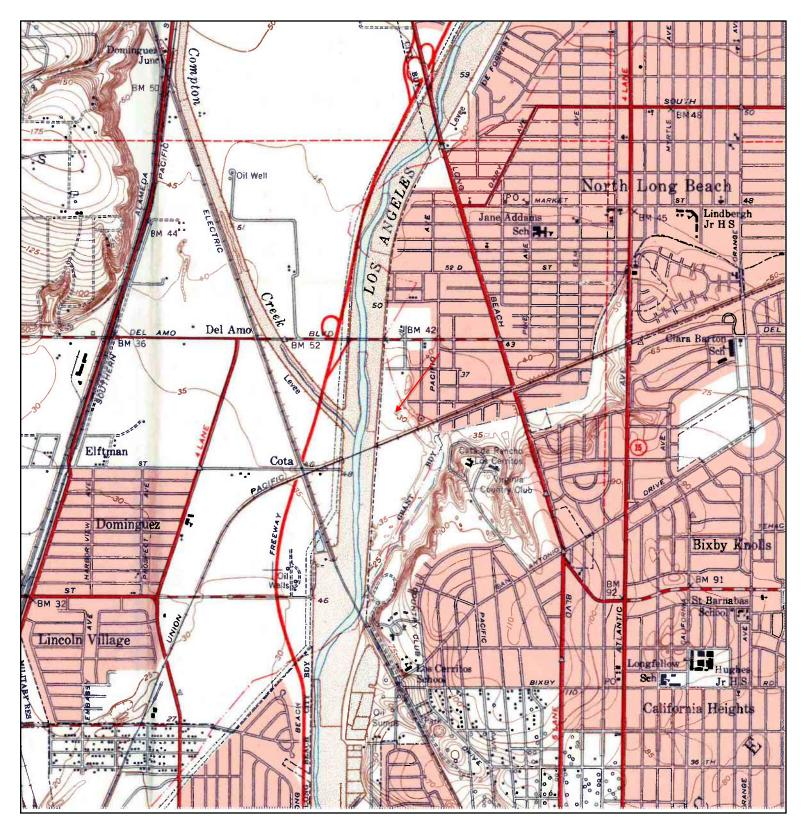
N TARGET QUAD SITE NAME: Integral Daisy Avenue CLIENT: Haley & Aldrich, Inc. NAME: DOWNEY ADDRESS: 4747 Daisy Avenue CONTACT: David Schlotterbeck MAP YEAR: 1902 Long Beach, CA 90805 INQUIRY#: 3650608.4 SERIES: 15 LAT/LONG: 33.8417 / -118.2009 RESEARCH DATE: 06/27/2013
--



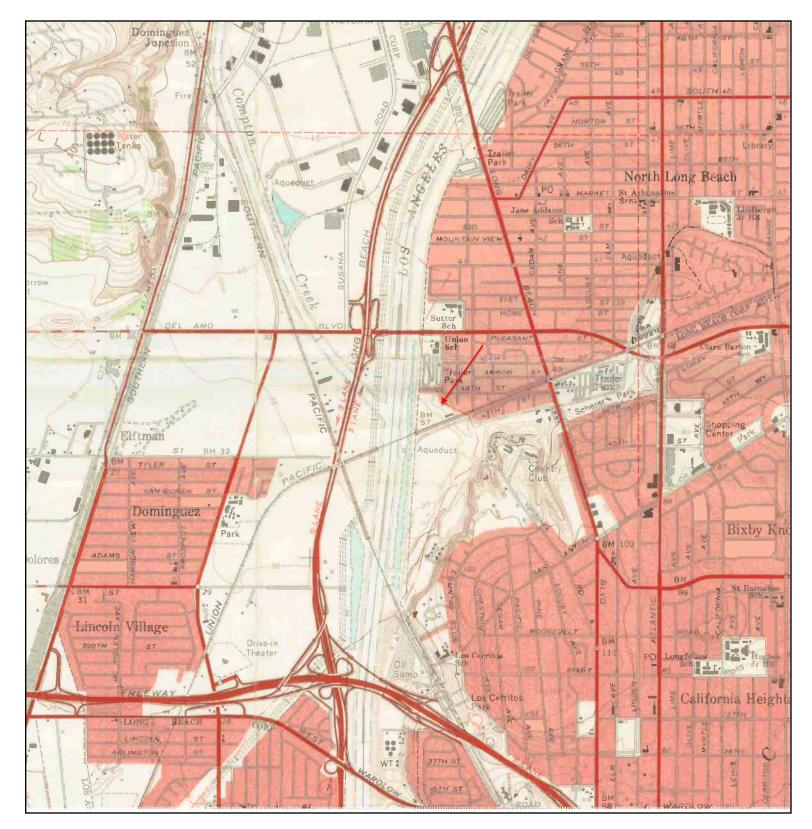
N A	TARGET QU NAME: MAP YEAR:	COMPTON 1930	ADDRESS:	Integral Daisy Avenue 4747 Daisy Avenue Long Beach, CA 90805 33.8417 / -118.2009	CLIENT: CONTACT: INQUIRY#: RESEARCH	Haley & Aldrich, Inc. David Schlotterbeck 3650608.4 DATE: 06/27/2013
I	SERIES: SCALE:	6 1:24000	LAT/LONG.	33.04177-116.2009	NEGEANON	DATE. 00/2/1/2013



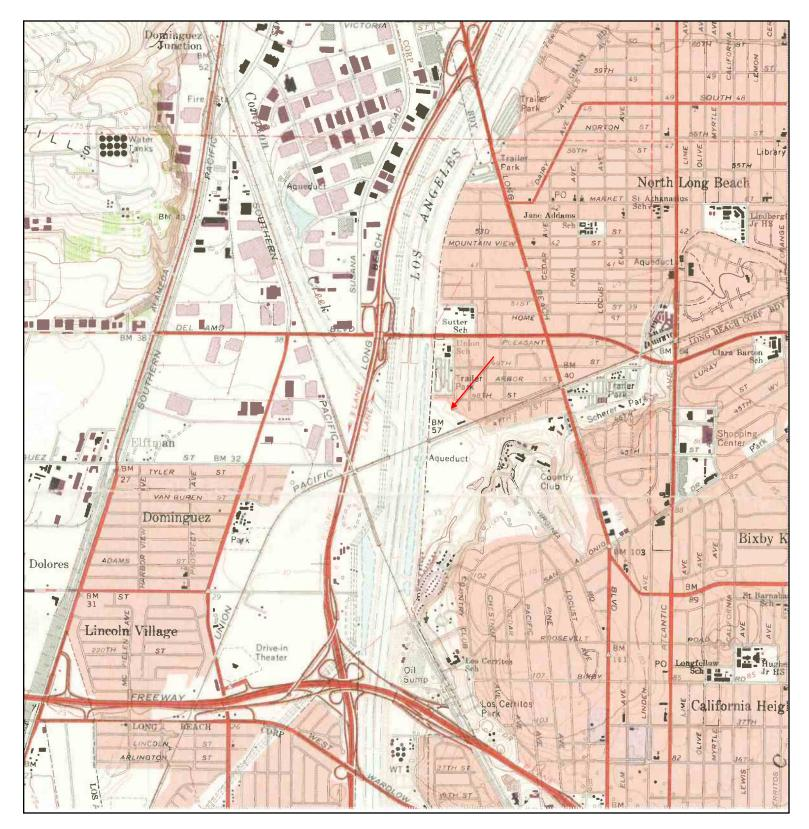
	TARGET QUAD NAME: DOWNEY MAP YEAR: 1947 SERIES: 15 SCALE: 1:50000	SITE NAME: Integral Daisy Avenue ADDRESS: 4747 Daisy Avenue Long Beach, CA 90805 LAT/LONG: 33.8417 / -118.2009	CLIENT: Haley & Aldrich, Inc. CONTACT: David Schlotterbeck INQUIRY#: 3650608.4 RESEARCH DATE: 06/27/2013
--	---	---	---



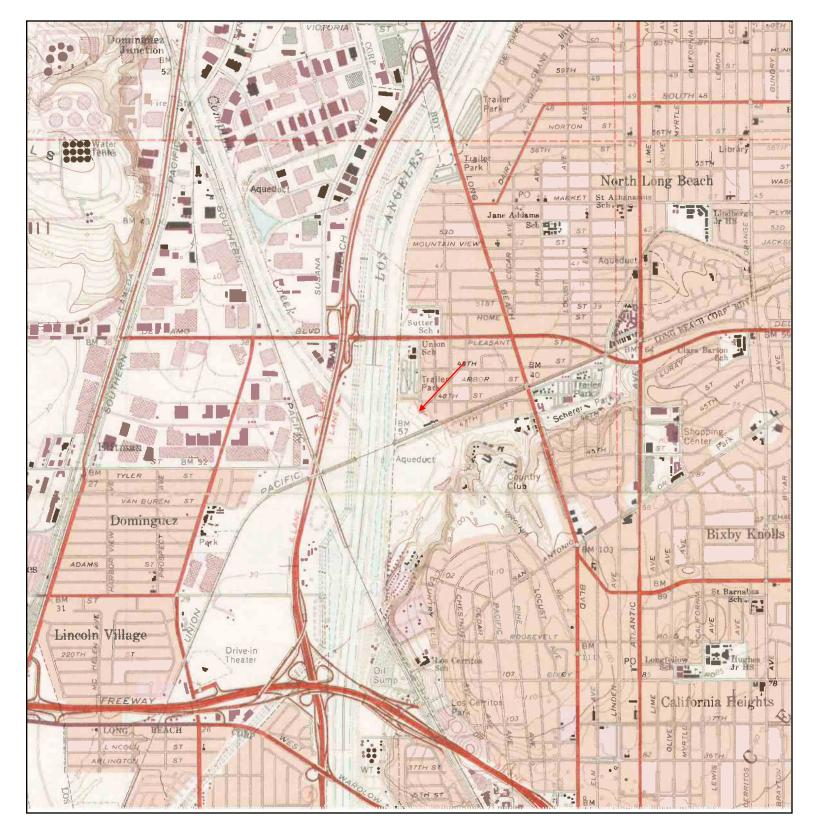
≥	TARGET QU NAME: MAP YEAR:	LONGBEACH VICINITY 20F3	ADDRESS:	Integral Daisy Avenue 4747 Daisy Avenue Long Beach, CA 90805 33.8417 / -118.2009	CLIENT: CONTACT: INQUIRY#: RESEARCH I	Haley & Aldrich, Inc. David Schlotterbeck 3650608.4 DATE: 06/27/2013
	SERIES: SCALE:	7.5 1:24000				



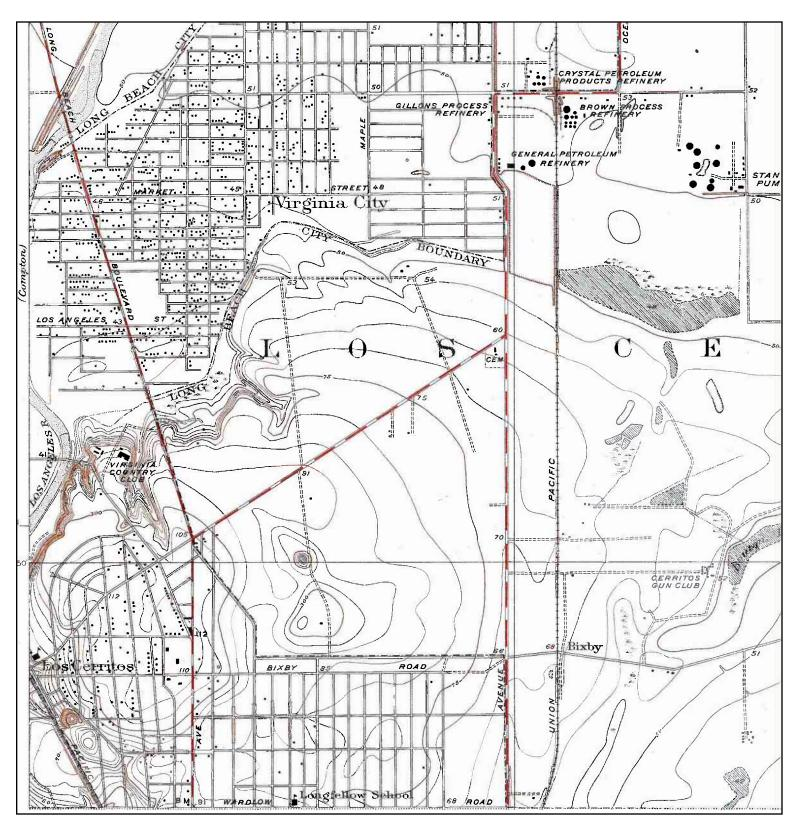
N ▲	TARGET QUAD NAME: LONG BEACH MAP YEAR: 1964 SERIES: 7.5 SCALE: 1:24000	ADDRESS:	Integral Daisy Avenue 4747 Daisy Avenue Long Beach, CA 90805 33.8417 / -118.2009	CLIENT: CONTACT: INQUIRY#: RESEARCH	Haley & Aldrich, Inc. David Schlotterbeck 3650608.4 DATE: 06/27/2013
-----	--	----------	---	--	---



	TARGET QUADNAME:LONG BEACHMAP YEAR:1972PHOTOREVISED FROM :1964SERIES:7.5SCALE:1:24000	SITE NAME: Integral Daisy Avenue ADDRESS: 4747 Daisy Avenue Long Beach, CA 90805 LAT/LONG: 33.8417 / -118.2009	CLIENT: Haley & Aldrich, Inc. CONTACT: David Schlotterbeck INQUIRY#: 3650608.4 RESEARCH DATE: 06/27/2013
--	---	---	---



	TARGET QUA	D	SITE NAME	Integral Daisy Avenue	CLIENT:	Haley & Aldrich, Inc.
N ★		ONG BEACH		4747 Daisy Avenue	CONTACT:	David Schlotterbeck 3650608.4
	PHOTOREVIS	ED FROM :1964	LAT/LONG:	Long Beach, CA 90805 33.8417 / -118.2009	INQUIRY#: RESEARCH	DATE: 06/27/2013
		'.5 :24000				



	ADJOINING	QUAD				
	NAME:	CLEARWATER	SITE NAME:	Integral Daisy Avenue	CLIENT:	Haley & Aldrich, Inc.
N	MAP YEAR:	1925	ADDRESS:	4747 Daisy Avenue	CONTACT:	David Schlotterbeck
				Long Beach, CA 90805	INQUIRY#:	3650608.4
	SERIES:	6	LAT/LONG:	33.8417 / -118.2009	RESEARCH	DATE: 06/27/2013
'	SCALE:	1:24000				

Integral Daisy Avenue

4747 Daisy Avenue Long Beach, CA 90805

Inquiry Number: 3650608.6 June 27, 2013

The EDR-City Directory Abstract



440 Wheelers Farms Road Milford, CT 06461 800.352.0050 www.edrnet.com

TABLE OF CONTENTS

SECTION

Executive Summary

Findings

Thank you for your business. Please contact EDR at 1-800-352-0050 with any questions or comments.

Disclaimer - Copyright and Trademark Notice

This Report contains certain information obtained from a variety of public and other sources reasonably available to Environmental Data Resources, Inc. It cannot be concluded from this Report that coverage information for the target and surrounding properties does not exist from other sources. NO WARRANTY EXPRESSED OR IMPLIED, IS MADE WHATSOEVER IN CONNECTION WITH THIS REPORT. ENVIRONMENTAL DATA RESOURCES, INC. SPECIFICALLY DISCLAIMS THE MAKING OF ANY SUCH WARRANTIES, INCLUDING WITHOUT LIMITATION, MERCHANTABILITY OR FITNESS FOR A PARTICULAR USE OR PURPOSE. ALL RISK IS ASSUMED BY THE USER. IN NO EVENT SHALL ENVIRONMENTAL DATA RESOURCES, INC. BE LIABLE TO ANYONE, WHETHER ARISING OUT OF ERRORS OR OMISSIONS, NEGLIGENCE, ACCIDENT OR ANY OTHER CAUSE, FOR ANY LOSS OR DAMAGE, INCLUDING, WITHOUT LIMITATION, SPECIAL, INCIDENTAL, CONSEQUENTIAL, OR EXEMPLARY DAMAGES. ANY LIABILITY ON THE PART OF ENVIRONMENTAL DATA RESOURCES, INC. IS STRICTLY LIMITED TO A REFUND OF THE AMOUNT PAID FOR THIS REPORT. Purchaser accepts this Report "AS IS". Any analyses, estimates, ratings, environmental risk levels or risk codes provided in this Report are provided for illustrative purposes only, and are not intended to provide, nor should they be interpreted as providing any facts regarding, or prediction orforecast of, any environmental risk for any property. Only a Phase I Environmental Site Assessment performed by an environmental professional can provide information regarding the environmental risk for any property. Additionally, the information provided in this Report is not to be construed as legal advice.

Copyright 2013 by Environmental Data Resources, Inc. All rights reserved. Reproduction in any media or format, in whole or in part, of any report or map of Environmental Data Resources, Inc. or its affiliates is prohibited without prior written permission.

EDR and its logos (including Sanborn and Sanborn Map) are trademarks of Environmental Data Resources, Inc. or its affiliates. All other trademarks used herein are the property of their respective owners.

DESCRIPTION

Environmental Data Resources, Inc.'s (EDR) City Directory Abstract is a screening tool designed to assist environmental professionals in evaluating potential liability on a target property resulting from past activities. EDR's City Directory Abstract includes a search and abstract of available city directory data. For each address, the directory lists the name of the corresponding occupant at five year intervals.

Business directories including city, cross reference and telephone directories were reviewed, if available, at approximately five year intervals for the years spanning 1920 through 2012. This report compiles information gathered in this review by geocoding the latitude and longitude of properties identified and gathering information about properties within 660 feet of the target property.

A summary of the information obtained is provided in the text of this report.

RESEARCH SUMMARY

The following research sources were consulted in the preparation of this report. An "X" indicates where information was identified in the source and provided in this report.

<u>Year</u>	<u>Source</u>	<u>TP</u>	<u>Adjoining</u>	<u>Text Abstract</u>	<u>Source Image</u>
2012	Cole Information Services	-	х	Х	-
2007	Cole Information Services	-	х	Х	-
2006	Haines Company, Inc.	Х	Х	Х	-
2004	Haines Company	-	-	-	-
2003	Haines & Company	-	-	-	-
2001	Haines & Company, Inc.	-	-	-	-
2000	Haines	Х	Х	Х	-
1999	Haines Company	-	-	-	-
1996	GTE	-	-	-	-
1995	Pacific Bell	Х	Х	Х	-
1992	PACIFIC BELL WHITE PAGES	-	-	-	-
1991	Pacific Bell	Х	Х	Х	-
1990	Pacific Bell	-	Х	Х	-
1986	Pacific Bell	-	-	-	-
1985	Pacific Bell	Х	х	Х	-
1981	Pacific Telephone	-	Х	Х	-
1980	Pacific Telephone	Х	Х	Х	-
1976	R. L. Polk & Co.	-	-	-	-
1975	Pacific Telephone	Х	Х	Х	-
1972	R. L. Polk & Co.	-	-	-	-
1971	R. L. Polk & Co.	-	-	-	-
1970	Pacific Telephone	-	Х	Х	-
1969	Pacific Telephone	Х	Х	Х	-
1967	Pacific Telephone	-	-	-	-
1966	Pacific Telephone	-	-	-	-
1965	R. L. Polk & Co.	-	-	-	-

<u>Year</u>	<u>Source</u>	<u>TP</u>	<u>Adjoining</u>	<u>Text Abstract</u>	<u>Source Image</u>
1964	Pacific Telephone	х	Х	х	-
1963	Pacific Telephone	х	Х	Х	-
1962	Pacific Telephone	-	-	-	-
1961	R. L. Polk & Co.	-	-	-	-
1960	Pacific Telephone	Х	х	Х	-
1958	Pacific Telephone	-	-	-	-
1957	Pacific Telephone	х	Х	Х	-
1956	R. L. Polk & Co.	-	-	-	-
1955	R. L. Polk & Co.	-	-	-	-
1954	R. L. Polk & Co.	-	х	Х	-
1952	Los Angeles Directory Co.	Х	х	Х	-
1951	R. L. Polk & Co.	-	-	-	-
1950	Pacific Telephone	Х	х	Х	-
1949	Los Angeles Directory Co.	-	-	-	-
1948	Los Angeles Directory Co.	х	х	Х	-
1947	Los Angeles Directory Co.	-	-	-	-
1946	Los Angeles Directory Co.	-	-	-	-
1945	R. L. Polk & Co.	-	-	-	-
1944	R. L. Polk & Co.	-	х	Х	-
1942	Los Angeles Directory Co.	-	-	-	-
1940	Los Angeles Directory Co.	-	-	-	-
1939	Los Angeles Directory Co.	-	х	Х	-
1938	Los Angeles Directory Co.	-	-	-	-
1937	Los Angeles Directory Co.	-	-	-	-
1936	Los Angeles Directory Co.	-	-	-	-
1935	Los Angeles Directory Co.	-	х	Х	-
1934	Los Angeles Directory Co.	-	-	-	-
1933	Los Angeles Directory Co.	-	-	-	-
1932	Los Angeles Directory Co.	-	-	-	-
1931	Los Angeles Directory Co.	-	х	Х	-
1930	Los Angeles Directory Co.	-	-	-	-
1929	Los Angeles Directory Co.	-	-	-	-
1928	Los Angeles Directory Co.	-	-	-	-
1927	Los Angeles Directory Co.	-	-	-	-
1926	Los Angeles Directory Co.	-	-	-	-
1925	Los Angeles Directory Co.	-	-	-	-
1924	Los Angeles Directory Co.	-	Х	Х	-
1923	Los Angeles Directory Co.	-	-	-	-
1921	Los Angeles Directory Co.	-	-	-	-
1920	Los Angeles Directory Co.	-	_	-	-

MAP INFORMATION

The Overview Map provides information on nearby property parcel boundaries. Properties on this map that were selected for research are listed below the map.



SELECTED ADDRESSES

The following addresses were selected by the client. Detailed findings are contained in the findings section. An "X" indicates where information was identified.

Address	<u>Type</u>	<u>Findings</u>
4747 Daisy Avenue	Map ID: 1	х
4761 DAISY AVE	Map ID: 10	х
240 W 48TH ST	Map ID: 13	х
170 W 48TH ST	Map ID: 3	х
160 W 48TH ST	Map ID: 4	х
210 W 48TH ST	Map ID: 5	х
200 W 48TH ST	Map ID: 6	х

Address	<u>Type</u>	<u>Findings</u>
220 W 48TH ST	Map ID: 7	х
230 W 48TH ST	Map ID: 9	Х

FINDINGS

TARGET PROPERTY INFORMATION

ADDRESS

4747 Daisy Avenue Long Beach, CA 90805

FINDINGS DETAIL

Target Property research detail.

DAISY AVE

4747 DAISY AVE

<u>Year</u>	<u>Uses</u>	<u>Source</u>
2006	LONGVIEW PRIVATE	Haines Company, Inc.
2000	LONGVIEW PRIVATE SC 62 4 Ei B	Haines
1995	Longview Private School	Pacific Bell
1991	Longview Private School	Pacific Bell
1985	BOY SCOUTS OF AMERICA LONG BEACH AREA COUNCIL	Pacific Bell
	LONGVIEW PRIVATE SCHOOL	Pacific Bell
	WILL J REID SCOUT PARK	Pacific Bell
1980	Booth Herbert V	Pacific Telephone
	Reid Will J Scout Park	Pacific Telephone
	Will J Reid Scout Park	Pacific Telephone
1975	Booth Herbert V	Pacific Telephone
	Reid Will J Scout Park	Pacific Telephone
	Will J Reid Scout Park	Pacific Telephone
1969	BROKAW RICHD P	Pacific Telephone
	REID WILL J SCCUT PARK	Pacific Telephone
1964	BOY SCOUTS OF AMERICA LONG BEACH	Pacific Telephone
	BROKAW R P	Pacific Telephone
1963	Hrokaw Richd P G	Pacific Telephone
	Reid Will J Scout Park	Pacific Telephone
1960	BOY SCOUTS OF AMERICA LONG BEACH	Pacific Telephone
	BROKAW R P	Pacific Telephone
1957	BOY SCOUTS OF AMERICA	Pacific Telephone
	Reid Will J Scout Park Sleigh Jas A AG	Pacific Telephone
1952	Reid Will J Scout Park Alford B H	Los Angeles Directory Co.
1950	BOY SCOUTS OF AMERICA DOWNEY CAMP RIO HONDO	Pacific Telephone

FINDINGS

<u>Year</u>	<u>Uses</u>	<u>Source</u>
1948	Miller J F	Los Angeles Directory Co.
	Re Id Will 3 Scout Park Al	Los Angeles Directory Co.

Daisy Avenue

4747 Daisy Avenue

Veer		Course
<u>Year</u>	<u>Uses</u>	<u>Source</u>
2006	LONGVIEW PRIVATE	Haines Company, Inc.
2000	LONGVIEW PRIVATE SC 62 4 Ei B	Haines
1995	Longview Private School	Pacific Bell
1991	Longview Private School	Pacific Bell
1985	BOY SCOUTS OF AMERICA LONG BEACH AREA COUNCIL	Pacific Bell
	LONGVIEW PRIVATE SCHOOL	Pacific Bell
	WILL J REID SCOUT PARK	Pacific Bell
1980	Booth Herbert V	Pacific Telephone
	Reid Will J Scout Park	Pacific Telephone
	Will J Reid Scout Park	Pacific Telephone
1975	Booth Herbert V	Pacific Telephone
	Reid Will J Scout Park	Pacific Telephone
	Will J Reid Scout Park	Pacific Telephone
1969	BROKAW RICHD P	Pacific Telephone
	REID WILL J SCCUT PARK	Pacific Telephone
1964	BOY SCOUTS OF AMERICA LONG BEACH	Pacific Telephone
	BROKAW R P	Pacific Telephone
1963	Hrokaw Richd P G	Pacific Telephone
	Reid Will J Scout Park	Pacific Telephone
1960	BOY SCOUTS OF AMERICA LONG BEACH	Pacific Telephone
	BROKAW R P	Pacific Telephone
1957	BOY SCOUTS OF AMERICA	Pacific Telephone
	Reid Will J Scout Park Sleigh Jas A AG	Pacific Telephone
1952	Reid Will J Scout Park Alford B H	Los Angeles Directory Co.
1950	BOY SCOUTS OF AMERICA DOWNEY CAMP RIO HONDO	Pacific Telephone
1948	Miller J F	Los Angeles Directory Co.
	Re Id Will 3 Scout Park Al	Los Angeles Directory Co.
		-

ADJOINING PROPERTY DETAIL

The following Adjoining Property addresses were researched for this report. Detailed findings are provided for each address.

<u>47TH W</u>

90 47TH W		
<u>Year</u>	<u>Uses</u>	<u>Source</u>
2000	VALDES Jean	Haines
	VALDES Eugene	Haines
96 47TH	w	
<u>Year</u>	<u>Uses</u>	<u>Source</u>
2000	BUS 14 RES 5 NEW	Haines
	X GRISHAM AV	Haines
	KAISER William	Haines
1948	AHambie B C	Los Angeles Directory Co.
<u>47TH ST W</u>		
90 47TH	ST W	
<u>Year</u>	<u>Uses</u>	<u>Source</u>
1969	POURE JAMES S	Pacific Telephone
96 47TH ST W		
<u>Year</u>	<u>Uses</u>	<u>Source</u>
1969	VARZAK NICHOLAS	Pacific Telephone

<u>48TH W</u>

101 48TH W

<u>Year</u>	<u>Uses</u>	<u>Source</u>
2000	DELEON Rodolfo	Haines
1948	Winter R H	Los Angeles Directory Co.

102 48TH W

<u>Year</u>	<u>Uses</u>	<u>Source</u>
2000	NAILOR James	Haines
1948	Oakden H S	Los Angeles Directory Co.

103 48TH W

<u>Year</u>	Uses	Source
2000	HONG Vinh	Haines
	NGUYEN Tu	Haines
1948	Kenshal AW	Los Angeles Directory Co.
106 48TH	w	
<u>Year</u>	<u>Uses</u>	<u>Source</u>
2000	MOREHOUSE David	Haines
	WALKER James	Haines
1948	Therwhanger J N	Los Angeles Directory Co.
108 48TH	w	
<u>Year</u>	<u>Uses</u>	<u>Source</u>
2000	xxxx	Haines
111 48TH	w	
<u>Year</u>	<u>Uses</u>	<u>Source</u>
2000	xxxx	Haines
	X PACIFIC AV	Haines
	X DAISY AV	Haines
141 48TH	w	
<u>Year</u>	<u>Uses</u>	<u>Source</u>
1948	ASleep Percy	Los Angeles Directory Co.
163 48TH	w	
<u>Year</u>	<u>Uses</u>	<u>Source</u>
2000	VALENCIA Ben	Haines
165 48TH	w	
<u>Year</u>	<u>Uses</u>	<u>Source</u>
2000	HANG Tho	Haines
201 48TH	w	
<u>Year</u>	<u>Uses</u>	<u>Source</u>
2000	UNG Ly	Haines
211 48TH	w	
<u>Year</u>	<u>Uses</u>	<u>Source</u>
2000		
2000	HAWKINS Rebecca	Haines
2000	HAWKINS Rebecca LAZATIN Steve	Haines

221 48TH W

1980

Jones Stephen N

221 4011	1 **	
<u>Year</u>	<u>Uses</u>	<u>Source</u>
2000	BATES Sylvia	Haines
231 48TI	н w	
<u>Year</u>	<u>Uses</u>	Source
2000	DAY Robert W	Haines
241 48TI	н w	
<u>Year</u>	<u>Uses</u>	Source
2000	BUS 49 RES 14 NEW	Haines
	CARPIET Humberto	Haines
	X GULF AV	Haines
99 48TH	w	
<u>Year</u>	<u>Uses</u>	Source
2000	BERCERO Eddie	Haines
<u>48TH ST</u>	<u>r w</u>	
101 48TI	H ST W	
<u>Year</u>	<u>Uses</u>	Source
1944	Winter R HO	R. L. Polk & Co.
141 48TI	H ST W	
<u>Year</u>	<u>Uses</u>	Source
1944	Sleep Percy	R. L. Polk & Co.
1939	Sleep Percy	Los Angeles Direct
	Sleep A J	Los Angeles Direct
99 48TH	ST W	
<u>Year</u>	<u>Uses</u>	Source
1969	GREEN ROBT M	Pacific Telephone
AGATE	AVE	
4819 AG	ATE AVE	
<u>Year</u>	<u>Uses</u>	Source
2000	XXXX	Haines
1985	JONES STEPHEN N	Pacific Bell

Pacific Telephone

Directory Co. Directory Co.

4820 AGATE AVE

<u>Year</u>	<u>Uses</u>	<u>Source</u>
2000	XXXX	Haines
1991	Mc Clanahan Edw	Pacific Bell
1985	ME CLANAHAN EDW	Pacific Bell
4821 AGA	ATE AVE	
<u>Year</u>	<u>Uses</u>	<u>Source</u>
2000	XXXX	Haines
4825 AG	ATE AVE	
<u>Year</u>	<u>Uses</u>	<u>Source</u>
1995	Lack Robt	Pacific Bell
4830 AG	ATE AVE	
<u>Year</u>	<u>Uses</u>	<u>Source</u>
1991	Brumbaugh Paul B	Pacific Bell
1980	Jones Bill	Pacific Telephone
4831 AGATE AVE		
<u>Year</u>	<u>Uses</u>	<u>Source</u>
2000	GOLDEN Cecil	Haines
1991	Lindbergh Hilda	Pacific Bell
1985	UNDBERGH HILDA	Pacific Bell
1980	Klocko Roy W	Pacific Telephone
1975	Caneso Ben	Pacific Telephone
4834 AG	ATE AVE	
<u>Year</u>	<u>Uses</u>	<u>Source</u>
2000	XXXX	Haines
1975	Ayers L A	Pacific Telephone
4835 AG	ATE AVE	
<u>Year</u>	<u>Uses</u>	<u>Source</u>
2000	XXXX	Haines
4838 AG	ATE AVE	
<u>Year</u>	<u>Uses</u>	<u>Source</u>
2000	XXXX	Haines
1985	FELTCH DON	Pacific Bell

4839 AGATE AVE

<u>Year</u>	<u>Uses</u>	<u>Source</u>
1985	WORTH CHAS W	Pacific Bell
1980	Worth Chas W	Pacific Tele
1975	Worth Chas W	Pacific Tele

4840 AGATE AVE

<u>Year</u>	<u>Uses</u>
1995	Barnes Lexie
1991	Barnes Lexie
1985	BARNES LEXIE
1980	Labrum Virgil D
1975	Willmott Chas W

4841 AGATE AVE

<u>Year</u>	<u>Uses</u>
1985	WILLIAMSON UOYD R
1980	Williamson Lloyd R
1975	Williamson Lloyd R

4846 AGATE AVE

<u>Year</u>	<u>Uses</u>
2006	MONTELL Nancy
2000	HAMPTON Arita
1995	Hampton Anita

4850 AGATE AVE

<u>Year</u>	<u>Uses</u>
2006	PIETERSJan
2000	SMITH Susan
1991	Friend Vernon
1985	LANCE LARRY L
1975	Greer Geo

4851 AGATE AVE

<u>Year</u>	<u>Uses</u>
2006	No Current Listing
2000	XXXX

phone ephone

Source

Pacific Bell Pacific Bell Pacific Bell Pacific Telephone Pacific Telephone

Source

Pacific Bell Pacific Telephone Pacific Telephone

<u>Source</u>

Haines Company, Inc. Haines Pacific Bell

<u>Source</u>

Haines Company, Inc. Haines Pacific Bell Pacific Bell Pacific Telephone

<u>Source</u>

Haines Company, Inc. Haines

4853 AGATE AVE

<u>Year</u>	<u>Uses</u>	<u>Source</u>
2006	o CHAN Penny	Haines Company, Inc.
2000	CHAN Penny	Haines
1995	Guerena Victor	Pacific Bell
1991	Guerena Victor	Pacific Bell
1980	Cecil Donald	Pacific Telephone

4856 AGATE AVE

<u>Year</u>	<u>Uses</u>	<u>Source</u>
2006	o RAMOSJoe E	Haines Com
2000	RAMOS Joe E	Haines
1995	Hummel Jerry	Pacific Bell

4857 AGATE AVE

<u>Year</u>	<u>Uses</u>	<u>Source</u>
2000	XXXX	Haines
1980	Mc Allister Everett L & Pauline	Pacific Telephone
	Mc Allister Geo C	Pacific Telephone
	Mc Allister Judy K	Pacific Telephone

4860 AGATE AVE

<u>Year</u>	<u>Uses</u>	<u>Source</u>
2000	XXXX	Haines
1985	MILER CHAS	Pacific Bell
1980	Varney Richard L	Pacific Telephone

4864 AGATE AVE

<u>Year</u>	<u>Uses</u>
2000	XXXX
1991	Dollertsen August
1985	ASHGO

AGATE WAY

4825 AGATE WAY

<u>Year</u>	<u>Uses</u>	<u>Source</u>
1975	Montgomery Ann	Pacific Telephone

npany, Inc.

Sc

<u>Source</u>

Haines Pacific Bell Pacific Bell

DAISY AVE

4758 DAISY AVE

<u>Year</u>	<u>Uses</u>
2006	No Current Listing
2000	XXXX
1975	Shull Edwin E M
1969	SHULL EDWIN E
1964	SHULL EDWIN E M

4760 DAISY AVE

<u>Year</u>	<u>Uses</u>
2006	a AGUSTINTyding
2000	AGUSTIN Tyding
	WASHINGTON Andrea
1975	Harper B
1969	NO RETURN
1960	SHULL EDWIN E NI
1957	STERN FLOYD L
	Stern Floyd L
1952	Stern F L
1950	STERN FLOYD L R
1948	Stern F L
1944	Vacant
1939	Bagwill C W
1935	Davli J B

4761 DAISY AVE

<u>Year</u>	<u>Uses</u>
2006	a CALHOUN Marcia
2000	CALHOUN Marcia
1975	Huff Jos E Jr
1969	HUFF JOSEPH E JR S
1964	MATHEWS L D
1963	Mathews Lowell D H G
1960	MATHEWS L D
1957	MATHEWS L D
	Mathews Lowell D
1952	Mathews L D
1950	HARRIS FRANK B

Source

Haines Company, Inc. Haines Pacific Telephone Pacific Telephone Pacific Telephone

<u>Source</u>

Haines Company, Inc. Haines Haines Pacific Telephone Pacific Telephone Pacific Telephone Pacific Telephone Pacific Telephone Los Angeles Directory Co. Pacific Telephone Los Angeles Directory Co. R. L. Polk & Co. Los Angeles Directory Co.

Map ID: 10

Source

Haines Company, Inc. Haines Pacific Telephone Pacific Telephone Pacific Telephone Pacific Telephone Pacific Telephone Pacific Telephone Los Angeles Directory Co. Pacific Telephone

4768 DAISY AVE

<u>Year</u>	<u>Uses</u>
2006	a DOMINGO Anel
	HERNANDEZ Yan
2000	JCOBS Donald
1975	Higgins Robt A
1969	HIGG 1 N ROBT A
1964	WALSH JAS O
1963	Duval Wm II G

4770 DAISY AVE

<u>Year</u>	<u>Uses</u>
2006	No Current Listing
2000	XXXX
1969	PETTIJOHN LARRY D
1964	EBY LARRY D
1963	Ehy Larry C
1931	Bruce Henry

4774 DAISY AVE

<u>Year</u>	<u>Uses</u>
2006	a WILLIAMS James
2000	WILLIAMS James
	WELCH Warren
	DAISY AV 90805 CONT
1980	Mallon L
1975	Mallon Lois I
1969	MALLON LOIS I
1964	MALLON LOIS I
1963	Kay Jan G
1957	Dollar Chauncey ga
	DOLLAR CHAUNCEY L

4776 DAISY AVE

<u>Year</u>	<u>Uses</u>
1980	Stevenson G M
1975	Stevenson G M
1969	BAIRD AVORALD L
1963	Tate Terry Mrs
1957	MCGINNIS TRACY B

<u>Source</u>

Haines Company, Inc. Haines Company, Inc. Haines Pacific Telephone Pacific Telephone Pacific Telephone Pacific Telephone

<u>Source</u>

Haines Company, Inc. Haines Pacific Telephone Pacific Telephone Pacific Telephone Los Angeles Directory Co.

Source

Haines Company, Inc. Haines Haines Pacific Telephone Pacific Telephone Pacific Telephone Pacific Telephone Pacific Telephone Pacific Telephone Pacific Telephone

<u>Source</u>

Pacific Telephone Pacific Telephone Pacific Telephone Pacific Telephone Pacific Telephone

<u>Year</u><u>Uses</u>

1957 Mc Ginnis Tracy B ga

4777 DAISY AVE

<u>Year</u>	<u>Uses</u>	<u>Sour</u>
2006	NGUYEN Den	Haine
1995	A B C Electric Of Southern California	Pacifi
1980	Kilburn Raymond Portable Welding Service	Pacifi
	Kilburn Raymond D	Pacifi
1969	VACANT	Pacifi
1964	FRISCH JOHN J LONG BEACH	Pacifi
1963	Friech John J H G	Pacifi
1960	FRISCH JOHN J LONG BEACH	Pacifi
1957	FRISCH JOHN J	Pacifi
	Frisch John J ga	Pacifi
1952	Vacant	Los A
1950	FRISCH JOHN J R	Pacifi
1948	Frisch J J	Los A
1944	APrisch J J	R. L.
1939	APrisch J	Los A
1935	Frlach J J o	Los A

4781 DAISY AVE

<u>Year</u><u>Uses</u>

2006	a GARCIA Mano
2000	GARCIA Mario
1980	Plastic Control Specialities
1975	Leidecker Robt P
1969	WILLIAMS RONALD
1963	Williams Geo C
1960	FLATT HARLAND V
1957	FLATT HARLAND V
	Flatt Harland V

4784 DAISY AVE

<u>Year</u>	<u>Uses</u>
2006	CAMU Angel
2000	CAMU Angel
1991	Camu Angel Jr

<u>Source</u>

Pacific Telephone

<u>Source</u>

nes Company, Inc. ific Bell ific Telephone Angeles Directory Co. ific Telephone Angeles Directory Co. Polk & Co. Angeles Directory Co. Angeles Directory Co.

Source

Haines Company, Inc.
Haines
Pacific Telephone

Source

Haines Company, Inc. Haines Pacific Bell

4790 DAISY AVE

4792 DAISY AVE

<u>Year</u>	<u>Uses</u>
1969	CRCZIER DOROTHY MRS
1963	Crozier Dorothy Mrs
1957	Crozier Dorothy E Mrs
1952	Stevenson F J
1950	STEVENSON EMILY J
1948	Stevenson F J

4797 DAISY AVE

<u>Year</u>	<u>Uses</u>
2006	No Current Listing
2000	X 48TH W
	XXXX
1995	Ehrman Stanley E
1991	Ehrman Stanley E
1985	EHMRNRTSTANLEY E
1980	Ehrman Stanley E
1975	Ehrman Stanley E
1969	EHRMAN STANLEY E
1964	EHRMAN STANLEY E
1963	Ehrman Stanley H R3 G
1960	EHRMAN STANLEY E
1957	Ehrman Stanley E
	EHRMAN STANLEY E

4801 DAISY AVE

<u>Year</u>	<u>Uses</u>
2006	EATONTam
2000	AQUINO Ricardo
1991	Miyares Hortencia

Source

Haines Company, Inc. Haines Pacific Bell Pacific Telephone Pacific Telephone Pacific Telephone

Source

Pacific Telephone Pacific Telephone Pacific Telephone Los Angeles Directory Co. Pacific Telephone Los Angeles Directory Co.

Source

Haines Company, Inc. Haines Haines Pacific Bell Pacific Bell Pacific Bell Pacific Telephone Pacific Telephone

<u>Source</u>

Haines Company, Inc. Haines Pacific Bell

<u>Year</u>	<u>Uses</u>
1975	Johnson Earl E
1969	THOUNE ROBT E
1963	Thoune Emmanuel R G
1957	THOUNE E R
	Thourne Emmanuel
1952	Thoune E R
1950	THOUNE ROBT E

4803 DAISY AVE

<u>Year</u>	<u>Uses</u>
2006	VILLARREAL Angel
2000	VILLARREAL Angel
1985	STARRCF
1980	Peterson C F
1975	Peterson Leo M
1969	STARR CHRISTINA F MRS
1964	STARR GARY M
1963	Starr Maurice E G
1960	STARR MAURICE E
1957	STARR MAURICE E
	Starr Maurice E
1952	Starr M ER
1950	STARR MAURICE E R
1948	Starr M E
1944	ADayton J G

4805 DAISY AVE

<u>Year</u>	<u>Uses</u>
2006	No Current Listing

4808 DAISY AVE

<u>Year</u>	<u>Uses</u>	
1939	Kurta B	

939	Kurta B J

4816 DAISY AVE

<u>Year</u>	<u>Uses</u>
2006	a BARTOLOME Dean
2000	BARTOLOME Dean

Source

Pacific Telephone Pacific Telephone Pacific Telephone Pacific Telephone Pacific Telephone Los Angeles Directory Co. Pacific Telephone

Source

Haines Company, Inc. Haines Pacific Bell Pacific Telephone Los Angeles Directory Co. Pacific Telephone Los Angeles Directory Co. R. L. Polk & Co.

Source

Haines Company, Inc.

Source Los Angeles Directory Co.

<u>Source</u> Haines Company, Inc. Haines

4824 DAISY AVE

<u>Year</u>	<u>Uses</u>
2006	GUTIERREZ Ignaco
2000	STANCIL Tumer
1969	MC CLINTOCK ORVEL H
1964	MCCLINTOCK ORVEL H
1963	Mc Clintock Orvol H H G
1960	MCCLINTOCK ORVEL H
1957	Mc Clintock Orville H ga
	MCCLINTOCK ORVEL H
1952	Mc Clintock O HR
1950	MCCLINTOCK ORVEI H
1948	Renaker I F
1944	Wallace R
1939	AHughes G T
1935	Williams S T

4825 DAISY AVE

<u>Year</u>	<u>Uses</u>	
2006	e BABERAdnenne	
2000	BABER Adrienne	
	MCDANIEL Archie	
1975	Castaldi Jas	
1969	HIGGINS KENNETH L	
1964	HIGGINS K L	
1963	Higgins Kenneth L G	
1960	HIGGINS K L	
1957	HIGGINS K L	
	Higgins Kenneth	

4827 DAISY AVE

<u>Year</u>	<u>Uses</u>
2007	AJB CONSULTING
2000	XXXX
1995	Douglas Vern D

4832 DAISY AVE

<u>Year</u>	<u>Uses</u>
2006	SENSom
	CHHOEUNBunloeu

<u>Source</u>

Haines Company, Inc.
Haines
Pacific Telephone
Pacific Telephone
Pacific Telephone
Pacific Telephone
Pacific Telephone
Pacific Telephone
Los Angeles Directory Co.
R. L. Polk & Co.
Los Angeles Directory Co.
Los Angeles Directory Co.

<u>Source</u>

Haines Company, Inc. Haines Haines Pacific Telephone Pacific Telephone Pacific Telephone Pacific Telephone Pacific Telephone Pacific Telephone Pacific Telephone

<u>Source</u>

Cole Information Services Haines Pacific Bell

<u>Source</u>

Haines Company, Inc. Haines Company, Inc.

<u>Year</u>	<u>Uses</u>	<u>Source</u>
2000	SEN Som	Haines
	CHHOEUN Bunloeu	Haines
1985	ROSE RICHARD J & LOU M	Pacific Bell
1980	Rose Richard J & Lou M	Pacific Telepho
1975	Rose R J	Pacific Telepho
1969	SIPES ANITA	Pacific Telepho
1964	HUNTER WARDIN A	Pacific Telepho
1963	Hunter Wardin g	Pacific Telepho
1960	HUNTER WARDIN A	Pacific Telepho
1957	Smith Coe F	Pacific Telepho
	HUNTER WARDIN A	Pacific Telepho
1952	Dawd Iverson	Los Angeles D
1950	DAVENPORT LILLILAN R	Pacific Telepho
1948	Davenport L L	Los Angeles D
1944	ALanphere G B	R. L. Polk & Co
1939	AWilliams H C	Los Angeles D
1935	Hodges Martha Mrs	Los Angeles D

4833 DAISY AVE

<u>Year</u>	<u>Uses</u>	<u>Source</u>
1957	RYAN RAYMOND F	Pacific Telephone
	Ryan Raymond F	Pacific Telephone
1952	Baxter L J	Los Angeles Directory Co.
	Kliss Bertha J	Los Angeles Directory Co.
1948	Mc Coy R	Los Angeles Directory Co.
	Gautt C F	Los Angeles Directory Co.
1944	APostnn R L	R. L. Polk & Co.
1939	ACooke J A	Los Angeles Directory Co.

4834 DAISY AVE

<u>Year</u>	<u>Uses</u>
2006	o CHHANTRAVuan
2000	CHHANTRA Vong
1991	Rose Richard J
1985	TRIMBLE LEE ROY
1980	Elliott E A
1975	Weaver Harold
1969	LEOBETTER CAROL

none none none none none none none hone Directory Co. hone Directory Co. Co. Directory Co. Directory Co.

_

<u>Source</u>

Haines Company, Inc. Haines Pacific Bell Pacific Bell Pacific Telephone Pacific Telephone Pacific Telephone

4836 DAISY AVE

<u>Year</u>	<u>Uses</u>	<u>Source</u>
2006	OUNPhirom	Haines Company, Inc.
	SAM Simonn	Haines Company, Inc.
2000	HARRINGTON Jack	Haines
1995	Harrington Jack	Pacific Bell
1991	Harrington Jack	Pacific Bell
1975	Connell Walter C	Pacific Telephone
1969	CONNELL WALTER C	Pacific Telephone
1963	Compton Robt A	Pacific Telephone
1960	BICKLEY M	Pacific Telephone
1957	BICKLEY M	Pacific Telephone
	Bickley Marvin	Pacific Telephone
1952	Cheeseman J RH	Los Angeles Directory Co
1950	CARLSON NORMAN C	Pacific Telephone
1948	Glenn K W	Los Angeles Directory Co
1944	AWallae J R	R. L. Polk & Co.
1939	Wicker O K	Los Angeles Directory Co
1935	mith GN o	Los Angeles Directory Co

4837 DAISY AVE

<u>Year</u>	<u>Uses</u>	<u>Source</u>
2006	HILL Claude	Haines C
2000	OSICK Wayne	Haines
1995	OSick Wayne	Pacific Be
1985	JLMENEZ ED	Pacific Be
1975	Glover Frank Jr	Pacific Te
1969	GLOVER FRANK JR	Pacific Te
1964	GLOVER FRANK JR	Pacific Te
1963	Glover Frank jr 3 G	Pacific Te
1960	GLOVER FRANK JR	Pacific Te
1957	GLOVER FRANK JR-GARFID3-0160	Pacific Te

4838 DAISY AVE

<u>Year</u>	<u>Uses</u>
2006	o OUNPhirom
2000	WILLIAMS Javon
1995	Mason Robt

Co. Co. Co. Co.

Company, Inc. Bell Bell Telephone Telephone Telephone Telephone Telephone Telephone

<u>Source</u>

Haines Company, Inc. Haines Pacific Bell

4842 DAISY AVE

<u>Year</u>	<u>Uses</u>	<u>Source</u>
1980	Ash Janice E	Pacific Telephone
1975	Ash Janice E	Pacific Telephone
1969	ASH JOHN	Pacific Telephone
1964	RAAE NIELSEN LEANDER	Pacific Telephone
1963	Benedict Donald L	Pacific Telephone
1957	Stout Robt R 0 ga	Pacific Telephone
	STOUT IROBT R	Pacific Telephone
1952	Stout R R	Los Angeles Directory Co
1950	STOUT ROBT R	Pacific Telephone
1948	Stout R R	Los Angeles Directory Co
1944	Adda way A E	R. L. Polk & Co.
1939	Addaway A E	Los Angeles Directory Co
1935	Ad away A F o	Los Angeles Directory Co

4847 DAISY AVE

<u>Year</u>	<u>Uses</u>	<u>Source</u>
2006	o HORWm	Haines Company, Inc.
2000	LOPEZ Xiomara	Haines
	GUZMAN Mima	Haines
1995	Small Larry Joe	Pacific Bell

4849 DAISY AVE

<u>Year</u>	<u>Uses</u>
2006	No Current Listing
2000	XXXX

4851 DAISY AVE

<u>Year</u>	<u>Uses</u>
2006	GREENE Michael
2000	GALINDO Irma
1975	Mills Clyde A
1969	JONES HOWARD
1964	DAVIS T N
1963	Bagwell Eva E Mrs G
1960	DAVIS T N
1957	Bagwell Eva E
	DAVISN
1952	Bagwill EHE

ю. ю. o. ю.

Source

Haines Company, Inc. Haines

Source

Haines Company, Inc. Haines Pacific Telephone Los Angeles Directory Co.

<u>Year</u>	<u>Uses</u>
1950	DAVIS T N R
1948	Bagwell B E Mrs
	Davis T N
4854 DA	ISY AVE
<u>Year</u>	<u>Uses</u>
2006	CHAPKung
2000	CHAP Kung
1995	Miller Jacquelyn
1985	CHAP KUNG
1980	Farmerie C
	FARMERS INSURANCE GROUP Agents
1969	MASSIE ROBT
1963	Hilde Phillip W 3 G
1960	WOODHEAD RALPH A
1957	Bankhead Clarence L
	BANKIEAD CLARENCE L
1952	Bankhead C L
1950	BANKHEAD CLARENCE L

<u>Source</u>

Pacific Telephone Los Angeles Directory Co. Los Angeles Directory Co.

Source

Haines Company, Inc. Haines Pacific Bell Pacific Telephone Los Angeles Directory Co.

4861 DAISY AVE

YearUses1939&Bagwill SRR

4864 DAISY AVE

<u>Year</u>	<u>Uses</u>
2006	GUEVARA Alfredo
	MONTON L
2000	GUEVARA Alfredo
1995	Cayas Eulogio
	Guevara Alfredo B Jr
1991	Guevara Alfredo A
	Guevara Alfredo B Jr
1985	GFUEVARAA REIO A
	(GUEWARAAFREDOBJ
1980	Guevara Alfredo
	Guevara Alfredo
1975	Force Wm S
	Prince M Gale

<u>Source</u>

Los Angeles Directory Co.

<u>Source</u>

Haines Company, Inc. Haines Company, Inc. Haines Pacific Bell Pacific Bell Pacific Bell Pacific Bell Pacific Bell Pacific Bell Pacific Telephone Pacific Telephone Pacific Telephone

<u>Year</u>	<u>Uses</u>
1969	FORCE WM S
	K HOLT ROBT D
1964	FORCE WM S
1963	Force Wm S G
1960	FORCE WM S
1957	Force Wm S ga
	FORCE WMS
1952	Force W S
1948	Force W S

4865 DAISY AVE

<u>Year</u>	<u>Uses</u>
2006	AGUILERARuben
2000	AGUILERA Rosalva
1980	Rankin H T Jr
1975	Rankin H T Jr
1969	RANKIN HOWARD T JR
1964	RANKIN H T JR LONG BEACH
1963	Rankin IHoward T jr H G
1960	RANKIN H T JR
1957	RANKIN H TJR
	Rankin Howard T jr
1952	Rankin H T
1950	RANKIN H T JR R
1948	Rankin H T

4866 DAISY AVE

<u>Year</u>	<u>Uses</u>
2006	a SANGRIA Virgil
2000	SANGIRA Virgil
1991	Leon Carlos
1980	Marshall Bill & Betty
1969	NOLAN ARNOLD W
1964	HANSON MILDRED M MRS
1963	Hanson Mildred M Mrs H G
1960	HANSON MILDRED M MRS
1957	Hanson Mildred M Mrs
	HANSON MILDRED M MRS
1952	Beausoleil L N

<u>Source</u>

Pacific Telephone Los Angeles Directory Co. Los Angeles Directory Co.

<u>Source</u>

Haines Company, Inc. Haines Pacific Telephone Los Angeles Directory Co. Pacific Telephone Los Angeles Directory Co.

Source

Haines Company, Inc. Haines Pacific Bell Pacific Telephone Los Angeles Directory Co.

<u>Year</u><u>Uses</u>

1950	MILLER J B
1948	Miller J B
1944	AMontgomery F XJ
1939	Kesser A W
1935	e Qsar Q A W

4869 DAISY AVE

<u>Year</u>	<u>Uses</u>
2006	No Current Listing
2000	BEALL Thos L
1995	Beall Thos L
1991	Beall Thos L
1985	BEALLTHOSL
1980	Beall Thos L
1975	Beall Thos L
1969	BEALL THOS L
1964	BEALL THOS L
1963	Beall Tios L G
1960	BEALL THOS L
1957	Beall Thos L 0 ga
	BEALL THOS L
1952	Beall T L
1948	Lynch J E

4876 DAISY AVE

<u>Year</u>	<u>Uses</u>
2000	VARGAS Yamilett
1980	Gonzales Theresa
1969	OLSEN JEAN E
1964	ANFENSON OMER B
1963	Lcnhart David T 3 G
1960	LENHART D T
1957	Lenhart David T O ga
	LENLARL DT
1952	Lenhart DT T
1950	LENHART D T
1948	Lenhart D T
1944	Mconcll J P
1939	Conrad B W

<u>Source</u>

Pacific Telephone Los Angeles Directory Co. R. L. Polk & Co. Los Angeles Directory Co. Los Angeles Directory Co.

Source

Haines Company, Inc. Haines Pacific Bell Pacific Bell Pacific Telephone Dacific Telephone Pacific Telephone Cos Angeles Directory Co.

Source

Haines Pacific Telephone Pacific Telephone Pacific Telephone Pacific Telephone Pacific Telephone Pacific Telephone Los Angeles Directory Co. Pacific Telephone Los Angeles Directory Co. R. L. Polk & Co. Los Angeles Directory Co.

<u>Year</u>	<u>Uses</u>
1935	Conrad Rt W to

Source

Los Angeles Directory Co.

4877	DAISY	AVE

<u>Year</u>	<u>Uses</u>	<u>Source</u>
2006	DUNCANZondra	Haines Company, Inc.
	GONZALESAnn	Haines Company, Inc.
2000	DUNCAN Zondra	Haines
	GONZALES Anna	Haines
1995	Gonzales Anna	Pacific Bell
1991	Gonzales Anna	Pacific Bell
1985	GONZALES RENO	Pacific Bell
1980	Gonzales Reno	Pacific Telephone
1969	RASE RAYMOND A	Pacific Telephone
1964	RABE RAYMOND A LT CDR USN RET	Pacific Telephone
1963	Rabe Raymond A G	Pacific Telephone
1960	RABE RAYMOND A LTCDR USN RET	Pacific Telephone
1957	Hunter Glen D ga	Pacific Telephone
1952	Vacant	Los Angeles Directory Co.
1950	GUESS M R	Pacific Telephone
1948	Nobbs R C	Los Angeles Directory Co.

GULF AVE

4818 GULF AVE

<u>Year</u>	<u>Uses</u>	<u>Source</u>
2006	No Current Listing	Haines Company, Inc.
2000	XXXX	Haines
	X 48TH W	Haines
1980	Krzinowck Edw	Pacific Telephone
	Krzystof John	Pacific Telephone
1975	Krzinowck Edw	Pacific Telephone

4820 GULF AVE

<u>Year</u>	<u>Uses</u>
1980	Banhart Thos L
1975	Banhart Thos L

4824 GULF AVE

<u>Year</u>	<u>Uses</u>
2006	No Current Listing

Pacific Telephone Pacific Telephone

<u>Source</u>

Source Haines Company, Inc.

<u>Year</u>	<u>Uses</u>
2000	BRYSON Chester H
1975	Madore D
4825 GUL	F AVE
<u>Year</u>	<u>Uses</u>
2006	BRANNON Geneva
2000	BRANNON Geneva
1985	SARVERJD
4831 GUL	F AVE
<u>Year</u>	<u>Uses</u>
2006	No Current Listing
2000	XXXX
4835 GUL	F AVE
<u>Year</u>	<u>Uses</u>
1975	Ruiz M
4839 GUL	F AVE
<u>Year</u>	<u>Uses</u>
<u>rear</u>	0363
2006	CHRISTOPHER F
2006	CHRISTOPHER F
2006 2000	CHRISTOPHER F CHRISTOPHER F
2006 2000 1995	CHRISTOPHER F CHRISTOPHER F Christopher F
2006 2000 1995 1991	CHRISTOPHER F CHRISTOPHER F Christopher F Christopher F
2006 2000 1995 1991 1985	CHRISTOPHER F CHRISTOPHER F Christopher F Christopher F CHRISTOPHER F
2006 2000 1995 1991 1985 1980	CHRISTOPHER F CHRISTOPHER F Christopher F Christopher F CHRISTOPHER F Christopher F Graybehill Wm E
2006 2000 1995 1991 1985 1980 1975	CHRISTOPHER F CHRISTOPHER F Christopher F Christopher F CHRISTOPHER F Christopher F Graybehill Wm E
2006 2000 1995 1991 1985 1980 1975 4841 GUL	CHRISTOPHER F CHRISTOPHER F Christopher F Christopher F CHRISTOPHER F Christopher F Graybehill Wm E F AVE
2006 2000 1995 1991 1985 1980 1975 4841 GUL <u>Year</u>	CHRISTOPHER F CHRISTOPHER F Christopher F CHRISTOPHER F CHRISTOPHER F Graybehill Wm E F AVE Uses
2006 2000 1995 1991 1985 1980 1975 4841 GUL <u>Year</u> 1985	CHRISTOPHER F CHRISTOPHER F Christopher F Christopher F CHRISTOPHER F Christopher F Graybehill Wm E F AVE <u>Uses</u> STORICK DAVID A Marler Wm J
2006 2000 1995 1991 1985 1980 1975 4841 GUL <u>Year</u> 1985 1975	CHRISTOPHER F CHRISTOPHER F Christopher F Christopher F CHRISTOPHER F Christopher F Graybehill Wm E F AVE <u>Uses</u> STORICK DAVID A Marler Wm J
2006 2000 1995 1991 1985 1980 1975 4841 GUL <u>Year</u> 1985 1975 4847 GUL	CHRISTOPHER F CHRISTOPHER F Christopher F Christopher F CHRISTOPHER F Christopher F Graybehill Wm E F AVE Uses STORICK DAVID A Marler Wm J F AVE
2006 2000 1995 1991 1985 1980 1975 4841 GUL <u>Year</u> 1985 1975 4847 GUL <u>Year</u>	CHRISTOPHER F CHRISTOPHER F Christopher F Christopher F CHRISTOPHER F Christopher F Graybehill Wm E F AVE <u>Uses</u> STORICK DAVID A Marler Wm J F AVE <u>Uses</u>
2006 2000 1995 1991 1985 1980 1975 4841 GUL <u>Year</u> 1985 1975 4847 GUL <u>Year</u> 2000	CHRISTOPHER F CHRISTOPHER F Christopher F Christopher F CHRISTOPHER F Christopher F Graybehill Wm E F AVE Uses STORICK DAVID A Marler Wm J F AVE Uses XXXX

Source Haines Pacific Telephone Source Haines Company, Inc. Haines Pacific Bell Source Haines Company, Inc. Haines Source Pacific Telephone Source Haines Company, Inc. Haines Pacific Bell Pacific Bell Pacific Bell Pacific Telephone Pacific Telephone Source Pacific Bell Pacific Telephone Source Haines

4851 GULF AVE

<u>Year</u>	<u>Uses</u>
2006	IRVIN Charles
2000	XXXX

4853 GULF AVE

<u>Year</u>	<u>Uses</u>
2006	o HURBANFred
2000	HURBAN Fred
1995	Hurban Fred
1985	KIENDER CHAS E
1980	Kiander Chas E

4861 GULF AVE

<u>Year</u>	<u>Uses</u>
2012	PC SMARTER
2007	PC SMARTER
2006	No Current Listing
2000	VIESTRA Robert
1991	Haning Bill

4865 GULF AVE

<u>Year</u>	<u>Uses</u>
2006	JOHNSONGary
2000	XXXX

OREGON AVE

4733 OREGON AVE

<u>Year</u>	<u>Uses</u>
1980	MATTHEWS WALTER T R

4824 OREGON AVE

<u>Year</u>	<u>Uses</u>
2006	a SALAZAR Armnnando
2000	SALAZAR Armando
1980	Griffith David & Mary
1969	VACANT
1963	Wildermuth Jack E

<u>Source</u>

Haines Company, Inc. Haines

Source

Haines Company, Inc. Haines Pacific Bell Pacific Bell Pacific Telephone

Source

Cole Information Services Cole Information Services Haines Company, Inc. Haines Pacific Bell

Source

Haines Company, Inc. Haines

<u>Source</u> Pacific Telephone

<u>Source</u>

Haines Company, Inc. Haines Pacific Telephone Pacific Telephone Pacific Telephone

4825 OREGON AVE

<u>Year</u>	<u>Uses</u>	Source
1975	Crawford David	Pacific
4826 OREGON AVE		

<u>Year</u>	<u>Uses</u>	<u>Source</u>
1991	Hrdlicka Joe & Lisa	Pacific Bell
1985	ALDRIDGE SANDRA	Pacific Bell
1980	Brooker Larry Scott	Pacific Teleph
1975	Murphy Robt	Pacific Teleph
1969	ENO WM E	Pacific Teleph
1963	Cole Chas E	Pacific Teleph

4831 OREGON AVE

<u>Year</u>	<u>Uses</u>	<u>Source</u>
2006	No Current Listing	Haines
2000	XXXX	Haines
1975	Smith Lloyd M	Pacific

4832 OREGON AVE

<u>Year</u>	<u>Uses</u>	<u>Source</u>
2006	CASTANEDARafaela	Haines Company, Inc.
2000	PUTMAN Gary	Haines
1985	RAINS JANET G	Pacific Bell
1980	Corona Martha	Pacific Telephone
1969	NO RETURN	Pacific Telephone
1963	Krohn Raymond D	Pacific Telephone

4834 OREGON AVE

<u>Year</u>	<u>Uses</u>
2006	No Current Listing
2000	XXXX
1995	Ray Dorothy
1991	Travis Chris
	Travis Jerry
1985	CORONA DESIREE
1969	COX ANNA L MRS
1963	Moore Geo M

<u>ce</u>

c Telephone

hone ohone bhone ohone

_ <u>:e</u>

Company, Inc. Telephone

<u>Source</u>

Haines Company, Inc. Haines Pacific Bell Pacific Bell Pacific Bell Pacific Bell Pacific Telephone Pacific Telephone

4835 OREGON AVE

<u>Year</u>	<u>Uses</u>	Source
2006	No Current Listing	Haines Company, Inc.
2000	BREEDLOVE Wm M	Haines
1995	Breedlove Wm M	Pacific Bell
1991	Breedlove Wm M	Pacific Bell
1985	BREEDLOVE WNM	Pacific Bell
1980	Breedlove Wm M	Pacific Telephone
1975	Breedlove Wm M	Pacific Telephone

4836 OREGON AVE

<u>Year</u>	<u>Uses</u>
2006	CRUZCarmen
	GARCIAJose
2000	PUTMAN Gary
1991	Doyle Jan & P
1980	Apodaca John A
1975	Walker Duane
1969	VACANT
1963	OToole Larry

4838 OREGON AVE

<u>Year</u>	<u>Uses</u>	<u>Source</u>
2006	GARCIAMana	Haines Company, Inc.
	Esperanza	Haines Company, Inc.
2000	XXXX	Haines
1995	Smotherman Dion	Pacific Bell
1991	Smotherman Jos & D	Pacific Bell
1969	TONGATE DOUGLAS R	Pacific Telephone
1963	Bergandahl Allan	Pacific Telephone

4839 OREGON AVE

<u>Year</u>	<u>Uses</u>
2006	TENEBRO Porfeno
2000	XXXX
1985	ALDRICH WM & BONNIE A
1980	Aldrich Wm & Bonnie A
1975	Aldrich W G

<u>Source</u>

Haines Company, Inc. Haines Company, Inc. Haines Pacific Bell Pacific Telephone Pacific Telephone Pacific Telephone Pacific Telephone

<u>Source</u>

Haines Company, Inc. Haines Pacific Bell Pacific Telephone Pacific Telephone

4841 OREGON AVE

<u>Year</u>	<u>Uses</u>	<u>Sourc</u>
2006	BARBOSA Maria	Haines
1985	BIPEPER JAS	Pacific
1980	Close Jack	Pacific
1975	Free Chas H	Pacific

4842 OREGON AVE

<u>Year</u>	<u>Uses</u>
2006	SCHEDNECK
	Theodore
2000	SCHEDNECK Theodore 00 e
1991	Hughes David
1985	BETHUNE MARIA
1969	HANSON DOUGLAS
1963	Prendergart Robt L

4844 OREGON AVE

<u>Year</u>	<u>Uses</u>
2006	No Current Listing
2000	XXXX
	X 48TH W
1995	Cotanda Lionel
1985	MUNOZ OLEGARIO
1969	FORMBY DON
1963	Jones Mark

4847 OREGON AVE

<u>Year</u>	<u>Uses</u>
1969	PHIPPS DEAN M a

4851 OREGON AVE

<u>Year</u>	<u>Uses</u>
2006	No Current Listing
2000	XXXX
1995	England M J
1991	England M J
1985	ENGLAND M4
1980	England M J

се

es Company, Inc. ic Bell ic Telephone ic Telephone

Source

Haines Company, Inc. Haines Company, Inc. Haines Pacific Bell Pacific Bell Pacific Telephone Pacific Telephone

Source

Haines Company, Inc. Haines Haines Pacific Bell Pacific Bell Pacific Telephone Pacific Telephone

<u>Source</u>

Pacific Telephone

Source

Haines Company, Inc. Haines Pacific Bell Pacific Bell Pacific Bell Pacific Telephone

4853 OREGON AVE

<u>Year</u>	<u>Uses</u>
2006	KENNEDYL
2000	KENNEDY L 56240 7 T
1995	Kennedy L
1991	Kennedy L
1985	KENNEDY I
1975	Morgan Dallas L
1969	ADANITSCH HENRY

4854 OREGON AVE

<u>Year</u>	<u>Uses</u>
2006	LOPEZ Gabriel
	ZUBIETA Eduardo
2000	LOPEZ Gabriel
1969	VACANT
1963	Russell Munice

4856 OREGON AVE

<u>Year</u>	<u>Uses</u>
1985	LOOCHKARTT IVAN
1969	WESTBY RAY W
1963	Westby Ray W

4857 OREGON AVE

<u>Year</u>	<u>Uses</u>
2006	No Current Listing
2000	XXXX
1969	AYERS LOUIS A

4861 OREGON AVE

<u>Year</u>	<u>Uses</u>
2006	No Current Listing
2000	XXXX
1969	BLAYNEY R D

4864 OREGON AVE

<u>Year</u>	<u>Uses</u>
2006	GRIFFIN Jerald
2000	BRASWELL Sarah 00 i
1995	Paredes Rodel

<u>Source</u>

Haines Company, Inc. Haines Pacific Bell Pacific Bell Pacific Bell Pacific Telephone Pacific Telephone

<u>Source</u>

Haines Company, Inc. Haines Company, Inc. Haines Pacific Telephone Pacific Telephone

Source

Pacific Bell Pacific Telephone Pacific Telephone

<u>Source</u>

Haines Company, Inc. Haines Pacific Telephone

<u>Source</u>

Haines Company, Inc. Haines Pacific Telephone

<u>Source</u>

Haines Company, Inc. Haines Pacific Bell

<u>Year</u>	<u>Uses</u>
1969	VACANT
1963	Quisling David L

4865 OREGON AVE

<u>Year</u>	<u>Uses</u>
2006	DOUGLAS Raymond J
2000	DOUGLAS Raymond J
1995	Douglas Raymond J
1991	Frame Les
	Douglas Raymond J
1985	DOUGLAS RAYMOND J
1980	Douglas Raymond J
1975	Douglas Raymond J
1969	ADKINS ALF G

4866 OREGON AVE

<u>Year</u>	<u>Uses</u>
2006	No Current Listing
2000	XXXX
1969	BAKER SHELBY J
1963	Budwell Barbara Mrs

4868 OREGON AVE

<u>Year</u>	<u>Uses</u>
2006	PONCE Martha
2000	PONCE Jesus
1980	Nelson Fred
1969	BARNES GEO
1963	Rubin Bill

4870 OREGON AVE

<u>Year</u>	<u>Uses</u>
2006	PONCEJesus
2000	XXXX
1975	Plante Debbie
1969	KRONGAARD KENNETH A
1963	Stady Wm C

<u>Source</u>

Pacific Telephone Pacific Telephone

<u>Source</u>

Haines Company, Inc. Haines Pacific Bell Pacific Bell Pacific Bell Pacific Bell Pacific Telephone Pacific Telephone Pacific Telephone

<u>Source</u>

Haines Company, Inc. Haines Pacific Telephone Pacific Telephone

Source

Haines Company, Inc. Haines Pacific Telephone Pacific Telephone Pacific Telephone

<u>Source</u>

Haines Company, Inc. Haines Pacific Telephone Pacific Telephone Pacific Telephone

4871 OREGON AVE

<u>Year</u>	<u>Uses</u>	<u>Source</u>
2000	XXXX	Haines
1991	Holmes L	Pacific Bell
1985	HLKNESL	Pacific Bell
1969	COFFEE BARBARA M	Pacific Telephone

4875 OREGON AVE

<u>Year</u>	<u>Uses</u>
2006	No Current Listing
2000	XXXX
1975	Taus A

4876 OREGON AVE

<u>Year</u>	<u>Uses</u>	<u>Source</u>
2006	a SEARING Scoll	Haines Company, Ind
2000	SEARING Scott	Haines
1969	VACANT	Pacific Telephone
1963	Jenne Fredk E	Pacific Telephone

4878 OREGON AVE

<u>Year</u>	<u>Uses</u>
1969	WHEELER GARY
1963	Debernardi Robt E

4879 OREGON AVE

<u>Year</u>	<u>Uses</u>
2006	No Current Listing
2000	XXXX
1975	Mills Mack E

OREGON ST

4805 OREGON ST

<u>Year</u> <u>Uses</u> 1964 REXFORD RALPH N LONG BEACH

4832 OREGON ST

<u>Year</u>	<u>Uses</u>	
1964	KROHN RAYMOND D	LONG BEACH

<u>Source</u>

Haines Company, Inc. Haines Pacific Telephone

nc.

<u>Source</u>

Pacific Telephone Pacific Telephone

Source

Haines Company, Inc. Haines Pacific Telephone

<u>Source</u> Pacific Telephone

<u>Source</u> Pacific Telephone

<u>Source</u>

<u>Source</u>

<u>Source</u>

Pacific Telephone

Pacific Telephone

Pacific Telephone

4834 OREGON ST		
<u>Year</u>	<u>Uses</u>	
1964	CHALFANT MARIAN LONG BEACH	
4838 ORE	GON ST	
<u>Year</u>	<u>Uses</u>	
1964	SCHWARTZ JERME B	
4842 ORE	GON ST	
<u>Year</u>	<u>Uses</u>	
1964	HERMANNS JOHN J	
4844 OREGON ST		
<u>Year</u>	<u>Uses</u>	
1964	ZELLER HERMAN L LT	
4866 OREGON ST		
<u>Year</u>	<u>Uses</u>	
1964	MERITT JACK D	
4870 ORE	GON ST	
<u>Year</u>	<u>Uses</u>	
1964	ROLLINS JACK E LONG BEACH	
4876 OREGON ST		
<u>Year</u>	<u>Uses</u>	
1964	JENNE FREDRICK B	
4878 OREGON ST		
<u>Year</u>	<u>Uses</u>	
1964	JONES WALTER L	
PACIFIC AVE		
4600 PACIFIC AVE		
<u>Year</u>	<u>Uses</u>	
2006	CHAVEZManuel	

2000

1980

1969

TANIS David

Davenport Harry T

CHRISTOPHER PAUL

<u>Source</u> Pacific Telephone	
<u>Source</u> Pacific Telephone	
<u>Source</u> Pacific Telephone	
<u>Source</u> Pacific Telephone	
Source	
Pacific Telephone	
Source Haines Company, Inc. Haines	

Haines Pacific Telephone Pacific Telephone

4602 PACIFIC AVE

<u>Year</u>	<u>Uses</u>
2006	o LUCEROEmmanuel

4610 PACIFIC AVE

<u>Year</u>	<u>Uses</u>
2006	TANIS David
2000	TANIS David

4700 PACIFIC AVE

<u>Year</u>	<u>Uses</u>	Source
1963	Vacant	Pacific Telephone
1952	Cole R E Mrs H	Los Angeles Directory Co.
1948	Cole Ruth Mrs	Los Angeles Directory Co.

4703 PACIFIC AVE

<u>Year</u>	<u>Uses</u>
1957	Coryat Aneopy L

4745 PACIFIC AVE

<u>Year</u>	<u>Uses</u>
2006	HENRY Cados 00 i D
2000	SHEA Bonnisara
1975	Marston Chas
1969	MARSTON CHARLES
1963	Anfenson Omier B

4751 PACIFIC AVE

<u>Year</u>	<u>Uses</u>
2006	ACAYANPio
	DOI RODEO John
2000	ACAYAN Pio
1969	HAYES JACK
1963	Rose James A G
1957	SI Rose Jas A 4 A
1952	Rose J A H

4760 PACIFIC AVE

<u>Year</u>	<u>Uses</u>
2007	GUSTAVO LARA POOL SERVICE
2006	LARAGustavo

<u>Source</u> Haines Company, Inc.

Source Haines Company, Inc. Haines

~

Source

Pacific Telephone

Source

Haines Company, Inc. Haines Pacific Telephone Pacific Telephone Pacific Telephone

Source

Haines Company, Inc. Haines Company, Inc. Haines Pacific Telephone Pacific Telephone Pacific Telephone Los Angeles Directory Co.

Source

Cole Information Services Haines Company, Inc.

<u>Year</u>	<u>Uses</u>
2000	LARA Gustavo
1985	PREMUS PAUL
1980	Dean Wm A
	DEAN WITTER REYNOLDS INC brkrs
1975	Dean Wm A
1969	DEAN WM A
1963	Dean Wm A G
1952	Dean i V A H
1948	Dean W A

4765 PACIFIC AVE

<u>Year</u>	<u>Uses</u>
2006	MANGUBAT Ray
	DOUGHTY David
2000	DOUGHTY David
1991	Doughty David
1985	SENTER MARY
1980	Senter Mary
1975	Senter Fred
1969	SENTER FREDK

4766 PACIFIC AVE

<u>Year</u>	<u>Uses</u>
2006	PANIAGUAAura
2000	PANIAGUA Aura
1980	Clements Gary
1975	Day Judy
1969	MILLER EMERY u
1963	Vacant
1952	Tadroe K P H
1948	Tadroe Kenneth

4770 PACIFIC AVE

<u>Year</u>	<u>Uses</u>
1969	NO RETURN

4773 PACIFIC AVE

<u>Year</u>	<u>Uses</u>
2006	VILLICANA Rober
2000	HOCKETT Barbara

<u>Source</u>

Haines Pacific Bell Pacific Telephone Pacific Telephone Pacific Telephone Pacific Telephone Pacific Telephone Los Angeles Directory Co. Los Angeles Directory Co.

<u>Source</u>

Haines Company, Inc. Haines Company, Inc. Haines Pacific Bell Pacific Bell Pacific Telephone Pacific Telephone Pacific Telephone

Source

Haines Company, Inc. Haines Pacific Telephone Pacific Telephone Pacific Telephone Pacific Telephone Los Angeles Directory Co. Los Angeles Directory Co.

<u>Source</u>

Pacific Telephone

<u>Source</u>

Haines Company, Inc. Haines

<u>Year</u>	<u>Uses</u>
1980	Hockett Wm
1975	Hay Richard L
1969	HAY R L
1963	Fraser Wm M
1957	Whlfttlilforc K1
	4774 Jon es Tr 4 n
	Aa N1
1952	Earhart G H H
1948	Barhart Glenn

4774 PACIFIC AVE

<u>Year</u>	<u>Uses</u>
2006	STARKEY Ronald
	Bus TILLOS Leovgilda
2000	STARKEY Ronald
1985	WARD BRADLEY
1980	Hendrickson Brad
1969	MAXMILLIAN EDW
1963	Borts Donnld G
1952	Jones Truman H
1948	Mohler P
1944	Thompson Vernon

4776 PACIFIC AVE

<u>Year</u>	<u>Uses</u>
2007	BLUE GLASSES PRODUCTIONS
2006	No Current Listing
2000	XXXX
1980	Ewan J D
1975	Charlesworth Susan A
1969	WEISER JOHN
1963	Mason B W G

4781 PACIFIC AVE

<u>Year</u>	<u>Uses</u>
1957	:e Nolaser V isicent V

4783 PACIFIC AVE

<u>Year</u>	<u>Uses</u>
2012	MOBILINIX TOWING

<u>Source</u>

Pacific Telephone Los Angeles Directory Co. Los Angeles Directory Co.

<u>Source</u>

Haines Company, Inc. Haines Company, Inc. Haines Pacific Bell Pacific Telephone Pacific Telephone Pacific Telephone Los Angeles Directory Co. Los Angeles Directory Co. R. L. Polk & Co.

<u>Source</u>

Cole Information Services Haines Company, Inc. Haines Pacific Telephone Pacific Telephone Pacific Telephone Pacific Telephone

<u>Source</u>

Pacific Telephone

<u>Source</u> Cole Information Services

<u>Year</u>	<u>Uses</u>
2006	ENRIQUEZ Juli O
2000	ENRIQUEZ Julio
1985	NICHOLSON CINDY
1980	Frizzell Jas
1975	Ormiston Allen A
1969	VACANT
1963	No Return
1952	Coryat A L H
1948	Coryat A L

4785 PACIFIC AVE

<u>Year</u>	<u>Uses</u>
2006	No Current Listing
2000	IRIBE Octavio
1985	THAMES LARRY & PEGGY
1980	Brown Howard
1975	Montoya Mushroom

4788 PACIFIC AVE

<u>Year</u>	<u>Uses</u>	<u>Source</u>
2006	NIXON Chnislopher	Haines Company, Inc.
2000	NIXON Christopher	Haines
1991	Ashton Mark & Joan	Pacific Bell
1980	Conriquez Leo	Pacific Telephone
	CONROCK CO	Pacific Telephone
1975	Desmond John B	Pacific Telephone
1969	NO RETURN	Pacific Telephone
1963	Nixon Ursula B Mrs G	Pacific Telephone

4790 PACIFIC AVE

<u>Year</u>	<u>Uses</u>	<u>Source</u>
2006	No Current Listing	Haines Company, Inc.
2000	XXXX	Haines
1985	CHRISTOPHER	Pacific Bell
	ITGAFANTHONY	Pacific Bell
1980	Nixon Mark	Pacific Telephone
	Nixon Anthony	Pacific Telephone
1975	Nixon Mark R	Pacific Telephone
1969	BRASSEN FRIEDA MRS	Pacific Telephone

Source

Haines Company, Inc. Haines Pacific Bell Pacific Telephone Pacific Telephone Pacific Telephone Pacific Telephone Los Angeles Directory Co. Los Angeles Directory Co.

<u>Source</u>

Haines Company, Inc. Haines Pacific Bell Pacific Telephone Pacific Telephone

_

c Bell	
c Telephone	

<u>Year</u><u>Uses</u>

1963	Ketterer Linda Mrs
1957	MCBe rw IIn ph R
1952	Vacant
1948	Тоу Н О
1944	Bird W H

4793 PACIFIC AVE

2006 ANGULOSergio2000 XXXX1969 HEAD ROBT D
1969 HEAD ROBT D
1963 Head Robt D
1957 Cra Yeni Jack C A
:147 9 Hea pbtl
1952 Taylor C E
1948 Houston Guy
1944 Houston Guy

4795 PACIFIC AVE

<u>Year</u>	<u>Uses</u>
2000	XXXX
	X 48TH W
1963	Brown Jones
1952	Crozier Fred
1948	Daniels C B
1944	Nelson A J
1939	Heaply A C

4800 PACIFIC AVE

<u>Year</u>	<u>Uses</u>
2000	COLLINS Melvin
1985	COLLNS MEL
1980	Collins Melvin
1975	Collins Melvin
1969	COLLINS MELVEN F
1963	Under Constn
1957	Vcant
1952	Wagner L C
1948	Cooper J M

<u>Source</u>

Pacific Telephone Pacific Telephone Los Angeles Directory Co. Los Angeles Directory Co. R. L. Polk & Co.

<u>Source</u>

Haines Company, Inc. Haines Pacific Telephone Pacific Telephone Pacific Telephone Pacific Telephone Los Angeles Directory Co. Los Angeles Directory Co. R. L. Polk & Co.

Source

Haines Haines Pacific Telephone Los Angeles Directory Co. Los Angeles Directory Co. R. L. Polk & Co. Los Angeles Directory Co.

<u>Source</u>

Haines Pacific Bell Pacific Telephone Pacific Telephone Pacific Telephone Pacific Telephone Pacific Telephone Los Angeles Directory Co. Los Angeles Directory Co.

<u>Year</u>	<u>Uses</u>
1944	ACooper J M
1939	Whitson M B Mrs
1935	H 00 Maxcy E T

4801 PACIFIC AVE

<u>Year</u>	<u>Uses</u>
2007	PABLO SALAZAR
2006	SALAZAR Pablo
	LOZOYALeonor
2000	HARVEY Lynell
	BIYIKLI Suleyman
1991	Ramirez S
	Hazlett Scott
	Gursul Ismet
	Biyikli Suleyman
1975	North Ronald W
1969	KING WARREN A
1963	King Warren A
1957	Brainton Fred J
	GA 3 f
1952	Newman V E 20 4 G
1948	A 1 Thompson W V
1944	Thompson MW V
1939	Thompson W V

4810 PACIFIC AVE

<u>Year</u>	<u>Uses</u>
2006	No Current Listing
2000	COLLINS Melvin
	HEMINGER John W
1991	Heminger John W
1969	VACANT
1963	Collins Melvin F G
	Collins Melvin Ins G
1957	Collins Melvin Ins ga
	Collins Melvin F ga
1952	Collins M F H
1948	ACo Illins M F
1944	Vacant

<u>Source</u>

R. L. Polk & Co.Los Angeles Directory Co.Los Angeles Directory Co.

Source

Cole Information Services Haines Company, Inc. Haines Company, Inc. Haines Haines Pacific Bell Pacific Bell Pacific Bell Pacific Bell Pacific Telephone Pacific Telephone Pacific Telephone Pacific Telephone Pacific Telephone Los Angeles Directory Co. Los Angeles Directory Co. R. L. Polk & Co. Los Angeles Directory Co.

Source

Haines Company, Inc. Haines Haines Pacific Bell Pacific Telephone Pacific Telephone Pacific Telephone Pacific Telephone Pacific Telephone Los Angeles Directory Co. Los Angeles Directory Co. R. L. Polk & Co.

4812 PACIFIC AVE

<u>Year</u>	<u>Uses</u>	<u>Source</u>
2006	EIVERS Emma Flores	Haines Company, Inc.
	MARTINEZ	Haines Company, Inc.
2000	ACEVEZ Jose R	Haines
	EIVERS Emma Flores	Haines
1991	Eivers John	Pacific Bell
1985	EIVERS JOHN	Pacific Bell
1980	Eivers John	Pacific Telephone
1975	Richardson Jeanne	Pacific Telephone
1969	VACANT	Pacific Telephone
	NO RETURN	Pacific Telephone
1963	Landon Jess E G	Pacific Telephone
	1/2 No Return	Pacific Telephone
1957	Abbott Plumbing & Sewer Serv ga	Pacific Telephone
	Seslar Thos RQ	Pacific Telephone
1952	Seslar T R H	Los Angeles Directory Co.
1948	Hemphill L EBR	Los Angeles Directory Co.
1944	Vacant	R. L. Polk & Co.
1939	ANesbitt J H	Los Angeles Directory Co.
1935	Collins A P a	Los Angeles Directory Co.

4813 PACIFIC AVE

<u>Year</u>	<u>Uses</u>
2006	a IRVINERobert
2000	QUIROZ Francisco
1985	HUEBNER CARL
1980	Huebner Carl
1975	Huebner Carl
1969	PRESCOTT GEO F
1957	Stiene Howard L
1952	Price A C

4815 PACIFIC AVE

<u>Year</u>	<u>Uses</u>
2006	Michael
	HARRINGTON
2000	XXXX
1969	PARSLOW JOHN J
1963	Parslow John J G

<u>Source</u>

Haines Company, Inc. Haines Pacific Bell Pacific Telephone Pacific Telephone Pacific Telephone Pacific Telephone Los Angeles Directory Co.

<u>Source</u>

Haines Company, Inc. Haines Company, Inc. Haines Pacific Telephone Pacific Telephone

<u>Year</u>	<u>Uses</u>
1957	Gasper Edw C ga
1952	Laycock E H r

4821 PACIFIC AVE

<u>Year</u>	<u>Uses</u>
2006	HEANChanda
2000	CHAP Kung
1969	WHITSITT WALTER
1963	Rosser Leo G
1957	Sequine Alf E ga
1952	Sequine A E
1948	Seguine A E
1944	Segulne A E
1939	Segu Ine A E

4827 PACIFIC AVE

<u>Year</u>	<u>Uses</u>
2006	PATTERSON Cecil
2000	PATTERSON Cecil
1985	ALEXANDER ANDREW L11
1969	FINLEY RUSS
1963	Vacant

4828 PACIFIC AVE

<u>Year</u>	<u>Uses</u>
2007	WESTERN BUILDING MAINTENANCE
2006	CORONA John H
2000	VARGAS Luis Roberto
	CORONA John H
1991	Corona J H
1969	NEWMAN TED J
1963	Newman Ted J G
1957	Newman Ted J ga
1952	Newman T J

4829 PACIFIC AVE

<u>Year</u>	<u>Uses</u>
2000	SAMUELS Ruth
1985	PATTERSON CECIL
1975	Walkins Jack

Source

Pacific Telephone Los Angeles Directory Co.

Source

Haines Company, Inc. Haines Pacific Telephone Pacific Telephone Pacific Telephone Los Angeles Directory Co. Los Angeles Directory Co. R. L. Polk & Co. Los Angeles Directory Co.

Source

Haines Company, Inc. Haines Pacific Bell Pacific Telephone Pacific Telephone

Source

Cole Information Services Haines Company, Inc. Haines Haines Pacific Bell Pacific Telephone Pacific Telephone Pacific Telephone Los Angeles Directory Co.

Source

Haines Pacific Bell Pacific Telephone

<u>Year</u>	<u>Uses</u>
1969	PRIDDY MM E
1963	Rogulich Steve GA

4835 PACIFIC AVE

<u>Year</u>	<u>Uses</u>
2006	DAVISOnissa
2000	WADE Cynthia
1985	LE RACH J
1980	Le Rach J
1975	Le Rach Jennie
1963	Le Rach Jennie Mrs G GA
1957	Le Rach Jennie G
1952	La Rach J G Mrs
1948	AL e Rach E LR
1944	ALe Rach E EB
1939	Le Hach E L
1935	liangre!n Martha A a

4838 PACIFIC AVE

<u>Year</u>	<u>Uses</u>
2000	XXXX
1975	Billhimer Emerson
1969	NO RETURN
1963	Rogers Denver D G
1957	Shoen Olive Mrs
1952	Stubblofield T A H
1948	Stubblefield T A

4842 PACIFIC AVE

<u>Year</u>	<u>Uses</u>
2006	BROOKS Pryce
2000	BROOKS Pryce
	BROOKS Agnes
	ROJO Javier

4844 PACIFIC AVE

<u>Year</u>	<u>Uses</u>
2006	BROOKS Lorraine
2000	X ARBOR W
	BROOKS Lorraine

<u>Source</u>

Pacific Telephone Pacific Telephone

Source

Haines Company, Inc. Haines Pacific Bell Pacific Telephone Pacific Telephone Pacific Telephone Pacific Telephone Los Angeles Directory Co. Los Angeles Directory Co. Los Angeles Directory Co.

Source

Haines Pacific Telephone Pacific Telephone Pacific Telephone Pacific Telephone Los Angeles Directory Co. Los Angeles Directory Co.

<u>Source</u>

Haines Company, Inc. Haines Haines

<u>Source</u>

Haines Company, Inc. Haines Haines

4845 PACIFIC AVE

<u>Year</u>	<u>Uses</u>
1969	DODGIN OLIVER I
1963	Dodgin Oliver I G
1957	Dodgin Oliver I
1948	DodgIn I

4853 PACIFIC AVE

<u>Year</u>	<u>Uses</u>
2006	ANGULO Francisco
2000	PACIFIC AV 90805 CONT
	ANGULO Francisco
1985	IRWIN HOBIE
1980	Irwin A V
1975	Irwin A V
1969	IRWIN WM M
1963	Irwin Wm M GA

4854 PACIFIC AVE

V----

<u>Year</u>	<u>Uses</u>
2000	CLABORN Ray
1969	VACANT
1963	Halls Myron C
1957	Halls John ga
1952	Keating M H H
1948	t 4aieattmg I M H
1944	Keating M H
1939	AKeating M H

.....

4855 PACIFIC AVE

<u>Year</u>	<u>Uses</u>
2006	No Current Listing
2000	ANGULO Luis
1991	Irwin G S
1985	IRWIN G S
1980	Irwin Gary
1975	Irwin G S
1969	NO RETURN
1957	Irwin Wm M ga
1952	Irwin W M H

Source

Pacific Telephone Pacific Telephone Pacific Telephone Los Angeles Directory Co.

Source

Haines Company, Inc. Haines Haines Pacific Bell Pacific Telephone Pacific Telephone Pacific Telephone Pacific Telephone

Source

Haines Pacific Telephone Pacific Telephone Pacific Telephone Los Angeles Directory Co. Los Angeles Directory Co. R. L. Polk & Co. Los Angeles Directory Co.

Source

Haines Company, Inc. Haines Pacific Bell Pacific Bell Pacific Telephone Pacific Telephone Pacific Telephone Pacific Telephone Los Angeles Directory Co.

<u>Year</u><u>Uses</u>

1948 Lee W EB

4860 PACIFIC AVE

<u>Year</u>	<u>Uses</u>
2006	a HERNANDEZ Rene
2000	HERNANDEZ Rene
1980	Rakestraw Mary R
1975	Rakestraw Mary R
1969	RAVENSCROFT JAMES A
1963	Ravenscroft James A G
1952	Pierison V H H
1948	APierson V B
1944	Harris H W

4861 PACIFIC AVE

<u>Year</u>	<u>Uses</u>
2006	EARL Louis E
2000	EARL Louis E
1991	Ross Stephen
	Earl David
1985	EARL DAVID
1980	Earl David E
1975	Jarvis Ray J
1969	MORRIS JOHN D
1963	Morris Helen Mrs
1957	Frank Richd C ga
1952	Linn D L
1948	Linn D L
1944	SJardine A R Mrs
1939	Jardine A R Mrs
1935	11 Ja line A H Mrs a

4867 PACIFIC AVE

<u>Year</u>	<u>Uses</u>
2006	SADORRA Elvira
	VRIOSO Luis
2000	NGUYEN Be Thi
	VO Tuyen
1991	Nguyen Be Thi

<u>Source</u>

Los Angeles Directory Co.

<u>Source</u>

Haines Company, Inc. Haines Pacific Telephone Pacific Telephone Pacific Telephone Pacific Telephone Los Angeles Directory Co. Los Angeles Directory Co. R. L. Polk & Co.

<u>Source</u>

Haines Company, Inc. Haines Pacific Bell Pacific Bell Pacific Bell Pacific Telephone Pacific Telephone Pacific Telephone Pacific Telephone Pacific Telephone Los Angeles Directory Co. Los Angeles Directory Co. Los Angeles Directory Co.

<u>Source</u>

Haines	Company, Inc.
Haines	Company, Inc.
Haines	
Haines	
Pacific	Bell

<u>Year</u>	<u>Uses</u>
1985	OCONNME RICHARD T
1980	OConnell Richard T
1969	WATERS EARTLE R
1963	Waters Eartle R G
1957	Hite Arth P ga
1952	Rite A P H
1948	Hite A B
1944	Hide A
1939	Mc Quarrie G G
1935	Mc Qunrrio G C o

4868 PACIFIC AVE

<u>Year</u>	<u>Uses</u>
2006	MARTINEZ Oscar
2000	MARTINEZ Oscar
1991	Camble J
1985	CAMBLEJ
1980	Camble J
1975	Opsteegh John
1969	DUNBAR JAMES R
1963	Campbell Gordon T HE
1957	Zingg Russell F ga
1952	Zingg R F H
1948	LZingg R F

4869 PACIFIC AVE

<u>Year</u>	<u>Uses</u>
2006	SADARRO Elvira

4873 PACIFIC AVE

<u>Year</u>	<u>Uses</u>
1963	Vacant

4875 PACIFIC AVE

<u>Year</u>	<u>Uses</u>
2006	e CATLERuperto
2000	CATLE Ruperto
1980	Hatton Bill
1975	Daughety C R
1969	BAUGH RONALD

<u>Source</u>

Pacific Bell Pacific Telephone Pacific Telephone Pacific Telephone Pacific Telephone Los Angeles Directory Co. Los Angeles Directory Co. Los Angeles Directory Co. Los Angeles Directory Co.

<u>Source</u>

Haines Company, Inc. Haines Pacific Bell Pacific Telephone Pacific Telephone Pacific Telephone Pacific Telephone Pacific Telephone Los Angeles Directory Co. Los Angeles Directory Co.

<u>Source</u>

Haines Company, Inc.

<u>Source</u>

Pacific Telephone

<u>Source</u>

Haines Company, Inc. Haines Pacific Telephone Pacific Telephone Pacific Telephone

<u>Year</u>	<u>Uses</u>
1963	Oddo Joe J G
	Stuhrenburg Maurice
1957	Oddo Jos J &G
	Willadsen Leo A
1952	Sorenson A J e
1948	Sorenson A J

4877 PACIFIC AVE

<u>Year</u>	<u>Uses</u>
2006	No Current Listing
2000	DADER Santhya
1975	Robinson Larry
1969	WINSLOW DANL J
1948	Evans Marie Mrs

PACIFIC CT

4621 PACIFIC CT

<u>Year</u>	<u>Uses</u>	<u>Source</u>
1954	THERRY-BURRELL CORP	R. L. Polk & Co.

PACIFIC LN

4766 PACIFIC LN

<u>Year</u>	<u>Uses</u>	<u>Source</u>
1960	CLARK JOHN W	Pacific Telephone
1957	TEDROW P G	Pacific Telephone

4773 PACIFIC LN

<u>Year</u>	<u>Uses</u>
1964	HAYES L W
1960	WHITT CLIFFORD
1957	WHITT CLIFFORD

4774 PACIFIC LN

<u>Year</u>	<u>Uses</u>
1964	BORTS DONALD W
1960	BORTS DONALD W

<u>Source</u>

Pacific Telephone Pacific Telephone Pacific Telephone Pacific Telephone Los Angeles Directory Co. Los Angeles Directory Co.

<u>Source</u>

Haines Company, Inc. Haines Pacific Telephone Pacific Telephone Los Angeles Directory Co.

Source Pacific Telephone Pacific Telephone Pacific Telephone

<u>Source</u>

Pacific Telephone Pacific Telephone

4776 PACIFIC LN

4//6 PA		
<u>Year</u>	<u>Uses</u>	<u>Source</u>
1960	ROE DENNIS B	Pacific Telepho
4783 PA	CIFIC LN	
<u>Year</u>	<u>Uses</u>	<u>Source</u>
1964	GAYLOR E C	Pacific Telepho
1960	CORYAT A LOUIS	Pacific Telepho
4788 PA	CIFIC LN	
<u>Year</u>	<u>Uses</u>	<u>Source</u>
1964	ROATH GEO C H	Pacific Telepho
1960	NIXON URSULA B	Pacific Telepho
4790 PA	CIFIC LN	
<u>Year</u>	<u>Uses</u>	<u>Source</u>
1964	NIXON URSULA B	Pacific Telepho
1960	NOBLE LOWELL I	Pacific Telepho
1957	NOBLE LOWELL I	Pacific Telepho
4793 PA	CIFIC LN	
<u>Year</u>	<u>Uses</u>	<u>Source</u>
1960	HEAD ROBT D	Pacific Telepho
4795 PA	CIFIC LN	
<u>Year</u>	<u>Uses</u>	<u>Source</u>
1964	BROWN HAROLD C	Pacific Telepho
4801 PA	CIFIC LN	
<u>Year</u>	<u>Uses</u>	<u>Source</u>
1960	KING WARREN A	Pacific Telepho
1957	KING WARREN A	Pacific Telepho
4810 PA	CIFIC LN	
<u>Year</u>	<u>Uses</u>	<u>Source</u>
1964	COLLINS MELVIN INS	Pacific Telepho
1960	COLLINS MELVIN INS	Pacific Telepho

COLLINS MELVIN INS 1957 COLLINS MELVIN INS COLLINS MELVIN INS

one

one one

one one

one one one

one

one

one one

one one р Pacific Telephone Pacific Telephone Pacific Telephone

4812 PACIFIC LN

4813 PACIFIC LN

4815 PACIFIC LN

<u>Year</u>	<u>Uses</u>	<u>Source</u>
1964	LANDON JESS E	Pacific Telephor
1960	ACME PLUMBING & HEATING	Pacific Telephor
	SESLAR ROSA M	Pacific Telephor

<u>Source</u> <u>Year</u> <u>Uses</u> 1964 PRESCOTT GEO F Pacific Telephone Pacific Telephone 1960 WARNER DONALD

<u>Year</u>	<u>Uses</u>	<u>Se</u>
1964	PARSLOW JOHN J	Pa
1960	BRAAFHART CASPER E	Pa
1957	PLOEDPRER WALLER	Pa

4821 PACIFIC LN

<u>Year</u>	<u>Uses</u>
1964	MARTIN HOBERT W
1960	BOHELM VELMA M

4827 PACIFIC LN

<u>Year</u>	<u>Uses</u>
1964	HORNEY GRANT P
	HORNEY ANN
1960	JONES W T

4828 PACIFIC LN

<u>Year</u>	<u>Uses</u>
1960	NEWMAN TED J
1957	NEWMAN TED J

4829 PACIFIC LN

<u>Year</u>	<u>Uses</u>
1964	ROGULICH STEVE
1960	ROGULICH STEVE

4835 PACIFIC LN

<u>Year</u>	<u>Uses</u>
1964	LE RACH JENNIE
1960	LE RACH JENNIE

one one one

<u>Source</u>

acific Telephone acific Telephone acific Telephone

Source Pacific Telephone

Pacific Telephone

Source Pacific Telephone

Pacific Telephone Pacific Telephone

Source Pacific Telephone

Pacific Telephone

Source

Pacific Telephone Pacific Telephone

Source

Pacific Telephone Pacific Telephone

<u>Year</u>	<u>Uses</u>	
1957	URBANLAK FAITH	
4838 PAC	IFIC LN	
<u>Year</u>	<u>Uses</u>	
1960	BRUNER WM W	
1957	BRUNER WM W	
4853 PAC	IFIC LN	
<u>Year</u>	<u>Uses</u>	
1960	IRWIN WM M	
1957	IRWIN WM M	
4860 PAC	IFIC LN	
<u>Year</u>	<u>Uses</u>	
1960	RAVENSCROFT J A	
4861 PACIFIC LN		
<u>Year</u>	<u>Uses</u>	
1964	MORRIS JOHN D	
4867 PACIFIC LN		
<u>Year</u>	<u>Uses</u>	
1964	WATERS EARTLE R	
1960	WATERS EARTLE R	
1957	HMTE ARTHUR P	
4875 PACIFIC LN		
<u>Year</u>	<u>Uses</u>	
1960	ODDO JOS J	
1957	ODDO JOS J	
4877 PACIFIC LN		
<u>Year</u>	<u>Uses</u>	
1964	PANZA WM J	
VIRGINIA AVE		
4626 VIRGINIA AVE		
<u>Year</u>	<u>Uses</u>	
1963	1 Hayward ILandes h I G	

Source Pacific Telephone

Source Pacific Telephone Pacific Telephone

Source Pacific Telephone Pacific Telephone

Source Pacific Telephone

Source Pacific Telephone

Source Pacific Telephone Pacific Telephone Pacific Telephone

Source Pacific Telephone Pacific Telephone

Source Pacific Telephone

<u>Source</u> Pacific Telephone

4630 VIRGINIA AVE

<u>Year</u>	<u>Uses</u>
1963	Fellows Lois Mrs
4640 VIRGINIA AVE	
<u>Year</u>	<u>Uses</u>

1963 Day W Howard B

4675 VIRGINIA AVE

<u>Year</u>	<u>Uses</u>
2006	Chnslopher
	WOODWORTH
2000	WOODWORTH C
1995	Pool Larry
1991	Pool Larry
1969	TAY PAULA J MRS
1963	Tay Paul E archt G
1957	Tay Paul E S archt g
1952	Tay P E

4677 VIRGINIA AVE

<u>Year</u>	<u>Uses</u>
-------------	-------------

2000	BEEM Susan
1985	FAWSON JACK A
1980	Fawson Jack A
1975	Fawson Jack A
1969	FAWSON JACK A a
1963	Fawson Jack A N G
1957	Edds Robt TS g

4679 VIRGINIA AVE

<u>Year</u>	<u>Uses</u>
2000	CONANT Archer
	X 47TH E
1995	Sullivan Chas J
1991	Sullivan Chas J
1985	SULLIVAN CHAS J
1975	Roach Jas W Jr
	Fullton Jas E jr
1969	BURNS HAMILTON J
1963	Burns Hamilton J G

<u>Source</u>

Pacific Telephone

Source Pacific Telephone

<u>Source</u>

Haines Company, Inc. Haines Company, Inc. Haines Pacific Bell Pacific Telephone Pacific Telephone Pacific Telephone Los Angeles Directory Co.

<u>Source</u>

Haines Pacific Bell Pacific Telephone Pacific Telephone Pacific Telephone Pacific Telephone

<u>Source</u>

Haines Haines Pacific Bell Pacific Bell Pacific Telephone Pacific Telephone Pacific Telephone

4680 VIRGINIA AVE

Year	Uses	Source	
2000	VIDRALES Victor	Haines	
		i lailles	
4681 VIR	GINIA AVE		
<u>Year</u>	<u>Uses</u>	<u>Source</u>	
1963	Shahcn Thus jr 426 r	Pacific Telephone	
4700 VIR	GINIA AVE		
<u>Year</u>	<u>Uses</u>	<u>Source</u>	
2000	XXXX	Haines	
4727 VIR	4727 VIRGINIA AVE		
<u>Year</u>	<u>Uses</u>	<u>Source</u>	
1924	Porter Birda M clk r	Los Angeles Directory Co.	
4767 VIR	4767 VIRGINIA AVE		
<u>Year</u>	<u>Uses</u>	<u>Source</u>	
2006	LEWIS Nalhaniel	Haines Company, Inc.	
2000	LEWIS Carol	Haines	
1980	Bray Frank T	Pacific Telephone	
4769 VIR	GINIA AVE		
<u>Year</u>	<u>Uses</u>	<u>Source</u>	
2007	N LEWIS MANAGEMENT LLC	Cole Information Services	
1985	GUILLERMO LINDA	Pacific Bell	
1980	Fisher Richard G	Pacific Telephone	

4770 VIRGINIA AVE

Hickle D M

1975

<u>Year</u>	<u>Uses</u>
2006	a RIMOT Antonio
2000	RIMOT Antonio
1985	RIMOT ANTONIO
1975	Ojeda Jorge
1969	EVANS ROST
1963	Jordon Nelda Mrs

4775 VIRGINIA AVE

<u>Year</u>	<u>Uses</u>
2006	HERNANDEZJose
2000	HERNANDEZ Jose

<u>Source</u> Haines Company, Inc. Haines

Pacific Telephone

Haines Company, Inc.

Pacific Telephone Pacific Telephone Pacific Telephone

<u>Source</u>

Haines Pacific Bell

<u>Year</u>	<u>Uses</u>
1991	Fuimpono Leuso
1985	GOMEZRNALDA
1980	Shepherd Gladys
1969	NO RETURN
1963	Billings Geo W G
1957	Dermody Wm J g
1952	Dermody W J
1948	Darmody W
1944	GADarmody W J
1939	Darmody W J
1935	Germody W 3 o

4777 VIRGINIA AVE

<u>Year</u>	<u>Uses</u>
2006	o HERNANDEZ Rafael
2000	HERNANDEZ Rafael
1991	Gonzales E
1975	Janzen P

4783 VIRGINIA AVE

<u>Year</u>	<u>Uses</u>
2006	Bonboon
	CHETSAWANG
2000	MARTINEZ Enrique
1995	Chetsawang Boriboon
1985	MEYER G E
1975	Tyler S
1969	NO RETURN
1963	Jacquez Alex N G

4784 VIRGINIA AVE

<u>Year</u>	<u>Uses</u>
2006	No Current Listing
2000	SOTO Dodie
1975	Ingle Donald F
1969	INGLE DONALD F
1963	Ingle Donald F G
1957	Kite Luther G AGA 3r

<u>Source</u>

Pacific Bell Pacific Bell Pacific Telephone Pacific Telephone Pacific Telephone Pacific Telephone Los Angeles Directory Co. Los Angeles Directory Co. Los Angeles Directory Co. Los Angeles Directory Co.

<u>Source</u>

Haines Company, Inc. Haines Pacific Bell Pacific Telephone

Source

Haines Company, Inc. Haines Company, Inc. Haines Pacific Bell Pacific Bell Pacific Telephone Pacific Telephone Pacific Telephone

Source

Haines Company, Inc. Haines Pacific Telephone Pacific Telephone Pacific Telephone Pacific Telephone

4785 VIRGINIA AVE

<u>Year</u>	<u>Uses</u>	<u>Source</u>
2006	MARTINEZ Ennque	Haines Company, Inc.
	Borinboon	Haines Company, Inc.
	CHETSAWANG	Haines Company, Inc.
2000	MARTINEZ Enrique	Haines
	CHETSAWANG Bariboon	Haines
1991	Carbajal Raul	Pacific Bell
1969	VACANT	Pacific Telephone
1963	Carroll Michi	Pacific Telephone
1957	Orendorff Lloyd E AGA	Pacific Telephone
1952	Orendorff L E	Los Angeles Directory Co.
1948	Orendorff L E	Los Angeles Directory Co.

4792 VIRGINIA AVE

<u>Year</u>	<u>Uses</u>	<u>Source</u>
2006	SAPINOSO Rosalie	Haines Company, Inc.
2000	HIATT James	Haines
1991	Larson Gale & Elizabeth	Pacific Bell
1985	LARSON GALE & ELIZABETH	Pacific Bell
1980	Rosenberg M	Pacific Telephone
1975	Duncan Lowell	Pacific Telephone
1969	LA PORTE ROSS W	Pacific Telephone
1963	La Porte Ralph W G	Pacific Telephone
1957	La Porte Ralph W g	Pacific Telephone
1952	La Porte R W	Los Angeles Directory Co.

4797 VIRGINIA AVE

<u>Year</u>	<u>Uses</u>	
2000	XXXX	
	X 48TH W	

<u>VIRGINIA PL</u>

4630 VIRGINIA PL

<u>Year</u>	<u>Uses</u>	2
1985	JOHNSON RICHARD C	I
1980	JOHNSON RICHARD C	I

c

<u>Source</u>

Haines Haines

<u>Source</u>

Pacific Bell Pacific Telephone

4641 VIRGINIA PL

<u>Year</u>	<u>Uses</u>	<u>Source</u>
1985	SCOTT MARY W	Pacific Bell
4681 VIR	GINIA PL	
<u>Year</u>	<u>Uses</u>	<u>Source</u>
1975	HANCOCK JOHN W	Pacific Telephone

<u>W 47TH ST</u>

90 W 47TH ST

<u>Year</u>	<u>Uses</u>	Source
2006	VALDES Eugene	Haines Company, Inc.
1995	Valdes Eugene & Jean	Pacific Bell
1991	Valdes Eugene & Jean	Pacific Bell
1985	OSNNANEDW	Pacific Bell
1980	Osman Edw	Pacific Telephone
1975	Osman Edw D	Pacific Telephone
1964	POURE JAS S LONG BEACH	Pacific Telephone

96 W 47TH ST

<u>Year</u>	<u>Uses</u>	<u>Source</u>
2006	a KAISER William	Haines Company, Inc.
1985	PASSERELLO BERT	Pacific Bell
1980	Passerello Bert	Pacific Telephone
1975	Passerello Bert	Pacific Telephone
1964	VARZAK NICHOLAS	Pacific Telephone
1963	Varzak Nicholas G	Pacific Telephone
1960	VARZAK NICHOLAS	Pacific Telephone
1957	GRIFFIN ERNEST K	Pacific Telephone
	HARM R H	Pacific Telephone
	Vacant	Pacific Telephone
1954	GRAVES VAN M DR	R. L. Polk & Co.
1950	HANLBLE BERTRAM RLN A-LONG BCH 2- 8175	Pacific Telephone

98 W 47TH ST

<u>Year</u>	<u>Uses</u>	<u>Source</u>
1957	Farnham Danl W ga	Pacific Telephone

<u>W 48TH</u>

124 1/4 W 48TH			
<u>Year</u>	<u>Uses</u>	<u>Source</u>	
1990	PINEDA PEDRO ANTONIO	Pacific Bell	
133 W 48TH			
<u>Year</u>	<u>Uses</u>	<u>Source</u>	
1990	RODRIGUEZ GUSTAVO	Pacific Bell	
245 1/2 W 48TH			
<u>Year</u>	<u>Uses</u>	<u>Source</u>	
1990	BONILLA AURY E	Pacific Bell	
1981	MENDEZ MARIO	Pacific Telephone	

<u>W 48TH ST</u>

101 W 48TH ST

102 W 48TH ST

<u>Year</u>	<u>Uses</u>	<u>Source</u>
1991	Nailor Jas	Pacific Bell
1980	Bawa A R & Sara	Pacific Telephone
	Bawa S A	Pacific Telephone
1964	DITTMAN H P	Pacific Telephone
1963	Dittman Harry P G	Pacific Telephone
1957	COWDEN KENNETH R	Pacific Telephone
	Oakden Hart S ga	Pacific Telephone
1952	Oakden H S H	Los Angeles Dire

103 W 48TH ST

<u>Year</u>	<u>Uses</u>
2006	KHAAnn
1985	JOSLIN FRANK

ne ne ne ne ne ne rectory Co.

<u>Source</u>

Haines Company, Inc. Pacific Bell

<u>Year</u>	<u>Uses</u>	
1980	Deckman Marvin	
1964	WM O	
	SMITH ENVIN	
1963	Smith Ervin G	
1960	SMITH ERVIN	
1957	Kenshol Albert W ga	
1952	Kenshal AW	

106 W 48TH ST

<u>Uses</u>
WALKER James
HENDRICKSON ROGER A
No Return
Vacant
Raymann R b

107 W 48TH ST

<u>Year</u>	<u>Uses</u>	<u>Source</u>
1975	Skidmore P	Pacific Telephone
1963	Cassidy W M	Pacific Telephone

108 W 48TH ST

<u>Year</u>	<u>Uses</u>
2006	No Current Listing
1985	BADRAN JALIL
1975	Parkos Steve
1963	Steiba Robt H N

109 W 48TH ST

<u>Year</u>	<u>Uses</u>
1975	Goad Chris
1964	WIGGANS RUBY
1963	Wiggans Ruby Mrs N G
1960	WIGGANS RUBY

111 W 48TH ST

<u>Year</u>	<u>Uses</u>
2006	No Current Listing
1980	Collins Melvin Ins
1975	COLLINS MELVIN INS

Source

Pacific Telephone Pacific Telephone Pacific Telephone Pacific Telephone Pacific Telephone Pacific Telephone Los Angeles Directory Co.

Source

Haines Company, Inc. Pacific Bell Pacific Telephone Pacific Telephone Los Angeles Directory Co.

Source

Haines Company, Inc. Pacific Bell Pacific Telephone Pacific Telephone

Source

Pacific Telephone Pacific Telephone Pacific Telephone Pacific Telephone

Source

Haines Company, Inc. Pacific Telephone Pacific Telephone

YearUses1964COLLINS MELVIN INS

141 W 48TH ST

<u>Year</u>	<u>Uses</u>
1985	CLADSADDLE VICKI & LANE
1980	Sleep Percy
1975	Sleep Percy
1963	Sleep Percy G
1960	SLEEP PERCY
1957	SLEEP PERCY
1952	Vacant

160 W 48TH ST

<u>Year</u>	<u>Uses</u>
2006	a DROUILLARO Michael
2000	KILLINGER Raelene
1991	Mantong Michele
1980	Mantong Lloyd
1975	Mantong Lloyd
1964	LOWE CAROL V
1963	Lowe Carol V Mrs G
1960	LOWE CAROL V
1957	Lowe Carol V Mrs
	LOWE CAROL V
1952	Lowe M B H
1948	Lowe M B

163 W 48TH ST

<u>Year</u>	<u>Uses</u>
2006	a VALENCIABen
1991	Valencia Ben
1985	VALENCIABEN
1980	Valencia Ben
1975	Gardner Lloyd G
1964	GARDNER LLOYD G
1963	Gardner Lloyd G
1960	GARDNER LLOYD G

<u>Source</u>

Pacific Telephone

Source

Pacific Bell Pacific Telephone Pacific Telephone Pacific Telephone Pacific Telephone Pacific Telephone Los Angeles Directory Co.

Map ID: 4

Source

Haines Company, Inc. Haines Pacific Bell Pacific Telephone Los Angeles Directory Co.

Source

Haines Company, Inc. Pacific Bell Pacific Telephone Pacific Telephone Pacific Telephone Pacific Telephone Pacific Telephone

165 W 48TH ST

<u>Year</u>	<u>Uses</u>	<u>Source</u>
2006	a HANGTho	Haines Compar
1991	Dunbar Doug & Andrea	Pacific Bell
1985	RAMIREZJOSE	Pacific Bell
1980	Moreno Nivario	Pacific Telephor
1975	Moreno Nivario	Pacific Telephor
1964	LITTERAL RONALD L	Pacific Telephor
1963	Bradloy Cyril G	Pacific Telephor
1960	FALTER ALFRED	Pacific Telephor

170 W 48TH ST

<u>Year</u>	<u>Uses</u>
2012	24 HOUR EMERGENCY LOCKSMITH AVAILABL
2006	a SANMIGUELRonaldo
2000	SANMIGUEL Ronaldo
	X OREGON AV
1991	Kummerfeld Raymond
1985	KUMMERFELD RAYMOND
1980	Vesper Chas F
1964	ROUSSEAU JOHNNY E
1963	Rousseau John

200 W 48TH ST

<u>Year</u>	<u>Uses</u>
2006	a WISERenda
2000	XXXX
1991	Phillips Dean W
1985	PHLLIPSDEANW
1980	Phillips Dean W
1975	Phillips Dean W
1964	YERGER FRED
1963	Ycrger Fred E G
1960	YERGER FRED

201 W 48TH ST

<u>Year</u>	<u>Uses</u>
2006	a UNGLy
1991	Ung Ly
1963	Penhake Walt B

any, Inc. one one one one one

Source

Cole Information Services

Haines Company, Inc.
Haines
Haines
Pacific Bell
Pacific Bell
Pacific Telephone
Pacific Telephone
Pacific Telephone

Map ID: 6

<u>Source</u>

Haines Company, Inc. Haines Pacific Bell Pacific Bell Pacific Telephone Pacific Telephone Pacific Telephone Pacific Telephone Pacific Telephone

<u>Source</u>

Haines Company, Inc. Pacific Bell Pacific Telephone

210 W 48TH ST

<u>Year</u>	<u>Uses</u>
2006	M ORTENSON Lu Vem
2000	MORTENSON Lu Vern
1991	Mortenson Lu Vern
1985	MORTENSON JANET
	MORTENSON LU VERN
1980	Mortenson Janet
	Mortenson Lu Vern
1975	Mortenson Janet
	Mortenson Lu Vern
1964	MORTENSON C H
1963	Morlenson Clarence H G
1960	MORTENSON C H

211 W 48TH ST

<u>Year</u>	<u>Uses</u>
2006	a BENNETT Gregory
1991	Lazatin Steve
	Hawkins Rebecca
1985	HAWKINS REBECCA
	LAZATINSTEVE
1963	Borner Morris G

220 W 48TH ST

<u>Year</u>	<u>Uses</u>
2006	&BROWN Ronnie
	DISCOUNT
	DAYCARE
	DEMETRAS
2000	BROWN Ronnie
1991	Williams Abe
1985	HILLEDDIE
1980	Hill Eddie
1975	Hill Eddie
1964	DAY ROBT W
1963	Day Robt W G

<u>Source</u>

Haines Company, Inc. Haines Pacific Bell Pacific Bell Pacific Telephone Pacific Telephone

<u>Source</u>

Haines Company, Inc.		
Pacific Bell		
Pacific Telephone		

Map ID: 7

<u>Source</u>

Haines Company, Inc.		
Haines Company, Inc.		
Haines Company, Inc.		
Haines Company, Inc.		
Haines		
Pacific Bell		
Pacific Bell		
Pacific Telephone		

Map ID: 5

221 W 48TH ST

<u>Year</u>	<u>Uses</u>
2007	LOUM ENTERPRISES
2006	a KNIERIM Leroy
1980	Hamilton David
1963	Markhoff Edw P GA 2 816 Q

230 W 48TH ST

<u>Year</u>	<u>Uses</u>
2006	e ALCANTARGerardo
	OCHOA Hortencia
2000	ALCANTAR Gerardo
	OCHOA Hortencia
1975	Jennings Connie
	Mc Donald Vivian
1964	PICKETT HARRY R
1963	Pickctt I Harry
1960	PICKETT HARRY R

231 W 48TH ST

<u>Year</u>	<u>Uses</u>	Source
2006	DAY Robert W	Haines Company, Inc.
1991	Day Robt W	Pacific Bell
1985	DAY ROBTW	Pacific Bell
1980	Day Robt W	Pacific Telephone
1975	Kellner Ron	Pacific Telephone
	Cole Geo III	Pacific Telephone
1964	WALKER ROBT M	Pacific Telephone
1963	Walker Robt NM G	Pacific Telephone

240 W 48TH ST

<u>Year</u>	<u>Uses</u>
2006	a GILES Edward
2000	GILES Edward
1963	Wall Rex N

241 W 48TH ST

<u>Year</u>	<u>Uses</u>
2006	CARPIET Elizabelh
1985	WILLIAMS CATHERINE
1980	Williams Catherine

<u>Source</u>

Cole Information Services Haines Company, Inc. Pacific Telephone Pacific Telephone

Source

Haines Company, Inc. Haines Company, Inc. Haines Haines Pacific Telephone Pacific Telephone Pacific Telephone Pacific Telephone Pacific Telephone

_

Map ID: 13

Map ID: 9

Source

Haines Company, Inc. Haines Pacific Telephone

<u>Source</u>

Haines Company, Inc. Pacific Bell Pacific Telephone

<u>Year</u>	<u>Uses</u>
1975	Brooks B C
1963	Kephart Raymond F G

99 W 48TH ST

<u>Year</u>	<u>Uses</u>	<u>Source</u>
2006	BERCERO Eddie	Haines Comp
1980	Bercero Eddie	Pacific Teleph
1963	Henry Sam M G	Pacific Teleph
1957	HENRY S M	Pacific Teleph
	Henry Sam M	Pacific Teleph
1954	HENRY S M	R. L. Polk & C
1952	Henry S M	Los Angeles D

W ARBOR ST

155 W ARBOR ST

<u>Year</u>	<u>Uses</u>	<u>Source</u>
1948	Reid Jas	Los Angeles Directory Co.
179 W A	RBOR ST	
<u>Year</u>	<u>Uses</u>	<u>Source</u>
1975	ARBOR VITAE TRANSFER & STORAGE	Pacific Telephone
1970	ARBOR VITAE TRANSFER & STORAGE	Pacific Telephone
1370	ARBUR VITAE TRANSFER & STURAGE	I acilie Telephone

<u>Source</u>

Pacific Telephone Pacific Telephone

pany, Inc. hone hone hone hone Co. Directory Co.

TARGET PROPERTY: ADDRESS NOT IDENTIFIED IN RESEARCH SOURCE

The following Target Property addresses were researched for this report, and the addresses were not identified in the research source.

Address Researched	Address Not Identified in Research Source
4747 Daisy Avenue	2012, 2007, 2004, 2003, 2001, 1999, 1996, 1992, 1990, 1986, 1981, 1976, 1972,
	1971, 1970, 1967, 1966, 1965, 1962, 1961, 1958, 1956, 1955, 1954, 1951, 1949,
	1947, 1946, 1945, 1944, 1942, 1940, 1939, 1938, 1937, 1936, 1935, 1934, 1933,
	1932, 1931, 1930, 1929, 1928, 1927, 1926, 1925, 1924, 1923, 1921, 1920

ADJOINING PROPERTY: ADDRESSES NOT IDENTIFIED IN RESEARCH SOURCE

The following Adjoining Property addresses were researched for this report, and the addresses were not identified in research source.

Address Researched	Address Not Identified in Research Source
101 48TH W	2012, 2007, 2006, 2004, 2003, 2001, 1999, 1996, 1995, 1992, 1991, 1990, 1986, 1985, 1981, 1980, 1976, 1975, 1972, 1971, 1970, 1969, 1967, 1966, 1965, 1964, 1963, 1962, 1961, 1960, 1958, 1957, 1956, 1955, 1954, 1952, 1951, 1950, 1949, 1947, 1946, 1945, 1944, 1942, 1940, 1939, 1938, 1937, 1936, 1935, 1934, 1933, 1932, 1931, 1930, 1929, 1928, 1927, 1926, 1925, 1924, 1923, 1921, 1920
101 48TH ST W	2012, 2007, 2006, 2004, 2003, 2001, 2000, 1999, 1996, 1995, 1992, 1991, 1990, 1986, 1985, 1981, 1980, 1976, 1975, 1972, 1971, 1970, 1969, 1967, 1966, 1965, 1964, 1963, 1962, 1961, 1960, 1958, 1957, 1956, 1955, 1954, 1952, 1951, 1950, 1949, 1948, 1947, 1946, 1945, 1942, 1940, 1939, 1938, 1937, 1936, 1935, 1934, 1933, 1932, 1931, 1930, 1929, 1928, 1927, 1926, 1925, 1924, 1923, 1921, 1920
101 W 48TH ST	2012, 2007, 2004, 2003, 2001, 2000, 1999, 1996, 1995, 1992, 1991, 1990, 1986, 1985, 1981, 1976, 1972, 1971, 1970, 1969, 1967, 1966, 1965, 1964, 1962, 1961, 1960, 1958, 1956, 1955, 1954, 1951, 1950, 1949, 1948, 1947, 1946, 1945, 1944, 1942, 1940, 1939, 1938, 1937, 1936, 1935, 1934, 1933, 1932, 1931, 1930, 1929, 1928, 1927, 1926, 1925, 1924, 1923, 1921, 1920
102 48TH W	2012, 2007, 2006, 2004, 2003, 2001, 1999, 1996, 1995, 1992, 1991, 1990, 1986, 1985, 1981, 1980, 1976, 1975, 1972, 1971, 1970, 1969, 1967, 1966, 1965, 1964, 1963, 1962, 1961, 1960, 1958, 1957, 1956, 1955, 1954, 1952, 1951, 1950, 1949, 1947, 1946, 1945, 1944, 1942, 1940, 1939, 1938, 1937, 1936, 1935, 1934, 1933, 1932, 1931, 1930, 1929, 1928, 1927, 1926, 1925, 1924, 1923, 1921, 1920
102 W 48TH ST	2012, 2007, 2006, 2004, 2003, 2001, 2000, 1999, 1996, 1995, 1992, 1990, 1986, 1985, 1981, 1976, 1975, 1972, 1971, 1970, 1969, 1967, 1966, 1965, 1962, 1961, 1960, 1958, 1956, 1955, 1954, 1951, 1950, 1949, 1948, 1947, 1946, 1945, 1944, 1942, 1940, 1939, 1938, 1937, 1936, 1935, 1934, 1933, 1932, 1931, 1930, 1929, 1928, 1927, 1926, 1925, 1924, 1923, 1921, 1920
103 48TH W	2012, 2007, 2006, 2004, 2003, 2001, 1999, 1996, 1995, 1992, 1991, 1990, 1986, 1985, 1981, 1980, 1976, 1975, 1972, 1971, 1970, 1969, 1967, 1966, 1965, 1964, 1963, 1962, 1961, 1960, 1958, 1957, 1956, 1955, 1954, 1952, 1951, 1950, 1949, 1947, 1946, 1945, 1944, 1942, 1940, 1939, 1938, 1937, 1936, 1935, 1934, 1933, 1932, 1931, 1930, 1929, 1928, 1927, 1926, 1925, 1924, 1923, 1921, 1920
103 W 48TH ST	2012, 2007, 2004, 2003, 2001, 2000, 1999, 1996, 1995, 1992, 1991, 1990, 1986, 1981, 1976, 1975, 1972, 1971, 1970, 1969, 1967, 1966, 1965, 1962, 1961, 1958, 1956, 1955, 1954, 1951, 1950, 1949, 1948, 1947, 1946, 1945, 1944, 1942, 1940, 1939, 1938, 1937, 1936, 1935, 1934, 1933, 1932, 1931, 1930, 1929, 1928, 1927, 1926, 1925, 1924, 1923, 1921, 1920
106 48TH W	2012, 2007, 2006, 2004, 2003, 2001, 1999, 1996, 1995, 1992, 1991, 1990, 1986, 1985, 1981, 1980, 1976, 1975, 1972, 1971, 1970, 1969, 1967, 1966, 1965, 1964, 1963, 1962, 1961, 1960, 1958, 1957, 1956, 1955, 1954, 1952, 1951, 1950, 1949, 1947, 1946, 1945, 1944, 1942, 1940, 1939, 1938, 1937, 1936, 1935, 1934, 1933, 1932, 1931, 1930, 1929, 1928, 1927, 1926, 1925, 1924, 1923, 1921, 1920

Address Researched	Address Not Identified in Research Source
106 W 48TH ST	2012, 2007, 2004, 2003, 2001, 2000, 1999, 1996, 1995, 1992, 1991, 1990, 1986, 1981, 1980, 1976, 1975, 1972, 1971, 1970, 1969, 1967, 1966, 1965, 1964, 1962, 1961, 1960, 1958, 1956, 1955, 1954, 1951, 1950, 1949, 1948, 1947, 1946, 1945, 1944, 1942, 1940, 1939, 1938, 1937, 1936, 1935, 1934, 1933, 1932, 1931, 1930, 1929, 1928, 1927, 1926, 1925, 1924, 1923, 1921, 1920
107 W 48TH ST	2012, 2007, 2006, 2004, 2003, 2001, 2000, 1999, 1996, 1995, 1992, 1991, 1990, 1986, 1985, 1981, 1980, 1976, 1972, 1971, 1970, 1969, 1967, 1966, 1965, 1964, 1962, 1961, 1960, 1958, 1957, 1956, 1955, 1954, 1952, 1951, 1950, 1949, 1948, 1947, 1946, 1945, 1944, 1942, 1940, 1939, 1938, 1937, 1936, 1935, 1934, 1933, 1932, 1931, 1930, 1929, 1928, 1927, 1926, 1925, 1924, 1923, 1921, 1920
108 48TH W	2012, 2007, 2006, 2004, 2003, 2001, 1999, 1996, 1995, 1992, 1991, 1990, 1986, 1985, 1981, 1980, 1976, 1975, 1972, 1971, 1970, 1969, 1967, 1966, 1965, 1964, 1963, 1962, 1961, 1960, 1958, 1957, 1956, 1955, 1954, 1952, 1951, 1950, 1949, 1948, 1947, 1946, 1945, 1944, 1942, 1940, 1939, 1938, 1937, 1936, 1935, 1934, 1933, 1932, 1931, 1930, 1929, 1928, 1927, 1926, 1925, 1924, 1923, 1921, 1920
108 W 48TH ST	2012, 2007, 2004, 2003, 2001, 2000, 1999, 1996, 1995, 1992, 1991, 1990, 1986, 1981, 1980, 1976, 1972, 1971, 1970, 1969, 1967, 1966, 1965, 1964, 1962, 1961, 1960, 1958, 1957, 1956, 1955, 1954, 1952, 1951, 1950, 1949, 1948, 1947, 1946, 1945, 1944, 1942, 1940, 1939, 1938, 1937, 1936, 1935, 1934, 1933, 1932, 1931, 1930, 1929, 1928, 1927, 1926, 1925, 1924, 1923, 1921, 1920
109 W 48TH ST	2012, 2007, 2006, 2004, 2003, 2001, 2000, 1999, 1996, 1995, 1992, 1991, 1990, 1986, 1985, 1981, 1980, 1976, 1972, 1971, 1970, 1969, 1967, 1966, 1965, 1962, 1961, 1958, 1957, 1956, 1955, 1954, 1952, 1951, 1950, 1949, 1948, 1947, 1946, 1945, 1944, 1942, 1940, 1939, 1938, 1937, 1936, 1935, 1934, 1933, 1932, 1931, 1930, 1929, 1928, 1927, 1926, 1925, 1924, 1923, 1921, 1920
111 48TH W	2012, 2007, 2006, 2004, 2003, 2001, 1999, 1996, 1995, 1992, 1991, 1990, 1986, 1985, 1981, 1980, 1976, 1975, 1972, 1971, 1970, 1969, 1967, 1966, 1965, 1964, 1963, 1962, 1961, 1960, 1958, 1957, 1956, 1955, 1954, 1952, 1951, 1950, 1949, 1948, 1947, 1946, 1945, 1944, 1942, 1940, 1939, 1938, 1937, 1936, 1935, 1934, 1933, 1932, 1931, 1930, 1929, 1928, 1927, 1926, 1925, 1924, 1923, 1921, 1920
111 W 48TH ST	2012, 2007, 2004, 2003, 2001, 2000, 1999, 1996, 1995, 1992, 1991, 1990, 1986, 1985, 1981, 1976, 1972, 1971, 1970, 1969, 1967, 1966, 1965, 1963, 1962, 1961, 1960, 1958, 1957, 1956, 1955, 1954, 1952, 1951, 1950, 1949, 1948, 1947, 1946, 1945, 1944, 1942, 1940, 1939, 1938, 1937, 1936, 1935, 1934, 1933, 1932, 1931, 1930, 1929, 1928, 1927, 1926, 1925, 1924, 1923, 1921, 1920
124 1/4 W 48TH	2012, 2007, 2006, 2004, 2003, 2001, 2000, 1999, 1996, 1995, 1992, 1991, 1986, 1985, 1981, 1980, 1976, 1975, 1972, 1971, 1970, 1969, 1967, 1966, 1965, 1964, 1963, 1962, 1961, 1960, 1958, 1957, 1956, 1955, 1954, 1952, 1951, 1950, 1949, 1948, 1947, 1946, 1945, 1944, 1942, 1940, 1939, 1938, 1937, 1936, 1935, 1934, 1933, 1932, 1931, 1930, 1929, 1928, 1927, 1926, 1925, 1924, 1923, 1921, 1920
133 W 48TH	2012, 2007, 2006, 2004, 2003, 2001, 2000, 1999, 1996, 1995, 1992, 1991, 1986, 1985, 1981, 1980, 1976, 1975, 1972, 1971, 1970, 1969, 1967, 1966, 1965, 1964, 1963, 1962, 1961, 1960, 1958, 1957, 1956, 1955, 1954, 1952, 1951, 1950, 1949, 1948, 1947, 1946, 1945, 1944, 1942, 1940, 1939, 1938, 1937, 1936, 1935, 1934, 1933, 1932, 1931, 1930, 1929, 1928, 1927, 1926, 1925, 1924, 1923, 1921, 1920
141 48TH W	2012, 2007, 2006, 2004, 2003, 2001, 2000, 1999, 1996, 1995, 1992, 1991, 1990, 1986, 1985, 1981, 1980, 1976, 1975, 1972, 1971, 1970, 1969, 1967, 1966, 1965, 1964, 1963, 1962, 1961, 1960, 1958, 1957, 1956, 1955, 1954, 1952, 1951, 1950, 1949, 1947, 1946, 1945, 1944, 1942, 1940, 1939, 1938, 1937, 1936, 1935, 1934, 1933, 1932, 1931, 1930, 1929, 1928, 1927, 1926, 1925, 1924, 1923, 1921, 1920
141 48TH ST W	2012, 2007, 2006, 2004, 2003, 2001, 2000, 1999, 1996, 1995, 1992, 1991, 1990, 1986, 1985, 1981, 1980, 1976, 1975, 1972, 1971, 1970, 1969, 1967, 1966, 1965, 1964, 1963, 1962, 1961, 1960, 1958, 1957, 1956, 1955, 1954, 1952, 1951, 1950, 1949, 1948, 1947, 1946, 1945, 1942, 1940, 1938, 1937, 1936, 1935, 1934, 1933, 1932, 1931, 1930, 1929, 1928, 1927, 1926, 1925, 1924, 1923, 1921, 1920
141 W 48TH ST	2012, 2007, 2006, 2004, 2003, 2001, 2000, 1999, 1996, 1995, 1992, 1991, 1990, 1986, 1981, 1976, 1972, 1971, 1970, 1969, 1967, 1966, 1965, 1964, 1962, 1961, 1958, 1956, 1955, 1954, 1951, 1950, 1949, 1948, 1947, 1946, 1945, 1944, 1942, 1940, 1939, 1938, 1937, 1936, 1935, 1934, 1933, 1932, 1931, 1930, 1929, 1928, 1927, 1926, 1925, 1924, 1923, 1921, 1920

Address Researched	Address Not Identified in Research Source
155 W ARBOR ST	2012, 2007, 2006, 2004, 2003, 2001, 2000, 1999, 1996, 1995, 1992, 1991, 1990, 1986, 1985, 1981, 1980, 1976, 1975, 1972, 1971, 1970, 1969, 1967, 1966, 1965, 1964, 1963, 1962, 1961, 1960, 1958, 1957, 1956, 1955, 1954, 1952, 1951, 1950, 1949, 1947, 1946, 1945, 1944, 1942, 1940, 1939, 1938, 1937, 1936, 1935, 1934, 1933, 1932, 1931, 1930, 1929, 1928, 1927, 1926, 1925, 1924, 1923, 1921, 1920
160 W 48TH ST	2012, 2007, 2004, 2003, 2001, 1999, 1996, 1995, 1992, 1990, 1986, 1985, 1981, 1976, 1972, 1971, 1970, 1969, 1967, 1966, 1965, 1962, 1961, 1958, 1956, 1955, 1954, 1951, 1950, 1949, 1947, 1946, 1945, 1944, 1942, 1940, 1939, 1938, 1937, 1936, 1935, 1934, 1933, 1932, 1931, 1930, 1929, 1928, 1927, 1926, 1925, 1924, 1923, 1921, 1920
163 48TH W	2012, 2007, 2006, 2004, 2003, 2001, 1999, 1996, 1995, 1992, 1991, 1990, 1986, 1985, 1981, 1980, 1976, 1975, 1972, 1971, 1970, 1969, 1967, 1966, 1965, 1964, 1963, 1962, 1961, 1960, 1958, 1957, 1956, 1955, 1954, 1952, 1951, 1950, 1949, 1948, 1947, 1946, 1945, 1944, 1942, 1940, 1939, 1938, 1937, 1936, 1935, 1934, 1933, 1932, 1931, 1930, 1929, 1928, 1927, 1926, 1925, 1924, 1923, 1921, 1920
163 W 48TH ST	2012, 2007, 2004, 2003, 2001, 2000, 1999, 1996, 1995, 1992, 1990, 1986, 1981, 1976, 1972, 1971, 1970, 1969, 1967, 1966, 1965, 1962, 1961, 1958, 1957, 1956, 1955, 1954, 1952, 1951, 1950, 1949, 1948, 1947, 1946, 1945, 1944, 1942, 1940, 1939, 1938, 1937, 1936, 1935, 1934, 1933, 1932, 1931, 1930, 1929, 1928, 1927, 1926, 1925, 1924, 1923, 1921, 1920
165 48TH W	2012, 2007, 2006, 2004, 2003, 2001, 1999, 1996, 1995, 1992, 1991, 1990, 1986, 1985, 1981, 1980, 1976, 1975, 1972, 1971, 1970, 1969, 1967, 1966, 1965, 1964, 1963, 1962, 1961, 1960, 1958, 1957, 1956, 1955, 1954, 1952, 1951, 1950, 1949, 1948, 1947, 1946, 1945, 1944, 1942, 1940, 1939, 1938, 1937, 1936, 1935, 1934, 1933, 1932, 1931, 1930, 1929, 1928, 1927, 1926, 1925, 1924, 1923, 1921, 1920
165 W 48TH ST	2012, 2007, 2004, 2003, 2001, 2000, 1999, 1996, 1995, 1992, 1990, 1986, 1981, 1976, 1972, 1971, 1970, 1969, 1967, 1966, 1965, 1962, 1961, 1958, 1957, 1956, 1955, 1954, 1952, 1951, 1950, 1949, 1948, 1947, 1946, 1945, 1944, 1942, 1940, 1939, 1938, 1937, 1936, 1935, 1934, 1933, 1932, 1931, 1930, 1929, 1928, 1927, 1926, 1925, 1924, 1923, 1921, 1920
170 W 48TH ST	2012, 2007, 2004, 2003, 2001, 1999, 1996, 1995, 1992, 1990, 1986, 1981, 1976, 1975, 1972, 1971, 1970, 1969, 1967, 1966, 1965, 1962, 1961, 1960, 1958, 1957, 1956, 1955, 1954, 1952, 1951, 1950, 1949, 1948, 1947, 1946, 1945, 1944, 1942, 1940, 1939, 1938, 1937, 1936, 1935, 1934, 1933, 1932, 1931, 1930, 1929, 1928, 1927, 1926, 1925, 1924, 1923, 1921, 1920
170 W 48TH ST	2007, 2006, 2004, 2003, 2001, 2000, 1999, 1996, 1995, 1992, 1991, 1990, 1986, 1985, 1981, 1980, 1976, 1975, 1972, 1971, 1970, 1969, 1967, 1966, 1965, 1964, 1963, 1962, 1961, 1960, 1958, 1957, 1956, 1955, 1954, 1952, 1951, 1950, 1949, 1948, 1947, 1946, 1945, 1944, 1942, 1940, 1939, 1938, 1937, 1936, 1935, 1934, 1933, 1932, 1931, 1930, 1929, 1928, 1927, 1926, 1925, 1924, 1923, 1921, 1920
179 W ARBOR ST	2012, 2007, 2006, 2004, 2003, 2001, 2000, 1999, 1996, 1995, 1992, 1991, 1990, 1986, 1985, 1981, 1980, 1976, 1972, 1971, 1969, 1967, 1966, 1965, 1964, 1963, 1962, 1961, 1960, 1958, 1957, 1956, 1955, 1954, 1952, 1951, 1950, 1949, 1948, 1947, 1946, 1945, 1944, 1942, 1940, 1939, 1938, 1937, 1936, 1935, 1934, 1933, 1932, 1931, 1930, 1929, 1928, 1927, 1926, 1925, 1924, 1923, 1921, 1920
200 W 48TH ST	2012, 2007, 2004, 2003, 2001, 1999, 1996, 1995, 1992, 1990, 1986, 1981, 1976, 1972, 1971, 1970, 1969, 1967, 1966, 1965, 1962, 1961, 1958, 1957, 1956, 1955, 1954, 1952, 1951, 1950, 1949, 1948, 1947, 1946, 1945, 1944, 1942, 1940, 1939, 1938, 1937, 1936, 1935, 1934, 1933, 1932, 1931, 1930, 1929, 1928, 1927, 1926, 1925, 1924, 1923, 1921, 1920
201 48TH W	2012, 2007, 2006, 2004, 2003, 2001, 1999, 1996, 1995, 1992, 1991, 1990, 1986, 1985, 1981, 1980, 1976, 1975, 1972, 1971, 1970, 1969, 1967, 1966, 1965, 1964, 1963, 1962, 1961, 1960, 1958, 1957, 1956, 1955, 1954, 1952, 1951, 1950, 1949, 1948, 1947, 1946, 1945, 1944, 1942, 1940, 1939, 1938, 1937, 1936, 1935, 1934, 1933, 1932, 1931, 1930, 1929, 1928, 1927, 1926, 1925, 1924, 1923, 1921, 1920
201 W 48TH ST	2012, 2007, 2004, 2003, 2001, 2000, 1999, 1996, 1995, 1992, 1990, 1986, 1985, 1981, 1980, 1976, 1975, 1972, 1971, 1970, 1969, 1967, 1966, 1965, 1964, 1962, 1961, 1960, 1958, 1957, 1956, 1955, 1954, 1952, 1951, 1950, 1949, 1948, 1947, 1946, 1945, 1944, 1942, 1940, 1939, 1938, 1937, 1936, 1935, 1934, 1933, 1932, 1931, 1930, 1929, 1928, 1927, 1926, 1925, 1924, 1923, 1921, 1920

Address Researched	Address Not Identified in Research Source
210 W 48TH ST	2012, 2007, 2004, 2003, 2001, 1999, 1996, 1995, 1992, 1990, 1986, 1981, 1976, 1972, 1971, 1970, 1969, 1967, 1966, 1965, 1962, 1961, 1958, 1957, 1956, 1955, 1954, 1952, 1951, 1950, 1949, 1948, 1947, 1946, 1945, 1944, 1942, 1940, 1939, 1938, 1937, 1936, 1935, 1934, 1933, 1932, 1931, 1930, 1929, 1928, 1927, 1926, 1925, 1924, 1923, 1921, 1920
211 48TH W	2012, 2007, 2006, 2004, 2003, 2001, 1999, 1996, 1995, 1992, 1991, 1990, 1986, 1985, 1981, 1980, 1976, 1975, 1972, 1971, 1970, 1969, 1967, 1966, 1965, 1964, 1963, 1962, 1961, 1960, 1958, 1957, 1956, 1955, 1954, 1952, 1951, 1950, 1949, 1948, 1947, 1946, 1945, 1944, 1942, 1940, 1939, 1938, 1937, 1936, 1935, 1934, 1933, 1932, 1931, 1930, 1929, 1928, 1927, 1926, 1925, 1924, 1923, 1921, 1920
211 W 48TH ST	2012, 2007, 2004, 2003, 2001, 2000, 1999, 1996, 1995, 1992, 1990, 1986, 1981, 1980, 1976, 1975, 1972, 1971, 1970, 1969, 1967, 1966, 1965, 1964, 1962, 1961, 1960, 1958, 1957, 1956, 1955, 1954, 1952, 1951, 1950, 1949, 1948, 1947, 1946, 1945, 1944, 1942, 1940, 1939, 1938, 1937, 1936, 1935, 1934, 1933, 1932, 1931, 1930, 1929, 1928, 1927, 1926, 1925, 1924, 1923, 1921, 1920
220 W 48TH ST	2012, 2007, 2004, 2003, 2001, 1999, 1996, 1995, 1992, 1990, 1986, 1981, 1976, 1972, 1971, 1970, 1969, 1967, 1966, 1965, 1962, 1961, 1960, 1958, 1957, 1956, 1955, 1954, 1952, 1951, 1950, 1949, 1948, 1947, 1946, 1945, 1944, 1942, 1940, 1939, 1938, 1937, 1936, 1935, 1934, 1933, 1932, 1931, 1930, 1929, 1928, 1927, 1926, 1925, 1924, 1923, 1921, 1920
221 48TH W	2012, 2007, 2006, 2004, 2003, 2001, 1999, 1996, 1995, 1992, 1991, 1990, 1986, 1985, 1981, 1980, 1976, 1975, 1972, 1971, 1970, 1969, 1967, 1966, 1965, 1964, 1963, 1962, 1961, 1960, 1958, 1957, 1956, 1955, 1954, 1952, 1951, 1950, 1949, 1948, 1947, 1946, 1945, 1944, 1942, 1940, 1939, 1938, 1937, 1936, 1935, 1934, 1933, 1932, 1931, 1930, 1929, 1928, 1927, 1926, 1925, 1924, 1923, 1921, 1920
221 W 48TH ST	2012, 2007, 2004, 2003, 2001, 2000, 1999, 1996, 1995, 1992, 1991, 1990, 1986, 1985, 1981, 1976, 1975, 1972, 1971, 1970, 1969, 1967, 1966, 1965, 1964, 1962, 1961, 1960, 1958, 1957, 1956, 1955, 1954, 1952, 1951, 1950, 1949, 1948, 1947, 1946, 1945, 1944, 1942, 1940, 1939, 1938, 1937, 1936, 1935, 1934, 1933, 1932, 1931, 1930, 1929, 1928, 1927, 1926, 1925, 1924, 1923, 1921, 1920
221 W 48TH ST	2012, 2006, 2004, 2003, 2001, 2000, 1999, 1996, 1995, 1992, 1991, 1990, 1986, 1985, 1981, 1980, 1976, 1975, 1972, 1971, 1970, 1969, 1967, 1966, 1965, 1964, 1963, 1962, 1961, 1960, 1958, 1957, 1956, 1955, 1954, 1952, 1951, 1950, 1949, 1948, 1947, 1946, 1945, 1944, 1942, 1940, 1939, 1938, 1937, 1936, 1935, 1934, 1933, 1932, 1931, 1930, 1929, 1928, 1927, 1926, 1925, 1924, 1923, 1921, 1920
230 W 48TH ST	2012, 2007, 2004, 2003, 2001, 1999, 1996, 1995, 1992, 1991, 1990, 1986, 1985, 1981, 1980, 1976, 1972, 1971, 1970, 1969, 1967, 1966, 1965, 1962, 1961, 1958, 1957, 1956, 1955, 1954, 1952, 1951, 1950, 1949, 1948, 1947, 1946, 1945, 1944, 1942, 1940, 1939, 1938, 1937, 1936, 1935, 1934, 1933, 1932, 1931, 1930, 1929, 1928, 1927, 1926, 1925, 1924, 1923, 1921, 1920
231 48TH W	2012, 2007, 2006, 2004, 2003, 2001, 1999, 1996, 1995, 1992, 1991, 1990, 1986, 1985, 1981, 1980, 1976, 1975, 1972, 1971, 1970, 1969, 1967, 1966, 1965, 1964, 1963, 1962, 1961, 1960, 1958, 1957, 1956, 1955, 1954, 1952, 1951, 1950, 1949, 1948, 1947, 1946, 1945, 1944, 1942, 1940, 1939, 1938, 1937, 1936, 1935, 1934, 1933, 1932, 1931, 1930, 1929, 1928, 1927, 1926, 1925, 1924, 1923, 1921, 1920
231 W 48TH ST	2012, 2007, 2004, 2003, 2001, 2000, 1999, 1996, 1995, 1992, 1990, 1986, 1981, 1976, 1972, 1971, 1970, 1969, 1967, 1966, 1965, 1962, 1961, 1960, 1958, 1957, 1956, 1955, 1954, 1952, 1951, 1950, 1949, 1948, 1947, 1946, 1945, 1944, 1942, 1940, 1939, 1938, 1937, 1936, 1935, 1934, 1933, 1932, 1931, 1930, 1929, 1928, 1927, 1926, 1925, 1924, 1923, 1921, 1920
240 W 48TH ST	2012, 2007, 2004, 2003, 2001, 1999, 1996, 1995, 1992, 1991, 1990, 1986, 1985, 1981, 1980, 1976, 1975, 1972, 1971, 1970, 1969, 1967, 1966, 1965, 1964, 1962, 1961, 1960, 1958, 1957, 1956, 1955, 1954, 1952, 1951, 1950, 1949, 1948, 1947, 1946, 1945, 1944, 1942, 1940, 1939, 1938, 1937, 1936, 1935, 1934, 1933, 1932, 1931, 1930, 1929, 1928, 1927, 1926, 1925, 1924, 1923, 1921, 1920
241 48TH W	2012, 2007, 2006, 2004, 2003, 2001, 1999, 1996, 1995, 1992, 1991, 1990, 1986, 1985, 1981, 1980, 1976, 1975, 1972, 1971, 1970, 1969, 1967, 1966, 1965, 1964, 1963, 1962, 1961, 1960, 1958, 1957, 1956, 1955, 1954, 1952, 1951, 1950, 1949, 1948, 1947, 1946, 1945, 1944, 1942, 1940, 1939, 1938, 1937, 1936, 1935, 1934, 1933, 1932, 1931, 1930, 1929, 1928, 1927, 1926, 1925, 1924, 1923, 1921, 1920

Address Researched	Address Not Identified in Research Source
241 W 48TH ST	2012, 2007, 2004, 2003, 2001, 2000, 1999, 1996, 1995, 1992, 1991, 1990, 1986, 1981, 1976, 1972, 1971, 1970, 1969, 1967, 1966, 1965, 1964, 1962, 1961, 1960, 1958, 1957, 1956, 1955, 1954, 1952, 1951, 1950, 1949, 1948, 1947, 1946, 1945, 1944, 1942, 1940, 1939, 1938, 1937, 1936, 1935, 1934, 1933, 1932, 1931, 1930, 1929, 1928, 1927, 1926, 1925, 1924, 1923, 1921, 1920
245 1/2 W 48TH	2012, 2007, 2006, 2004, 2003, 2001, 2000, 1999, 1996, 1995, 1992, 1991, 1986, 1985, 1980, 1976, 1975, 1972, 1971, 1970, 1969, 1967, 1966, 1965, 1964, 1963, 1962, 1961, 1960, 1958, 1957, 1956, 1955, 1954, 1952, 1951, 1950, 1949, 1948, 1947, 1946, 1945, 1944, 1942, 1940, 1939, 1938, 1937, 1936, 1935, 1934, 1933, 1932, 1931, 1930, 1929, 1928, 1927, 1926, 1925, 1924, 1923, 1921, 1920
4600 PACIFIC AVE	2012, 2007, 2004, 2003, 2001, 1999, 1996, 1995, 1992, 1991, 1990, 1986, 1985, 1981, 1976, 1975, 1972, 1971, 1970, 1967, 1966, 1965, 1964, 1963, 1962, 1961, 1960, 1958, 1957, 1956, 1955, 1954, 1952, 1951, 1950, 1949, 1948, 1947, 1946, 1945, 1944, 1942, 1940, 1939, 1938, 1937, 1936, 1935, 1934, 1933, 1932, 1931, 1930, 1929, 1928, 1927, 1926, 1925, 1924, 1923, 1921, 1920
4602 PACIFIC AVE	2012, 2007, 2004, 2003, 2001, 2000, 1999, 1996, 1995, 1992, 1991, 1990, 1986, 1985, 1981, 1980, 1976, 1975, 1972, 1971, 1970, 1969, 1967, 1966, 1965, 1964, 1963, 1962, 1961, 1960, 1958, 1957, 1956, 1955, 1954, 1952, 1951, 1950, 1949, 1948, 1947, 1946, 1945, 1944, 1942, 1940, 1939, 1938, 1937, 1936, 1935, 1934, 1933, 1932, 1931, 1930, 1929, 1928, 1927, 1926, 1925, 1924, 1923, 1921, 1920
4610 PACIFIC AVE	2012, 2007, 2004, 2003, 2001, 1999, 1996, 1995, 1992, 1991, 1990, 1986, 1985, 1981, 1980, 1976, 1975, 1972, 1971, 1970, 1969, 1967, 1966, 1965, 1964, 1963, 1962, 1961, 1960, 1958, 1957, 1956, 1955, 1954, 1952, 1951, 1950, 1949, 1948, 1947, 1946, 1945, 1944, 1942, 1940, 1939, 1938, 1937, 1936, 1935, 1934, 1933, 1932, 1931, 1930, 1929, 1928, 1927, 1926, 1925, 1924, 1923, 1921, 1920
4621 PACIFIC CT	2012, 2007, 2006, 2004, 2003, 2001, 2000, 1999, 1996, 1995, 1992, 1991, 1990, 1986, 1985, 1981, 1980, 1976, 1975, 1972, 1971, 1970, 1969, 1967, 1966, 1965, 1964, 1963, 1962, 1961, 1960, 1958, 1957, 1956, 1955, 1952, 1951, 1950, 1949, 1948, 1947, 1946, 1945, 1944, 1942, 1940, 1939, 1938, 1937, 1936, 1935, 1934, 1933, 1932, 1931, 1930, 1929, 1928, 1927, 1926, 1925, 1924, 1923, 1921, 1920
4626 VIRGINIA AVE	2012, 2007, 2006, 2004, 2003, 2001, 2000, 1999, 1996, 1995, 1992, 1991, 1990, 1986, 1985, 1981, 1980, 1976, 1975, 1972, 1971, 1970, 1969, 1967, 1966, 1965, 1964, 1962, 1961, 1960, 1958, 1957, 1956, 1955, 1954, 1952, 1951, 1950, 1949, 1948, 1947, 1946, 1945, 1944, 1942, 1940, 1939, 1938, 1937, 1936, 1935, 1934, 1933, 1932, 1931, 1930, 1929, 1928, 1927, 1926, 1925, 1924, 1923, 1921, 1920
4630 VIRGINIA AVE	2012, 2007, 2006, 2004, 2003, 2001, 2000, 1999, 1996, 1995, 1992, 1991, 1990, 1986, 1985, 1981, 1980, 1976, 1975, 1972, 1971, 1970, 1969, 1967, 1966, 1965, 1964, 1962, 1961, 1960, 1958, 1957, 1956, 1955, 1954, 1952, 1951, 1950, 1949, 1948, 1947, 1946, 1945, 1944, 1942, 1940, 1939, 1938, 1937, 1936, 1935, 1934, 1933, 1932, 1931, 1930, 1929, 1928, 1927, 1926, 1925, 1924, 1923, 1921, 1920
4630 VIRGINIA PL	2012, 2007, 2006, 2004, 2003, 2001, 2000, 1999, 1996, 1995, 1992, 1991, 1990, 1986, 1981, 1976, 1975, 1972, 1971, 1970, 1969, 1967, 1966, 1965, 1964, 1963, 1962, 1961, 1960, 1958, 1957, 1956, 1955, 1954, 1952, 1951, 1950, 1949, 1948, 1947, 1946, 1945, 1944, 1942, 1940, 1939, 1938, 1937, 1936, 1935, 1934, 1933, 1932, 1931, 1930, 1929, 1928, 1927, 1926, 1925, 1924, 1923, 1921, 1920
4640 VIRGINIA AVE	2012, 2007, 2006, 2004, 2003, 2001, 2000, 1999, 1996, 1995, 1992, 1991, 1990, 1986, 1985, 1981, 1980, 1976, 1975, 1972, 1971, 1970, 1969, 1967, 1966, 1965, 1964, 1962, 1961, 1960, 1958, 1957, 1956, 1955, 1954, 1952, 1951, 1950, 1949, 1948, 1947, 1946, 1945, 1944, 1942, 1940, 1939, 1938, 1937, 1936, 1935, 1934, 1933, 1932, 1931, 1930, 1929, 1928, 1927, 1926, 1925, 1924, 1923, 1921, 1920
4641 VIRGINIA PL	2012, 2007, 2006, 2004, 2003, 2001, 2000, 1999, 1996, 1995, 1992, 1991, 1990, 1986, 1981, 1980, 1976, 1975, 1972, 1971, 1970, 1969, 1967, 1966, 1965, 1964, 1963, 1962, 1961, 1960, 1958, 1957, 1956, 1955, 1954, 1952, 1951, 1950, 1949, 1948, 1947, 1946, 1945, 1944, 1942, 1940, 1939, 1938, 1937, 1936, 1935, 1934, 1933, 1932, 1931, 1930, 1929, 1928, 1927, 1926, 1925, 1924, 1923, 1921, 1920
4675 VIRGINIA AVE	2012, 2007, 2004, 2003, 2001, 1999, 1996, 1992, 1990, 1986, 1985, 1981, 1980, 1976, 1975, 1972, 1971, 1970, 1967, 1966, 1965, 1964, 1962, 1961, 1960, 1958, 1956, 1955, 1954, 1951, 1950, 1949, 1948, 1947, 1946, 1945, 1944, 1942, 1940, 1939, 1938, 1937, 1936, 1935, 1934, 1933, 1932, 1931, 1930, 1929, 1928, 1927, 1926, 1925, 1924, 1923, 1921, 1920

Address Researched	Address Not Identified in Research Source
4677 VIRGINIA AVE	2012, 2007, 2006, 2004, 2003, 2001, 1999, 1996, 1995, 1992, 1991, 1990, 1986, 1981, 1976, 1972, 1971, 1970, 1967, 1966, 1965, 1964, 1962, 1961, 1960, 1958, 1956, 1955, 1954, 1952, 1951, 1950, 1949, 1948, 1947, 1946, 1945, 1944, 1942, 1940, 1939, 1938, 1937, 1936, 1935, 1934, 1933, 1932, 1931, 1930, 1929, 1928, 1927, 1926, 1925, 1924, 1923, 1921, 1920
4679 VIRGINIA AVE	2012, 2007, 2006, 2004, 2003, 2001, 1999, 1996, 1992, 1990, 1986, 1981, 1980, 1976, 1972, 1971, 1970, 1967, 1966, 1965, 1964, 1962, 1961, 1960, 1958, 1957, 1956, 1955, 1954, 1952, 1951, 1950, 1949, 1948, 1947, 1946, 1945, 1944, 1942, 1940, 1939, 1938, 1937, 1936, 1935, 1934, 1933, 1932, 1931, 1930, 1929, 1928, 1927, 1926, 1925, 1924, 1923, 1921, 1920
4680 VIRGINIA AVE	2012, 2007, 2006, 2004, 2003, 2001, 1999, 1996, 1995, 1992, 1991, 1990, 1986, 1985, 1981, 1980, 1976, 1975, 1972, 1971, 1970, 1969, 1967, 1966, 1965, 1964, 1963, 1962, 1961, 1960, 1958, 1957, 1956, 1955, 1954, 1952, 1951, 1950, 1949, 1948, 1947, 1946, 1945, 1944, 1942, 1940, 1939, 1938, 1937, 1936, 1935, 1934, 1933, 1932, 1931, 1930, 1929, 1928, 1927, 1926, 1925, 1924, 1923, 1921, 1920
4681 VIRGINIA AVE	2012, 2007, 2006, 2004, 2003, 2001, 2000, 1999, 1996, 1995, 1992, 1991, 1990, 1986, 1985, 1981, 1980, 1976, 1975, 1972, 1971, 1970, 1969, 1967, 1966, 1965, 1964, 1962, 1961, 1960, 1958, 1957, 1956, 1955, 1954, 1952, 1951, 1950, 1949, 1948, 1947, 1946, 1945, 1944, 1942, 1940, 1939, 1938, 1937, 1936, 1935, 1934, 1933, 1932, 1931, 1930, 1929, 1928, 1927, 1926, 1925, 1924, 1923, 1921, 1920
4681 VIRGINIA PL	2012, 2007, 2006, 2004, 2003, 2001, 2000, 1999, 1996, 1995, 1992, 1991, 1990, 1986, 1985, 1981, 1980, 1976, 1972, 1971, 1970, 1969, 1967, 1966, 1965, 1964, 1963, 1962, 1961, 1960, 1958, 1957, 1956, 1955, 1954, 1952, 1951, 1950, 1949, 1948, 1947, 1946, 1945, 1944, 1942, 1940, 1939, 1938, 1937, 1936, 1935, 1934, 1933, 1932, 1931, 1930, 1929, 1928, 1927, 1926, 1925, 1924, 1923, 1921, 1920
4700 PACIFIC AVE	2012, 2007, 2006, 2004, 2003, 2001, 2000, 1999, 1996, 1995, 1992, 1991, 1990, 1986, 1985, 1981, 1980, 1976, 1975, 1972, 1971, 1970, 1969, 1967, 1966, 1965, 1964, 1962, 1961, 1960, 1958, 1957, 1956, 1955, 1954, 1951, 1950, 1949, 1947, 1946, 1945, 1944, 1942, 1940, 1939, 1938, 1937, 1936, 1935, 1934, 1933, 1932, 1931, 1930, 1929, 1928, 1927, 1926, 1925, 1924, 1923, 1921, 1920
4700 VIRGINIA AVE	2012, 2007, 2006, 2004, 2003, 2001, 1999, 1996, 1995, 1992, 1991, 1990, 1986, 1985, 1981, 1980, 1976, 1975, 1972, 1971, 1970, 1969, 1967, 1966, 1965, 1964, 1963, 1962, 1961, 1960, 1958, 1957, 1956, 1955, 1954, 1952, 1951, 1950, 1949, 1948, 1947, 1946, 1945, 1944, 1942, 1940, 1939, 1938, 1937, 1936, 1935, 1934, 1933, 1932, 1931, 1930, 1929, 1928, 1927, 1926, 1925, 1924, 1923, 1921, 1920
4703 PACIFIC AVE	2012, 2007, 2006, 2004, 2003, 2001, 2000, 1999, 1996, 1995, 1992, 1991, 1990, 1986, 1985, 1981, 1980, 1976, 1975, 1972, 1971, 1970, 1969, 1967, 1966, 1965, 1964, 1963, 1962, 1961, 1960, 1958, 1956, 1955, 1954, 1952, 1951, 1950, 1949, 1948, 1947, 1946, 1945, 1944, 1942, 1940, 1939, 1938, 1937, 1936, 1935, 1934, 1933, 1932, 1931, 1930, 1929, 1928, 1927, 1926, 1925, 1924, 1923, 1921, 1920
4727 VIRGINIA AVE	2012, 2007, 2006, 2004, 2003, 2001, 2000, 1999, 1996, 1995, 1992, 1991, 1990, 1986, 1985, 1981, 1980, 1976, 1975, 1972, 1971, 1970, 1969, 1967, 1966, 1965, 1964, 1963, 1962, 1961, 1960, 1958, 1957, 1956, 1955, 1954, 1952, 1951, 1950, 1949, 1948, 1947, 1946, 1945, 1944, 1942, 1940, 1939, 1938, 1937, 1936, 1935, 1934, 1933, 1932, 1931, 1930, 1929, 1928, 1927, 1926, 1925, 1923, 1921, 1920
4733 OREGON AVE	2012, 2007, 2006, 2004, 2003, 2001, 2000, 1999, 1996, 1995, 1992, 1991, 1990, 1986, 1985, 1981, 1976, 1975, 1972, 1971, 1970, 1969, 1967, 1966, 1965, 1964, 1963, 1962, 1961, 1960, 1958, 1957, 1956, 1955, 1954, 1952, 1951, 1950, 1949, 1948, 1947, 1946, 1945, 1944, 1942, 1940, 1939, 1938, 1937, 1936, 1935, 1934, 1933, 1932, 1931, 1930, 1929, 1928, 1927, 1926, 1925, 1924, 1923, 1921, 1920
4745 PACIFIC AVE	2012, 2007, 2004, 2003, 2001, 1999, 1996, 1995, 1992, 1991, 1990, 1986, 1985, 1981, 1980, 1976, 1972, 1971, 1970, 1967, 1966, 1965, 1964, 1962, 1961, 1960, 1958, 1957, 1956, 1955, 1954, 1952, 1951, 1950, 1949, 1948, 1947, 1946, 1945, 1944, 1942, 1940, 1939, 1938, 1937, 1936, 1935, 1934, 1933, 1932, 1931, 1930, 1929, 1928, 1927, 1926, 1925, 1924, 1923, 1921, 1920
4751 PACIFIC AVE	2012, 2007, 2004, 2003, 2001, 1999, 1996, 1995, 1992, 1991, 1990, 1986, 1985, 1981, 1980, 1976, 1975, 1972, 1971, 1970, 1967, 1966, 1965, 1964, 1962, 1961, 1960, 1958, 1956, 1955, 1954, 1951, 1950, 1949, 1948, 1947, 1946, 1945, 1944, 1942, 1940, 1939, 1938, 1937, 1936, 1935, 1934, 1933, 1932, 1931, 1930, 1929, 1928, 1927, 1926, 1925, 1924, 1923, 1921, 1920

Address Researched	Address Not Identified in Research Source
4758 DAISY AVE	2012, 2007, 2004, 2003, 2001, 1999, 1996, 1995, 1992, 1991, 1990, 1986, 1985, 1981, 1980, 1976, 1972, 1971, 1970, 1967, 1966, 1965, 1963, 1962, 1961, 1960, 1958, 1957, 1956, 1955, 1954, 1952, 1951, 1950, 1949, 1948, 1947, 1946, 1945, 1944, 1942, 1940, 1939, 1938, 1937, 1936, 1935, 1934, 1933, 1932, 1931, 1930, 1929, 1928, 1927, 1926, 1925, 1924, 1923, 1921, 1920
4760 DAISY AVE	2012, 2007, 2004, 2003, 2001, 1999, 1996, 1995, 1992, 1991, 1990, 1986, 1985, 1981, 1980, 1976, 1972, 1971, 1970, 1967, 1966, 1965, 1964, 1963, 1962, 1961, 1958, 1956, 1955, 1954, 1951, 1949, 1947, 1946, 1945, 1942, 1940, 1938, 1937, 1936, 1934, 1933, 1932, 1931, 1930, 1929, 1928, 1927, 1926, 1925, 1924, 1923, 1921, 1920
4760 PACIFIC AVE	2012, 2007, 2004, 2003, 2001, 1999, 1996, 1995, 1992, 1991, 1990, 1986, 1981, 1976, 1972, 1971, 1970, 1967, 1966, 1965, 1964, 1962, 1961, 1960, 1958, 1957, 1956, 1955, 1954, 1951, 1950, 1949, 1947, 1946, 1945, 1944, 1942, 1940, 1939, 1938, 1937, 1936, 1935, 1934, 1933, 1932, 1931, 1930, 1929, 1928, 1927, 1926, 1925, 1924, 1923, 1921, 1920
4760 PACIFIC AVE	2012, 2006, 2004, 2003, 2001, 2000, 1999, 1996, 1995, 1992, 1991, 1990, 1986, 1985, 1981, 1980, 1976, 1975, 1972, 1971, 1970, 1969, 1967, 1966, 1965, 1964, 1963, 1962, 1961, 1960, 1958, 1957, 1956, 1955, 1954, 1952, 1951, 1950, 1949, 1948, 1947, 1946, 1945, 1944, 1942, 1940, 1939, 1938, 1937, 1936, 1935, 1934, 1933, 1932, 1931, 1930, 1929, 1928, 1927, 1926, 1925, 1924, 1923, 1921, 1920
4761 DAISY AVE	2012, 2007, 2004, 2003, 2001, 1999, 1996, 1995, 1992, 1991, 1990, 1986, 1985, 1981, 1980, 1976, 1972, 1971, 1970, 1967, 1966, 1965, 1962, 1961, 1958, 1956, 1955, 1954, 1951, 1949, 1948, 1947, 1946, 1945, 1944, 1942, 1940, 1939, 1938, 1937, 1936, 1935, 1934, 1933, 1932, 1931, 1930, 1929, 1928, 1927, 1926, 1925, 1924, 1923, 1921, 1920
4792 VIRGINIA AVE	2012, 2007, 2004, 2003, 2001, 1999, 1996, 1995, 1992, 1990, 1986, 1981, 1976, 1972, 1971, 1970, 1967, 1966, 1965, 1964, 1962, 1961, 1960, 1958, 1956, 1955, 1954, 1951, 1950, 1949, 1948, 1947, 1946, 1945, 1944, 1942, 1940, 1939, 1938, 1937, 1936, 1935, 1934, 1933, 1932, 1931, 1930, 1929, 1928, 1927, 1926, 1925, 1924, 1923, 1921, 1920
4765 PACIFIC AVE	2012, 2007, 2004, 2003, 2001, 1999, 1996, 1995, 1992, 1990, 1986, 1981, 1976, 1972, 1971, 1970, 1967, 1966, 1965, 1964, 1963, 1962, 1961, 1960, 1958, 1957, 1956, 1955, 1954, 1952, 1951, 1950, 1949, 1948, 1947, 1946, 1945, 1944, 1942, 1940, 1939, 1938, 1937, 1936, 1935, 1934, 1933, 1932, 1931, 1930, 1929, 1928, 1927, 1926, 1925, 1924, 1923, 1921, 1920
4766 PACIFIC AVE	2012, 2007, 2004, 2003, 2001, 1999, 1996, 1995, 1992, 1991, 1990, 1986, 1985, 1981, 1976, 1972, 1971, 1970, 1967, 1966, 1965, 1964, 1962, 1961, 1960, 1958, 1957, 1956, 1955, 1954, 1951, 1950, 1949, 1947, 1946, 1945, 1944, 1942, 1940, 1939, 1938, 1937, 1936, 1935, 1934, 1933, 1932, 1931, 1930, 1929, 1928, 1927, 1926, 1925, 1924, 1923, 1921, 1920
4766 PACIFIC LN	2012, 2007, 2006, 2004, 2003, 2001, 2000, 1999, 1996, 1995, 1992, 1991, 1990, 1986, 1985, 1981, 1980, 1976, 1975, 1972, 1971, 1970, 1969, 1967, 1966, 1965, 1964, 1963, 1962, 1961, 1958, 1956, 1955, 1954, 1952, 1951, 1950, 1949, 1948, 1947, 1946, 1945, 1944, 1942, 1940, 1939, 1938, 1937, 1936, 1935, 1934, 1933, 1932, 1931, 1930, 1929, 1928, 1927, 1926, 1925, 1924, 1923, 1921, 1920
4767 VIRGINIA AVE	2012, 2007, 2004, 2003, 2001, 1999, 1996, 1995, 1992, 1991, 1990, 1986, 1985, 1981, 1976, 1975, 1972, 1971, 1970, 1969, 1967, 1966, 1965, 1964, 1963, 1962, 1961, 1960, 1958, 1957, 1956, 1955, 1954, 1952, 1951, 1950, 1949, 1948, 1947, 1946, 1945, 1944, 1942, 1940, 1939, 1938, 1937, 1936, 1935, 1934, 1933, 1932, 1931, 1930, 1929, 1928, 1927, 1926, 1925, 1924, 1923, 1921, 1920
4768 DAISY AVE	2012, 2007, 2004, 2003, 2001, 1999, 1996, 1995, 1992, 1991, 1990, 1986, 1985, 1981, 1980, 1976, 1972, 1971, 1970, 1967, 1966, 1965, 1962, 1961, 1960, 1958, 1957, 1956, 1955, 1954, 1952, 1951, 1950, 1949, 1948, 1947, 1946, 1945, 1944, 1942, 1940, 1939, 1938, 1937, 1936, 1935, 1934, 1933, 1932, 1931, 1930, 1929, 1928, 1927, 1926, 1925, 1924, 1923, 1921, 1920
4769 VIRGINIA AVE	2012, 2007, 2006, 2004, 2003, 2001, 2000, 1999, 1996, 1995, 1992, 1991, 1990, 1986, 1981, 1976, 1972, 1971, 1970, 1969, 1967, 1966, 1965, 1964, 1963, 1962, 1961, 1960, 1958, 1957, 1956, 1955, 1954, 1952, 1951, 1950, 1949, 1948, 1947, 1946, 1945, 1944, 1942, 1940, 1939, 1938, 1937, 1936, 1935, 1934, 1933, 1932, 1931, 1930, 1929, 1928, 1927, 1926, 1925, 1924, 1923, 1921, 1920

Address Researched	Address Not Identified in Research Source
4769 VIRGINIA AVE	2012, 2006, 2004, 2003, 2001, 2000, 1999, 1996, 1995, 1992, 1991, 1990, 1986, 1985, 1981, 1980, 1976, 1975, 1972, 1971, 1970, 1969, 1967, 1966, 1965, 1964, 1963, 1962, 1961, 1960, 1958, 1957, 1956, 1955, 1954, 1952, 1951, 1950, 1949, 1948, 1947, 1946, 1945, 1944, 1942, 1940, 1939, 1938, 1937, 1936, 1935, 1934, 1933, 1932, 1931, 1930, 1929, 1928, 1927, 1926, 1925, 1924, 1923, 1921, 1920
4770 DAISY AVE	2012, 2007, 2004, 2003, 2001, 1999, 1996, 1995, 1992, 1991, 1990, 1986, 1985, 1981, 1980, 1976, 1975, 1972, 1971, 1970, 1967, 1966, 1965, 1962, 1961, 1960, 1958, 1957, 1956, 1955, 1954, 1952, 1951, 1950, 1949, 1948, 1947, 1946, 1945, 1944, 1942, 1940, 1939, 1938, 1937, 1936, 1935, 1934, 1933, 1932, 1930, 1929, 1928, 1927, 1926, 1925, 1924, 1923, 1921, 1920
4770 PACIFIC AVE	2012, 2007, 2006, 2004, 2003, 2001, 2000, 1999, 1996, 1995, 1992, 1991, 1990, 1986, 1985, 1981, 1980, 1976, 1975, 1972, 1971, 1970, 1967, 1966, 1965, 1964, 1963, 1962, 1961, 1960, 1958, 1957, 1956, 1955, 1954, 1952, 1951, 1950, 1949, 1948, 1947, 1946, 1945, 1944, 1942, 1940, 1939, 1938, 1937, 1936, 1935, 1934, 1933, 1932, 1931, 1930, 1929, 1928, 1927, 1926, 1925, 1924, 1923, 1921, 1920
4770 VIRGINIA AVE	2012, 2007, 2004, 2003, 2001, 1999, 1996, 1995, 1992, 1991, 1990, 1986, 1981, 1980, 1976, 1972, 1971, 1970, 1967, 1966, 1965, 1964, 1962, 1961, 1960, 1958, 1957, 1956, 1955, 1954, 1952, 1951, 1950, 1949, 1948, 1947, 1946, 1945, 1944, 1942, 1940, 1939, 1938, 1937, 1936, 1935, 1934, 1933, 1932, 1931, 1930, 1929, 1928, 1927, 1926, 1925, 1924, 1923, 1921, 1920
4773 PACIFIC AVE	2012, 2007, 2004, 2003, 2001, 1999, 1996, 1995, 1992, 1991, 1990, 1986, 1985, 1981, 1976, 1972, 1971, 1970, 1967, 1966, 1965, 1964, 1962, 1961, 1960, 1958, 1956, 1955, 1954, 1951, 1950, 1949, 1947, 1946, 1945, 1944, 1942, 1940, 1939, 1938, 1937, 1936, 1935, 1934, 1933, 1932, 1931, 1930, 1929, 1928, 1927, 1926, 1925, 1924, 1923, 1921, 1920
4773 PACIFIC LN	2012, 2007, 2006, 2004, 2003, 2001, 2000, 1999, 1996, 1995, 1992, 1991, 1990, 1986, 1985, 1981, 1980, 1976, 1975, 1972, 1971, 1970, 1969, 1967, 1966, 1965, 1963, 1962, 1961, 1958, 1956, 1955, 1954, 1952, 1951, 1950, 1949, 1948, 1947, 1946, 1945, 1944, 1942, 1940, 1939, 1938, 1937, 1936, 1935, 1934, 1933, 1932, 1931, 1930, 1929, 1928, 1927, 1926, 1925, 1924, 1923, 1921, 1920
4774 DAISY AVE	2012, 2007, 2004, 2003, 2001, 1999, 1996, 1995, 1992, 1991, 1990, 1986, 1985, 1981, 1976, 1972, 1971, 1970, 1967, 1966, 1965, 1962, 1961, 1960, 1958, 1956, 1955, 1954, 1952, 1951, 1950, 1949, 1948, 1947, 1946, 1945, 1944, 1942, 1940, 1939, 1938, 1937, 1936, 1935, 1934, 1933, 1932, 1931, 1930, 1929, 1928, 1927, 1926, 1925, 1924, 1923, 1921, 1920
4774 PACIFIC AVE	2012, 2007, 2004, 2003, 2001, 1999, 1996, 1995, 1992, 1991, 1990, 1986, 1981, 1976, 1975, 1972, 1971, 1970, 1967, 1966, 1965, 1964, 1962, 1961, 1960, 1958, 1957, 1956, 1955, 1954, 1951, 1950, 1949, 1947, 1946, 1945, 1942, 1940, 1939, 1938, 1937, 1936, 1935, 1934, 1933, 1932, 1931, 1930, 1929, 1928, 1927, 1926, 1925, 1924, 1923, 1921, 1920
4774 PACIFIC LN	2012, 2007, 2006, 2004, 2003, 2001, 2000, 1999, 1996, 1995, 1992, 1991, 1990, 1986, 1985, 1981, 1980, 1976, 1975, 1972, 1971, 1970, 1969, 1967, 1966, 1965, 1963, 1962, 1961, 1958, 1957, 1956, 1955, 1954, 1952, 1951, 1950, 1949, 1948, 1947, 1946, 1945, 1944, 1942, 1940, 1939, 1938, 1937, 1936, 1935, 1934, 1933, 1932, 1931, 1930, 1929, 1928, 1927, 1926, 1925, 1924, 1923, 1921, 1920
4775 VIRGINIA AVE	2012, 2007, 2004, 2003, 2001, 1999, 1996, 1995, 1992, 1990, 1986, 1981, 1976, 1975, 1972, 1971, 1970, 1967, 1966, 1965, 1964, 1962, 1961, 1960, 1958, 1956, 1955, 1954, 1951, 1950, 1949, 1947, 1946, 1945, 1942, 1940, 1938, 1937, 1936, 1934, 1933, 1932, 1931, 1930, 1929, 1928, 1927, 1926, 1925, 1924, 1923, 1921, 1920
4776 DAISY AVE	2012, 2007, 2006, 2004, 2003, 2001, 2000, 1999, 1996, 1995, 1992, 1991, 1990, 1986, 1985, 1981, 1976, 1972, 1971, 1970, 1967, 1966, 1965, 1964, 1962, 1961, 1960, 1958, 1956, 1955, 1954, 1952, 1951, 1950, 1949, 1948, 1947, 1946, 1945, 1944, 1942, 1940, 1939, 1938, 1937, 1936, 1935, 1934, 1933, 1932, 1931, 1930, 1929, 1928, 1927, 1926, 1925, 1924, 1923, 1921, 1920
4776 PACIFIC AVE	2012, 2007, 2004, 2003, 2001, 1999, 1996, 1995, 1992, 1991, 1990, 1986, 1985, 1981, 1976, 1972, 1971, 1970, 1967, 1966, 1965, 1964, 1962, 1961, 1960, 1958, 1957, 1956, 1955, 1954, 1952, 1951, 1950, 1949, 1948, 1947, 1946, 1945, 1944, 1942, 1940, 1939, 1938, 1937, 1936, 1935, 1934, 1933, 1932, 1931, 1930, 1929, 1928, 1927, 1926, 1925, 1924, 1923, 1921, 1920

Address Researched	Address Not Identified in Research Source
4776 PACIFIC AVE	2012, 2006, 2004, 2003, 2001, 2000, 1999, 1996, 1995, 1992, 1991, 1990, 1986, 1985, 1981, 1980, 1976, 1975, 1972, 1971, 1970, 1969, 1967, 1966, 1965, 1964, 1963, 1962, 1961, 1960, 1958, 1957, 1956, 1955, 1954, 1952, 1951, 1950, 1949, 1948, 1947, 1946, 1945, 1944, 1942, 1940, 1939, 1938, 1937, 1936, 1935, 1934, 1933, 1932, 1931, 1930, 1929, 1928, 1927, 1926, 1925, 1924, 1923, 1921, 1920
4776 PACIFIC LN	2012, 2007, 2006, 2004, 2003, 2001, 2000, 1999, 1996, 1995, 1992, 1991, 1990, 1986, 1985, 1981, 1980, 1976, 1975, 1972, 1971, 1970, 1969, 1967, 1966, 1965, 1964, 1963, 1962, 1961, 1958, 1957, 1956, 1955, 1954, 1952, 1951, 1950, 1949, 1948, 1947, 1946, 1945, 1944, 1942, 1940, 1939, 1938, 1937, 1936, 1935, 1934, 1933, 1932, 1931, 1930, 1929, 1928, 1927, 1926, 1925, 1924, 1923, 1921, 1920
4777 DAISY AVE	2012, 2007, 2004, 2003, 2001, 2000, 1999, 1996, 1992, 1991, 1990, 1986, 1985, 1981, 1976, 1975, 1972, 1971, 1970, 1967, 1966, 1965, 1962, 1961, 1958, 1956, 1955, 1954, 1951, 1949, 1947, 1946, 1945, 1942, 1940, 1938, 1937, 1936, 1934, 1933, 1932, 1931, 1930, 1929, 1928, 1927, 1926, 1925, 1924, 1923, 1921, 1920
4777 VIRGINIA AVE	2012, 2007, 2004, 2003, 2001, 1999, 1996, 1995, 1992, 1990, 1986, 1985, 1981, 1980, 1976, 1972, 1971, 1970, 1969, 1967, 1966, 1965, 1964, 1963, 1962, 1961, 1960, 1958, 1957, 1956, 1955, 1954, 1952, 1951, 1950, 1949, 1948, 1947, 1946, 1945, 1944, 1942, 1940, 1939, 1938, 1937, 1936, 1935, 1934, 1933, 1932, 1931, 1930, 1929, 1928, 1927, 1926, 1925, 1924, 1923, 1921, 1920
4781 DAISY AVE	2012, 2007, 2004, 2003, 2001, 1999, 1996, 1995, 1992, 1991, 1990, 1986, 1985, 1981, 1976, 1972, 1971, 1970, 1967, 1966, 1965, 1964, 1962, 1961, 1958, 1956, 1955, 1954, 1952, 1951, 1950, 1949, 1948, 1947, 1946, 1945, 1944, 1942, 1940, 1939, 1938, 1937, 1936, 1935, 1934, 1933, 1932, 1931, 1930, 1929, 1928, 1927, 1926, 1925, 1924, 1923, 1921, 1920
4781 PACIFIC AVE	2012, 2007, 2006, 2004, 2003, 2001, 2000, 1999, 1996, 1995, 1992, 1991, 1990, 1986, 1985, 1981, 1980, 1976, 1975, 1972, 1971, 1970, 1969, 1967, 1966, 1965, 1964, 1963, 1962, 1961, 1960, 1958, 1956, 1955, 1954, 1952, 1951, 1950, 1949, 1948, 1947, 1946, 1945, 1944, 1942, 1940, 1939, 1938, 1937, 1936, 1935, 1934, 1933, 1932, 1931, 1930, 1929, 1928, 1927, 1926, 1925, 1924, 1923, 1921, 1920
4783 PACIFIC AVE	2012, 2007, 2004, 2003, 2001, 1999, 1996, 1995, 1992, 1991, 1990, 1986, 1981, 1976, 1972, 1971, 1970, 1967, 1966, 1965, 1964, 1962, 1961, 1960, 1958, 1957, 1956, 1955, 1954, 1951, 1950, 1949, 1947, 1946, 1945, 1944, 1942, 1940, 1939, 1938, 1937, 1936, 1935, 1934, 1933, 1932, 1931, 1930, 1929, 1928, 1927, 1926, 1925, 1924, 1923, 1921, 1920
4783 PACIFIC AVE	2007, 2006, 2004, 2003, 2001, 2000, 1999, 1996, 1995, 1992, 1991, 1990, 1986, 1985, 1981, 1980, 1976, 1975, 1972, 1971, 1970, 1969, 1967, 1966, 1965, 1964, 1963, 1962, 1961, 1960, 1958, 1957, 1956, 1955, 1954, 1952, 1951, 1950, 1949, 1948, 1947, 1946, 1945, 1944, 1942, 1940, 1939, 1938, 1937, 1936, 1935, 1934, 1933, 1932, 1931, 1930, 1929, 1928, 1927, 1926, 1925, 1924, 1923, 1921, 1920
4783 PACIFIC LN	2012, 2007, 2006, 2004, 2003, 2001, 2000, 1999, 1996, 1995, 1992, 1991, 1990, 1986, 1985, 1981, 1980, 1976, 1975, 1972, 1971, 1970, 1969, 1967, 1966, 1965, 1963, 1962, 1961, 1958, 1957, 1956, 1955, 1954, 1952, 1951, 1950, 1949, 1948, 1947, 1946, 1945, 1944, 1942, 1940, 1939, 1938, 1937, 1936, 1935, 1934, 1933, 1932, 1931, 1930, 1929, 1928, 1927, 1926, 1925, 1924, 1923, 1921, 1920
4783 VIRGINIA AVE	2012, 2007, 2004, 2003, 2001, 1999, 1996, 1992, 1991, 1990, 1986, 1981, 1980, 1976, 1972, 1971, 1970, 1967, 1966, 1965, 1964, 1962, 1961, 1960, 1958, 1957, 1956, 1955, 1954, 1952, 1951, 1950, 1949, 1948, 1947, 1946, 1945, 1944, 1942, 1940, 1939, 1938, 1937, 1936, 1935, 1934, 1933, 1932, 1931, 1930, 1929, 1928, 1927, 1926, 1925, 1924, 1923, 1921, 1920
4784 DAISY AVE	2012, 2007, 2004, 2003, 2001, 1999, 1996, 1995, 1992, 1990, 1986, 1985, 1981, 1980, 1976, 1975, 1972, 1971, 1970, 1969, 1967, 1966, 1965, 1964, 1963, 1962, 1961, 1960, 1958, 1957, 1956, 1955, 1954, 1952, 1951, 1950, 1949, 1948, 1947, 1946, 1945, 1944, 1942, 1940, 1939, 1938, 1937, 1936, 1935, 1934, 1933, 1932, 1931, 1930, 1929, 1928, 1927, 1926, 1925, 1924, 1923, 1921, 1920
4784 VIRGINIA AVE	2012, 2007, 2004, 2003, 2001, 1999, 1996, 1995, 1992, 1991, 1990, 1986, 1985, 1981, 1980, 1976, 1972, 1971, 1970, 1967, 1966, 1965, 1964, 1962, 1961, 1960, 1958, 1956, 1955, 1954, 1952, 1951, 1950, 1949, 1948, 1947, 1946, 1945, 1944, 1942, 1940, 1939, 1938, 1937, 1936, 1935, 1934, 1933, 1932, 1931, 1930, 1929, 1928, 1927, 1926, 1925, 1924, 1923, 1921, 1920

Address Researched	Address Not Identified in Research Source
4785 PACIFIC AVE	2012, 2007, 2004, 2003, 2001, 1999, 1996, 1995, 1992, 1991, 1990, 1986, 1981, 1976, 1972, 1971, 1970, 1969, 1967, 1966, 1965, 1964, 1963, 1962, 1961, 1960, 1958, 1957, 1956, 1955, 1954, 1952, 1951, 1950, 1949, 1948, 1947, 1946, 1945, 1944, 1942, 1940, 1939, 1938, 1937, 1936, 1935, 1934, 1933, 1932, 1931, 1930, 1929, 1928, 1927, 1926, 1925, 1924, 1923, 1921, 1920
4785 VIRGINIA AVE	2012, 2007, 2004, 2003, 2001, 1999, 1996, 1995, 1992, 1990, 1986, 1985, 1981, 1980, 1976, 1975, 1972, 1971, 1970, 1967, 1966, 1965, 1964, 1962, 1961, 1960, 1958, 1956, 1955, 1954, 1951, 1950, 1949, 1947, 1946, 1945, 1944, 1942, 1940, 1939, 1938, 1937, 1936, 1935, 1934, 1933, 1932, 1931, 1930, 1929, 1928, 1927, 1926, 1925, 1924, 1923, 1921, 1920
4788 PACIFIC AVE	2012, 2007, 2004, 2003, 2001, 1999, 1996, 1995, 1992, 1990, 1986, 1985, 1981, 1976, 1972, 1971, 1970, 1967, 1966, 1965, 1964, 1962, 1961, 1960, 1958, 1957, 1956, 1955, 1954, 1952, 1951, 1950, 1949, 1948, 1947, 1946, 1945, 1944, 1942, 1940, 1939, 1938, 1937, 1936, 1935, 1934, 1933, 1932, 1931, 1930, 1929, 1928, 1927, 1926, 1925, 1924, 1923, 1921, 1920
4788 PACIFIC LN	2012, 2007, 2006, 2004, 2003, 2001, 2000, 1999, 1996, 1995, 1992, 1991, 1990, 1986, 1985, 1981, 1980, 1976, 1975, 1972, 1971, 1970, 1969, 1967, 1966, 1965, 1963, 1962, 1961, 1958, 1957, 1956, 1955, 1954, 1952, 1951, 1950, 1949, 1948, 1947, 1946, 1945, 1944, 1942, 1940, 1939, 1938, 1937, 1936, 1935, 1934, 1933, 1932, 1931, 1930, 1929, 1928, 1927, 1926, 1925, 1924, 1923, 1921, 1920
4790 DAISY AVE	2012, 2007, 2004, 2003, 2001, 1999, 1996, 1992, 1991, 1990, 1986, 1985, 1981, 1980, 1976, 1975, 1972, 1971, 1970, 1967, 1966, 1965, 1964, 1962, 1961, 1960, 1958, 1956, 1955, 1954, 1952, 1951, 1950, 1949, 1948, 1947, 1946, 1945, 1944, 1942, 1940, 1939, 1938, 1937, 1936, 1935, 1934, 1933, 1932, 1931, 1930, 1929, 1928, 1927, 1926, 1925, 1924, 1923, 1921, 1920
4790 PACIFIC AVE	2012, 2007, 2004, 2003, 2001, 1999, 1996, 1995, 1992, 1991, 1990, 1986, 1981, 1976, 1972, 1971, 1970, 1967, 1966, 1965, 1964, 1962, 1961, 1960, 1958, 1956, 1955, 1954, 1951, 1950, 1949, 1947, 1946, 1945, 1942, 1940, 1939, 1938, 1937, 1936, 1935, 1934, 1933, 1932, 1931, 1930, 1929, 1928, 1927, 1926, 1925, 1924, 1923, 1921, 1920
4790 PACIFIC LN	2012, 2007, 2006, 2004, 2003, 2001, 2000, 1999, 1996, 1995, 1992, 1991, 1990, 1986, 1985, 1981, 1980, 1976, 1975, 1972, 1971, 1970, 1969, 1967, 1966, 1965, 1963, 1962, 1961, 1958, 1956, 1955, 1954, 1952, 1951, 1950, 1949, 1948, 1947, 1946, 1945, 1944, 1942, 1940, 1939, 1938, 1937, 1936, 1935, 1934, 1933, 1932, 1931, 1930, 1929, 1928, 1927, 1926, 1925, 1924, 1923, 1921, 1920
4792 DAISY AVE	2012, 2007, 2006, 2004, 2003, 2001, 2000, 1999, 1996, 1995, 1992, 1991, 1990, 1986, 1985, 1981, 1980, 1976, 1975, 1972, 1971, 1970, 1967, 1966, 1965, 1964, 1962, 1961, 1960, 1958, 1956, 1955, 1954, 1951, 1949, 1947, 1946, 1945, 1944, 1942, 1940, 1939, 1938, 1937, 1936, 1935, 1934, 1933, 1932, 1931, 1930, 1929, 1928, 1927, 1926, 1925, 1924, 1923, 1921, 1920
4793 PACIFIC AVE	2012, 2007, 2004, 2003, 2001, 1999, 1996, 1995, 1992, 1991, 1990, 1986, 1985, 1981, 1980, 1976, 1975, 1972, 1971, 1970, 1967, 1966, 1965, 1964, 1962, 1961, 1960, 1958, 1956, 1955, 1954, 1951, 1950, 1949, 1947, 1946, 1945, 1942, 1940, 1939, 1938, 1937, 1936, 1935, 1934, 1933, 1932, 1931, 1930, 1929, 1928, 1927, 1926, 1925, 1924, 1923, 1921, 1920
4793 PACIFIC LN	2012, 2007, 2006, 2004, 2003, 2001, 2000, 1999, 1996, 1995, 1992, 1991, 1990, 1986, 1985, 1981, 1980, 1976, 1975, 1972, 1971, 1970, 1969, 1967, 1966, 1965, 1964, 1963, 1962, 1961, 1958, 1957, 1956, 1955, 1954, 1952, 1951, 1950, 1949, 1948, 1947, 1946, 1945, 1944, 1942, 1940, 1939, 1938, 1937, 1936, 1935, 1934, 1933, 1932, 1931, 1930, 1929, 1928, 1927, 1926, 1925, 1924, 1923, 1921, 1920
4795 PACIFIC AVE	2012, 2007, 2006, 2004, 2003, 2001, 1999, 1996, 1995, 1992, 1991, 1990, 1986, 1985, 1981, 1980, 1976, 1975, 1972, 1971, 1970, 1969, 1967, 1966, 1965, 1964, 1962, 1961, 1960, 1958, 1957, 1956, 1955, 1954, 1951, 1950, 1949, 1947, 1946, 1945, 1942, 1940, 1938, 1937, 1936, 1935, 1934, 1933, 1932, 1931, 1930, 1929, 1928, 1927, 1926, 1925, 1924, 1923, 1921, 1920
4795 PACIFIC LN	2012, 2007, 2006, 2004, 2003, 2001, 2000, 1999, 1996, 1995, 1992, 1991, 1990, 1986, 1985, 1981, 1980, 1976, 1975, 1972, 1971, 1970, 1969, 1967, 1966, 1965, 1963, 1962, 1961, 1960, 1958, 1957, 1956, 1955, 1954, 1952, 1951, 1950, 1949, 1948, 1947, 1946, 1945, 1944, 1942, 1940, 1939, 1938, 1937, 1936, 1935, 1934, 1933, 1932, 1931, 1930, 1929, 1928, 1927, 1926, 1925, 1924, 1923, 1921, 1920

Address Researched	Address Not Identified in Research Source
4797 DAISY AVE	2012, 2007, 2004, 2003, 2001, 1999, 1996, 1992, 1990, 1986, 1981, 1976, 1972, 1971, 1970, 1967, 1966, 1965, 1962, 1961, 1958, 1956, 1955, 1954, 1952, 1951, 1950, 1949, 1948, 1947, 1946, 1945, 1944, 1942, 1940, 1939, 1938, 1937, 1936, 1935, 1934, 1933, 1932, 1931, 1930, 1929, 1928, 1927, 1926, 1925, 1924, 1923, 1921, 1920
4797 VIRGINIA AVE	2012, 2007, 2006, 2004, 2003, 2001, 1999, 1996, 1995, 1992, 1991, 1990, 1986, 1985, 1981, 1980, 1976, 1975, 1972, 1971, 1970, 1969, 1967, 1966, 1965, 1964, 1963, 1962, 1961, 1960, 1958, 1957, 1956, 1955, 1954, 1952, 1951, 1950, 1949, 1948, 1947, 1946, 1945, 1944, 1942, 1940, 1939, 1938, 1937, 1936, 1935, 1934, 1933, 1932, 1931, 1930, 1929, 1928, 1927, 1926, 1925, 1924, 1923, 1921, 1920
4800 PACIFIC AVE	2012, 2007, 2006, 2004, 2003, 2001, 1999, 1996, 1995, 1992, 1991, 1990, 1986, 1981, 1976, 1972, 1971, 1970, 1967, 1966, 1965, 1964, 1962, 1961, 1960, 1958, 1956, 1955, 1954, 1951, 1950, 1949, 1947, 1946, 1945, 1942, 1940, 1938, 1937, 1936, 1934, 1933, 1932, 1931, 1930, 1929, 1928, 1927, 1926, 1925, 1924, 1923, 1921, 1920
4801 DAISY AVE	2012, 2007, 2004, 2003, 2001, 1999, 1996, 1995, 1992, 1990, 1986, 1985, 1981, 1980, 1976, 1972, 1971, 1970, 1967, 1966, 1965, 1964, 1962, 1961, 1960, 1958, 1956, 1955, 1954, 1951, 1949, 1948, 1947, 1946, 1945, 1944, 1942, 1940, 1939, 1938, 1937, 1936, 1935, 1934, 1933, 1932, 1931, 1930, 1929, 1928, 1927, 1926, 1925, 1924, 1923, 1921, 1920
4801 PACIFIC AVE	2012, 2007, 2004, 2003, 2001, 1999, 1996, 1995, 1992, 1990, 1986, 1985, 1981, 1980, 1976, 1972, 1971, 1970, 1967, 1966, 1965, 1964, 1962, 1961, 1960, 1958, 1956, 1955, 1954, 1951, 1950, 1949, 1947, 1946, 1945, 1942, 1940, 1938, 1937, 1936, 1935, 1934, 1933, 1932, 1931, 1930, 1929, 1928, 1927, 1926, 1925, 1924, 1923, 1921, 1920
4801 PACIFIC AVE	2012, 2006, 2004, 2003, 2001, 2000, 1999, 1996, 1995, 1992, 1991, 1990, 1986, 1985, 1981, 1980, 1976, 1975, 1972, 1971, 1970, 1969, 1967, 1966, 1965, 1964, 1963, 1962, 1961, 1960, 1958, 1957, 1956, 1955, 1954, 1952, 1951, 1950, 1949, 1948, 1947, 1946, 1945, 1944, 1942, 1940, 1939, 1938, 1937, 1936, 1935, 1934, 1933, 1932, 1931, 1930, 1929, 1928, 1927, 1926, 1925, 1924, 1923, 1921, 1920
4801 PACIFIC LN	2012, 2007, 2006, 2004, 2003, 2001, 2000, 1999, 1996, 1995, 1992, 1991, 1990, 1986, 1985, 1981, 1980, 1976, 1975, 1972, 1971, 1970, 1969, 1967, 1966, 1965, 1964, 1963, 1962, 1961, 1958, 1956, 1955, 1954, 1952, 1951, 1950, 1949, 1948, 1947, 1946, 1945, 1944, 1942, 1940, 1939, 1938, 1937, 1936, 1935, 1934, 1933, 1932, 1931, 1930, 1929, 1928, 1927, 1926, 1925, 1924, 1923, 1921, 1920
4803 DAISY AVE	2012, 2007, 2004, 2003, 2001, 1999, 1996, 1995, 1992, 1991, 1990, 1986, 1981, 1976, 1972, 1971, 1970, 1967, 1966, 1965, 1962, 1961, 1958, 1956, 1955, 1954, 1951, 1949, 1947, 1946, 1945, 1942, 1940, 1939, 1938, 1937, 1936, 1935, 1934, 1933, 1932, 1931, 1930, 1929, 1928, 1927, 1926, 1925, 1924, 1923, 1921, 1920
4805 DAISY AVE	2012, 2007, 2004, 2003, 2001, 2000, 1999, 1996, 1995, 1992, 1991, 1990, 1986, 1985, 1981, 1980, 1976, 1975, 1972, 1971, 1970, 1969, 1967, 1966, 1965, 1964, 1963, 1962, 1961, 1960, 1958, 1957, 1956, 1955, 1954, 1952, 1951, 1950, 1949, 1948, 1947, 1946, 1945, 1944, 1942, 1940, 1939, 1938, 1937, 1936, 1935, 1934, 1933, 1932, 1931, 1930, 1929, 1928, 1927, 1926, 1925, 1924, 1923, 1921, 1920
4805 OREGON ST	2012, 2007, 2006, 2004, 2003, 2001, 2000, 1999, 1996, 1995, 1992, 1991, 1990, 1986, 1985, 1981, 1980, 1976, 1975, 1972, 1971, 1970, 1969, 1967, 1966, 1965, 1963, 1962, 1961, 1960, 1958, 1957, 1956, 1955, 1954, 1952, 1951, 1950, 1949, 1948, 1947, 1946, 1945, 1944, 1942, 1940, 1939, 1938, 1937, 1936, 1935, 1934, 1933, 1932, 1931, 1930, 1929, 1928, 1927, 1926, 1925, 1924, 1923, 1921, 1920
4808 DAISY AVE	2012, 2007, 2006, 2004, 2003, 2001, 2000, 1999, 1996, 1995, 1992, 1991, 1990, 1986, 1985, 1981, 1980, 1976, 1975, 1972, 1971, 1970, 1969, 1967, 1966, 1965, 1964, 1963, 1962, 1961, 1960, 1958, 1957, 1956, 1955, 1954, 1952, 1951, 1950, 1949, 1948, 1947, 1946, 1945, 1944, 1942, 1940, 1938, 1937, 1936, 1935, 1934, 1933, 1932, 1931, 1930, 1929, 1928, 1927, 1926, 1925, 1924, 1923, 1921, 1920
4810 PACIFIC AVE	2012, 2007, 2004, 2003, 2001, 1999, 1996, 1995, 1992, 1990, 1986, 1985, 1981, 1980, 1976, 1975, 1972, 1971, 1970, 1967, 1966, 1965, 1964, 1962, 1961, 1960, 1958, 1956, 1955, 1954, 1951, 1950, 1949, 1947, 1946, 1945, 1942, 1940, 1939, 1938, 1937, 1936, 1935, 1934, 1933, 1932, 1931, 1930, 1929, 1928, 1927, 1926, 1925, 1924, 1923, 1921, 1920

Address Researched	Address Not Identified in Research Source
4810 PACIFIC LN	2012, 2007, 2006, 2004, 2003, 2001, 2000, 1999, 1996, 1995, 1992, 1991, 1990, 1986, 1985, 1981, 1980, 1976, 1975, 1972, 1971, 1970, 1969, 1967, 1966, 1965, 1963, 1962, 1961, 1958, 1956, 1955, 1954, 1952, 1951, 1950, 1949, 1948, 1947, 1946, 1945, 1944, 1942, 1940, 1939, 1938, 1937, 1936, 1935, 1934, 1933, 1932, 1931, 1930, 1929, 1928, 1927, 1926, 1925, 1924, 1923, 1921, 1920
4812 PACIFIC AVE	2012, 2007, 2004, 2003, 2001, 1999, 1996, 1995, 1992, 1990, 1986, 1981, 1976, 1972, 1971, 1970, 1967, 1966, 1965, 1964, 1962, 1961, 1960, 1958, 1956, 1955, 1954, 1951, 1950, 1949, 1947, 1946, 1945, 1942, 1940, 1938, 1937, 1936, 1934, 1933, 1932, 1931, 1930, 1929, 1928, 1927, 1926, 1925, 1924, 1923, 1921, 1920
4812 PACIFIC LN	2012, 2007, 2006, 2004, 2003, 2001, 2000, 1999, 1996, 1995, 1992, 1991, 1990, 1986, 1985, 1981, 1980, 1976, 1975, 1972, 1971, 1970, 1969, 1967, 1966, 1965, 1963, 1962, 1961, 1958, 1957, 1956, 1955, 1954, 1952, 1951, 1950, 1949, 1948, 1947, 1946, 1945, 1944, 1942, 1940, 1939, 1938, 1937, 1936, 1935, 1934, 1933, 1932, 1931, 1930, 1929, 1928, 1927, 1926, 1925, 1924, 1923, 1921, 1920
4813 PACIFIC AVE	2012, 2007, 2004, 2003, 2001, 1999, 1996, 1995, 1992, 1991, 1990, 1986, 1981, 1976, 1972, 1971, 1970, 1967, 1966, 1965, 1964, 1963, 1962, 1961, 1960, 1958, 1956, 1955, 1954, 1951, 1950, 1949, 1948, 1947, 1946, 1945, 1944, 1942, 1940, 1939, 1938, 1937, 1936, 1935, 1934, 1933, 1932, 1931, 1930, 1929, 1928, 1927, 1926, 1925, 1924, 1923, 1921, 1920
4813 PACIFIC LN	2012, 2007, 2006, 2004, 2003, 2001, 2000, 1999, 1996, 1995, 1992, 1991, 1990, 1986, 1985, 1981, 1980, 1976, 1975, 1972, 1971, 1970, 1969, 1967, 1966, 1965, 1963, 1962, 1961, 1958, 1957, 1956, 1955, 1954, 1952, 1951, 1950, 1949, 1948, 1947, 1946, 1945, 1944, 1942, 1940, 1939, 1938, 1937, 1936, 1935, 1934, 1933, 1932, 1931, 1930, 1929, 1928, 1927, 1926, 1925, 1924, 1923, 1921, 1920
4815 PACIFIC AVE	2012, 2007, 2004, 2003, 2001, 1999, 1996, 1995, 1992, 1991, 1990, 1986, 1985, 1981, 1980, 1976, 1975, 1972, 1971, 1970, 1967, 1966, 1965, 1964, 1962, 1961, 1960, 1958, 1956, 1955, 1954, 1951, 1950, 1949, 1948, 1947, 1946, 1945, 1944, 1942, 1940, 1939, 1938, 1937, 1936, 1935, 1934, 1933, 1932, 1931, 1930, 1929, 1928, 1927, 1926, 1925, 1924, 1923, 1921, 1920
4815 PACIFIC LN	2012, 2007, 2006, 2004, 2003, 2001, 2000, 1999, 1996, 1995, 1992, 1991, 1990, 1986, 1985, 1981, 1980, 1976, 1975, 1972, 1971, 1970, 1969, 1967, 1966, 1965, 1963, 1962, 1961, 1958, 1956, 1955, 1954, 1952, 1951, 1950, 1949, 1948, 1947, 1946, 1945, 1944, 1942, 1940, 1939, 1938, 1937, 1936, 1935, 1934, 1933, 1932, 1931, 1930, 1929, 1928, 1927, 1926, 1925, 1924, 1923, 1921, 1920
4816 DAISY AVE	2012, 2007, 2004, 2003, 2001, 1999, 1996, 1995, 1992, 1991, 1990, 1986, 1985, 1981, 1980, 1976, 1975, 1972, 1971, 1970, 1969, 1967, 1966, 1965, 1964, 1963, 1962, 1961, 1960, 1958, 1957, 1956, 1955, 1954, 1952, 1951, 1950, 1949, 1948, 1947, 1946, 1945, 1944, 1942, 1940, 1939, 1938, 1937, 1936, 1935, 1934, 1933, 1932, 1931, 1930, 1929, 1928, 1927, 1926, 1925, 1924, 1923, 1921, 1920
4818 GULF AVE	2012, 2007, 2004, 2003, 2001, 1999, 1996, 1995, 1992, 1991, 1990, 1986, 1985, 1981, 1976, 1972, 1971, 1970, 1969, 1967, 1966, 1965, 1964, 1963, 1962, 1961, 1960, 1958, 1957, 1956, 1955, 1954, 1952, 1951, 1950, 1949, 1948, 1947, 1946, 1945, 1944, 1942, 1940, 1939, 1938, 1937, 1936, 1935, 1934, 1933, 1932, 1931, 1930, 1929, 1928, 1927, 1926, 1925, 1924, 1923, 1921, 1920
4819 AGATE AVE	2012, 2007, 2006, 2004, 2003, 2001, 1999, 1996, 1995, 1992, 1991, 1990, 1986, 1981, 1976, 1975, 1972, 1971, 1970, 1969, 1967, 1966, 1965, 1964, 1963, 1962, 1961, 1960, 1958, 1957, 1956, 1955, 1954, 1952, 1951, 1950, 1949, 1948, 1947, 1946, 1945, 1944, 1942, 1940, 1939, 1938, 1937, 1936, 1935, 1934, 1933, 1932, 1931, 1930, 1929, 1928, 1927, 1926, 1925, 1924, 1923, 1921, 1920
4820 AGATE AVE	2012, 2007, 2006, 2004, 2003, 2001, 1999, 1996, 1995, 1992, 1990, 1986, 1981, 1980, 1976, 1975, 1972, 1971, 1970, 1969, 1967, 1966, 1965, 1964, 1963, 1962, 1961, 1960, 1958, 1957, 1956, 1955, 1954, 1952, 1951, 1950, 1949, 1948, 1947, 1946, 1945, 1944, 1942, 1940, 1939, 1938, 1937, 1936, 1935, 1934, 1933, 1932, 1931, 1930, 1929, 1928, 1927, 1926, 1925, 1924, 1923, 1921, 1920
4820 GULF AVE	2012, 2007, 2006, 2004, 2003, 2001, 2000, 1999, 1996, 1995, 1992, 1991, 1990, 1986, 1985, 1981, 1976, 1972, 1971, 1970, 1969, 1967, 1966, 1965, 1964, 1963, 1962, 1961, 1960, 1958, 1957, 1956, 1955, 1954, 1952, 1951, 1950, 1949, 1948, 1947, 1946, 1945, 1944, 1942, 1940, 1939, 1938, 1937, 1936, 1935, 1934, 1933, 1932, 1931, 1930, 1929, 1928, 1927, 1926, 1925, 1924, 1923, 1921, 1920

Address Researched	Address Not Identified in Research Source
4821 AGATE AVE	2012, 2007, 2006, 2004, 2003, 2001, 1999, 1996, 1995, 1992, 1991, 1990, 1986, 1985, 1981, 1980, 1976, 1975, 1972, 1971, 1970, 1969, 1967, 1966, 1965, 1964, 1963, 1962, 1961, 1960, 1958, 1957, 1956, 1955, 1954, 1952, 1951, 1950, 1949, 1948, 1947, 1946, 1945, 1944, 1942, 1940, 1939, 1938, 1937, 1936, 1935, 1934, 1933, 1932, 1931, 1930, 1929, 1928, 1927, 1926, 1925, 1924, 1923, 1921, 1920
4821 PACIFIC AVE	2012, 2007, 2004, 2003, 2001, 1999, 1996, 1995, 1992, 1991, 1990, 1986, 1985, 1981, 1980, 1976, 1975, 1972, 1971, 1970, 1967, 1966, 1965, 1964, 1962, 1961, 1960, 1958, 1956, 1955, 1954, 1951, 1950, 1949, 1947, 1946, 1945, 1942, 1940, 1938, 1937, 1936, 1935, 1934, 1933, 1932, 1931, 1930, 1929, 1928, 1927, 1926, 1925, 1924, 1923, 1921, 1920
4821 PACIFIC LN	2012, 2007, 2006, 2004, 2003, 2001, 2000, 1999, 1996, 1995, 1992, 1991, 1990, 1986, 1985, 1981, 1980, 1976, 1975, 1972, 1971, 1970, 1969, 1967, 1966, 1965, 1963, 1962, 1961, 1958, 1957, 1956, 1955, 1954, 1952, 1951, 1950, 1949, 1948, 1947, 1946, 1945, 1944, 1942, 1940, 1939, 1938, 1937, 1936, 1935, 1934, 1933, 1932, 1931, 1930, 1929, 1928, 1927, 1926, 1925, 1924, 1923, 1921, 1920
4824 DAISY AVE	2012, 2007, 2004, 2003, 2001, 1999, 1996, 1995, 1992, 1991, 1990, 1986, 1985, 1981, 1980, 1976, 1975, 1972, 1971, 1970, 1967, 1966, 1965, 1962, 1961, 1958, 1956, 1955, 1954, 1951, 1949, 1947, 1946, 1945, 1942, 1940, 1938, 1937, 1936, 1934, 1933, 1932, 1931, 1930, 1929, 1928, 1927, 1926, 1925, 1924, 1923, 1921, 1920
4824 GULF AVE	2012, 2007, 2004, 2003, 2001, 1999, 1996, 1995, 1992, 1991, 1990, 1986, 1985, 1981, 1980, 1976, 1972, 1971, 1970, 1969, 1967, 1966, 1965, 1964, 1963, 1962, 1961, 1960, 1958, 1957, 1956, 1955, 1954, 1952, 1951, 1950, 1949, 1948, 1947, 1946, 1945, 1944, 1942, 1940, 1939, 1938, 1937, 1936, 1935, 1934, 1933, 1932, 1931, 1930, 1929, 1928, 1927, 1926, 1925, 1924, 1923, 1921, 1920
4824 OREGON AVE	2012, 2007, 2004, 2003, 2001, 1999, 1996, 1995, 1992, 1991, 1990, 1986, 1985, 1981, 1976, 1975, 1972, 1971, 1970, 1967, 1966, 1965, 1964, 1962, 1961, 1960, 1958, 1957, 1956, 1955, 1954, 1952, 1951, 1950, 1949, 1948, 1947, 1946, 1945, 1944, 1942, 1940, 1939, 1938, 1937, 1936, 1935, 1934, 1933, 1932, 1931, 1930, 1929, 1928, 1927, 1926, 1925, 1924, 1923, 1921, 1920
4825 AGATE AVE	2012, 2007, 2006, 2004, 2003, 2001, 2000, 1999, 1996, 1992, 1991, 1990, 1986, 1985, 1981, 1980, 1976, 1975, 1972, 1971, 1970, 1969, 1967, 1966, 1965, 1964, 1963, 1962, 1961, 1960, 1958, 1957, 1956, 1955, 1954, 1952, 1951, 1950, 1949, 1948, 1947, 1946, 1945, 1944, 1942, 1940, 1939, 1938, 1937, 1936, 1935, 1934, 1933, 1932, 1931, 1930, 1929, 1928, 1927, 1926, 1925, 1924, 1923, 1921, 1920
4825 AGATE WAY	2012, 2007, 2006, 2004, 2003, 2001, 2000, 1999, 1996, 1995, 1992, 1991, 1990, 1986, 1985, 1981, 1980, 1976, 1972, 1971, 1970, 1969, 1967, 1966, 1965, 1964, 1963, 1962, 1961, 1960, 1958, 1957, 1956, 1955, 1954, 1952, 1951, 1950, 1949, 1948, 1947, 1946, 1945, 1944, 1942, 1940, 1939, 1938, 1937, 1936, 1935, 1934, 1933, 1932, 1931, 1930, 1929, 1928, 1927, 1926, 1925, 1924, 1923, 1921, 1920
4825 DAISY AVE	2012, 2007, 2004, 2003, 2001, 1999, 1996, 1995, 1992, 1991, 1990, 1986, 1985, 1981, 1980, 1976, 1972, 1971, 1970, 1967, 1966, 1965, 1962, 1961, 1958, 1956, 1955, 1954, 1952, 1951, 1950, 1949, 1948, 1947, 1946, 1945, 1944, 1942, 1940, 1939, 1938, 1937, 1936, 1935, 1934, 1933, 1932, 1931, 1930, 1929, 1928, 1927, 1926, 1925, 1924, 1923, 1921, 1920
4825 GULF AVE	2012, 2007, 2004, 2003, 2001, 1999, 1996, 1995, 1992, 1991, 1990, 1986, 1981, 1980, 1976, 1975, 1972, 1971, 1970, 1969, 1967, 1966, 1965, 1964, 1963, 1962, 1961, 1960, 1958, 1957, 1956, 1955, 1954, 1952, 1951, 1950, 1949, 1948, 1947, 1946, 1945, 1944, 1942, 1940, 1939, 1938, 1937, 1936, 1935, 1934, 1933, 1932, 1931, 1930, 1929, 1928, 1927, 1926, 1925, 1924, 1923, 1921, 1920
4825 OREGON AVE	2012, 2007, 2006, 2004, 2003, 2001, 2000, 1999, 1996, 1995, 1992, 1991, 1990, 1986, 1985, 1981, 1980, 1976, 1972, 1971, 1970, 1969, 1967, 1966, 1965, 1964, 1963, 1962, 1961, 1960, 1958, 1957, 1956, 1955, 1954, 1952, 1951, 1950, 1949, 1948, 1947, 1946, 1945, 1944, 1942, 1940, 1939, 1938, 1937, 1936, 1935, 1934, 1933, 1932, 1931, 1930, 1929, 1928, 1927, 1926, 1925, 1924, 1923, 1921, 1920
4826 OREGON AVE	2012, 2007, 2006, 2004, 2003, 2001, 2000, 1999, 1996, 1995, 1992, 1990, 1986, 1981, 1976, 1972, 1971, 1970, 1967, 1966, 1965, 1964, 1962, 1961, 1960, 1958, 1957, 1956, 1955, 1954, 1952, 1951, 1950, 1949, 1948, 1947, 1946, 1945, 1944, 1942, 1940, 1939, 1938, 1937, 1936, 1935, 1934, 1933, 1932, 1931, 1930, 1929, 1928, 1927, 1926, 1925, 1924, 1923, 1921, 1920

Address Researched	Address Not Identified in Research Source
4827 DAISY AVE	2012, 2007, 2006, 2004, 2003, 2001, 1999, 1996, 1992, 1991, 1990, 1986, 1985, 1981, 1980, 1976, 1975, 1972, 1971, 1970, 1969, 1967, 1966, 1965, 1964, 1963, 1962, 1961, 1960, 1958, 1957, 1956, 1955, 1954, 1952, 1951, 1950, 1949, 1948, 1947, 1946, 1945, 1944, 1942, 1940, 1939, 1938, 1937, 1936, 1935, 1934, 1933, 1932, 1931, 1930, 1929, 1928, 1927, 1926, 1925, 1924, 1923, 1921, 1920
4827 DAISY AVE	2012, 2006, 2004, 2003, 2001, 2000, 1999, 1996, 1995, 1992, 1991, 1990, 1986, 1985, 1981, 1980, 1976, 1975, 1972, 1971, 1970, 1969, 1967, 1966, 1965, 1964, 1963, 1962, 1961, 1960, 1958, 1957, 1956, 1955, 1954, 1952, 1951, 1950, 1949, 1948, 1947, 1946, 1945, 1944, 1942, 1940, 1939, 1938, 1937, 1936, 1935, 1934, 1933, 1932, 1931, 1930, 1929, 1928, 1927, 1926, 1925, 1924, 1923, 1921, 1920
4827 PACIFIC AVE	2012, 2007, 2004, 2003, 2001, 1999, 1996, 1995, 1992, 1991, 1990, 1986, 1981, 1980, 1976, 1975, 1972, 1971, 1970, 1967, 1966, 1965, 1964, 1962, 1961, 1960, 1958, 1957, 1956, 1955, 1954, 1952, 1951, 1950, 1949, 1948, 1947, 1946, 1945, 1944, 1942, 1940, 1939, 1938, 1937, 1936, 1935, 1934, 1933, 1932, 1931, 1930, 1929, 1928, 1927, 1926, 1925, 1924, 1923, 1921, 1920
4827 PACIFIC LN	2012, 2007, 2006, 2004, 2003, 2001, 2000, 1999, 1996, 1995, 1992, 1991, 1990, 1986, 1985, 1981, 1980, 1976, 1975, 1972, 1971, 1970, 1969, 1967, 1966, 1965, 1963, 1962, 1961, 1958, 1957, 1956, 1955, 1954, 1952, 1951, 1950, 1949, 1948, 1947, 1946, 1945, 1944, 1942, 1940, 1939, 1938, 1937, 1936, 1935, 1934, 1933, 1932, 1931, 1930, 1929, 1928, 1927, 1926, 1925, 1924, 1923, 1921, 1920
4828 PACIFIC AVE	2012, 2007, 2004, 2003, 2001, 1999, 1996, 1995, 1992, 1990, 1986, 1985, 1981, 1980, 1976, 1975, 1972, 1971, 1970, 1967, 1966, 1965, 1964, 1962, 1961, 1960, 1958, 1956, 1955, 1954, 1951, 1950, 1949, 1948, 1947, 1946, 1945, 1944, 1942, 1940, 1939, 1938, 1937, 1936, 1935, 1934, 1933, 1932, 1931, 1930, 1929, 1928, 1927, 1926, 1925, 1924, 1923, 1921, 1920
4828 PACIFIC AVE	2012, 2006, 2004, 2003, 2001, 2000, 1999, 1996, 1995, 1992, 1991, 1990, 1986, 1985, 1981, 1980, 1976, 1975, 1972, 1971, 1970, 1969, 1967, 1966, 1965, 1964, 1963, 1962, 1961, 1960, 1958, 1957, 1956, 1955, 1954, 1952, 1951, 1950, 1949, 1948, 1947, 1946, 1945, 1944, 1942, 1940, 1939, 1938, 1937, 1936, 1935, 1934, 1933, 1932, 1931, 1930, 1929, 1928, 1927, 1926, 1925, 1924, 1923, 1921, 1920
4828 PACIFIC LN	2012, 2007, 2006, 2004, 2003, 2001, 2000, 1999, 1996, 1995, 1992, 1991, 1990, 1986, 1985, 1981, 1980, 1976, 1975, 1972, 1971, 1970, 1969, 1967, 1966, 1965, 1964, 1963, 1962, 1961, 1958, 1956, 1955, 1954, 1952, 1951, 1950, 1949, 1948, 1947, 1946, 1945, 1944, 1942, 1940, 1939, 1938, 1937, 1936, 1935, 1934, 1933, 1932, 1931, 1930, 1929, 1928, 1927, 1926, 1925, 1924, 1923, 1921, 1920
4829 PACIFIC AVE	2012, 2007, 2006, 2004, 2003, 2001, 1999, 1996, 1995, 1992, 1991, 1990, 1986, 1981, 1980, 1976, 1972, 1971, 1970, 1967, 1966, 1965, 1964, 1962, 1961, 1960, 1958, 1957, 1956, 1955, 1954, 1952, 1951, 1950, 1949, 1948, 1947, 1946, 1945, 1944, 1942, 1940, 1939, 1938, 1937, 1936, 1935, 1934, 1933, 1932, 1931, 1930, 1929, 1928, 1927, 1926, 1925, 1924, 1923, 1921, 1920
4829 PACIFIC LN	2012, 2007, 2006, 2004, 2003, 2001, 2000, 1999, 1996, 1995, 1992, 1991, 1990, 1986, 1985, 1981, 1980, 1976, 1975, 1972, 1971, 1970, 1969, 1967, 1966, 1965, 1963, 1962, 1961, 1958, 1957, 1956, 1955, 1954, 1952, 1951, 1950, 1949, 1948, 1947, 1946, 1945, 1944, 1942, 1940, 1939, 1938, 1937, 1936, 1935, 1934, 1933, 1932, 1931, 1930, 1929, 1928, 1927, 1926, 1925, 1924, 1923, 1921, 1920
4830 AGATE AVE	2012, 2007, 2006, 2004, 2003, 2001, 2000, 1999, 1996, 1995, 1992, 1990, 1986, 1985, 1981, 1976, 1975, 1972, 1971, 1970, 1969, 1967, 1966, 1965, 1964, 1963, 1962, 1961, 1960, 1958, 1957, 1956, 1955, 1954, 1952, 1951, 1950, 1949, 1948, 1947, 1946, 1945, 1944, 1942, 1940, 1939, 1938, 1937, 1936, 1935, 1934, 1933, 1932, 1931, 1930, 1929, 1928, 1927, 1926, 1925, 1924, 1923, 1921, 1920
4831 AGATE AVE	2012, 2007, 2006, 2004, 2003, 2001, 1999, 1996, 1995, 1992, 1990, 1986, 1981, 1976, 1972, 1971, 1970, 1969, 1967, 1966, 1965, 1964, 1963, 1962, 1961, 1960, 1958, 1957, 1956, 1955, 1954, 1952, 1951, 1950, 1949, 1948, 1947, 1946, 1945, 1944, 1942, 1940, 1939, 1938, 1937, 1936, 1935, 1934, 1933, 1932, 1931, 1930, 1929, 1928, 1927, 1926, 1925, 1924, 1923, 1921, 1920
4831 GULF AVE	2012, 2007, 2004, 2003, 2001, 1999, 1996, 1995, 1992, 1991, 1990, 1986, 1985, 1981, 1980, 1976, 1975, 1972, 1971, 1970, 1969, 1967, 1966, 1965, 1964, 1963, 1962, 1961, 1960, 1958, 1957, 1956, 1955, 1954, 1952, 1951, 1950, 1949, 1948, 1947, 1946, 1945, 1944, 1942, 1940, 1939, 1938, 1937, 1936, 1935, 1934, 1933, 1932, 1931, 1930, 1929, 1928, 1927, 1926, 1925, 1924, 1923, 1921, 1920

Address Researched	Address Not Identified in Research Source
4831 OREGON AVE	2012, 2007, 2004, 2003, 2001, 1999, 1996, 1995, 1992, 1991, 1990, 1986, 1985, 1981, 1980, 1976, 1972, 1971, 1970, 1969, 1967, 1966, 1965, 1964, 1963, 1962, 1961, 1960, 1958, 1957, 1956, 1955, 1954, 1952, 1951, 1950, 1949, 1948, 1947, 1946, 1945, 1944, 1942, 1940, 1939, 1938, 1937, 1936, 1935, 1934, 1933, 1932, 1931, 1930, 1929, 1928, 1927, 1926, 1925, 1924, 1923, 1921, 1920
4832 DAISY AVE	2012, 2007, 2004, 2003, 2001, 1999, 1996, 1995, 1992, 1991, 1990, 1986, 1981, 1976, 1972, 1971, 1970, 1967, 1966, 1965, 1962, 1961, 1958, 1956, 1955, 1954, 1951, 1949, 1947, 1946, 1945, 1942, 1940, 1938, 1937, 1936, 1934, 1933, 1932, 1931, 1930, 1929, 1928, 1927, 1926, 1925, 1924, 1923, 1921, 1920
4832 OREGON AVE	2012, 2007, 2004, 2003, 2001, 1999, 1996, 1995, 1992, 1991, 1990, 1986, 1981, 1976, 1975, 1972, 1971, 1970, 1967, 1966, 1965, 1964, 1962, 1961, 1960, 1958, 1957, 1956, 1955, 1954, 1952, 1951, 1950, 1949, 1948, 1947, 1946, 1945, 1944, 1942, 1940, 1939, 1938, 1937, 1936, 1935, 1934, 1933, 1932, 1931, 1930, 1929, 1928, 1927, 1926, 1925, 1924, 1923, 1921, 1920
4832 OREGON ST	2012, 2007, 2006, 2004, 2003, 2001, 2000, 1999, 1996, 1995, 1992, 1991, 1990, 1986, 1985, 1981, 1980, 1976, 1975, 1972, 1971, 1970, 1969, 1967, 1966, 1965, 1963, 1962, 1961, 1960, 1958, 1957, 1956, 1955, 1954, 1952, 1951, 1950, 1949, 1948, 1947, 1946, 1945, 1944, 1942, 1940, 1939, 1938, 1937, 1936, 1935, 1934, 1933, 1932, 1931, 1930, 1929, 1928, 1927, 1926, 1925, 1924, 1923, 1921, 1920
4833 DAISY AVE	2012, 2007, 2006, 2004, 2003, 2001, 2000, 1999, 1996, 1995, 1992, 1991, 1990, 1986, 1985, 1981, 1980, 1976, 1975, 1972, 1971, 1970, 1969, 1967, 1966, 1965, 1964, 1963, 1962, 1961, 1960, 1958, 1956, 1955, 1954, 1951, 1950, 1949, 1947, 1946, 1945, 1942, 1940, 1938, 1937, 1936, 1935, 1934, 1933, 1932, 1931, 1930, 1929, 1928, 1927, 1926, 1925, 1924, 1923, 1921, 1920
4834 AGATE AVE	2012, 2007, 2006, 2004, 2003, 2001, 1999, 1996, 1995, 1992, 1991, 1990, 1986, 1985, 1981, 1980, 1976, 1972, 1971, 1970, 1969, 1967, 1966, 1965, 1964, 1963, 1962, 1961, 1960, 1958, 1957, 1956, 1955, 1954, 1952, 1951, 1950, 1949, 1948, 1947, 1946, 1945, 1944, 1942, 1940, 1939, 1938, 1937, 1936, 1935, 1934, 1933, 1932, 1931, 1930, 1929, 1928, 1927, 1926, 1925, 1924, 1923, 1921, 1920
4834 DAISY AVE	2012, 2007, 2004, 2003, 2001, 1999, 1996, 1995, 1992, 1990, 1986, 1981, 1976, 1972, 1971, 1970, 1967, 1966, 1965, 1964, 1963, 1962, 1961, 1960, 1958, 1957, 1956, 1955, 1954, 1952, 1951, 1950, 1949, 1948, 1947, 1946, 1945, 1944, 1942, 1940, 1939, 1938, 1937, 1936, 1935, 1934, 1933, 1932, 1931, 1930, 1929, 1928, 1927, 1926, 1925, 1924, 1923, 1921, 1920
4834 OREGON AVE	2012, 2007, 2004, 2003, 2001, 1999, 1996, 1992, 1990, 1986, 1981, 1980, 1976, 1975, 1972, 1971, 1970, 1967, 1966, 1965, 1964, 1962, 1961, 1960, 1958, 1957, 1956, 1955, 1954, 1952, 1951, 1950, 1949, 1948, 1947, 1946, 1945, 1944, 1942, 1940, 1939, 1938, 1937, 1936, 1935, 1934, 1933, 1932, 1931, 1930, 1929, 1928, 1927, 1926, 1925, 1924, 1923, 1921, 1920
4834 OREGON ST	2012, 2007, 2006, 2004, 2003, 2001, 2000, 1999, 1996, 1995, 1992, 1991, 1990, 1986, 1985, 1981, 1980, 1976, 1975, 1972, 1971, 1970, 1969, 1967, 1966, 1965, 1963, 1962, 1961, 1960, 1958, 1957, 1956, 1955, 1954, 1952, 1951, 1950, 1949, 1948, 1947, 1946, 1945, 1944, 1942, 1940, 1939, 1938, 1937, 1936, 1935, 1934, 1933, 1932, 1931, 1930, 1929, 1928, 1927, 1926, 1925, 1924, 1923, 1921, 1920
4835 AGATE AVE	2012, 2007, 2006, 2004, 2003, 2001, 1999, 1996, 1995, 1992, 1991, 1990, 1986, 1985, 1981, 1980, 1976, 1975, 1972, 1971, 1970, 1969, 1967, 1966, 1965, 1964, 1963, 1962, 1961, 1960, 1958, 1957, 1956, 1955, 1954, 1952, 1951, 1950, 1949, 1948, 1947, 1946, 1945, 1944, 1942, 1940, 1939, 1938, 1937, 1936, 1935, 1934, 1933, 1932, 1931, 1930, 1929, 1928, 1927, 1926, 1925, 1924, 1923, 1921, 1920
4835 GULF AVE	2012, 2007, 2006, 2004, 2003, 2001, 2000, 1999, 1996, 1995, 1992, 1991, 1990, 1986, 1985, 1981, 1980, 1976, 1972, 1971, 1970, 1969, 1967, 1966, 1965, 1964, 1963, 1962, 1961, 1960, 1958, 1957, 1956, 1955, 1954, 1952, 1951, 1950, 1949, 1948, 1947, 1946, 1945, 1944, 1942, 1940, 1939, 1938, 1937, 1936, 1935, 1934, 1933, 1932, 1931, 1930, 1929, 1928, 1927, 1926, 1925, 1924, 1923, 1921, 1920
4835 OREGON AVE	2012, 2007, 2004, 2003, 2001, 1999, 1996, 1992, 1990, 1986, 1981, 1976, 1972, 1971, 1970, 1969, 1967, 1966, 1965, 1964, 1963, 1962, 1961, 1960, 1958, 1957, 1956, 1955, 1954, 1952, 1951, 1950, 1949, 1948, 1947, 1946, 1945, 1944, 1942, 1940, 1939, 1938, 1937, 1936, 1935, 1934, 1933, 1932, 1931, 1930, 1929, 1928, 1927, 1926, 1925, 1924, 1923, 1921, 1920

Address Researched	Address Not Identified in Research Source
4835 PACIFIC AVE	2012, 2007, 2004, 2003, 2001, 1999, 1996, 1995, 1992, 1991, 1990, 1986, 1981, 1976, 1972, 1971, 1970, 1969, 1967, 1966, 1965, 1964, 1962, 1961, 1960, 1958, 1956, 1955, 1954, 1951, 1950, 1949, 1947, 1946, 1945, 1942, 1940, 1938, 1937, 1936, 1934, 1933, 1932, 1931, 1930, 1929, 1928, 1927, 1926, 1925, 1924, 1923, 1921, 1920
4835 PACIFIC LN	2012, 2007, 2006, 2004, 2003, 2001, 2000, 1999, 1996, 1995, 1992, 1991, 1990, 1986, 1985, 1981, 1980, 1976, 1975, 1972, 1971, 1970, 1969, 1967, 1966, 1965, 1963, 1962, 1961, 1958, 1956, 1955, 1954, 1952, 1951, 1950, 1949, 1948, 1947, 1946, 1945, 1944, 1942, 1940, 1939, 1938, 1937, 1936, 1935, 1934, 1933, 1932, 1931, 1930, 1929, 1928, 1927, 1926, 1925, 1924, 1923, 1921, 1920
4836 DAISY AVE	2012, 2007, 2004, 2003, 2001, 1999, 1996, 1992, 1990, 1986, 1985, 1981, 1980, 1976, 1972, 1971, 1970, 1967, 1966, 1965, 1964, 1962, 1961, 1958, 1956, 1955, 1954, 1951, 1949, 1947, 1946, 1945, 1942, 1940, 1938, 1937, 1936, 1934, 1933, 1932, 1931, 1930, 1929, 1928, 1927, 1926, 1925, 1924, 1923, 1921, 1920
4836 OREGON AVE	2012, 2007, 2004, 2003, 2001, 1999, 1996, 1995, 1992, 1990, 1986, 1985, 1981, 1976, 1972, 1971, 1970, 1967, 1966, 1965, 1964, 1962, 1961, 1960, 1958, 1957, 1956, 1955, 1954, 1952, 1951, 1950, 1949, 1948, 1947, 1946, 1945, 1944, 1942, 1940, 1939, 1938, 1937, 1936, 1935, 1934, 1933, 1932, 1931, 1930, 1929, 1928, 1927, 1926, 1925, 1924, 1923, 1921, 1920
4837 DAISY AVE	2012, 2007, 2004, 2003, 2001, 1999, 1996, 1992, 1991, 1990, 1986, 1981, 1980, 1976, 1972, 1971, 1970, 1967, 1966, 1965, 1962, 1961, 1958, 1956, 1955, 1954, 1952, 1951, 1950, 1949, 1948, 1947, 1946, 1945, 1944, 1942, 1940, 1939, 1938, 1937, 1936, 1935, 1934, 1933, 1932, 1931, 1930, 1929, 1928, 1927, 1926, 1925, 1924, 1923, 1921, 1920
4838 AGATE AVE	2012, 2007, 2006, 2004, 2003, 2001, 1999, 1996, 1995, 1992, 1991, 1990, 1986, 1981, 1980, 1976, 1975, 1972, 1971, 1970, 1969, 1967, 1966, 1965, 1964, 1963, 1962, 1961, 1960, 1958, 1957, 1956, 1955, 1954, 1952, 1951, 1950, 1949, 1948, 1947, 1946, 1945, 1944, 1942, 1940, 1939, 1938, 1937, 1936, 1935, 1934, 1933, 1932, 1931, 1930, 1929, 1928, 1927, 1926, 1925, 1924, 1923, 1921, 1920
4838 DAISY AVE	2012, 2007, 2004, 2003, 2001, 1999, 1996, 1992, 1991, 1990, 1986, 1985, 1981, 1980, 1976, 1975, 1972, 1971, 1970, 1969, 1967, 1966, 1965, 1964, 1963, 1962, 1961, 1960, 1958, 1957, 1956, 1955, 1954, 1952, 1951, 1950, 1949, 1948, 1947, 1946, 1945, 1944, 1942, 1940, 1939, 1938, 1937, 1936, 1935, 1934, 1933, 1932, 1931, 1930, 1929, 1928, 1927, 1926, 1925, 1924, 1923, 1921, 1920
4838 OREGON AVE	2012, 2007, 2004, 2003, 2001, 1999, 1996, 1992, 1990, 1986, 1985, 1981, 1980, 1976, 1975, 1972, 1971, 1970, 1967, 1966, 1965, 1964, 1962, 1961, 1960, 1958, 1957, 1956, 1955, 1954, 1952, 1951, 1950, 1949, 1948, 1947, 1946, 1945, 1944, 1942, 1940, 1939, 1938, 1937, 1936, 1935, 1934, 1933, 1932, 1931, 1930, 1929, 1928, 1927, 1926, 1925, 1924, 1923, 1921, 1920
4838 OREGON ST	2012, 2007, 2006, 2004, 2003, 2001, 2000, 1999, 1996, 1995, 1992, 1991, 1990, 1986, 1985, 1981, 1980, 1976, 1975, 1972, 1971, 1970, 1969, 1967, 1966, 1965, 1963, 1962, 1961, 1960, 1958, 1957, 1956, 1955, 1954, 1952, 1951, 1950, 1949, 1948, 1947, 1946, 1945, 1944, 1942, 1940, 1939, 1938, 1937, 1936, 1935, 1934, 1933, 1932, 1931, 1930, 1929, 1928, 1927, 1926, 1925, 1924, 1923, 1921, 1920
4838 PACIFIC AVE	2012, 2007, 2006, 2004, 2003, 2001, 1999, 1996, 1995, 1992, 1991, 1990, 1986, 1985, 1981, 1980, 1976, 1972, 1971, 1970, 1967, 1966, 1965, 1964, 1962, 1961, 1960, 1958, 1956, 1955, 1954, 1951, 1950, 1949, 1947, 1946, 1945, 1944, 1942, 1940, 1939, 1938, 1937, 1936, 1935, 1934, 1933, 1932, 1931, 1930, 1929, 1928, 1927, 1926, 1925, 1924, 1923, 1921, 1920
4838 PACIFIC LN	2012, 2007, 2006, 2004, 2003, 2001, 2000, 1999, 1996, 1995, 1992, 1991, 1990, 1986, 1985, 1981, 1980, 1976, 1975, 1972, 1971, 1970, 1969, 1967, 1966, 1965, 1964, 1963, 1962, 1961, 1958, 1956, 1955, 1954, 1952, 1951, 1950, 1949, 1948, 1947, 1946, 1945, 1944, 1942, 1940, 1939, 1938, 1937, 1936, 1935, 1934, 1933, 1932, 1931, 1930, 1929, 1928, 1927, 1926, 1925, 1924, 1923, 1921, 1920
4839 AGATE AVE	2012, 2007, 2006, 2004, 2003, 2001, 2000, 1999, 1996, 1995, 1992, 1991, 1990, 1986, 1981, 1976, 1972, 1971, 1970, 1969, 1967, 1966, 1965, 1964, 1963, 1962, 1961, 1960, 1958, 1957, 1956, 1955, 1954, 1952, 1951, 1950, 1949, 1948, 1947, 1946, 1945, 1944, 1942, 1940, 1939, 1938, 1937, 1936, 1935, 1934, 1933, 1932, 1931, 1930, 1929, 1928, 1927, 1926, 1925, 1924, 1923, 1921, 1920

Address Researched	Address Not Identified in Research Source
4839 GULF AVE	2012, 2007, 2004, 2003, 2001, 1999, 1996, 1992, 1990, 1986, 1981, 1976, 1972, 1971, 1970, 1969, 1967, 1966, 1965, 1964, 1963, 1962, 1961, 1960, 1958, 1957, 1956, 1955, 1954, 1952, 1951, 1950, 1949, 1948, 1947, 1946, 1945, 1944, 1942, 1940, 1939, 1938, 1937, 1936, 1935, 1934, 1933, 1932, 1931, 1930, 1929, 1928, 1927, 1926, 1925, 1924, 1923, 1921, 1920
4839 OREGON AVE	2012, 2007, 2004, 2003, 2001, 1999, 1996, 1995, 1992, 1991, 1990, 1986, 1981, 1976, 1972, 1971, 1970, 1969, 1967, 1966, 1965, 1964, 1963, 1962, 1961, 1960, 1958, 1957, 1956, 1955, 1954, 1952, 1951, 1950, 1949, 1948, 1947, 1946, 1945, 1944, 1942, 1940, 1939, 1938, 1937, 1936, 1935, 1934, 1933, 1932, 1931, 1930, 1929, 1928, 1927, 1926, 1925, 1924, 1923, 1921, 1920
4840 AGATE AVE	2012, 2007, 2006, 2004, 2003, 2001, 2000, 1999, 1996, 1992, 1990, 1986, 1981, 1976, 1972, 1971, 1970, 1969, 1967, 1966, 1965, 1964, 1963, 1962, 1961, 1960, 1958, 1957, 1956, 1955, 1954, 1952, 1951, 1950, 1949, 1948, 1947, 1946, 1945, 1944, 1942, 1940, 1939, 1938, 1937, 1936, 1935, 1934, 1933, 1932, 1931, 1930, 1929, 1928, 1927, 1926, 1925, 1924, 1923, 1921, 1920
4841 AGATE AVE	2012, 2007, 2006, 2004, 2003, 2001, 2000, 1999, 1996, 1995, 1992, 1991, 1990, 1986, 1981, 1976, 1972, 1971, 1970, 1969, 1967, 1966, 1965, 1964, 1963, 1962, 1961, 1960, 1958, 1957, 1956, 1955, 1954, 1952, 1951, 1950, 1949, 1948, 1947, 1946, 1945, 1944, 1942, 1940, 1939, 1938, 1937, 1936, 1935, 1934, 1933, 1932, 1931, 1930, 1929, 1928, 1927, 1926, 1925, 1924, 1923, 1921, 1920
4841 GULF AVE	2012, 2007, 2006, 2004, 2003, 2001, 2000, 1999, 1996, 1995, 1992, 1991, 1990, 1986, 1981, 1980, 1976, 1972, 1971, 1970, 1969, 1967, 1966, 1965, 1964, 1963, 1962, 1961, 1960, 1958, 1957, 1956, 1955, 1954, 1952, 1951, 1950, 1949, 1948, 1947, 1946, 1945, 1944, 1942, 1940, 1939, 1938, 1937, 1936, 1935, 1934, 1933, 1932, 1931, 1930, 1929, 1928, 1927, 1926, 1925, 1924, 1923, 1921, 1920
4841 OREGON AVE	2012, 2007, 2004, 2003, 2001, 2000, 1999, 1996, 1995, 1992, 1991, 1990, 1986, 1981, 1976, 1972, 1971, 1970, 1969, 1967, 1966, 1965, 1964, 1963, 1962, 1961, 1960, 1958, 1957, 1956, 1955, 1954, 1952, 1951, 1950, 1949, 1948, 1947, 1946, 1945, 1944, 1942, 1940, 1939, 1938, 1937, 1936, 1935, 1934, 1933, 1932, 1931, 1930, 1929, 1928, 1927, 1926, 1925, 1924, 1923, 1921, 1920
4842 DAISY AVE	2012, 2007, 2006, 2004, 2003, 2001, 2000, 1999, 1996, 1995, 1992, 1991, 1990, 1986, 1985, 1981, 1976, 1972, 1971, 1970, 1967, 1966, 1965, 1962, 1961, 1960, 1958, 1956, 1955, 1954, 1951, 1949, 1947, 1946, 1945, 1942, 1940, 1938, 1937, 1936, 1934, 1933, 1932, 1931, 1930, 1929, 1928, 1927, 1926, 1925, 1924, 1923, 1921, 1920
4842 OREGON AVE	2012, 2007, 2004, 2003, 2001, 1999, 1996, 1995, 1992, 1990, 1986, 1981, 1980, 1976, 1975, 1972, 1971, 1970, 1967, 1966, 1965, 1964, 1962, 1961, 1960, 1958, 1957, 1956, 1955, 1954, 1952, 1951, 1950, 1949, 1948, 1947, 1946, 1945, 1944, 1942, 1940, 1939, 1938, 1937, 1936, 1935, 1934, 1933, 1932, 1931, 1930, 1929, 1928, 1927, 1926, 1925, 1924, 1923, 1921, 1920
4842 OREGON ST	2012, 2007, 2006, 2004, 2003, 2001, 2000, 1999, 1996, 1995, 1992, 1991, 1990, 1986, 1985, 1981, 1980, 1976, 1975, 1972, 1971, 1970, 1969, 1967, 1966, 1965, 1963, 1962, 1961, 1960, 1958, 1957, 1956, 1955, 1954, 1952, 1951, 1950, 1949, 1948, 1947, 1946, 1945, 1944, 1942, 1940, 1939, 1938, 1937, 1936, 1935, 1934, 1933, 1932, 1931, 1930, 1929, 1928, 1927, 1926, 1925, 1924, 1923, 1921, 1920
4842 PACIFIC AVE	2012, 2007, 2004, 2003, 2001, 1999, 1996, 1995, 1992, 1991, 1990, 1986, 1985, 1981, 1980, 1976, 1975, 1972, 1971, 1970, 1969, 1967, 1966, 1965, 1964, 1963, 1962, 1961, 1960, 1958, 1957, 1956, 1955, 1954, 1952, 1951, 1950, 1949, 1948, 1947, 1946, 1945, 1944, 1942, 1940, 1939, 1938, 1937, 1936, 1935, 1934, 1933, 1932, 1931, 1930, 1929, 1928, 1927, 1926, 1925, 1924, 1923, 1921, 1920
4844 OREGON AVE	2012, 2007, 2004, 2003, 2001, 1999, 1996, 1992, 1991, 1990, 1986, 1981, 1980, 1976, 1975, 1972, 1971, 1970, 1967, 1966, 1965, 1964, 1962, 1961, 1960, 1958, 1957, 1956, 1955, 1954, 1952, 1951, 1950, 1949, 1948, 1947, 1946, 1945, 1944, 1942, 1940, 1939, 1938, 1937, 1936, 1935, 1934, 1933, 1932, 1931, 1930, 1929, 1928, 1927, 1926, 1925, 1924, 1923, 1921, 1920
4844 OREGON ST	2012, 2007, 2006, 2004, 2003, 2001, 2000, 1999, 1996, 1995, 1992, 1991, 1990, 1986, 1985, 1981, 1980, 1976, 1975, 1972, 1971, 1970, 1969, 1967, 1966, 1965, 1963, 1962, 1961, 1960, 1958, 1957, 1956, 1955, 1954, 1952, 1951, 1950, 1949, 1948, 1947, 1946, 1945, 1944, 1942, 1940, 1939, 1938, 1937, 1936, 1935, 1934, 1933, 1932, 1931, 1930, 1929, 1928, 1927, 1926, 1925, 1924, 1923, 1921, 1920

Address Researched	Address Not Identified in Research Source
4844 PACIFIC AVE	2012, 2007, 2004, 2003, 2001, 1999, 1996, 1995, 1992, 1991, 1990, 1986, 1985, 1981, 1980, 1976, 1975, 1972, 1971, 1970, 1969, 1967, 1966, 1965, 1964, 1963, 1962, 1961, 1960, 1958, 1957, 1956, 1955, 1954, 1952, 1951, 1950, 1949, 1948, 1947, 1946, 1945, 1944, 1942, 1940, 1939, 1938, 1937, 1936, 1935, 1934, 1933, 1932, 1931, 1930, 1929, 1928, 1927, 1926, 1925, 1924, 1923, 1921, 1920
4845 PACIFIC AVE	2012, 2007, 2006, 2004, 2003, 2001, 2000, 1999, 1996, 1995, 1992, 1991, 1990, 1986, 1985, 1981, 1980, 1976, 1975, 1972, 1971, 1970, 1967, 1966, 1965, 1964, 1962, 1961, 1960, 1958, 1956, 1955, 1954, 1952, 1951, 1950, 1949, 1947, 1946, 1945, 1944, 1942, 1940, 1939, 1938, 1937, 1936, 1935, 1934, 1933, 1932, 1931, 1930, 1929, 1928, 1927, 1926, 1925, 1924, 1923, 1921, 1920
4846 AGATE AVE	2012, 2007, 2004, 2003, 2001, 1999, 1996, 1992, 1991, 1990, 1986, 1985, 1981, 1980, 1976, 1975, 1972, 1971, 1970, 1969, 1967, 1966, 1965, 1964, 1963, 1962, 1961, 1960, 1958, 1957, 1956, 1955, 1954, 1952, 1951, 1950, 1949, 1948, 1947, 1946, 1945, 1944, 1942, 1940, 1939, 1938, 1937, 1936, 1935, 1934, 1933, 1932, 1931, 1930, 1929, 1928, 1927, 1926, 1925, 1924, 1923, 1921, 1920
4847 DAISY AVE	2012, 2007, 2004, 2003, 2001, 1999, 1996, 1992, 1991, 1990, 1986, 1985, 1981, 1980, 1976, 1975, 1972, 1971, 1970, 1969, 1967, 1966, 1965, 1964, 1963, 1962, 1961, 1960, 1958, 1957, 1956, 1955, 1954, 1952, 1951, 1950, 1949, 1948, 1947, 1946, 1945, 1944, 1942, 1940, 1939, 1938, 1937, 1936, 1935, 1934, 1933, 1932, 1931, 1930, 1929, 1928, 1927, 1926, 1925, 1924, 1923, 1921, 1920
4847 GULF AVE	2012, 2007, 2006, 2004, 2003, 2001, 1999, 1996, 1995, 1992, 1990, 1986, 1981, 1976, 1975, 1972, 1971, 1970, 1969, 1967, 1966, 1965, 1964, 1963, 1962, 1961, 1960, 1958, 1957, 1956, 1955, 1954, 1952, 1951, 1950, 1949, 1948, 1947, 1946, 1945, 1944, 1942, 1940, 1939, 1938, 1937, 1936, 1935, 1934, 1933, 1932, 1931, 1930, 1929, 1928, 1927, 1926, 1925, 1924, 1923, 1921, 1920
4847 OREGON AVE	2012, 2007, 2006, 2004, 2003, 2001, 2000, 1999, 1996, 1995, 1992, 1991, 1990, 1986, 1985, 1981, 1980, 1976, 1975, 1972, 1971, 1970, 1967, 1966, 1965, 1964, 1963, 1962, 1961, 1960, 1958, 1957, 1956, 1955, 1954, 1952, 1951, 1950, 1949, 1948, 1947, 1946, 1945, 1944, 1942, 1940, 1939, 1938, 1937, 1936, 1935, 1934, 1933, 1932, 1931, 1930, 1929, 1928, 1927, 1926, 1925, 1924, 1923, 1921, 1920
4849 DAISY AVE	2012, 2007, 2004, 2003, 2001, 1999, 1996, 1995, 1992, 1991, 1990, 1986, 1985, 1981, 1980, 1976, 1975, 1972, 1971, 1970, 1969, 1967, 1966, 1965, 1964, 1963, 1962, 1961, 1960, 1958, 1957, 1956, 1955, 1954, 1952, 1951, 1950, 1949, 1948, 1947, 1946, 1945, 1944, 1942, 1940, 1939, 1938, 1937, 1936, 1935, 1934, 1933, 1932, 1931, 1930, 1929, 1928, 1927, 1926, 1925, 1924, 1923, 1921, 1920
4850 AGATE AVE	2012, 2007, 2004, 2003, 2001, 1999, 1996, 1995, 1992, 1990, 1986, 1981, 1980, 1976, 1972, 1971, 1970, 1969, 1967, 1966, 1965, 1964, 1963, 1962, 1961, 1960, 1958, 1957, 1956, 1955, 1954, 1952, 1951, 1950, 1949, 1948, 1947, 1946, 1945, 1944, 1942, 1940, 1939, 1938, 1937, 1936, 1935, 1934, 1933, 1932, 1931, 1930, 1929, 1928, 1927, 1926, 1925, 1924, 1923, 1921, 1920
4851 AGATE AVE	2012, 2007, 2004, 2003, 2001, 1999, 1996, 1995, 1992, 1991, 1990, 1986, 1985, 1981, 1980, 1976, 1975, 1972, 1971, 1970, 1969, 1967, 1966, 1965, 1964, 1963, 1962, 1961, 1960, 1958, 1957, 1956, 1955, 1954, 1952, 1951, 1950, 1949, 1948, 1947, 1946, 1945, 1944, 1942, 1940, 1939, 1938, 1937, 1936, 1935, 1934, 1933, 1932, 1931, 1930, 1929, 1928, 1927, 1926, 1925, 1924, 1923, 1921, 1920
4851 DAISY AVE	2012, 2007, 2004, 2003, 2001, 1999, 1996, 1995, 1992, 1991, 1990, 1986, 1985, 1981, 1980, 1976, 1972, 1971, 1970, 1967, 1966, 1965, 1962, 1961, 1958, 1956, 1955, 1954, 1951, 1949, 1947, 1946, 1945, 1944, 1942, 1940, 1939, 1938, 1937, 1936, 1935, 1934, 1933, 1932, 1931, 1930, 1929, 1928, 1927, 1926, 1925, 1924, 1923, 1921, 1920
4851 GULF AVE	2012, 2007, 2004, 2003, 2001, 1999, 1996, 1995, 1992, 1991, 1990, 1986, 1985, 1981, 1980, 1976, 1975, 1972, 1971, 1970, 1969, 1967, 1966, 1965, 1964, 1963, 1962, 1961, 1960, 1958, 1957, 1956, 1955, 1954, 1952, 1951, 1950, 1949, 1948, 1947, 1946, 1945, 1944, 1942, 1940, 1939, 1938, 1937, 1936, 1935, 1934, 1933, 1932, 1931, 1930, 1929, 1928, 1927, 1926, 1925, 1924, 1923, 1921, 1920
4851 OREGON AVE	2012, 2007, 2004, 2003, 2001, 1999, 1996, 1992, 1990, 1986, 1981, 1976, 1975, 1972, 1971, 1970, 1969, 1967, 1966, 1965, 1964, 1963, 1962, 1961, 1960, 1958, 1957, 1956, 1955, 1954, 1952, 1951, 1950, 1949, 1948, 1947, 1946, 1945, 1944, 1942, 1940, 1939, 1938, 1937, 1936, 1935, 1934, 1933, 1932, 1931, 1930, 1929, 1928, 1927, 1926, 1925, 1924, 1923, 1921, 1920

Address Researched	Address Not Identified in Research Source
4853 AGATE AVE	2012, 2007, 2004, 2003, 2001, 1999, 1996, 1992, 1990, 1986, 1985, 1981, 1976, 1975, 1972, 1971, 1970, 1969, 1967, 1966, 1965, 1964, 1963, 1962, 1961, 1960, 1958, 1957, 1956, 1955, 1954, 1952, 1951, 1950, 1949, 1948, 1947, 1946, 1945, 1944, 1942, 1940, 1939, 1938, 1937, 1936, 1935, 1934, 1933, 1932, 1931, 1930, 1929, 1928, 1927, 1926, 1925, 1924, 1923, 1921, 1920
4853 GULF AVE	2012, 2007, 2004, 2003, 2001, 1999, 1996, 1992, 1991, 1990, 1986, 1981, 1976, 1975, 1972, 1971, 1970, 1969, 1967, 1966, 1965, 1964, 1963, 1962, 1961, 1960, 1958, 1957, 1956, 1955, 1954, 1952, 1951, 1950, 1949, 1948, 1947, 1946, 1945, 1944, 1942, 1940, 1939, 1938, 1937, 1936, 1935, 1934, 1933, 1932, 1931, 1930, 1929, 1928, 1927, 1926, 1925, 1924, 1923, 1921, 1920
4853 OREGON AVE	2012, 2007, 2004, 2003, 2001, 1999, 1996, 1992, 1990, 1986, 1981, 1980, 1976, 1972, 1971, 1970, 1967, 1966, 1965, 1964, 1963, 1962, 1961, 1960, 1958, 1957, 1956, 1955, 1954, 1952, 1951, 1950, 1949, 1948, 1947, 1946, 1945, 1944, 1942, 1940, 1939, 1938, 1937, 1936, 1935, 1934, 1933, 1932, 1931, 1930, 1929, 1928, 1927, 1926, 1925, 1924, 1923, 1921, 1920
4853 PACIFIC AVE	2012, 2007, 2004, 2003, 2001, 1999, 1996, 1995, 1992, 1991, 1990, 1986, 1981, 1976, 1972, 1971, 1970, 1967, 1966, 1965, 1964, 1962, 1961, 1960, 1958, 1957, 1956, 1955, 1954, 1952, 1951, 1950, 1949, 1948, 1947, 1946, 1945, 1944, 1942, 1940, 1939, 1938, 1937, 1936, 1935, 1934, 1933, 1932, 1931, 1930, 1929, 1928, 1927, 1926, 1925, 1924, 1923, 1921, 1920
4853 PACIFIC LN	2012, 2007, 2006, 2004, 2003, 2001, 2000, 1999, 1996, 1995, 1992, 1991, 1990, 1986, 1985, 1981, 1980, 1976, 1975, 1972, 1971, 1970, 1969, 1967, 1966, 1965, 1964, 1963, 1962, 1961, 1958, 1956, 1955, 1954, 1952, 1951, 1950, 1949, 1948, 1947, 1946, 1945, 1944, 1942, 1940, 1939, 1938, 1937, 1936, 1935, 1934, 1933, 1932, 1931, 1930, 1929, 1928, 1927, 1926, 1925, 1924, 1923, 1921, 1920
4854 DAISY AVE	2012, 2007, 2004, 2003, 2001, 1999, 1996, 1992, 1991, 1990, 1986, 1981, 1976, 1975, 1972, 1971, 1970, 1967, 1966, 1965, 1964, 1962, 1961, 1958, 1956, 1955, 1954, 1951, 1949, 1948, 1947, 1946, 1945, 1944, 1942, 1940, 1939, 1938, 1937, 1936, 1935, 1934, 1933, 1932, 1931, 1930, 1929, 1928, 1927, 1926, 1925, 1924, 1923, 1921, 1920
4854 OREGON AVE	2012, 2007, 2004, 2003, 2001, 1999, 1996, 1995, 1992, 1991, 1990, 1986, 1985, 1981, 1980, 1976, 1975, 1972, 1971, 1970, 1967, 1966, 1965, 1964, 1962, 1961, 1960, 1958, 1957, 1956, 1955, 1954, 1952, 1951, 1950, 1949, 1948, 1947, 1946, 1945, 1944, 1942, 1940, 1939, 1938, 1937, 1936, 1935, 1934, 1933, 1932, 1931, 1930, 1929, 1928, 1927, 1926, 1925, 1924, 1923, 1921, 1920
4854 PACIFIC AVE	2012, 2007, 2006, 2004, 2003, 2001, 1999, 1996, 1995, 1992, 1991, 1990, 1986, 1985, 1981, 1980, 1976, 1975, 1972, 1971, 1970, 1967, 1966, 1965, 1964, 1962, 1961, 1960, 1958, 1956, 1955, 1954, 1951, 1950, 1949, 1947, 1946, 1945, 1942, 1940, 1938, 1937, 1936, 1935, 1934, 1933, 1932, 1931, 1930, 1929, 1928, 1927, 1926, 1925, 1924, 1923, 1921, 1920
4855 PACIFIC AVE	2012, 2007, 2004, 2003, 2001, 1999, 1996, 1995, 1992, 1990, 1986, 1981, 1976, 1972, 1971, 1970, 1967, 1966, 1965, 1964, 1963, 1962, 1961, 1960, 1958, 1956, 1955, 1954, 1951, 1950, 1949, 1947, 1946, 1945, 1944, 1942, 1940, 1939, 1938, 1937, 1936, 1935, 1934, 1933, 1932, 1931, 1930, 1929, 1928, 1927, 1926, 1925, 1924, 1923, 1921, 1920
4856 AGATE AVE	2012, 2007, 2004, 2003, 2001, 1999, 1996, 1992, 1991, 1990, 1986, 1985, 1981, 1980, 1976, 1975, 1972, 1971, 1970, 1969, 1967, 1966, 1965, 1964, 1963, 1962, 1961, 1960, 1958, 1957, 1956, 1955, 1954, 1952, 1951, 1950, 1949, 1948, 1947, 1946, 1945, 1944, 1942, 1940, 1939, 1938, 1937, 1936, 1935, 1934, 1933, 1932, 1931, 1930, 1929, 1928, 1927, 1926, 1925, 1924, 1923, 1921, 1920
4856 OREGON AVE	2012, 2007, 2006, 2004, 2003, 2001, 2000, 1999, 1996, 1995, 1992, 1991, 1990, 1986, 1981, 1980, 1976, 1975, 1972, 1971, 1970, 1967, 1966, 1965, 1964, 1962, 1961, 1960, 1958, 1957, 1956, 1955, 1954, 1952, 1951, 1950, 1949, 1948, 1947, 1946, 1945, 1944, 1942, 1940, 1939, 1938, 1937, 1936, 1935, 1934, 1933, 1932, 1931, 1930, 1929, 1928, 1927, 1926, 1925, 1924, 1923, 1921, 1920
4857 AGATE AVE	2012, 2007, 2006, 2004, 2003, 2001, 1999, 1996, 1995, 1992, 1991, 1990, 1986, 1985, 1981, 1976, 1975, 1972, 1971, 1970, 1969, 1967, 1966, 1965, 1964, 1963, 1962, 1961, 1960, 1958, 1957, 1956, 1955, 1954, 1952, 1951, 1950, 1949, 1948, 1947, 1946, 1945, 1944, 1942, 1940, 1939, 1938, 1937, 1936, 1935, 1934, 1933, 1932, 1931, 1930, 1929, 1928, 1927, 1926, 1925, 1924, 1923, 1921, 1920

Address Researched	Address Not Identified in Research Source
4857 OREGON AVE	2012, 2007, 2004, 2003, 2001, 1999, 1996, 1995, 1992, 1991, 1990, 1986, 1985, 1981, 1980, 1976, 1975, 1972, 1971, 1970, 1967, 1966, 1965, 1964, 1963, 1962, 1961, 1960, 1958, 1957, 1956, 1955, 1954, 1952, 1951, 1950, 1949, 1948, 1947, 1946, 1945, 1944, 1942, 1940, 1939, 1938, 1937, 1936, 1935, 1934, 1933, 1932, 1931, 1930, 1929, 1928, 1927, 1926, 1925, 1924, 1923, 1921, 1920
4860 AGATE AVE	2012, 2007, 2006, 2004, 2003, 2001, 1999, 1996, 1995, 1992, 1991, 1990, 1986, 1981, 1976, 1975, 1972, 1971, 1970, 1969, 1967, 1966, 1965, 1964, 1963, 1962, 1961, 1960, 1958, 1957, 1956, 1955, 1954, 1952, 1951, 1950, 1949, 1948, 1947, 1946, 1945, 1944, 1942, 1940, 1939, 1938, 1937, 1936, 1935, 1934, 1933, 1932, 1931, 1930, 1929, 1928, 1927, 1926, 1925, 1924, 1923, 1921, 1920
4860 PACIFIC AVE	2012, 2007, 2004, 2003, 2001, 1999, 1996, 1995, 1992, 1991, 1990, 1986, 1985, 1981, 1976, 1972, 1971, 1970, 1967, 1966, 1965, 1964, 1962, 1961, 1960, 1958, 1957, 1956, 1955, 1954, 1951, 1950, 1949, 1947, 1946, 1945, 1942, 1940, 1939, 1938, 1937, 1936, 1935, 1934, 1933, 1932, 1931, 1930, 1929, 1928, 1927, 1926, 1925, 1924, 1923, 1921, 1920
4860 PACIFIC LN	2012, 2007, 2006, 2004, 2003, 2001, 2000, 1999, 1996, 1995, 1992, 1991, 1990, 1986, 1985, 1981, 1980, 1976, 1975, 1972, 1971, 1970, 1969, 1967, 1966, 1965, 1964, 1963, 1962, 1961, 1958, 1957, 1956, 1955, 1954, 1952, 1951, 1950, 1949, 1948, 1947, 1946, 1945, 1944, 1942, 1940, 1939, 1938, 1937, 1936, 1935, 1934, 1933, 1932, 1931, 1930, 1929, 1928, 1927, 1926, 1925, 1924, 1923, 1921, 1920
4861 DAISY AVE	2012, 2007, 2006, 2004, 2003, 2001, 2000, 1999, 1996, 1995, 1992, 1991, 1990, 1986, 1985, 1981, 1980, 1976, 1975, 1972, 1971, 1970, 1969, 1967, 1966, 1965, 1964, 1963, 1962, 1961, 1960, 1958, 1957, 1956, 1955, 1954, 1952, 1951, 1950, 1949, 1948, 1947, 1946, 1945, 1944, 1942, 1940, 1938, 1937, 1936, 1935, 1934, 1933, 1932, 1931, 1930, 1929, 1928, 1927, 1926, 1925, 1924, 1923, 1921, 1920
4861 GULF AVE	2012, 2007, 2004, 2003, 2001, 1999, 1996, 1995, 1992, 1990, 1986, 1985, 1981, 1980, 1976, 1975, 1972, 1971, 1970, 1969, 1967, 1966, 1965, 1964, 1963, 1962, 1961, 1960, 1958, 1957, 1956, 1955, 1954, 1952, 1951, 1950, 1949, 1948, 1947, 1946, 1945, 1944, 1942, 1940, 1939, 1938, 1937, 1936, 1935, 1934, 1933, 1932, 1931, 1930, 1929, 1928, 1927, 1926, 1925, 1924, 1923, 1921, 1920
4861 GULF AVE	2006, 2004, 2003, 2001, 2000, 1999, 1996, 1995, 1992, 1991, 1990, 1986, 1985, 1981, 1980, 1976, 1975, 1972, 1971, 1970, 1969, 1967, 1966, 1965, 1964, 1963, 1962, 1961, 1960, 1958, 1957, 1956, 1955, 1954, 1952, 1951, 1950, 1949, 1948, 1947, 1946, 1945, 1944, 1942, 1940, 1939, 1938, 1937, 1936, 1935, 1934, 1933, 1932, 1931, 1930, 1929, 1928, 1927, 1926, 1925, 1924, 1923, 1921, 1920
4861 OREGON AVE	2012, 2007, 2004, 2003, 2001, 1999, 1996, 1995, 1992, 1991, 1990, 1986, 1985, 1981, 1980, 1976, 1975, 1972, 1971, 1970, 1967, 1966, 1965, 1964, 1963, 1962, 1961, 1960, 1958, 1957, 1956, 1955, 1954, 1952, 1951, 1950, 1949, 1948, 1947, 1946, 1945, 1944, 1942, 1940, 1939, 1938, 1937, 1936, 1935, 1934, 1933, 1932, 1931, 1930, 1929, 1928, 1927, 1926, 1925, 1924, 1923, 1921, 1920
4861 PACIFIC AVE	2012, 2007, 2004, 2003, 2001, 1999, 1996, 1995, 1992, 1990, 1986, 1981, 1976, 1972, 1971, 1970, 1967, 1966, 1965, 1964, 1962, 1961, 1960, 1958, 1956, 1955, 1954, 1951, 1950, 1949, 1947, 1946, 1945, 1942, 1940, 1938, 1937, 1936, 1934, 1933, 1932, 1931, 1930, 1929, 1928, 1927, 1926, 1925, 1924, 1923, 1921, 1920
4861 PACIFIC LN	2012, 2007, 2006, 2004, 2003, 2001, 2000, 1999, 1996, 1995, 1992, 1991, 1990, 1986, 1985, 1981, 1980, 1976, 1975, 1972, 1971, 1970, 1969, 1967, 1966, 1965, 1963, 1962, 1961, 1960, 1958, 1957, 1956, 1955, 1954, 1952, 1951, 1950, 1949, 1948, 1947, 1946, 1945, 1944, 1942, 1940, 1939, 1938, 1937, 1936, 1935, 1934, 1933, 1932, 1931, 1930, 1929, 1928, 1927, 1926, 1925, 1924, 1923, 1921, 1920
4864 AGATE AVE	2012, 2007, 2006, 2004, 2003, 2001, 1999, 1996, 1995, 1992, 1990, 1986, 1981, 1980, 1976, 1975, 1972, 1971, 1970, 1969, 1967, 1966, 1965, 1964, 1963, 1962, 1961, 1960, 1958, 1957, 1956, 1955, 1954, 1952, 1951, 1950, 1949, 1948, 1947, 1946, 1945, 1944, 1942, 1940, 1939, 1938, 1937, 1936, 1935, 1934, 1933, 1932, 1931, 1930, 1929, 1928, 1927, 1926, 1925, 1924, 1923, 1921, 1920
4864 DAISY AVE	2012, 2007, 2004, 2003, 2001, 1999, 1996, 1992, 1990, 1986, 1981, 1976, 1972, 1971, 1970, 1967, 1966, 1965, 1962, 1961, 1958, 1956, 1955, 1954, 1951, 1950, 1949, 1947, 1946, 1945, 1944, 1942, 1940, 1939, 1938, 1937, 1936, 1935, 1934, 1933, 1932, 1931, 1930, 1929, 1928, 1927, 1926, 1925, 1924, 1923, 1921, 1920

Address Researched	Address Not Identified in Research Source
4864 OREGON AVE	2012, 2007, 2004, 2003, 2001, 1999, 1996, 1992, 1991, 1990, 1986, 1985, 1981, 1980, 1976, 1975, 1972, 1971, 1970, 1967, 1966, 1965, 1964, 1962, 1961, 1960, 1958, 1957, 1956, 1955, 1954, 1952, 1951, 1950, 1949, 1948, 1947, 1946, 1945, 1944, 1942, 1940, 1939, 1938, 1937, 1936, 1935, 1934, 1933, 1932, 1931, 1930, 1929, 1928, 1927, 1926, 1925, 1924, 1923, 1921, 1920
4865 DAISY AVE	2012, 2007, 2004, 2003, 2001, 1999, 1996, 1995, 1992, 1991, 1990, 1986, 1985, 1981, 1976, 1972, 1971, 1970, 1967, 1966, 1965, 1962, 1961, 1958, 1956, 1955, 1954, 1951, 1949, 1947, 1946, 1945, 1944, 1942, 1940, 1939, 1938, 1937, 1936, 1935, 1934, 1933, 1932, 1931, 1930, 1929, 1928, 1927, 1926, 1925, 1924, 1923, 1921, 1920
4865 GULF AVE	2012, 2007, 2004, 2003, 2001, 1999, 1996, 1995, 1992, 1991, 1990, 1986, 1985, 1981, 1980, 1976, 1975, 1972, 1971, 1970, 1969, 1967, 1966, 1965, 1964, 1963, 1962, 1961, 1960, 1958, 1957, 1956, 1955, 1954, 1952, 1951, 1950, 1949, 1948, 1947, 1946, 1945, 1944, 1942, 1940, 1939, 1938, 1937, 1936, 1935, 1934, 1933, 1932, 1931, 1930, 1929, 1928, 1927, 1926, 1925, 1924, 1923, 1921, 1920
4865 OREGON AVE	2012, 2007, 2004, 2003, 2001, 1999, 1996, 1992, 1990, 1986, 1981, 1976, 1972, 1971, 1970, 1967, 1966, 1965, 1964, 1963, 1962, 1961, 1960, 1958, 1957, 1956, 1955, 1954, 1952, 1951, 1950, 1949, 1948, 1947, 1946, 1945, 1944, 1942, 1940, 1939, 1938, 1937, 1936, 1935, 1934, 1933, 1932, 1931, 1930, 1929, 1928, 1927, 1926, 1925, 1924, 1923, 1921, 1920
4866 DAISY AVE	2012, 2007, 2004, 2003, 2001, 1999, 1996, 1995, 1992, 1990, 1986, 1985, 1981, 1976, 1975, 1972, 1971, 1970, 1967, 1966, 1965, 1962, 1961, 1958, 1956, 1955, 1954, 1951, 1949, 1947, 1946, 1945, 1942, 1940, 1938, 1937, 1936, 1934, 1933, 1932, 1931, 1930, 1929, 1928, 1927, 1926, 1925, 1924, 1923, 1921, 1920
4866 OREGON AVE	2012, 2007, 2004, 2003, 2001, 1999, 1996, 1995, 1992, 1991, 1990, 1986, 1985, 1981, 1980, 1976, 1975, 1972, 1971, 1970, 1967, 1966, 1965, 1964, 1962, 1961, 1960, 1958, 1957, 1956, 1955, 1954, 1952, 1951, 1950, 1949, 1948, 1947, 1946, 1945, 1944, 1942, 1940, 1939, 1938, 1937, 1936, 1935, 1934, 1933, 1932, 1931, 1930, 1929, 1928, 1927, 1926, 1925, 1924, 1923, 1921, 1920
4866 OREGON ST	2012, 2007, 2006, 2004, 2003, 2001, 2000, 1999, 1996, 1995, 1992, 1991, 1990, 1986, 1985, 1981, 1980, 1976, 1975, 1972, 1971, 1970, 1969, 1967, 1966, 1965, 1963, 1962, 1961, 1960, 1958, 1957, 1956, 1955, 1954, 1952, 1951, 1950, 1949, 1948, 1947, 1946, 1945, 1944, 1942, 1940, 1939, 1938, 1937, 1936, 1935, 1934, 1933, 1932, 1931, 1930, 1929, 1928, 1927, 1926, 1925, 1924, 1923, 1921, 1920
4867 PACIFIC AVE	2012, 2007, 2004, 2003, 2001, 1999, 1996, 1995, 1992, 1990, 1986, 1981, 1976, 1975, 1972, 1971, 1970, 1967, 1966, 1965, 1964, 1962, 1961, 1960, 1958, 1956, 1955, 1954, 1951, 1950, 1949, 1947, 1946, 1945, 1942, 1940, 1938, 1937, 1936, 1934, 1933, 1932, 1931, 1930, 1929, 1928, 1927, 1926, 1925, 1924, 1923, 1921, 1920
4867 PACIFIC LN	2012, 2007, 2006, 2004, 2003, 2001, 2000, 1999, 1996, 1995, 1992, 1991, 1990, 1986, 1985, 1981, 1980, 1976, 1975, 1972, 1971, 1970, 1969, 1967, 1966, 1965, 1963, 1962, 1961, 1958, 1956, 1955, 1954, 1952, 1951, 1950, 1949, 1948, 1947, 1946, 1945, 1944, 1942, 1940, 1939, 1938, 1937, 1936, 1935, 1934, 1933, 1932, 1931, 1930, 1929, 1928, 1927, 1926, 1925, 1924, 1923, 1921, 1920
4868 OREGON AVE	2012, 2007, 2004, 2003, 2001, 1999, 1996, 1995, 1992, 1991, 1990, 1986, 1985, 1981, 1976, 1975, 1972, 1971, 1970, 1967, 1966, 1965, 1964, 1962, 1961, 1960, 1958, 1957, 1956, 1955, 1954, 1952, 1951, 1950, 1949, 1948, 1947, 1946, 1945, 1944, 1942, 1940, 1939, 1938, 1937, 1936, 1935, 1934, 1933, 1932, 1931, 1930, 1929, 1928, 1927, 1926, 1925, 1924, 1923, 1921, 1920
4868 PACIFIC AVE	2012, 2007, 2004, 2003, 2001, 1999, 1996, 1995, 1992, 1990, 1986, 1981, 1976, 1972, 1971, 1970, 1967, 1966, 1965, 1964, 1962, 1961, 1960, 1958, 1956, 1955, 1954, 1951, 1950, 1949, 1947, 1946, 1945, 1944, 1942, 1940, 1939, 1938, 1937, 1936, 1935, 1934, 1933, 1932, 1931, 1930, 1929, 1928, 1927, 1926, 1925, 1924, 1923, 1921, 1920
4869 DAISY AVE	2012, 2007, 2004, 2003, 2001, 1999, 1996, 1992, 1990, 1986, 1981, 1976, 1972, 1971, 1970, 1967, 1966, 1965, 1962, 1961, 1958, 1956, 1955, 1954, 1951, 1950, 1949, 1947, 1946, 1945, 1944, 1942, 1940, 1939, 1938, 1937, 1936, 1935, 1934, 1933, 1932, 1931, 1930, 1929, 1928, 1927, 1926, 1925, 1924, 1923, 1921, 1920

Address Researched	Address Not Identified in Research Source
4869 PACIFIC AVE	2012, 2007, 2004, 2003, 2001, 2000, 1999, 1996, 1995, 1992, 1991, 1990, 1986, 1985, 1981, 1980, 1976, 1975, 1972, 1971, 1970, 1969, 1967, 1966, 1965, 1964, 1963, 1962, 1961, 1960, 1958, 1957, 1956, 1955, 1954, 1952, 1951, 1950, 1949, 1948, 1947, 1946, 1945, 1944, 1942, 1940, 1939, 1938, 1937, 1936, 1935, 1934, 1933, 1932, 1931, 1930, 1929, 1928, 1927, 1926, 1925, 1924, 1923, 1921, 1920
4870 OREGON AVE	2012, 2007, 2004, 2003, 2001, 1999, 1996, 1995, 1992, 1991, 1990, 1986, 1985, 1981, 1980, 1976, 1972, 1971, 1970, 1967, 1966, 1965, 1964, 1962, 1961, 1960, 1958, 1957, 1956, 1955, 1954, 1952, 1951, 1950, 1949, 1948, 1947, 1946, 1945, 1944, 1942, 1940, 1939, 1938, 1937, 1936, 1935, 1934, 1933, 1932, 1931, 1930, 1929, 1928, 1927, 1926, 1925, 1924, 1923, 1921, 1920
4870 OREGON ST	2012, 2007, 2006, 2004, 2003, 2001, 2000, 1999, 1996, 1995, 1992, 1991, 1990, 1986, 1985, 1981, 1980, 1976, 1975, 1972, 1971, 1970, 1969, 1967, 1966, 1965, 1963, 1962, 1961, 1960, 1958, 1957, 1956, 1955, 1954, 1952, 1951, 1950, 1949, 1948, 1947, 1946, 1945, 1944, 1942, 1940, 1939, 1938, 1937, 1936, 1935, 1934, 1933, 1932, 1931, 1930, 1929, 1928, 1927, 1926, 1925, 1924, 1923, 1921, 1920
4871 OREGON AVE	2012, 2007, 2006, 2004, 2003, 2001, 1999, 1996, 1995, 1992, 1990, 1986, 1981, 1980, 1976, 1975, 1972, 1971, 1970, 1967, 1966, 1965, 1964, 1963, 1962, 1961, 1960, 1958, 1957, 1956, 1955, 1954, 1952, 1951, 1950, 1949, 1948, 1947, 1946, 1945, 1944, 1942, 1940, 1939, 1938, 1937, 1936, 1935, 1934, 1933, 1932, 1931, 1930, 1929, 1928, 1927, 1926, 1925, 1924, 1923, 1921, 1920
4873 PACIFIC AVE	2012, 2007, 2006, 2004, 2003, 2001, 2000, 1999, 1996, 1995, 1992, 1991, 1990, 1986, 1985, 1981, 1980, 1976, 1975, 1972, 1971, 1970, 1969, 1967, 1966, 1965, 1964, 1962, 1961, 1960, 1958, 1957, 1956, 1955, 1954, 1952, 1951, 1950, 1949, 1948, 1947, 1946, 1945, 1944, 1942, 1940, 1939, 1938, 1937, 1936, 1935, 1934, 1933, 1932, 1931, 1930, 1929, 1928, 1927, 1926, 1925, 1924, 1923, 1921, 1920
4875 OREGON AVE	2012, 2007, 2004, 2003, 2001, 1999, 1996, 1995, 1992, 1991, 1990, 1986, 1985, 1981, 1980, 1976, 1972, 1971, 1970, 1969, 1967, 1966, 1965, 1964, 1963, 1962, 1961, 1960, 1958, 1957, 1956, 1955, 1954, 1952, 1951, 1950, 1949, 1948, 1947, 1946, 1945, 1944, 1942, 1940, 1939, 1938, 1937, 1936, 1935, 1934, 1933, 1932, 1931, 1930, 1929, 1928, 1927, 1926, 1925, 1924, 1923, 1921, 1920
4875 PACIFIC AVE	2012, 2007, 2004, 2003, 2001, 1999, 1996, 1995, 1992, 1991, 1990, 1986, 1985, 1981, 1976, 1972, 1971, 1970, 1967, 1966, 1965, 1964, 1962, 1961, 1960, 1958, 1956, 1955, 1954, 1951, 1950, 1949, 1947, 1946, 1945, 1944, 1942, 1940, 1939, 1938, 1937, 1936, 1935, 1934, 1933, 1932, 1931, 1930, 1929, 1928, 1927, 1926, 1925, 1924, 1923, 1921, 1920
4875 PACIFIC LN	2012, 2007, 2006, 2004, 2003, 2001, 2000, 1999, 1996, 1995, 1992, 1991, 1990, 1986, 1985, 1981, 1980, 1976, 1975, 1972, 1971, 1970, 1969, 1967, 1966, 1965, 1964, 1963, 1962, 1961, 1958, 1956, 1955, 1954, 1952, 1951, 1950, 1949, 1948, 1947, 1946, 1945, 1944, 1942, 1940, 1939, 1938, 1937, 1936, 1935, 1934, 1933, 1932, 1931, 1930, 1929, 1928, 1927, 1926, 1925, 1924, 1923, 1921, 1920
4876 DAISY AVE	2012, 2007, 2006, 2004, 2003, 2001, 1999, 1996, 1995, 1992, 1991, 1990, 1986, 1985, 1981, 1976, 1975, 1972, 1971, 1970, 1967, 1966, 1965, 1962, 1961, 1958, 1956, 1955, 1954, 1951, 1949, 1947, 1946, 1945, 1942, 1940, 1938, 1937, 1936, 1934, 1933, 1932, 1931, 1930, 1929, 1928, 1927, 1926, 1925, 1924, 1923, 1921, 1920
4876 OREGON AVE	2012, 2007, 2004, 2003, 2001, 1999, 1996, 1995, 1992, 1991, 1990, 1986, 1985, 1981, 1980, 1976, 1975, 1972, 1971, 1970, 1967, 1966, 1965, 1964, 1962, 1961, 1960, 1958, 1957, 1956, 1955, 1954, 1952, 1951, 1950, 1949, 1948, 1947, 1946, 1945, 1944, 1942, 1940, 1939, 1938, 1937, 1936, 1935, 1934, 1933, 1932, 1931, 1930, 1929, 1928, 1927, 1926, 1925, 1924, 1923, 1921, 1920
4876 OREGON ST	2012, 2007, 2006, 2004, 2003, 2001, 2000, 1999, 1996, 1995, 1992, 1991, 1990, 1986, 1985, 1981, 1980, 1976, 1975, 1972, 1971, 1970, 1969, 1967, 1966, 1965, 1963, 1962, 1961, 1960, 1958, 1957, 1956, 1955, 1954, 1952, 1951, 1950, 1949, 1948, 1947, 1946, 1945, 1944, 1942, 1940, 1939, 1938, 1937, 1936, 1935, 1934, 1933, 1932, 1931, 1930, 1929, 1928, 1927, 1926, 1925, 1924, 1923, 1921, 1920
4877 DAISY AVE	2012, 2007, 2004, 2003, 2001, 1999, 1996, 1992, 1990, 1986, 1981, 1976, 1975, 1972, 1971, 1970, 1967, 1966, 1965, 1962, 1961, 1958, 1956, 1955, 1954, 1951, 1949, 1947, 1946, 1945, 1944, 1942, 1940, 1939, 1938, 1937, 1936, 1935, 1934, 1933, 1932, 1931, 1930, 1929, 1928, 1927, 1926, 1925, 1924, 1923, 1921, 1920

Address Researched	Address Not Identified in Research Source
4877 PACIFIC AVE	2012, 2007, 2004, 2003, 2001, 1999, 1996, 1995, 1992, 1991, 1990, 1986, 1985, 1981, 1980, 1976, 1972, 1971, 1970, 1967, 1966, 1965, 1964, 1963, 1962, 1961, 1960, 1958, 1957, 1956, 1955, 1954, 1952, 1951, 1950, 1949, 1947, 1946, 1945, 1944, 1942, 1940, 1939, 1938, 1937, 1936, 1935, 1934, 1933, 1932, 1931, 1930, 1929, 1928, 1927, 1926, 1925, 1924, 1923, 1921, 1920
4877 PACIFIC LN	2012, 2007, 2006, 2004, 2003, 2001, 2000, 1999, 1996, 1995, 1992, 1991, 1990, 1986, 1985, 1981, 1980, 1976, 1975, 1972, 1971, 1970, 1969, 1967, 1966, 1965, 1963, 1962, 1961, 1960, 1958, 1957, 1956, 1955, 1954, 1952, 1951, 1950, 1949, 1948, 1947, 1946, 1945, 1944, 1942, 1940, 1939, 1938, 1937, 1936, 1935, 1934, 1933, 1932, 1931, 1930, 1929, 1928, 1927, 1926, 1925, 1924, 1923, 1921, 1920
4878 OREGON AVE	2012, 2007, 2006, 2004, 2003, 2001, 2000, 1999, 1996, 1995, 1992, 1991, 1990, 1986, 1985, 1981, 1980, 1976, 1975, 1972, 1971, 1970, 1967, 1966, 1965, 1964, 1962, 1961, 1960, 1958, 1957, 1956, 1955, 1954, 1952, 1951, 1950, 1949, 1948, 1947, 1946, 1945, 1944, 1942, 1940, 1939, 1938, 1937, 1936, 1935, 1934, 1933, 1932, 1931, 1930, 1929, 1928, 1927, 1926, 1925, 1924, 1923, 1921, 1920
4878 OREGON ST	2012, 2007, 2006, 2004, 2003, 2001, 2000, 1999, 1996, 1995, 1992, 1991, 1990, 1986, 1985, 1981, 1980, 1976, 1975, 1972, 1971, 1970, 1969, 1967, 1966, 1965, 1963, 1962, 1961, 1960, 1958, 1957, 1956, 1955, 1954, 1952, 1951, 1950, 1949, 1948, 1947, 1946, 1945, 1944, 1942, 1940, 1939, 1938, 1937, 1936, 1935, 1934, 1933, 1932, 1931, 1930, 1929, 1928, 1927, 1926, 1925, 1924, 1923, 1921, 1920
4879 OREGON AVE	2012, 2007, 2004, 2003, 2001, 1999, 1996, 1995, 1992, 1991, 1990, 1986, 1985, 1981, 1980, 1976, 1972, 1971, 1970, 1969, 1967, 1966, 1965, 1964, 1963, 1962, 1961, 1960, 1958, 1957, 1956, 1955, 1954, 1952, 1951, 1950, 1949, 1948, 1947, 1946, 1945, 1944, 1942, 1940, 1939, 1938, 1937, 1936, 1935, 1934, 1933, 1932, 1931, 1930, 1929, 1928, 1927, 1926, 1925, 1924, 1923, 1921, 1920
90 47TH W	2012, 2007, 2006, 2004, 2003, 2001, 1999, 1996, 1995, 1992, 1991, 1990, 1986, 1985, 1981, 1980, 1976, 1975, 1972, 1971, 1970, 1969, 1967, 1966, 1965, 1964, 1963, 1962, 1961, 1960, 1958, 1957, 1956, 1955, 1954, 1952, 1951, 1950, 1949, 1948, 1947, 1946, 1945, 1944, 1942, 1940, 1939, 1938, 1937, 1936, 1935, 1934, 1933, 1932, 1931, 1930, 1929, 1928, 1927, 1926, 1925, 1924, 1923, 1921, 1920
90 47TH ST W	2012, 2007, 2006, 2004, 2003, 2001, 2000, 1999, 1996, 1995, 1992, 1991, 1990, 1986, 1985, 1981, 1980, 1976, 1975, 1972, 1971, 1970, 1967, 1966, 1965, 1964, 1963, 1962, 1961, 1960, 1958, 1957, 1956, 1955, 1954, 1952, 1951, 1950, 1949, 1948, 1947, 1946, 1945, 1944, 1942, 1940, 1939, 1938, 1937, 1936, 1935, 1934, 1933, 1932, 1931, 1930, 1929, 1928, 1927, 1926, 1925, 1924, 1923, 1921, 1920
90 W 47TH ST	2012, 2007, 2004, 2003, 2001, 2000, 1999, 1996, 1992, 1990, 1986, 1981, 1976, 1972, 1971, 1970, 1969, 1967, 1966, 1965, 1963, 1962, 1961, 1960, 1958, 1957, 1956, 1955, 1954, 1952, 1951, 1950, 1949, 1948, 1947, 1946, 1945, 1944, 1942, 1940, 1939, 1938, 1937, 1936, 1935, 1934, 1933, 1932, 1931, 1930, 1929, 1928, 1927, 1926, 1925, 1924, 1923, 1921, 1920
96 47TH W	2012, 2007, 2006, 2004, 2003, 2001, 1999, 1996, 1995, 1992, 1991, 1990, 1986, 1985, 1981, 1980, 1976, 1975, 1972, 1971, 1970, 1969, 1967, 1966, 1965, 1964, 1963, 1962, 1961, 1960, 1958, 1957, 1956, 1955, 1954, 1952, 1951, 1950, 1949, 1947, 1946, 1945, 1944, 1942, 1940, 1939, 1938, 1937, 1936, 1935, 1934, 1933, 1932, 1931, 1930, 1929, 1928, 1927, 1926, 1925, 1924, 1923, 1921, 1920
96 47TH ST W	2012, 2007, 2006, 2004, 2003, 2001, 2000, 1999, 1996, 1995, 1992, 1991, 1990, 1986, 1985, 1981, 1980, 1976, 1975, 1972, 1971, 1970, 1967, 1966, 1965, 1964, 1963, 1962, 1961, 1960, 1958, 1957, 1956, 1955, 1954, 1952, 1951, 1950, 1949, 1948, 1947, 1946, 1945, 1944, 1942, 1940, 1939, 1938, 1937, 1936, 1935, 1934, 1933, 1932, 1931, 1930, 1929, 1928, 1927, 1926, 1925, 1924, 1923, 1921, 1920
96 W 47TH ST	2012, 2007, 2004, 2003, 2001, 2000, 1999, 1996, 1995, 1992, 1991, 1990, 1986, 1981, 1976, 1972, 1971, 1970, 1969, 1967, 1966, 1965, 1962, 1961, 1958, 1956, 1955, 1952, 1951, 1949, 1948, 1947, 1946, 1945, 1944, 1942, 1940, 1939, 1938, 1937, 1936, 1935, 1934, 1933, 1932, 1931, 1930, 1929, 1928, 1927, 1926, 1925, 1924, 1923, 1921, 1920
98 W 47TH ST	2012, 2007, 2006, 2004, 2003, 2001, 2000, 1999, 1996, 1995, 1992, 1991, 1990, 1986, 1985, 1981, 1980, 1976, 1975, 1972, 1971, 1970, 1969, 1967, 1966, 1965, 1964, 1963, 1962, 1961, 1960, 1958, 1956, 1955, 1954, 1952, 1951, 1950, 1949, 1948, 1947, 1946, 1945, 1944, 1942, 1940, 1939, 1938, 1937, 1936, 1935, 1934, 1933, 1932, 1931, 1930, 1929, 1928, 1927, 1926, 1925, 1924, 1923, 1921, 1920

Address Researched	Address Not Identified in Research Source
99 48TH W	2012, 2007, 2006, 2004, 2003, 2001, 1999, 1996, 1995, 1992, 1991, 1990, 1986, 1985, 1981, 1980, 1976, 1975, 1972, 1971, 1970, 1969, 1967, 1966, 1965, 1964, 1963, 1962, 1961, 1960, 1958, 1957, 1956, 1955, 1954, 1952, 1951, 1950, 1949, 1948, 1947, 1946, 1945, 1944, 1942, 1940, 1939, 1938, 1937, 1936, 1935, 1934, 1933, 1932, 1931, 1930, 1929, 1928, 1927, 1926, 1925, 1924, 1923, 1921, 1920
99 48TH ST W	2012, 2007, 2006, 2004, 2003, 2001, 2000, 1999, 1996, 1995, 1992, 1991, 1990, 1986, 1985, 1981, 1980, 1976, 1975, 1972, 1971, 1970, 1967, 1966, 1965, 1964, 1963, 1962, 1961, 1960, 1958, 1957, 1956, 1955, 1954, 1952, 1951, 1950, 1949, 1948, 1947, 1946, 1945, 1944, 1942, 1940, 1939, 1938, 1937, 1936, 1935, 1934, 1933, 1932, 1931, 1930, 1929, 1928, 1927, 1926, 1925, 1924, 1923, 1921, 1920
99 W 48TH ST	2012, 2007, 2004, 2003, 2001, 2000, 1999, 1996, 1995, 1992, 1991, 1990, 1986, 1985, 1981, 1976, 1975, 1972, 1971, 1970, 1969, 1967, 1966, 1965, 1964, 1962, 1961, 1960, 1958, 1956, 1955, 1951, 1950, 1949, 1948, 1947, 1946, 1945, 1944, 1942, 1940, 1939, 1938, 1937, 1936, 1935, 1934, 1933, 1932, 1931, 1930, 1929, 1928, 1927, 1926, 1925, 1924, 1923, 1921, 1920

Integral Daisy Avenue

4747 Daisy Avenue Long Beach, CA 90805

Inquiry Number: 3650608.3 June 27, 2013

Certified Sanborn® Map Report



440 Wheelers Farms Road Milford, CT 06461 800.352.0050 www.edrnet.com

Certified Sanborn® Map Report

6/27/13

Site Name:

Integral Daisv Avenue 4747 Daisy Avenue Long Beach, CA 90805

EDR Inquiry # 3650608.3

Client Name: Halev & Aldrich. Inc. 3187 Red Hill Ave. Costa Mesa, CA 92626

Contact: David Schlotterbeck



EDR[®] Environmental Data Resources Inc.

The complete Sanborn Library collection has been searched by EDR, and fire insurance maps covering the target property location provided by Haley & Aldrich, Inc. were identified for the years listed below. The certified Sanborn Library search results in this report can be authenticated by visiting www.edrnet.com/sanborn and entering the certification number. Only Environmental Data Resources Inc. (EDR) is authorized to grant rights for commercial reproduction of maps by Sanborn Library LLC, the copyright holder for the collection.

Certified Sanborn Results:

Site Name:	Integral Daisy Avenue
Address:	4747 Daisy Avenue
City, State, Zip:	Long Beach, CA 90805
Cross Street:	
P.O. #	40189
Project:	Integral Daisy Avenue
Certification #	C42C-4A33-A3DA

UNMAPPED PROPERTY

This report certifies that the complete holdings of the Sanborn Library, LLC collection have been searched based on client supplied target property information, and fire insurance maps covering the target property were not found.



Sanborn® Library search results Certification # C42C-4A33-A3DA

The Sanborn Library includes more than 1.2 million Sanborn fire insurance maps, which track historical property usage in approximately 12,000 American cities and towns. Collections searched:

Library of Congress University Publications of America EDR Private Collection

The Sanborn Library LLC Since 1866™

Limited Permission To Make Copies

Haley & Aldrich, Inc. (the client) is permitted to make up to THREE photocopies of this Sanborn Map transmittal and each fire insurance map accompanying this report solely for the limited use of its customer. No one other than the client is authorized to make copies. Upon request made directly to an EDR Account Executive, the client may be permitted to make a limited number of additional photocopies. This permission is conditioned upon compliance by the client, its customer and their agents with EDR's copyright policy; a copy of which is available upon request.

Disclaimer - Copyright and Trademark notice

This Report contains certain information obtained from a variety of public and other sources reasonably available to Environmental Data Resources, Inc. It cannot be concluded from this Report that coverage information for the target and surrounding properties does not exist from other sources. NO WARRANTY EXPRESSED OR IMPLIED, IS MADE WHATSOEVER IN CONNECTION WITH THIS REPORT. ENVIRONMENTAL DATA RESOURCES, INC. SPECIFICALLY DISCLAIMS THE MAKING OF ANY SUCH WARRANTIES, INCLUDING WITHOUT LIMITATION, MERCHANTABILITY OR FITNESS FOR A PARTICULAR USE OR PURPOSE. ALL RISK IS ASSUMED BY THE USER. IN NO EVENT SHALL ENVIRONMENTAL DATA RESOURCES, INC. BE LIABLE TO ANYONE, WHETHER ARISING OUT OF ERRORS OR OMISSIONS, NEGLIGENCE, ACCIDENT OR ANY OTHER CAUSE, FOR ANY LOSS OF DAMAGE, INCLUDING, WITHOUT LIMITATION, SPECIAL, INCIDENTAL CONSEQUENTIAL, OR EXEMPLARY DAMAGES. ANY LIABILITY ON THE PART OF ENVIRONMENTAL DATA RESOURCES, INC. IS STRICTLY LIMITED TO A REFUND OF THE AMOUNT PAID FOR THIS REPORT. Purchaser accepts this Report "AS IS". Any analyses, estimates, ratings, environmental risk levels or risk codes provided in this Report are provided for illustrative purposes only, and are not intended to provide, nor should they be interpreted as providing any facts regarding, or prediction or forecast of, any environmental risk for any property. Only a Phase I Environmental Site Assessment performed by an environmental professional can provide information regarding the environmental risk for any property. Additionally, the information provided in this Report is not to be construed as legal advice.

Copyright 2013 by Environmental Data Resources, Inc. All rights reserved. Reproduction in any media or format, in whole or in part, of any report or map of Environmental Data Resources, Inc., or its affiliates, is prohibited without prior written permission.

EDR and its logos (including Sanborn and Sanborn Map) are trademarks of Environmental Data Resources, Inc. or its affiliates. All other trademarks used herein are the property of their respective owners.

APPENDIX C

Regulatory Records Documentation



Integral Daisy Avenue

4747 Daisy Avenue Long Beach, CA 90805

Inquiry Number: 03650608.2r June 27, 2013

The EDR Radius Map[™] Report with GeoCheck[®]



440 Wheelers Farms Road Milford, CT 06461 Toll Free: 800.352.0050 www.edrnet.com

TABLE OF CONTENTS

SECTION

PAGE

Executive Summary	ES1
Overview Map	2
Detail Map	3
Map Findings Summary	4
Map Findings	8
Orphan Summary	41
Government Records Searched/Data Currency Tracking	GR-1

GEOCHECK ADDENDUM

Physical Setting Source Addendum	A-1
Physical Setting Source Summary	A-2
Physical Setting Source Map	A-8
Physical Setting Source Map Findings	A-9
Physical Setting Source Records Searched	A-39

Thank you for your business. Please contact EDR at 1-800-352-0050 with any questions or comments.

Disclaimer - Copyright and Trademark Notice

This Report contains certain information obtained from a variety of public and other sources reasonably available to Environmental Data Resources, Inc. It cannot be concluded from this Report that coverage information for the target and surrounding properties does not exist from other sources. NO WARRANTY EXPRESSED OR IMPLIED, IS MADE WHATSOEVER IN CONNECTION WITH THIS REPORT. ENVIRONMENTAL DATA RESOURCES, INC. SPECIFICALLY DISCLAIMS THE MAKING OF ANY SUCH WARRANTIES, INCLUDING WITHOUT LIMITATION, MERCHANTABILITY OR FITNESS FOR A PARTICULAR USE OR PURPOSE. ALL RISK IS ASSUMED BY THE USER. IN NO EVENT SHALL ENVIRONMENTAL DATA RESOURCES, INC. BE LIABLE TO ANYONE, WHETHER ARISING OUT OF ERRORS OR OMISSIONS, NEGLIGENCE, ACCIDENT OR ANY OTHER CAUSE, FOR ANY LOSS OF DAMAGE, INCLUDING, WITHOUT LIMITATION, SPECIAL, INCIDENTAL, CONSEQUENTIAL, OR EXEMPLARY DAMAGES. ANY LIABILITY ON THE PART OF ENVIRONMENTAL DATA RESOURCES, INC. IS STRICTLY LIMITED TO A REFUND OF THE AMOUNT PAID FOR THIS REPORT. Purchaser accepts this Report "AS IS". Any analyses, estimates, ratings, environmental risk levels or risk codes provided in this Report are provided for illustrative purposes only, and are not intended to provide, nor should they be interpreted as providing any facts regarding, or prediction or forecast of, any environmental risk for any property. Only a Phase I Environmental St Assessment performed by an environmental professional can provide information regarding the environmental risk for any property. Additionally, the information provided in this Report is not to be construed as legal advice.

Copyright 2013 by Environmental Data Resources, Inc. All rights reserved. Reproduction in any media or format, in whole or in part, of any report or map of Environmental Data Resources, Inc., or its affiliates, is prohibited without prior written permission.

EDR and its logos (including Sanborn and Sanborn Map) are trademarks of Environmental Data Resources, Inc. or its affiliates. All other trademarks used herein are the property of their respective owners.

A search of available environmental records was conducted by Environmental Data Resources, Inc (EDR). The report was designed to assist parties seeking to meet the search requirements of EPA's Standards and Practices for All Appropriate Inquiries (40 CFR Part 312), the ASTM Standard Practice for Environmental Site Assessments (E 1527-05) or custom requirements developed for the evaluation of environmental risk associated with a parcel of real estate.

TARGET PROPERTY INFORMATION

ADDRESS

4747 DAISY AVENUE LONG BEACH, CA 90805

COORDINATES

Latitude (North):	33.8417000 - 33° 50' 30.12"
Longitude (West):	118.2009000 - 118° 12' 3.24"
Universal Tranverse Mercator:	Zone 11
UTM X (Meters):	388888.6
UTM Y (Meters):	3745058.8
Elevation:	40 ft. above sea level

USGS TOPOGRAPHIC MAP ASSOCIATED WITH TARGET PROPERTY

Target Property Map:	33118-G2 LONG BEACH (DIGITAL), CA
Most Recent Revision:	1964

AERIAL PHOTOGRAPHY IN THIS REPORT

Photo Year:	2012
Source:	USDA

TARGET PROPERTY SEARCH RESULTS

The target property was not listed in any of the databases searched by EDR.

DATABASES WITH NO MAPPED SITES

No mapped sites were found in EDR's search of available ("reasonably ascertainable ") government records either on the target property or within the search radius around the target property for the following databases:

STANDARD ENVIRONMENTAL RECORDS

Federal NPL site list

NPL..... National Priority List

Federal Delisted NPL site list

Delisted NPL_____ National Priority List Deletions

Federal CERCLIS list

Federal RCRA non-CORRACTS TSD facilities list

RCRA-TSDF..... RCRA - Treatment, Storage and Disposal

Federal RCRA generators list

RCRA-LQG	RCRA - Large Quantity Generators
RCRA-SQG	RCRA - Small Quantity Generators
RCRA-CESQG	RCRA - Conditionally Exempt Small Quantity Generator

Federal institutional controls / engineering controls registries

US ENG CONTROLS	Engineering Controls Sites List
US INST CONTROL	Sites with Institutional Controls
LUCIS	Land Use Control Information System

Federal ERNS list

ERNS..... Emergency Response Notification System

State- and tribal - equivalent NPL

RESPONSE..... State Response Sites

State and tribal landfill and/or solid waste disposal site lists

SWF/LF..... Solid Waste Information System

State and tribal leaking storage tank lists

LUST	Geotracker's Leaking Underground Fuel Tank Report
SLIC	Statewide SLIC Cases
INDIAN LUST	Leaking Underground Storage Tanks on Indian Land

State and tribal registered storage tank lists

UST	Active UST Facilities
AST	Aboveground Petroleum Storage Tank Facilities
	Underground Storage Tanks on Indian Land
	Underground Storage Tank Listing

State and tribal voluntary cleanup sites

VCP..... Voluntary Cleanup Program Properties

INDIAN VCP..... Voluntary Cleanup Priority Listing

ADDITIONAL ENVIRONMENTAL RECORDS

Local Brownfield lists

US BROWNFIELDS..... A Listing of Brownfields Sites

Local Lists of Landfill / Solid Waste Disposal Sites

DEBRIS REGION 9	Torres Martinez Reservation Illegal Dump Site Locations
ODI	Open Dump Inventory
WMUDS/SWAT	Waste Management Unit Database
SWRCY	Recycler Database
HAULERS	Registered Waste Tire Haulers Listing
INDIAN ODI	. Report on the Status of Open Dumps on Indian Lands

Local Lists of Hazardous waste / Contaminated Sites

US CDL	Clandestine Drug Labs
HIST Cal-Sites	Historical Calsites Database
	School Property Evaluation Program
Toxic Pits	Toxic Pits Cleanup Act Sites
AOCONCERN	San Gabriel Valley Areas of Concern
CDL	Clandestine Drug Labs
US HIST CDL	National Clandestine Laboratory Register

Local Lists of Registered Storage Tanks

CA FID UST	Facility Inventory Database
HIST UST	Hazardous Substance Storage Container Database
SWEEPS UST	. SWEEPS UST Listing

Local Land Records

LIENS 2	CERCLA Lien Information
LIENS	- Environmental Liens Listing
DEED	Deed Restriction Listing

Records of Emergency Release Reports

HMIRS	Hazardous Materials Information Reporting System
CHMIRS	California Hazardous Material Incident Report System
LDS	Land Disposal Sites Listing
MCS	Military Cleanup Sites Listing
	SPILLS 90 data from FirstSearch

Other Ascertainable Records

RCRA NonGen / NLR	RCRA - Non Generators
DOT OPS	Incident and Accident Data
DOD	Department of Defense Sites
FUDS	Formerly Used Defense Sites
CONSENT	Superfund (CERCLA) Consent Decrees

ROD. Records Of Decision UMTRA. Uranium Will Tailings Sites US MINES. Mines Master Index File Trok Toxic Substances Control Act FTTS. FIFRA/TSCA Tracking System - FIFRA (Federal Insecticide, Fungicide, & Rodenticide Act/TSCA (Toxic Substances Control Act) HIST FTTS. FIFRA/TSCA Tracking System Administrative Case Listing SSTS. Section 7 Tracking System Administrative Case Listing RADS. PCB Activity Database System MLTS. Material Licensing Tracking System RADINFO. Radiation Information Database FINDS. Facility Index System/Facility Registry System RAATS. RCRA Administrative Action Tracking System RAMP. Bisk Maagement Plans CA BOND EXP. PLAN. Bond Expenditure Plan UIC. UIC Listing NPDES. NPDES Permits Listing Cortese. "Cortese" Hazardous Waste & Substance Site List HIST CORTESE. CUPA Resources List Outry A Listings. Cilaton Facility and Maintest Data DRYCLEANERS. Cilaton Free Mailtine MP. Well Investigation Program Case List LIST CORTESE. Cortese <t< th=""><th></th><th></th></t<>		
US MINES. Mines Master Index File TRIS. Toxic Chemical Release Inventory System TSCA. Toxic Cubstances Control Act FTTS. FIFRA/TSCA Tracking Systems - FIFRA (Federal Insecticide, Fungicide, & Rodenticide Act) HIST FTTS. FIFRA/TSCA Tracking Systems Control Act) HIST FTTS. Section 7 Tracking Systems VISI. Integrated Compliance Information System PADS. PCB Activity Database System MLTS. Material Licensing Tracking System RADINFO. Radiation Information Database FINDS. Facility Index System/Facility Registry System RAATS. RCFA Administrative Action Tracking System RAATS. RCFA Administrative Action Tracking System CA BOND EXP. PLAN. Bond Expenditure Plan UIC UIC Listing NPDES. VPC Pactores' Hazardous Waste & Substances Sites List HIST CORTESE. Hazardous Waste & Substance Site List CUPA Listings. Cleaner Facilities WIP. Well Investigation Program Case List LOS ANGELES CO. HMS HMS: Street Number List ENF. Enforcement Action Isting HAZNET. Facility and Manifest Data		
TRIS Toxic Chemical Release Inventory System TSCA Toxic Substances Control Act FTTS FIFRA/ TSCA Tracking System - FIFRA (Federal Insecticide, Fungicide, & Rodenticide Act)/TSCA (Tracking System Administrative Case Listing SSTS) SSTS Section 7 Tracking System Administrative Case Listing SSTS Section 7 Tracking System ILIST FTTS FIFRA/TSCA Tracking System Administrative Case Listing SSTS Section 7 Tracking System RADINFO Radiation Information Database FINDS Facility Index System/Facility Registry System RAATS RCRA Administrative Action Tracking System RMATS Contese "Cortese Contese "Cortese Sustance Sites List HIST CORTESE Hazardous Waste & Substances Sites List		
TSCA Toxic Substances Control Act FTTS FIFRA/TSCA Tracking System - FIFRA (Federal Insecticide, Fungicide, & Rodenticide Act)/TSCA (Toxic Substances Control Act) HIST FTTS FIFRA/TSCA Tracking System Administrative Case Listing SSTS SSTS Section 7 Tracking System Administrative Case Listing SSTS ICIS Integrated Compliance Information System PADS PADS PCB Activity Database System Material Licensing Tracking System RADINFO RADINFO Radiation Information Database FINDS Facility Index System/Facility Registry System RAATS RAMP Radiation Information Database FINDS Facility Index System/Facility Registry System RAATS RAATS ROFA Administrative Action Tracking System RAATS RAATS Bond Expenditure Plan UIC UIC Listing NPDES NPDES Permits Listing Cortese "Cortese" Hazardous Waste & Substance Site List CUPA Listings CuPA Resources List Notify 65 Proposition 65 Records LOS ANGELES CO. HMS HMS: Street Number List ENF Enforcement Action Listing HST CORTELES Leaner Facilities WIP US INIA ASURE		
FTTS. FIFRA/ TSCA Tracking System - FIFRA (Federal Insecticide, Fungicide, & Rodenticide Act)/TSCA (Toxic Substances Control Act) HIST FTTS. FIFRA/TSCA Tracking System Administrative Case Listing SSTS. Section 7 Tracking System Administrative Case Listing PADS. PCB Activity Database System MLTS. Material Licensing Tracking System RADINFO. Radiation Information Database FINDS. Facility Index System/Facility Registry System RAATS. RCRA Administrative Action Tracking System RMP. Raiation Information Database FINDS. Facility Index System/Facility Registry System RATS. RCRA Administrative Action Tracking System RMP. Bond Expenditure Plan UIC. UIC Listing NPDES. NPDES Permits Listing Cortese. "Cortese" Hazardous Waste & Substance Sites List HIST CORTESE. Hazardous Waste & Substance Sites List Notify 65. Proposition 65 Records LA Co Site Mitigation Site Mitigation Program Case List LOS ANGELES CO. HMS. HMS: Street Number List ENF. Enforcement Action Listing HAZNET Facility and Manifest Data <t< td=""><td></td><td></td></t<>		
Act)/TSCA (Toxic Substances Control Act) HIST FTTS. FIFRA/TSCA Tracking System Administrative Case Listing SSTS. Section 7 Tracking Systems ICIS Integrated Compliance Information System MADS PCB Activity Database System MLTS. Material Licensing Tracking System RADINFO. Radiation Information Database FINDS Facility Index System/Facility Registry System RAATS. RCRA Administrative Action Tracking System RAMP. Risk Management Plans CA BOND EXP. PLAN Bond Expenditure Plan UIC. UIC Listing NPDES. NPDES Permits Listing Cortese. "Cortese' Hazardous Waste & Substances Sites List HIST CORTESE. Hazardous Waste & Substances Sites List CUPA Listings. CUPA Resources List Notify 65. Proposition 65 Records LA Co. Site Mitigation List DPR/CLEANERS. Cleaner Facilities WIP Well Investigation Program Case List LOS ANGELES CO. HMS. LOS ANGELES CO. HMS. HMIN's Street Number List ENF. Enforcement Action Listing HAZNET. Facility and Manirdiest Dat		
HIST FTTS. FIFRA/TSCA Tracking System Administrative Case Listing SSTS. Section 7 Tracking Systems CIS. Integrated Compliance Information System PADS. PCB Activity Database System MLTS. Material Licensing Tracking System RADINFO. Radiation Information Database FINDS. Facility Index System/Facility Registry System RAATS. RCRA Administrative Action Tracking System RMP. Risk Management Plans CA BOND EXP. PLAN. Bond Expenditure Plan UIC. UIC Listing NPDES. Ordrese" Hazardous Waste & Substances Sites List HIST CORTESE. Hazardous Waste & Substance Site List CUPA Listings. CUPA Resources List Notify 65. Proposition 65 Records LA GO. Site Mitigation. Site Mitigation Program Case List LOS ANGELES CO. HMS. HMNE's Street Number List ENF. Enforcement Action Listing HAZNET. Facility and Manifest Data EMI. Emisions Inventory Data INDIAN RESERV. Indian Reservations SCRD DRYCLEANERS. EPA WATCH LIST WDS. Waste Discharge Syste	FTTS	FIFRA/ TSCA Tracking System - FIFRA (Federal Insecticide, Fungicide, & Rodenticide
SSTS Section 7 Tracking Systems ICIS Integrated Compliance Information System PADS PCB Activity Database System MLTS Material Licensing Tracking System RADINFCO Radiation Information Database FINDS Facility Index System/Facility Registry System RAATS RCRA Administrative Action Tracking System RAMP Risk Management Plans CA BOND EXP. PLAN Bond Expenditure Plan UIC UIC Listing NPDES NPDES Permits Listing Cortese "Cortese" Hazardous Waste & Substances Sites List HIST CORTESE Hazardous Waste & Substances Sites List CUPA Listings CUPA Resources List Notify 65 Proposition 65 Records LA Co. Site Mitigation Site Mitigation Program Case List LOS ANGELES CO. HMS HMS: Street Number List ENF Enforcement Action Listing HAZNET Facility and Manifest Data EMI Emissions Inventory Data INDIAN RESERV Indian Reservations SCRD DRYCLEANERS Eavardous Waste Contromation EPA WATCH LIST EPA WATCH LIST		Act)/TSCA (Toxic Substances Control Act)
SSTS Section 7 Tracking Systems ICIS Integrated Compliance Information System PADS PCB Activity Database System MLTS Material Licensing Tracking System RADINFCO Radiation Information Database FINDS Facility Index System/Facility Registry System RAATS RCRA Administrative Action Tracking System RAMP Risk Management Plans CA BOND EXP. PLAN Bond Expenditure Plan UIC UIC Listing NPDES NPDES Permits Listing Cortese "Cortese" Hazardous Waste & Substances Sites List HIST CORTESE Hazardous Waste & Substances Sites List CUPA Listings CUPA Resources List Notify 65 Proposition 65 Records LA Co. Site Mitigation Site Mitigation Program Case List LOS ANGELES CO. HMS HMS: Street Number List ENF Enforcement Action Listing HAZNET Facility and Manifest Data EMI Emissions Inventory Data INDIAN RESERV Indian Reservations SCRD DRYCLEANERS Eavardous Waste Contromation EPA WATCH LIST EPA WATCH LIST	HIST FTTS	- FIFRA/TSCA Tracking System Administrative Case Listing
Integrated Compliance Information System PADS PCB Activity Database System MLTS Material Licensing Tracking System RADINFO Radiation Information Database FINDS Facility Index System/Facility Registry System RAATS RCRA Administrative Action Tracking System RMP Bisk Management Plans CA BOND EXP. PLAN Bond Expenditure Plan UIC UIC Listing NPDES WPDES Permits Listing Cortese "Cortese" Hazardous Waste & Substances Sites List HIST CORTESE Hazardous Waste & Substance Site List CUPA Listings CUPA Resources List Notify 65 Proposition 65 Records LA Co. Site Mitigation Site Mitigation Program Case List LOS ANGELES CO. HMS HMS: Street Number List DRYCLEANERS Cleaner Facilities WIP Weil Investigation Program Case List LOS ANGELES CO. HMS HMS: Street Number List ENF Enforcement Action Listing HAZNET Facility and Manifest Data EMI Emissions Inventory Data INDIAN RESERV Indian Reservations SCRD DRYCLEANERS		
PADS PCE Activity Database System MLTS Material Licensing Tracking System RADINFO Radiation Information Database FINDS Facility Index System/Facility Registry System RAATS RCRA Administrative Action Tracking System RAATS RCRA Administrative Action Tracking System RAATS RCRA Administrative Action Tracking System RAMP Risk Management Plans CA BOND EXP. PLAN Bond Expenditure Plan UIC UIC UIC Listing NPDES Permits Listing Cortese "Cortese" Hazardous Waste & Substances Sites List HIST CORTESE Hazardous Waste & Substance Site List CUPA Listings CUPA Resources List Notify 65 Proposition 65 Records LA Co. Site Mitigation Site Mitigation List DRYCLEANERS Cleaner Facilities WIP Well Investigation Program Case List LOS ANGELES CO. HMS HMS: Street Number List ENF Enforcement Action Listing HAZNET Facility and Manifest Data EMI Emissions Inventory Data INDIAN RESERV Indian Reservations <t< td=""><td></td><td></td></t<>		
MLTS. Material Licensing Tracking System RADINFO. Facility Index System/Facility Registry System RAATS. RCRA Administrative Action Tracking System RMP. Risk Management Plans CA BOND EXP. PLAN. Bond Expenditure Plan UIC. UIC Listing NPDES. NPDES Permits Listing Cortese. "Cortese" Hazardous Waste & Substances Sites List CIPA Listings. CUPA Resources List OUTOR TORRES Hazardous Waste & Substance Site List CUPA Listings. CUPA Resources List Notify 65. Proposition 65 Records LA Co. Site Mitigation Site Mitigation Program Case List LOR ANGELES CO. HMMS. HMS: Street Number List ENF Enforcement Action Listing HAZNET. Facility and Manifest Data EMI Emissions Inventory Data INDIAN RESERV. Indian Reservations SCHD DRYCLEANERS. State Coalition for Remediation of Drycleaners Listing US FIN ASSUR Financial Assurance Information EPA WATCH LIST EPA WATCH LIST WDS. Waste Discharge System Q20 COR ACTION. 2020 Corrective Action		
RADINFO. Radiation Information Database FINDS. Facility Index System/Facility Registry System RAATS. RCRA Administrative Action Tracking System RMP. Risk Management Plans CA BOND EXP. PLAN. Bond Expenditure Plan UIC. UIC Listing NPDES. NPDES Permits Listing Cortese. "Cortese" Hazardous Waste & Substances Sites List HIST CORTESE. Hazardous Waste & Substance Sites List CUPA Listings. CUPA Resources List Notify 65. Proposition 65 Records LA Co. Site Mitigation. Site Mitigation List DRYCLEANERS. Cleaner Facilities WIP. Well Investigation Program Case List LOS ANGELES CO. HMS. HMS: Street Number List ENF. Enforcement Action Listing HAZNET. Facility and Manifest Data EMI. Emissions Inventory Data INDIAN RESERV. Indian Reservations SCRD DRYCLEANERS. State Coalition for Remediation of Drycleaners Listing US FIN ASSUR Financial Assurance Information EPA WATCH LIST. EPA WATCH LIST WDS. Waste Discharge System <		
FINDS. Facility Index System/Facility Registry System RAATS. RCRA Administrative Action Tracking System RMP. Risk Management Plans CA BOND EXP. PLAN. Bond Expenditure Plan UIC. UIC Listing NPDES. NPDES Permits Listing Cortese. "Cortese" Hazardous Waste & Substances Sites List HIST CORTESE. Hazardous Waste & Substance Site List CUPA Listings. CUP A Resources List Notify 65. Proposition 65 Records LA Co. Site Mitigation. Site Mitigation List DRYCLEANERS. Cleaner Facilities WIP. Well Investigation Program Case List LOS ANGELES CO. HMS. HMS: Street Number List ENF. Enforcement Action Listing HAZNET. Facility and Manifest Data EMI. Emissions Inventory Data INDIAN RESERV. Indian Reservations SCRD DRYCLEANERS. State Coalition for Remediation of Drycleaners Listing US FIN ASSUR. Financial Assurance Information EPA WATCH LIST EPA WATCH LIST WDS Waste Discharge System Q20 COR ACTION. 2020 Corrective Action Program List		
RAATS RCRA Administrative Action Tracking System RMP Risk Management Plans CA BOND EXP. PLAN Bond Expenditure Plan UIC UIC Listing NPDES NPDES Permits Listing Cortese "Cortese" Hazardous Waste & Substances Sites List HIST CORTESE Hazardous Waste & Substance Site List CUPA Listings CUPA Resources List Notify 65 Proposition 65 Records LA Co. Site Mitigation Site Mitigation List DRYCLEANERS Cleaner Facilities WIP Well Investigation Program Case List LOS ANGELES CO. HMS HMS: Street Number List ENF Enforcement Action Listing HAZNET Facility and Manifest Data EMI Emissions Inventory Data INDIAN RESERV Indian Reservations SCRD DRYCLEANERS State Coalition for Remediation of Drycleaners Listing US FIN ASSUR Financial Assurance Information EPA WATCH LIST EPA WATCH LIST WDS Waste Discharge System PRP Potentially Responsible Parties US AIRS Aerometric Information Retrieval System Facility Subsystem <tr< td=""><td></td><td></td></tr<>		
RMP. Risk Management Plans CA BOND EXP. PLAN. Bond Expenditure Plan UIC. UIC Listing NPDES. NPDES Permits Listing Cortese. "Cortese" Hazardous Waste & Substances Sites List HIST CORTESE. Hazardous Waste & Substance Site List CUPA Listings. CUPA Resources List Notify 65. Proposition 65 Records LA Co. Site Mitigation. Site Mitigation List DRYCLEANERS. Cleaner Facilities WIP. Well Investigation Program Case List LOS ANGELES CO. HMS. HMS: Street Number List ENF. Enforcement Action Listing HAZNET. Facility and Manifest Data EMI. Emissions Inventory Data INDIAN RESERV. Indian Reservations SCRD DRYCLEANERS. State Coalition for Remediation of Drycleaners Listing US FIN ASSUR Financial Assurance Information EPA WATCH LIST EPA WATCH LIST WDS Waste Discharge System PRP. Potentially Responsible Parties US AIRS Aerometric Information Retrieval System Facility Subsystem 2020 COR ACTION. 2020 Corrective Action Program List<		
CA BOND EXP. PLAN. Bond Expenditure Plan UIC UIC Listing NPDES. NPDES Permits Listing Cortese. "Cortese" Hazardous Waste & Substances Sites List HIST CORTESE. Hazardous Waste & Substance Site List CUPA Listings. CUPA Resources List Notify 65 Proposition 65 Records LA Co. Site Mitigation Site Mitigation Program Case List DRYCLEANERS. Cleaner Facilities WIP. Well Investigation Program Case List LOS ANGELES CO. HMS. HMS: Street Number List ENF. Enforcement Action Listing HAZNET Facility and Manifest Data EMI Emissions Inventory Data INDIAN RESERV. Indian Reservations SCRD DRYCLEANERS. State Coalition for Remediation of Drycleaners Listing US FIN ASSUR Financial Assurance Information EPA WATCH LIST. EPA WATCH LIST WDS. Waste Discharge System PRP. Potentially Responsible Parties US AIRS. Aerometric Information Retrieval System Facility Subsystem 2020 COR ACTION. 2020 Corrective Action Program List LEAD SMELTERS. L		
UIC UIC Listing NPDES NPDES Permits Listing Cortese "Cortese" Hazardous Waste & Substances Sites List HIST CORTESE Hazardous Waste & Substance Site List CUPA Listings CUPA Resources List Notify 65 Proposition 65 Records LA Co. Site Mitigation Site Mitigation List DRYCLEANERS Cleaner Facilities WIP Well Investigation Program Case List LOS ANGELES CO. HMS HMS: Street Number List ENF Enforcement Action Listing HAZNET Facility and Manifest Data EMI Emissions Inventory Data INDIAN RESERV Indian Reservations SCRD DRYCLEANERS State Coalition for Remediation of Drycleaners Listing US AIRS Aerometric Information PAWATCH LIST EPA WATCH LIST WDS Waste Discharge System PRP Potentially Responsible Parties US AIRS Aerometric Information Retrieval System Facility Subsystem 2020 COR ACTION 2020 Corrective Action Program List LEAD SMELTERS Lead Smelter Sites Financial Assurance Financial Assurance Information Listing		
NPDES NPDES Permits Listing Cortese "Cortese" Hazardous Waste & Substances Sites List HIST CORTESE Hazardous Waste & Substance Site List CUPA Listings CUPA Resources List Notify 65 Proposition 65 Records LA Co. Site Mitigation Site Mitigation Elst DRYCLEANERS Cleaner Facilities WIP Well Investigation Program Case List LOS ANGELES CO. HMS HMS: Street Number List ENF Enforcement Action Listing HAZNET Facility and Manifest Data EMI Emissions Inventory Data INDIAN RESERV Indian Reservations SCRD DRYCLEANERS State Coalition for Remediation of Drycleaners Listing US FIN ASSUR Financial Assurance Information EPA WATCH LIST EPA WATCH LIST WDS Waste Discharge System PRP Potentially Responsible Parties US AIRS Lead Smelter Sites Einancial Assurance Information Listing HAS Einancial Assurance Information Listing PRP Potentially Responsible Parties US AIRS Lead Smelter Sites Financial Assurance Informa		
Cortese. "Cortese" Hazardous Waste & Substances Sites List HIST CORTESE. Hazardous Waste & Substance Site List CUPA Listings. CUPA Resources List Notify 65. Proposition 65 Records LA Co. Site Mitigation. Site Mitigation List DRYCLEANERS. Cleaner Facilities WIP. Well Investigation Program Case List LOS ANGELES CO. HMS. HMS: Street Number List ENF. Enforcement Action Listing HAZNET. Facility and Manifest Data EMI. Emissions Inventory Data INDIAN RESERV. Indian Reservations SCRD DRYCLEANERS. State Coalition for Remediation of Drycleaners Listing US FIN ASSUR Financial Assurance Information EPA WATCH LIST. EPA WATCH LIST WDS. Waste Discharge System PRP. Potentially Responsible Parties US AIRS. Lead Smelter Sites Financial Assurance Financial Assurance Information Listing HWT. Registered Hazardous Waste Transporter Database COAL ASH EPA. Coal Combustion Residues Surface Impoundments List COAL ASH EPA. Coal Combustion Residues Surface Impoundments List <		
HIST CORTESE Hazardous Waste & Substance Site List CUPA Listings CUPA Resources List Notify 65 Proposition 65 Records LA Co. Site Mitigation Site Mitigation List DRYCLEANERS Cleaner Facilities WIP Well Investigation Program Case List LOS ANGELES CO. HMS HMS: Street Number List ENF Enforcement Action Listing HAZNET Facility and Manifest Data EMI Emissions Inventory Data INDIAN RESERV Indian Reservations SCRD DRYCLEANERS State Coalition for Remediation of Drycleaners Listing US FIN ASSUR Financial Assurance Information EPA WATCH LIST EPA WATCH LIST WDS Waste Discharge System PRP Potentially Responsible Parties US AIRS Aerometric Information Retrieval System Facility Subsystem 2020 COR ACTION 2020 Corrective Action Program List LEAD SMELTERS Lead Smelter Sites Financial Assurance Information Listing HWT Registered Hazardous Waste Transporter Database COAL ASH EPA Coal Combustion Residues Surface Impoundments List COAL ASH EPA	Cortese	"Contace" Hazardous Wasta & Substances Sites List
CUPA ListingsCUPA Resources ListNotify 65Proposition 65 RecordsLA Co. Site MitigationSite Mitigation ListDRYCLEANERSCleaner FacilitiesWIPWell Investigation Program Case ListLOS ANGELES CO. HMSHMS: Street Number ListENFEnforcement Action ListingHAZNETFacility and Manifest DataEMIEmissions Inventory DataINDIAN RESERVIndian ReservationsSCRD DRYCLEANERSState Coalition for Remediation of Drycleaners ListingUS FIN ASSURFinancial Assurance InformationEPA WATCH LISTWaste Discharge SystemPRPPotentially Responsible PartiesUS AIRSAerometric Information Retrieval System Facility Subsystem2020 COR ACTION2020 Corrective Action Program ListLEAD SMELTERSLead Smelter SitesFinancial Assurance Information ListingHWTRegistered Hazardous Waste Transporter DatabaseCOAL ASH EPACoal Combustion Residues Surface Impoundments ListCOAL ASH EPAMedical Waste Management Program ListingPCB TRANSFORMERPCB Transformer Registration Database	HIST CORTESE	Hazardous Wasta & Substance Site List
Notify 65. Proposition 65 Records LA Co. Site Mitigation Site Mitigation List DRYCLEANERS. Cleaner Facilities WIP Well Investigation Program Case List LOS ANGELES CO. HMS. HMS: Street Number List ENF. Enforcement Action Listing HAZNET. Facility and Manifest Data EMI. Emissions Inventory Data INDIAN RESERV. Indian Reservations SCRD DRYCLEANERS. State Coalition for Remediation of Drycleaners Listing US FIN ASSUR Financial Assurance Information EPA WATCH LIST EPA WATCH LIST WDS. Waste Discharge System PRP Potentially Responsible Parties US AIRS. Aerometric Information Retrieval System Facility Subsystem 2020 COR ACTION 2020 Corrective Action Program List LEAD SMELTERS. Lead Smelter Sites Financial Assurance Financial Assurance Information Listing HWT Registered Hazardous Waste Transporter Database COAL ASH EPA. Coal Combustion Residues Surface Impoundments List COAL ASH EPA. Coal Combustion Residues Surface Impoundments List QOAL ASH DDE Steam-Electric Plant O		
LA Co. Site Mitigation Site Mitigation List DRYCLEANERS Cleaner Facilities WIP Well Investigation Program Case List LOS ANGELES CO. HMS HMS: Street Number List ENF Enforcement Action Listing HAZNET Facility and Manifest Data EMI Emissions Inventory Data INDIAN RESERV Indian Reservations SCRD DRYCLEANERS State Coalition for Remediation of Drycleaners Listing US FIN ASSUR Financial Assurance Information EPA WATCH LIST EPA WATCH LIST WDS Waste Discharge System PRP Potentially Responsible Parties US AIRS Aerometric Information Retrieval System Facility Subsystem 2020 COR ACTION 2020 Corrective Action Program List LEAD SMELTERS Lead Smelter Sites Financial Assurance Financial Assurance Information Listing HWT Registered Hazardous Waste Transporter Database COAL ASH EPA Coal Combustion Residues Surface Impoundments List COAL ASH DOE Steam-Electric Plant Operation Data MWMP Medical Waste Management Program Listing PCB TRANSFORMER PCB Transformer Registration Datab		
DRYCLEANERS Cleaner Facilities WIP Well Investigation Program Case List LOS ANGELES CO. HMS. HMS: Street Number List ENF Enforcement Action Listing HAZNET Facility and Manifest Data EMI Emissions Inventory Data INDIAN RESERV. Indian Reservations SCRD DRYCLEANERS State Coalition for Remediation of Drycleaners Listing US FIN ASSUR Financial Assurance Information EPA WATCH LIST EPA WATCH LIST WDS Waste Discharge System PRP Potentially Responsible Parties US AIRS Aerometric Information Retrieval System Facility Subsystem 2020 COR ACTION 2020 Corrective Action Program List LEAD SMELTERS Lead Smelter Sites Financial Assurance Financial Assurance Information Listing HWT Registered Hazardous Waste Transporter Database COAL ASH EPA Coal Combustion Residues Surface Impoundments List COAL ASH DOE Steam-Electric Plant Operation Data MWMP Medical Waste Management Program Listing PCB TRANSFORMER PCB Transformer Registration Database		
WIP.Well Investigation Program Case ListLOS ANGELES CO. HMS.HMS: Street Number ListENF.Enforcement Action ListingHAZNET.Facility and Manifest DataEMI.Emissions Inventory DataINDIAN RESERV.Indian ReservationsSCRD DRYCLEANERS.State Coalition for Remediation of Drycleaners ListingUS FIN ASSUR.Financial Assurance InformationEPA WATCH LIST.EPA WATCH LISTWDS.Waste Discharge SystemPRP.Potentially Responsible PartiesUS AIRS.Aerometric Information Retrieval System Facility Subsystem2020 COR ACTION.2020 Corrective Action Program ListLEAD SMELTERS.Lead Smelter SitesFinancial AssuranceFinancial Assurance Information ListingHWT.Registered Hazardous Waste Transporter DatabaseCOAL ASH DOE.Steam-Electric Plant Operation DataMWMP.Medical Waste Management Program ListingPCB TRANSFORMER.PCB Transformer Registration Database		
LOS ANGELES CO. HMSHMS: Street Number ListENFEnforcement Action ListingHAZNETFacility and Manifest DataEMIEmissions Inventory DataINDIAN RESERVIndian ReservationsSCRD DRYCLEANERSState Coalition for Remediation of Drycleaners ListingUS FIN ASSURFinancial Assurance InformationEPA WATCH LISTEPA WATCH LISTWDSWaste Discharge SystemPRPPotentially Responsible PartiesUS AIRS		
ENF.Enforcement Action ListingHAZNET.Facility and Manifest DataEMI.Emissions Inventory DataINDIAN RESERV.Indian ReservationsSCRD DRYCLEANERS.State Coalition for Remediation of Drycleaners ListingUS FIN ASSUR.Financial Assurance InformationEPA WATCH LIST.EPA WATCH LISTWDS.Waste Discharge SystemPRP.Potentially Responsible PartiesUS AIRS.Aerometric Information Retrieval System Facility Subsystem2020 COR ACTION.2020 Corrective Action Program ListLEAD SMELTERS.Lead Smelter SitesFinancial Assurance.Financial Assurance Information ListingHWT.Registered Hazardous Waste Transporter DatabaseCOAL ASH EPA.Coal Combustion Residues Surface Impoundments ListCOAL ASH DOE.Steam-Electric Plant Operation DataMWMP.Medical Waste Management Program ListingPCB TRANSFORMER.PCB Transformer Registration Database		- Weil Investigation Flogram Case List
HAZNETFacility and Manifest DataEMIEmissions Inventory DataINDIAN RESERVIndian ReservationsSCRD DRYCLEANERSState Coalition for Remediation of Drycleaners ListingUS FIN ASSURFinancial Assurance InformationEPA WATCH LISTEPA WATCH LISTWDSWaste Discharge SystemPRPPotentially Responsible PartiesUS AIRSAerometric Information Retrieval System Facility Subsystem2020 COR ACTION2020 Corrective Action Program ListLEAD SMELTERSLead Smelter SitesFinancial AssuranceFinancial Assurance Information ListingHWTRegistered Hazardous Waste Transporter DatabaseCOAL ASH EPACoal Combustion Residues Surface Impoundments ListCOAL ASH DOESteam-Electric Plant Operation DataMWMPMedical Waste Management Program ListingPCB TRANSFORMERPCB Transformer Registration Database		
EMIEmissions Inventory DataINDIAN RESERVIndian ReservationsSCRD DRYCLEANERSState Coalition for Remediation of Drycleaners ListingUS FIN ASSURFinancial Assurance InformationEPA WATCH LISTEPA WATCH LISTWDSWaste Discharge SystemPRPPotentially Responsible PartiesUS AIRSAerometric Information Retrieval System Facility Subsystem2020 COR ACTION2020 Corrective Action Program ListLEAD SMELTERSLead Smelter SitesFinancial AssuranceFinancial Assurance Information ListingHWTRegistered Hazardous Waste Transporter DatabaseCOAL ASH EPACoal Combustion Residues Surface Impoundments ListCOAL ASH DOESteam-Electric Plant Operation DataMWMPMedical Waste Management Program ListingPCB TRANSFORMERPCB Transformer Registration Database		
INDIAN RESERVIndian ReservationsSCRD DRYCLEANERSState Coalition for Remediation of Drycleaners ListingUS FIN ASSURFinancial Assurance InformationEPA WATCH LISTEPA WATCH LISTWDSWaste Discharge SystemPRPPotentially Responsible PartiesUS AIRSAerometric Information Retrieval System Facility Subsystem2020 COR ACTION2020 Corrective Action Program ListLEAD SMELTERSLead Smelter SitesFinancial AssuranceFinancial Assurance Information ListingHWTRegistered Hazardous Waste Transporter DatabaseCOAL ASH EPACoal Combustion Residues Surface Impoundments ListCOAL ASH DOESteam-Electric Plant Operation DataMWMPMedical Waste Management Program ListingPCB TRANSFORMERPCB Transformer Registration Database		
SCRD DRYCLEANERS.State Coalition for Remediation of Drycleaners ListingUS FIN ASSUR.Financial Assurance InformationEPA WATCH LIST.EPA WATCH LISTWDS.Waste Discharge SystemPRP.Potentially Responsible PartiesUS AIRS.Aerometric Information Retrieval System Facility Subsystem2020 COR ACTION.2020 Corrective Action Program ListLEAD SMELTERS.Lead Smelter SitesFinancial Assurance.Financial Assurance Information ListingHWT.Registered Hazardous Waste Transporter DatabaseCOAL ASH EPA.Coal Combustion Residues Surface Impoundments ListCOAL ASH DOE.Steam-Electric Plant Operation DataMWMP.Medical Waste Management Program ListingPCB TRANSFORMER.PCB Transformer Registration Database		
US FIN ASSURFinancial Assurance InformationEPA WATCH LISTEPA WATCH LISTWDSWaste Discharge SystemPRPPotentially Responsible PartiesUS AIRSAerometric Information Retrieval System Facility Subsystem2020 COR ACTION2020 Corrective Action Program ListLEAD SMELTERSLead Smelter SitesFinancial AssuranceFinancial Assurance Information ListingHWTRegistered Hazardous Waste Transporter DatabaseCOAL ASH EPACoal Combustion Residues Surface Impoundments ListCOAL ASH DOESteam-Electric Plant Operation DataMWMPMedical Waste Management Program ListingPCB TRANSFORMERPCB Transformer Registration Database		
EPA WATCH LISTEPA WATCH LISTWDS.Waste Discharge SystemPRP.Potentially Responsible PartiesUS AIRS.Aerometric Information Retrieval System Facility Subsystem2020 COR ACTION.2020 Corrective Action Program ListLEAD SMELTERS.Lead Smelter SitesFinancial Assurance.Financial Assurance Information ListingHWT.Registered Hazardous Waste Transporter DatabaseCOAL ASH EPA.Coal Combustion Residues Surface Impoundments ListCOAL ASH DOE.Steam-Electric Plant Operation DataMWMP.Medical Waste Management Program ListingPCB TRANSFORMER.PCB Transformer Registration Database		
WDSWaste Discharge SystemPRPPotentially Responsible PartiesUS AIRSAerometric Information Retrieval System Facility Subsystem2020 COR ACTION2020 Corrective Action Program ListLEAD SMELTERSLead Smelter SitesFinancial AssuranceFinancial Assurance Information ListingHWTRegistered Hazardous Waste Transporter DatabaseCOAL ASH EPACoal Combustion Residues Surface Impoundments ListCOAL ASH DOESteam-Electric Plant Operation DataMWMPMedical Waste Management Program ListingPCB TRANSFORMERPCB Transformer Registration Database		
PRP. Potentially Responsible Parties US AIRS. Aerometric Information Retrieval System Facility Subsystem 2020 COR ACTION. 2020 Corrective Action Program List LEAD SMELTERS. Lead Smelter Sites Financial Assurance. Financial Assurance Information Listing HWT. Registered Hazardous Waste Transporter Database COAL ASH EPA. Coal Combustion Residues Surface Impoundments List COAL ASH DOE. Steam-Electric Plant Operation Data MWMP. Medical Waste Management Program Listing PCB TRANSFORMER. PCB Transformer Registration Database		
US AIRS Aerometric Information Retrieval System Facility Subsystem 2020 COR ACTION 2020 Corrective Action Program List LEAD SMELTERS Lead Smelter Sites Financial Assurance Financial Assurance Information Listing HWT Registered Hazardous Waste Transporter Database COAL ASH EPA Coal Combustion Residues Surface Impoundments List COAL ASH DOE Steam-Electric Plant Operation Data MWMP Medical Waste Management Program Listing PCB TRANSFORMER PCB Transformer Registration Database	WDS	Waste Discharge System
2020 COR ACTION 2020 Corrective Action Program List LEAD SMELTERS Lead Smelter Sites Financial Assurance Financial Assurance Information Listing HWT Registered Hazardous Waste Transporter Database COAL ASH EPA Coal Combustion Residues Surface Impoundments List COAL ASH DOE Steam-Electric Plant Operation Data MWMP Medical Waste Management Program Listing PCB TRANSFORMER PCB Transformer Registration Database		
LEAD SMELTERS Lead Smelter Sites Financial Assurance Financial Assurance Information Listing HWT Registered Hazardous Waste Transporter Database COAL ASH EPA Coal Combustion Residues Surface Impoundments List COAL ASH DOE Steam-Electric Plant Operation Data MWMP Medical Waste Management Program Listing PCB TRANSFORMER PCB Transformer Registration Database		
Financial Assurance Financial Assurance Information Listing HWT Registered Hazardous Waste Transporter Database COAL ASH EPA Coal Combustion Residues Surface Impoundments List COAL ASH DOE Steam-Electric Plant Operation Data MWMP Medical Waste Management Program Listing PCB TRANSFORMER PCB Transformer Registration Database		
HWT Registered Hazardous Waste Transporter Database COAL ASH EPA Coal Combustion Residues Surface Impoundments List COAL ASH DOE Steam-Electric Plant Operation Data MWMP Medical Waste Management Program Listing PCB TRANSFORMER PCB Transformer Registration Database		
COAL ASH EPA Coal Combustion Residues Surface Impoundments List COAL ASH DOE Steam-Electric Plant Operation Data MWMP Medical Waste Management Program Listing PCB TRANSFORMER PCB Transformer Registration Database		
COAL ASH DOESteam-Electric Plant Operation Data MWMPMedical Waste Management Program Listing PCB TRANSFORMERPCB Transformer Registration Database		
MWMP Medical Waste Management Program Listing PCB TRANSFORMER PCB Transformer Registration Database		
PCB TRANSFORMER		
PCB TRANSFORMER PCB Transformer Registration Database PROC Certified Processors Database	MWMP	- Medical Waste Management Program Listing
PROC Certified Processors Database	PCB TRANSFORMER	PCB Transformer Registration Database
	PROC	Certified Processors Database

EDR HIGH RISK HISTORICAL RECORDS

EDR Exclusive Records

EDR MGP...... EDR Proprietary Manufactured Gas Plants EDR US Hist Cleaners...... EDR Exclusive Historic Dry Cleaners

SURROUNDING SITES: SEARCH RESULTS

Surrounding sites were identified in the following databases.

Elevations have been determined from the USGS Digital Elevation Model and should be evaluated on a relative (not an absolute) basis. Relative elevation information between sites of close proximity should be field verified. Sites with an elevation equal to or higher than the target property have been differentiated below from sites with an elevation lower than the target property. Page numbers and map identification numbers refer to the EDR Radius Map report where detailed

Page numbers and map identification numbers refer to the EDR Radius Map report where detailed data on individual sites can be reviewed.

Sites listed in *bold italics* are in multiple databases.

Unmappable (orphan) sites are not considered in the foregoing analysis.

STANDARD ENVIRONMENTAL RECORDS

Federal CERCLIS NFRAP site List

CERC-NFRAP: Archived sites are sites that have been removed and archived from the inventory of CERCLIS sites. Archived status indicates that, to the best of EPA's knowledge, assessment at a site has been completed and that EPA has determined no further steps will be taken to list this site on the National Priorities List (NPL), unless information indicates this decision was not appropriate or other considerations require a recommendation for listing at a later time. This decision does not necessarily mean that there is no hazard associated with a given site; it only means that, based upon available information, the location is not judged to be a potential NPL site.

A review of the CERC-NFRAP list, as provided by EDR, and dated 02/05/2013 has revealed that there is 1 CERC-NFRAP site within approximately 0.5 miles of the target property.

Equal/Higher Elevation	Address	Direction / Distance	Map ID	Page
ARCO POLYMERS INC	2848 E 208TH ST	WNW 1/4 - 1/2 (0.497 mi.)	A3	11

Federal RCRA CORRACTS facilities list

CORRACTS: CORRACTS is a list of handlers with RCRA Corrective Action Activity. This report shows which nationally-defined corrective action core events have occurred for every handler that has had corrective action activity.

A review of the CORRACTS list, as provided by EDR, and dated 02/12/2013 has revealed that there is 1 CORRACTS site within approximately 1 mile of the target property.

Lower Elevation	Address	Direction / Distance	Map ID	Page
MARCHEM TECHNOLOGIES	20851 S. SANTA FE AVE	W 1/2 - 1 (0.693 mi.)	B7	19

State- and tribal - equivalent CERCLIS

ENVIROSTOR: The Department of Toxic Substances Control's (DTSC's) Site Mitigation and Brownfields Reuse Program's (SMBRP's) EnviroStor database identifes sites that have known contamination or sites for which there may be reasons to investigate further. The database includes the following site types: Federal Superfund sites (National Priorities List (NPL)); State Response, including Military Facilities and State Superfund; Voluntary Cleanup; and School sites. EnviroStor provides similar information to the information that was available in CalSites, and provides additional site information, including, but not limited to,

identification of formerly-contaminated properties that have been released for reuse, properties where environmental deed restrictions have been recorded to prevent inappropriate land uses, and risk characterization information that is used to assess potential impacts to public health and the environment at contaminated sites.

A review of the ENVIROSTOR list, as provided by EDR, and dated 05/06/2013 has revealed that there are 7 ENVIROSTOR sites within approximately 1 mile of the target property.

Equal/Higher Elevation	Address	Direction / Distance	Map ID	Page
SUTTER ELEMENTARY SCHOOL Status: No Further Action	5075 DAISY AVENUE	NNE 1/4 - 1/2 (0.475 mi.)	2	8
HYDRO FORMING CORP Status: No Further Action	2848 E 208TH ST	WNW 1/4 - 1/2 (0.497 mi.)	A4	12
FORMER RED FOX BOWLING ALLEY Status: Inactive - Needs Evaluation	5020 NORTH LONG BEACH	B NE 1/2 - 1 (0.555 mi.)	5	14
FLO KEM PRODS Status: Inactive - Needs Evaluation	19402 SUSANA RD	NNW 1/2 - 1 (0.955 mi.)	11	36
Lower Elevation	Address	Direction / Distance	Map ID	Page
TREE ISLAND STEEL Status: Refer: Other Agency	2850 E DEL AMO BLVD	NW 1/2 - 1 (0.564 mi.)	6	16
MARCHEM TECHNOLOGIES LLC Status: * Inactive	20851 S SANTA FE AVE	W 1/2 - 1 (0.914 mi.)	C9	32
LONZA, INC. Status: Refer: Other Agency	20851 SANTA FE AVENUE	W 1/2 - 1 (0.914 mi.)	C10	35

ADDITIONAL ENVIRONMENTAL RECORDS

Other Ascertainable Records

HWP: Detailed information on permitted hazardous waste facilities and corrective action ("cleanups") tracked in EnviroStor.

A review of the HWP list, as provided by EDR, and dated 05/28/2013 has revealed that there is 1 HWP site within approximately 1 mile of the target property.

Lower Elevation	Address	Direction / Distance	Map ID	Page
MARCHEM TECHNOLOGIES LLC	20851 S SANTA FE AVE	W 1/2 - 1 (0.693 mi.)	B 8	30

EDR HIGH RISK HISTORICAL RECORDS

EDR Exclusive Records

EDR US Hist Auto Stat: EDR has searched selected national collections of business directories and has collected

listings of potential gas station/filling station/service station sites that were available to EDR researchers. EDR's review was limited to those categories of sources that might, in EDR's opinion, include gas station/filling station/service station establishments. The categories reviewed included, but were not limited to gas, gas station, gasoline station, filling station, auto, automobile repair, auto service station, service station, etc. This database falls within a category of information EDR classifies as "High Risk Historical Records", or HRHR. EDR's HRHR effort presents unique and sometimes proprietary data about past sites and operations that typically create environmental concerns, but may not show up in current government records searches.

A review of the EDR US Hist Auto Stat list, as provided by EDR, has revealed that there is 1 EDR US Hist Auto Stat site within approximately 0.25 miles of the target property.

Equal/Higher Elevation	Address	Direction / Distance	Map ID	Page
Not reported	4783 PACIFIC AVE	ENE 1/8 - 1/4 (0.183 mi.)	1	8

Due to poor or inadequate address information, the following sites were not mapped. Count: 35 records.

Site Name

MEMORIAL MEDICAL CENTER

MARLEX OIL & REFINING INC

JIFFY LUBE OIL CHANGERS RAPID TRANSIT DIST, METRO SE CORNER CHERRY AVENUE & CARSON B RUTHERFORD PACIFIC INC

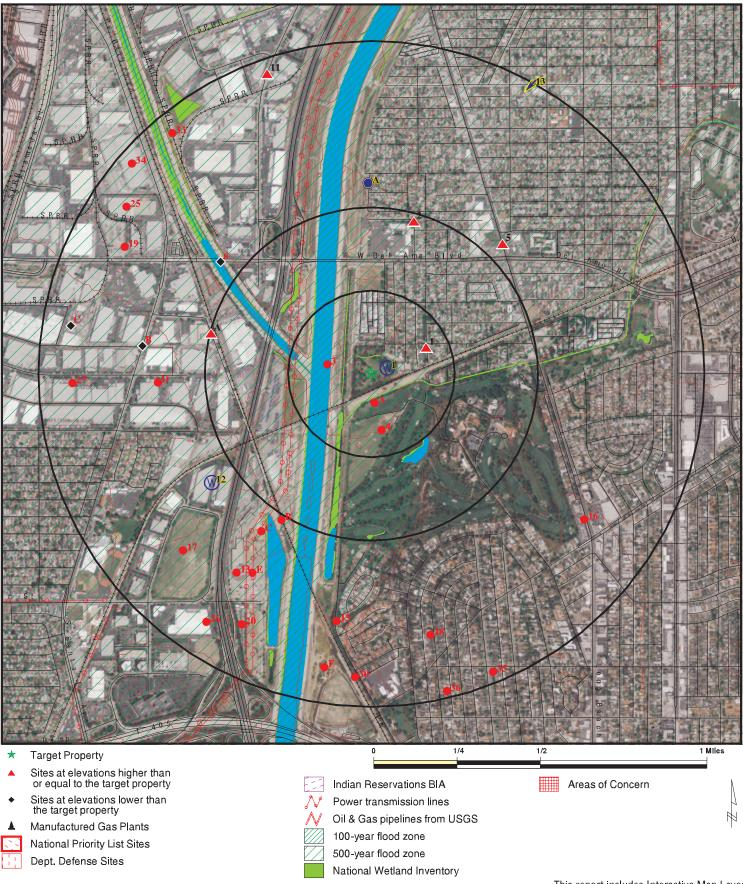
CERTIFIED ALLOY PRODUCTS JOHNS MANVILLE PLT TCL DUMP LOMITA GASOLINE CO

ENVOY-APOC CORP ASCON CONSTRUCTION - LONG BEACH CITY DUMP AND SALVAGE CROSBY AND OVERTON COVERSTREET STOCKPILE WEISSKER, HERMAN INC. CONTINENTAL POLYMERS INC WESTERN TUBE & CONDUIT CORP CORPORATE EXPRESS OF SO CALIF LUXAVIA STATION

18201 & 18291 S. SANTA FE AVENUE KELLEY PUMP STATION MURPHY INDUSTRIAL COATINGS INC ACE & DIAMOND RADIATOR BROWN & ROOT USA INC ATLANTIC AVENUE 311 BAYSHORE AVENUE IN FRONT OF 6545 CHERRY AVENUE 27TH SAND LIME AVENUE SPRING ST. ORANGE AVENUE 18201 & 18291 S. SANTA FE AVENUE 2124 MC KENZIE AVENUE Database(s)

RCRA-SQG, FINDS, SWF/LF, HIST CORTESE, LUST, VCP, ENVIROSTOR, **US AIRS** CERC-NFRAP, RCRA-SQG, FINDS, ENF, RESPONSE, ENVIROSTOR HIST CORTESE FINDS, NPDES, LUST, WDS NPDES CERC-NFRAP, RCRA NonGen / NLR, FINDS, LA Co. Site Mitigation, DEED, RESPONSE, ENVIROSTOR SWF/LF, CHMIRS, CDL Notify 65, EMI CERC-NFRAP, RCRA-SQG **CERC-NFRAP** CERC-NFRAP, RCRA NonGen / NLR, **US MINES CERC-NFRAP** SWF/LF SWF/LF SWF/LF SWF/LF SWF/LF LUST LUST LUST LUST UST UST VCP, ENVIROSTOR HIST UST RCRA-SQG, FINDS, HAZNET RCRA-SQG, FINDS RCRA-SQG, FINDS ERNS ERNS ERNS ERNS ERNS FINDS US CDL

OVERVIEW MAP - 03650608.2r



This report includes Interactive Map Layers to display and/or hide map information. The legend includes only those icons for the default map view.

ADDRESS:		CLIENT: Haley & Aldrich, Inc. CONTACT: David Schlotterbeck INQUIRY #: 03650608.2r
	33.8417 / 118.2009	DATE: June 27, 2013 5:46 pm

DETAIL MAP - 03650608.2r



- * Target Property
- Sites at elevations higher than or equal to the target property
- Sites at elevations lower than the target property
- Manufactured Gas Plants
- Sensitive Receptors
- National Priority List Sites
- Dept. Defense Sites



Indian Reservations BIA Power transmission lines Oil & Gas pipelines from USGS

on a das pipennes nom ood

1/16

- 100-year flood zone
- 500-year flood zone
- National Wetland Inventory

This report includes Interactive Map Layers to display and/or hide map information. The legend includes only those icons for the default map view.

1/4 Miles

R.

	Integral Daisy Avenue 4747 Daisy Avenue	CLIENT: Haley & Aldrich, Inc. CONTACT: David Schlotterbeck
LAT/LONG:		INQUIRY #: 03650608.2r DATE: June 27, 2013 5:47 pm

1/8

Areas of Concern

Database	Search Distance (Miles)	Target Property	< 1/8	1/8 - 1/4	1/4 - 1/2	1/2 - 1	>1	Total Plotted
STANDARD ENVIRONMEN	TAL RECORDS							
Federal NPL site list								
NPL Proposed NPL NPL LIENS	1.000 1.000 TP		0 0 NR	0 0 NR	0 0 NR	0 0 NR	NR NR NR	0 0 0
Federal Delisted NPL sit	e list							
Delisted NPL	1.000		0	0	0	0	NR	0
Federal CERCLIS list								
CERCLIS FEDERAL FACILITY	0.500 0.500		0 0	0 0	0 0	NR NR	NR NR	0 0
Federal CERCLIS NFRA	P site List							
CERC-NFRAP	0.500		0	0	1	NR	NR	1
Federal RCRA CORRAC	TS facilities li	st						
CORRACTS	1.000		0	0	0	1	NR	1
Federal RCRA non-COR	RACTS TSD f	acilities list						
RCRA-TSDF	0.500		0	0	0	NR	NR	0
Federal RCRA generator	rs list							
RCRA-LQG RCRA-SQG RCRA-CESQG	0.250 0.250 0.250		0 0 0	0 0 0	NR NR NR	NR NR NR	NR NR NR	0 0 0
Federal institutional con engineering controls reg								
US ENG CONTROLS US INST CONTROL LUCIS	0.500 0.500 0.500		0 0 0	0 0 0	0 0 0	NR NR NR	NR NR NR	0 0 0
Federal ERNS list								
ERNS	TP		NR	NR	NR	NR	NR	0
State- and tribal - equiva	alent NPL							
RESPONSE	1.000		0	0	0	0	NR	0
State- and tribal - equiva	alent CERCLIS	5						
ENVIROSTOR	1.000		0	0	2	5	NR	7
State and tribal landfill a solid waste disposal site								
SWF/LF	0.500		0	0	0	NR	NR	0
State and tribal leaking	storage tank l	ists						
LUST	0.500		0	0	0	NR	NR	0

Database	Search Distance (Miles)	Target Property	< 1/8	1/8 - 1/4	1/4 - 1/2	1/2 - 1	>1	Total Plotted
SLIC INDIAN LUST	0.500 0.500		0 0	0 0	0 0	NR NR	NR NR	0 0
State and tribal register	red storage ta	nk lists						
UST AST INDIAN UST FEMA UST	0.250 0.250 0.250 0.250		0 0 0	0 0 0 0	NR NR NR NR	NR NR NR NR	NR NR NR NR	0 0 0 0
State and tribal volunta	ry cleanup sit	es						
VCP INDIAN VCP	0.500 0.500		0 0	0 0	0 0	NR NR	NR NR	0 0
ADDITIONAL ENVIRONME	NTAL RECORD	s						
Local Brownfield lists								
US BROWNFIELDS	0.500		0	0	0	NR	NR	0
Local Lists of Landfill / Waste Disposal Sites	Solid							
DEBRIS REGION 9 ODI WMUDS/SWAT SWRCY HAULERS INDIAN ODI	0.500 0.500 0.500 0.500 TP 0.500		0 0 0 NR 0	0 0 0 NR 0	0 0 0 NR 0	NR NR NR NR NR	NR NR NR NR NR	0 0 0 0 0
Local Lists of Hazardou Contaminated Sites	is waste /							
US CDL HIST Cal-Sites SCH Toxic Pits AOCONCERN CDL US HIST CDL	TP 1.000 0.250 1.000 1.000 TP TP		NR 0 0 0 NR NR	NR 0 0 0 NR NR	NR 0 NR 0 NR NR	NR 0 NR 0 NR NR	NR NR NR NR NR NR	0 0 0 0 0 0
Local Lists of Registere	ed Storage Tai	nks						
CA FID UST HIST UST SWEEPS UST	0.250 0.250 0.250		0 0 0	0 0 0	NR NR NR	NR NR NR	NR NR NR	0 0 0
Local Land Records								
LIENS 2 LIENS DEED	TP TP 0.500		NR NR 0	NR NR 0	NR NR 0	NR NR NR	NR NR NR	0 0 0
Records of Emergency	Release Repo	orts						
HMIRS CHMIRS	TP TP		NR NR	NR NR	NR NR	NR NR	NR NR	0 0

Database	Search Distance (Miles)	Target Property	< 1/8	1/8 - 1/4	1/4 - 1/2	1/2 - 1	> 1	Total Plotted
LDS MCS SPILLS 90	TP TP TP		NR NR NR	NR NR NR	NR NR NR	NR NR NR	NR NR NR	0 0 0
Other Ascertainable Rec	ords							
			NR 0 0 0 0 0 0 0 0 0 0 0 0 0 0 0 0 0 0 0	NR OROOOOORRRRRNRNRNNNNNONNOOOON NNNNNNNN	NR NR 0 0 0 0 NR NR NR NR NR NR NR 0 0 NR	NR NR 0 0 0 NR NR NR NR NR NR NR NR NR NR NR NR NR	NR NR NR N	
WIP LOS ANGELES CO. HMS ENF HAZNET EMI INDIAN RESERV SCRD DRYCLEANERS US FIN ASSUR EPA WATCH LIST WDS PRP US AIRS 2020 COR ACTION LEAD SMELTERS Financial Assurance HWP HWT	0.250 TP TP TP TP 1.000 0.500 TP TP TP TP TP 0.250 TP TP TP 1.000 0.250		0 NR NR NR 0 0 NR NR NR NR 0 NR NR 0 0 0 0	0 NR NR NR 0 0 NR NR NR 0 NR NR 0 NR 0	NR NR NR NR O O NR NR NR NR NR NR NR NR NR NR NR NR NR	NR NR NR NR NR NR NR NR NR NR NR NR NR N	NR NR NR NR NR NR NR NR NR NR NR NR NR N	

Database	Search Distance (Miles)	Target Property	< 1/8	1/8 - 1/4	1/4 - 1/2	1/2 - 1	>1	Total Plotted	
COAL ASH EPA COAL ASH DOE MWMP PCB TRANSFORMER PROC	0.500 TP 0.250 TP 0.500		0 NR 0 NR 0	0 NR 0 NR 0	0 NR NR NR 0	NR NR NR NR NR	NR NR NR NR NR	0 0 0 0	
EDR HIGH RISK HISTORICAL RECORDS									
EDR Exclusive Records									
EDR MGP EDR US Hist Auto Stat EDR US Hist Cleaners	1.000 0.250 0.250		0 0 0	0 1 0	0 NR NR	0 NR NR	NR NR NR	0 1 0	

NOTES:

TP = Target Property

NR = Not Requested at this Search Distance

Sites may be listed in more than one database

	Г	h	
Map ID Direction		MAP FINDINGS	
Distance	0.1		EDR ID Number
Elevation	Site	Database(s	EPA ID Number
1		EDR US Hist Auto Sta	
ENE	4783 PACIFIC AVE		N/A
1/8-1/4 0.183 mi.	LONG BEACH, CA 90805		
965 ft.			
Deletion	EDR Historical Auto Station	e.	
Relative: Higher		S. MOBILINIX TOWING	
		2011	
Actual:	Address:	4783 PACIFIC AVE	
45 ft.	Newser		
		MOBILINIX TOWING 2012	
		4783 PACIFIC AVE	
2	SUTTER ELEMENTARY SCH	OOL SCI	I S105954509
2 NNE	5075 DAISY AVENUE	ENVIROSTO	
1/4-1/2	LONG BEACH, CA 90805		
0.475 mi.			
2509 ft.			
Relative:	SCH:		
Higher			
Actual:	Facility ID:	19820094	
42 ft.	Site Type: Site Type Detail:	School Investigation School	
	Site Mgmt. Req.:	NONE SPECIFIED	
	Acres:	1	
	National Priorities List:	NO	
	Cleanup Oversight Agen		
	Lead Agency: Lead Agency Descriptior	SMBRP : DTSC - Site Cleanup Program	
	Project Manager:	Not reported	
	Supervisor:	Shahir Haddad	
	Division Branch:	Southern California Schools & Brownfields Outreach	
	Site Code:	404394	
	Assembly: Senate:	70 35	
	Special Program Status:	Not reported	
	Status:	No Further Action	
	Status Date:	09/17/2003	
	Restricted Use: Funding:	NO School District	
	Latitude:	33.82896	
	Longitude:	-118.2137	
	APN:	NONE SPECIFIED	
	Past Use:	AGRICULTURAL - ROW CROPS, SCHOOL - ELEMENTARY	
	Potential COC:	, 30001, 30004, 30006, 30007, 30008, 30013, 30023, 30043, 30181, 30207, 30308, 30311, 30315, 30367, 30400, 30575	
	Confirmed COC:	30575-NO,30023-NO,30043-NO,30181-NO,30207-NO,30308-NO,3031	1-NO,
		30315-NO,30367-NO,30400-NO,30001-NO,30004-NO,30006-NO,3000	7-NO,
	Determined D	30008-NO,30013-NO,31000-NO	
	Potential Description: Alias Name:	NMA LONG BEACH UNIFIED SCHOOL DISTRICT	
	Alias Name: Alias Type:	Alternate Name	
	Alias Name:	LONG BEACH USD-JOHN A SUTTER ELEM	
	Alias Type:	Alternate Name	
	Alias Name:	SUTTER ELEMENTARY SCHOOL	
	Alias Type: Alias Name:	Alternate Name 110002700122	
	Allas Naille.	110002/00122	

MAP FINDINGS

Database(s)

EDR ID Number EPA ID Number

Alias Type:	EPA (FRS #)
Alias Name:	404394
Alias Type:	Project Code (Site Code)
Alias Name:	19820094
Alias Type:	Envirostor ID Number
Allas Type.	
ompleted Info:	
Completed Area Name:	PROJECT WIDE
Completed Sub Area Name:	Not reported
Completed Document Type:	Cost Recovery Closeout Memo
Completed Date:	09/17/2003
Comments:	Not reported
Completed Area Name:	PROJECT WIDE
Completed Sub Area Name:	Not reported
Completed Document Type:	Preliminary Endangerment Assessment Report
Completed Date:	09/17/2003
Comments:	COMPLETED: DTSC approved the Preliminary Endangerment Assessment
commonto.	(PEA) and determined neither an actual or a potential release of
	hazardous material, nor the presence of naturally occurring hazardous
	material indicated at the site pose a threat to human health or the
	environment under any land use. Therefore, DTSC concurred that no
	further environmental investigation or cleanup was required at this
	site, and approved the PEA.
Completed Area Name:	PROJECT WIDE
Completed Sub Area Name:	Not reported
Completed Document Type:	Phase 1
Completed Date:	01/29/2003
Comments:	PEA required to investigate potential pesticides and metals due to
Commente.	historical agriculture and lead from lead-based paint based on age of
	structures.
Completed Area Name:	PROJECT WIDE
Completed Sub Area Name:	Not reported
Completed Document Type:	Environmental Oversight Agreement
Completed Date:	03/27/2003
Comments:	DTSC entered into an EOA with the School District to provide
	oversight for a PEA.
Completed Area Name:	PROJECT WIDE
Completed Sub Area Name:	Not reported
Completed Document Type:	Site Inspections/Visit (Non LUR)
Completed Document Type.	11/06/2002
Comments:	Not reported
Commenta.	Not reported
Future Area Name:	Not reported
Future Sub Area Name:	Not reported
Future Document Type:	Not reported
Future Due Date:	Not reported
Schedule Area Name:	Not reported
Schedule Sub Area Name:	Not reported
Schedule Document Type:	Not reported
Schedule Due Date:	Not reported
Schedule Revised Date:	Not reported
Schedule nevised Dale.	not reported

ENVIROSTOR:

MAP FINDINGS

Database(s)

EDR ID Number EPA ID Number

SUTTER ELEMENTARY SCHOOL (Continued)

S105954509

Site Type:	School Investigation
Site Type Detailed:	School
Acres:	1
NPL:	NO
Regulatory Agencies:	SMBRP
Lead Agency:	SMBRP
Program Manager:	Not reported
Supervisor:	Shahir Haddad
Division Branch:	Southern California Schools & Brownfields Outreach
Facility ID:	19820094
Site Code:	404394
Assembly:	70
Senate:	35
Special Program:	Not reported
Status:	No Further Action
Status Date:	09/17/2003
Restricted Use:	
Site Mgmt. Req.:	NONE SPECIFIED
Funding:	School District
Latitude:	33.82896
Longitude: APN:	-118.2137 NONE SPECIFIED
Past Use:	AGRICULTURAL - ROW CROPS, SCHOOL - ELEMENTARY
Potential COC:	, 30001, 30004, 30006, 30007, 30008, 30013, 30023, 30043, 30181,
r oterniar 666.	30207, 30308, 30311, 30315, 30367, 30400, 30575
Confirmed COC:	30575-NO,30023-NO,30043-NO,30181-NO,30207-NO,30308-NO,30311-NO,
	30315-NO,30367-NO,30400-NO,30001-NO,30004-NO,30006-NO,30007-NO,
	30008-NO,30013-NO,31000-NO
Potential Description:	NMA
Alias Name:	LONG BEACH UNIFIED SCHOOL DISTRICT
Alias Type:	Alternate Name
Alias Name:	LONG BEACH USD-JOHN A SUTTER ELEM
Alias Type:	Alternate Name
Alias Name:	SUTTER ELEMENTARY SCHOOL
Alias Type:	Alternate Name
Alias Name:	110002700122
Alias Type:	EPA (FRS #)
Alias Name:	404394
Alias Type:	Project Code (Site Code)
Alias Name:	19820094
Alias Type:	Envirostor ID Number
Completed Info:	
Completed Area Name:	PROJECT WIDE
Completed Sub Area Na	ime: Not reported
Completed Document T	ype: Cost Recovery Closeout Memo
Completed Date:	09/17/2003
Comments:	Not reported
Completed Area Nema	
Completed Area Name:	PROJECT WIDE
Completed Sub Area Na	•
Completed Document Ty Completed Date:	ype: Preliminary Endangerment Assessment Report 09/17/2003
Completed Date.	COMPLETED: DTSC approved the Preliminary Endangerment Assessment
Comments.	(PEA) and determined neither an actual or a potential release of
	hazardous material, nor the presence of naturally occurring hazardous
	material indicated at the site pose a threat to human health or the
	environment under any land use. Therefore, DTSC concurred that no
	· · ·

Map ID		MAP FINDINGS		
Direction Distance Elevation	Site	Data	abase(s)	EDR ID Number EPA ID Number
	SUTTER ELEMENTARY SCHOOL	· · · ·		S105954509
		further environmental investigation or cleanup was required at the site, and approved the PEA.	nis	
	Completed Area Name: Completed Sub Area Name: Completed Document Type:	PROJECT WIDE Not reported Phase 1		
	Completed Document Type.	01/29/2003		
	Comments:	PEA required to investigate potential pesticides and metals due historical agriculture and lead from lead-based paint based on a structures.		
	Completed Area Name: Completed Sub Area Name:	PROJECT WIDE Not reported		
	Completed Document Type:	Environmental Oversight Agreement		
	Completed Date:	03/27/2003		
	Comments:	DTSC entered into an EOA with the School District to provide oversight for a PEA.		
	Completed Area Name:	PROJECT WIDE		
	Completed Sub Area Name:	Not reported		
	Completed Document Type: Completed Date:	Site Inspections/Visit (Non LUR) 11/06/2002		
	Comments:	Not reported		
	Future Area Name:	Not reported		
	Future Sub Area Name:	Not reported		
	Future Document Type:	Not reported		
	Future Due Date:	Not reported		
	Schedule Area Name: Schedule Sub Area Name:	Not reported Not reported		
	Schedule Document Type:	Not reported		
	Schedule Due Date:	Not reported		
	Schedule Revised Date:	Not reported		
A3 WNW 1/4-1/2	ARCO POLYMERS INC 2848 E 208TH ST LONG BEACH, CA 90810	CERC	-NFRAP	1003878321 CAD037185345
0.497 mi. 2625 ft.	Site 1 of 2 in cluster A			
Relative:	CERC-NFRAP:			
Higher	Site ID:	0901305 Not a Federal Facility		
Actual:	Federal Facility: NPL Status:	Not a rederal raciity Not on the NPL		
47 ft.	Non NPL Status:	NFRAP-Site does not qualify for the NPL based on existing inform	nation	
	CERCLIS-NFRAP Site Contact			
	Contact Sequence ID: Person ID:	13053801.00000 9271184.00000		
	Contact Sequence ID:	13287006.00000		

13003854.00000

13292601.00000

13003858.00000

13298459.00000

Person ID:

Person ID:

Contact Sequence ID:

Contact Sequence ID:

MAP FINDINGS

Database(s)

EDR ID Number EPA ID Number

	ARCO POLYMERS INC (Conti	nued)	1003878321
	Person ID:	13004003.00000	
	CERCLIS-NFRAP Site Alias N Alias Name: Alias Address:	Jame(s): YBG CORP Not reported CA	
	Alias Name: Alias Address:	SINCLAIR KOPPERS (OWNER) Not reported CA	
	Alias Name: Alias Address:	ARCO DUREPHENE PLASTIC INC Not reported CA	
	CERCLIS-NFRAP Assessmer Action: Date Started: Date Completed: Priority Level: Action: Date Started: Date Completed: Priority Level: Action: Date Started: Date Completed: Priority Level:	nt History: PRELIMINARY ASSESSMENT 07/01/85 01/01/86 NFRAP-Site does not qualify for the NPL based on existing information ARCHIVE SITE / / 01/01/86 Not reported DISCOVERY / / 09/01/85 Not reported	
A4 WNW 1/4-1/2 0.497 mi.	HYDRO FORMING CORP 2848 E 208TH ST CARSON, CA Site 2 of 2 in cluster 4	LOS ANGELES CO. HMS ENVIROSTOR	S102059043 N/A
Relative: Higher Actual: 47 ft.	gher Region: LA Facility Id: 006014-020277 stual: Facility Type: I01		
	Site Type Detailed: * Acres: NPL: NPL: N Regulatory Agencies: N Lead Agency: N Program Manager: N Supervisor: *	listorical Historical lot reported IO IONE SPECIFIED IONE SPECIFIED lot reported Mmonroy Cleanup Cypress	

MAP FINDINGS

Database(s)

EDR ID Number EPA ID Number

HYDRO FORMING CORP (Continued)

S102059043

Facility ID:	19280204
Site Code:	Not reported
Assembly:	64
Senate:	35
Special Program:	* Site Char & Assess Grant (CERCLA 104)
Status:	No Further Action
Status Date:	04/25/1995
Restricted Use:	NO
Site Mgmt. Req.:	NONE SPECIFIED
Funding:	Not reported
Latitude:	33.84352
Longitude:	-118.2101
APN:	NONE SPECIFIED
Past Use:	MANUFACTURING - CHEMICALS
Potential COC:	30005, 30013, 30153, 30160
Confirmed COC:	30153-NO,30160-NO,30005-NO,30013-NO
Potential Description:	SOIL
Alias Name:	DSL (1983-PRESENT)
Alias Type:	Alternate Name
Alias Name:	SINCLAIR KOPPERS COMPANY
Alias Type:	Alternate Name
Alias Name:	SINCLAIR-KOPPERS (1967-1973)
Alias Type:	Alternate Name
Alias Name:	CAD037185345
Alias Type:	EPA Identification Number
Alias Name:	19280204
Alias Type:	Envirostor ID Number
Completed Info:	
Completed Area Name:	PROJECT WIDE
Completed Sub Area Nane.	
Completed Document Ty	
Completed Document Ty	03/20/1980
Comments:	FACILITY IDENTIFIED IW SURVEY QUESTIONNAIRE 12580 QUEST RECEIVED.
Comments.	WASTE PROD >100GAL/YR. DISP SITE: PUENTE HILLS LANDFILL
	WASTE FROD >1000AL/TR. DISF SITE. FOENTE TILLS LANDFILL
Completed Area Name:	PROJECT WIDE
Completed Sub Area Nane.	
Completed Document Ty	•
Completed Document Ty	04/25/1995
Completed Date.	Database validation program confirms NFA for DTSC.
Comments.	Database validation program continuits NFA for D130.
Completed Area Name:	PROJECT WIDE
Completed Sub Area Nane.	
Completed Sub Area Na Completed Document Ty	
Completed Document Ty	06/01/1985
Completed Date.	SINCLAIR-KOPPERS CO, 1973-83 ARCO-POLYMR WHEN ARCO CLOSED, ALL MATLS
Comments.	& EQUIP RE- MOVED BY ARMIN PLASTIC CO. ARCO-SUBSIDRY OF ATLANTIC
	RICHFIELD CO. SOURCE ACT: LACE IW PERMIT 10/4/74- PLASTIC EXTRUSION;
	POLYETHYLENE FILM FRM POLYETHYLENE PELLETS. OWNER: 1965-1967 JOHN
	L.PROPST, 1967-73 SUBMIT TO EPA PRELIM ASSESS DONE CERCLA 104
Future Area Name:	Not reported
Future Sub Area Name:	Not reported
Future Document Type:	Not reported
Future Due Date:	Not reported
Schedule Area Name:	Not reported
Schedule Sub Area Nam	
Schedule Sub Alea Nalli	o. Not reported

Map ID		MAP FINDINGS		
Direction Distance Elevation	Site		Database(s)	EDR ID Number EPA ID Number
	HYDRO FORMING CORP (Contin	ued)		S102059043
	Schedule Document Type:	Not reported		
	Schedule Due Date: Schedule Revised Date:	Not reported Not reported		
5	FORMER RED FOX BOWLING AL	IFY	SCH	S106153039
NE	5020 NORTH LONG BEACH BOU		ENVIROSTOR	N/A
1/2-1 0.555 mi.	LONG BEACH, CA 90805			
2930 ft.				
Relative: Higher	SCH:			
nighei	Facility ID:	19790006		
Actual: 43 ft.	Site Type:	School Investigation		
45 11.	Site Type Detail: Site Mgmt. Req.:	School NONE SPECIFIED		
	Acres:	1.3		
	National Priorities List:	NO		
	Cleanup Oversight Agencies: Lead Agency:	SMBRP SMBRP		
	Lead Agency Description:	DTSC - Site Cleanup Program		
	Project Manager:	Not reported		
	Supervisor: Division Branch:	Javier Hinojosa Southern California Schools & Brownfields Outreach		
	Site Code:	404380		
	Assembly:	70		
	Senate:	35 Net reported		
	Special Program Status: Status:	Not reported Inactive - Needs Evaluation		
	Status Date:	08/15/2003		
	Restricted Use:	NO School District		
	Funding: Latitude:	School District 33.82896		
	Longitude:	-118.2137		
	APN:	NONE SPECIFIED		
	Past Use: Potential COC:	RECREATION SERVICES NONE SPECIFIED		
	Confirmed COC:	NONE SPECIFIED		
	Potential Description:	NONE SPECIFIED		
	Alias Name: Alias Type:	FORMER RED FOX BOWLING ALLEY Alternate Name		
	Alias Name:	LONG BEACH UNIFIED SCHOOL DISTRICT		
	Alias Type:	Alternate Name	,	
	Alias Name: Alias Type:	LONG BEACH USD-FORMER RED FOX BWLNG ALLY Alternate Name		
	Alias Name:	404380		
	Alias Type: Alias Name:	Project Code (Site Code) 19790006		
	Alias Type:	Envirostor ID Number		
	Completed Info: Completed Area Name:	PROJECT WIDE		
	Completed Sub Area Name:	Not reported		
	Completed Document Type:	Phase 1		
	Completed Date: Comments:	08/15/2003 Not reported		
	Future Area Name:	Not reported		

MAP FINDINGS

Database(s)

EDR ID Number EPA ID Number

S106153039

Y (Continued)

FORMER RED FOX BOWLING ALLEY (Continued)

ENVIROSTOR: Site Type: Site Type Detailed: Acres: NPL: Regulatory Agencies: Lead Agency: Program Manager: Supervisor: Division Branch: Facility ID: Site Code: Assembly: Senate: Special Program: Status: Status Date: Restricted Use: Site Mgmt. Req.: Funding: Latitude: Longitude: APN:	School Investigation School 1.3 NO SMBRP SMBRP Not reported Javier Hinojosa Southern California Schools & Brownfields Outreach 19790006 404380 70 35 Not reported Inactive - Needs Evaluation 08/15/2003 NO NONE SPECIFIED School District 33.82896 -118.2137 NONE SPECIFIED
Past Use:	RECREATION SERVICES
Potential COC:	NONE SPECIFIED
Confirmed COC:	NONE SPECIFIED NONE SPECIFIED
Potential Description: Alias Name:	FORMER RED FOX BOWLING ALLEY
Alias Type:	Alternate Name
Alias Name:	LONG BEACH UNIFIED SCHOOL DISTRICT
Alias Type:	Alternate Name
Alias Name:	LONG BEACH USD-FORMER RED FOX BWLNG ALLY
Alias Type:	Alternate Name
Alias Name:	404380
Alias Type:	Project Code (Site Code)
Alias Name:	19790006
Alias Type:	Envirostor ID Number
Completed Info:	
Completed Area Name:	PROJECT WIDE
Completed Sub Area Na Completed Document Ty	
Completed Document Ty	08/15/2003
Comments:	Not reported
	·
Future Area Name:	Not reported
Future Sub Area Name:	Not reported
	Not reported

Not reported

Future Document Type:

Map ID		MAP FINDINGS	
Direction Distance Elevation	Site	Database(s)	EDR ID Number EPA ID Number
	FORMER RED FOX BOWLING A		S106153039
	Future Due Date: Schedule Area Name:	Not reported Not reported	
	Schedule Sub Area Name:	Not reported	
	Schedule Document Type:	Not reported	
	Schedule Due Date: Schedule Revised Date:	Not reported Not reported	
	Ochedule Nevised Bale.	Norreported	
6	TREE ISLAND STEEL	CERC-NFRAP	1000197218
NW 1/2-1	2850 E DEL AMO BLVD CARSON, CA 90749	RCRA-SQG FINDS	CAD095149738
0.564 mi. 2979 ft.		LOS ANGELES CO. HMS ENVIROSTOR	
Relative:	CERC-NFRAP:		
Lower	Site ID:	0901677	
Actual:	Federal Facility: NPL Status:	Not a Federal Facility Not on the NPL	
25 ft.	Non NPL Status:	NFRAP-Site does not qualify for the NPL based on existing information	
	CERCLIS-NFRAP Site Contact		
	Contact Sequence ID: Person ID:	13052938.00000 9271184.00000	
	Contact Sequence ID:	13290096.00000	
	Person ID:	13003854.00000	
	Contact Sequence ID:	13295691.00000	
	Person ID:	13003858.00000	
	Contact Sequence ID:	13301549.00000	
	Person ID:	13004003.00000	
	CERCLIS-NFRAP Site Alias N	ame(s):	
	Alias Name:	DAWSON STEEL (CKA)	
	Alias Address:	Not reported CA	
	CERCLIS-NFRAP Assessment Action:	t History: DISCOVERY	
	Date Started:	//	
	Date Completed:	02/01/81	
	Priority Level:	Not reported	
	Action:	ARCHIVE SITE	
	Date Started: Date Completed:	/ / 10/01/86	
	Priority Level:	Not reported	
	Action:	PRELIMINARY ASSESSMENT	
	Date Started:	06/01/84	
	Date Completed:	10/01/86 NERAR Site does not qualify for the NRL based on existing information	
	Priority Level:	NFRAP-Site does not qualify for the NPL based on existing information	
	RCRA-SQG:		
	Date form received by agen	cy:09/01/1996 TREE ISLAND STEEL INC	
	Facility name:	THE ISLAND STELL INC	
		TODSe	50608.2r Page 16

Database(s)

EDR ID Number **EPA ID Number**

TREE ISLAND STEEL (Continued)

Used oil transporter:

No

1000197218 Facility address: 2850 E DEL AMO BLVD CARSON, CA 90749 CAD095149738 EPA ID: Mailing address: E DEL AMO BLVD **CARSON, CA 90749** Contact: Not reported Contact address: Not reported Not reported Not reported Contact country: Contact telephone: Not reported Not reported Contact email: EPA Region: 09 Classification: Small Small Quantity Generator Description: Handler: generates more than 100 and less than 1000 kg of hazardous waste during any calendar month and accumulates less than 6000 kg of hazardous waste at any time; or generates 100 kg or less of hazardous waste during any calendar month, and accumulates more than 1000 kg of hazardous waste at any time Owner/Operator Summary: TREE ISLAND STEEL INC Owner/operator name: Owner/operator address: NOT REQUIRED NOT REQUIRED, ME 99999 Owner/operator country: Not reported Owner/operator telephone: (415) 555-1212 Legal status: Private Owner/Operator Type: Owner Owner/Op start date: Not reported Owner/Op end date: Not reported NOT REQUIRED Owner/operator name: Owner/operator address: NOT REQUIRED NOT REQUIRED, ME 99999 Owner/operator country: Not reported Owner/operator telephone: (415) 555-1212 Legal status: Private Owner/Operator Type: Operator Owner/Op start date: Not reported Owner/Op end date: Not reported Handler Activities Summary: U.S. importer of hazardous waste: No Mixed waste (haz. and radioactive): No Recycler of hazardous waste: No Transporter of hazardous waste: No Treater, storer or disposer of HW: No Underground injection activity: No On-site burner exemption: No No Furnace exemption: Used oil fuel burner: No Used oil processor: No User oil refiner: No Used oil fuel marketer to burner: No Used oil Specification marketer: No Used oil transfer facility: No

Database(s)

EDR ID Number EPA ID Number

Violation Status:	No violations found
FINDS:	
Registry ID:	110002664652
Environmental Ir	terest/Information System RCRAInfo is a national information system that supports the Resource Conservation and Recovery Act (RCRA) program through the tracking of events and activities related to facilities that generate, transport, and treat, store, or dispose of hazardous waste. RCRAInfo allows RCRA program staff to track the notification, permit, compliance, and corrective action activities required under RCRA.
LOS ANGELES CC Region:). HMS: LA
Facility Id:	001487-101561
Facility Type:	l01
Facility Status:	Closed
Area:	22
Permit Number: Permit Status:	000006114 Closed
ENVIROSTOR:	
Site Type:	Historical
Site Type Detaile	
Acres:	Not reported
NPL:	
Regulatory Ager Lead Agency:	cies: NONE SPECIFIED NONE SPECIFIED
Program Manage	
Supervisor:	Referred - Not Assigned
Division Branch:	
Facility ID:	19330134
Site Code:	Not reported
Assembly:	64
Senate:	35 * PCPA 2012 - Best Haz Weste Dies Isvan Site
Special Program Status:	: * RCRA 3012 - Past Haz Waste Disp Inven Site Refer: Other Agency
Status Date:	02/24/1984
Restricted Use:	NO
Site Mgmt. Req.	NONE SPECIFIED
Funding:	Not reported
Latitude:	33.84348
Longitude: APN:	-118.2081 NONE SPECIFIED
Past Use:	NONE SPECIFIED
Potential COC:	10193
Confirmed COC:	NONE SPECIFIED
Potential Descrip	
Alias Name:	DAWNSON STEEL
Alias Type:	Alternate Name
Alias Name: Alias Type:	CAD095149738 EPA Identification Number
Alias Name:	19330134
Alias Type:	Envirostor ID Number

B7 West

1/2-1 0.693 mi. 3659 ft. Relative: Lower Actual: 38 ft.

Action:

MAP FINDINGS

Database(s)

EDR ID Number EPA ID Number

TREE ISLAND STEEL (Continued)

1000197218

TREE ISLAND STEEL (COIN	nueu)		1000197210
Completed Info: Completed Area Name:	PROJECT WIDE		
Completed Sub Area Na Completed Document Ty	•		
Completed Date:	10/11/1983		
Comments:	FACILITY IDENTIFIED ID FROM EF	RIS	
Completed Area Name:	PROJECT WIDE		
Completed Sub Area Na Completed Document Ty	•		
Completed Document T	07/01/1981		
Comments:	FACILITY IDENTIFIED EPA'S SUPE	RFUND LIST 1981	
Completed Area Name:	PROJECT WIDE		
Completed Sub Area Na	•		
Completed Document Ty	, e		
Completed Date: Comments:	05/01/1995 DATABASE VALIDATION PROGRA	M CONFIRMS NEA FOR DTSC	
Comments.			
Completed Area Name:	PROJECT WIDE		
Completed Sub Area Na Completed Document Ty	•		
Completed Document 1	02/24/1984		
Comments:	INSPECTION(LOCAL) CO ENGR &	SOUTH COAST AIR QUALI MGMT	DIST - NO
	RECOM. (NOT DATED) T/C W/J.BA		
	1)SOURCE ACT: GALVANIZG STEE CONCRT SLAB FLOOR ON TOP NO		
	3012	JW. SUDIMIT TO EFA FREEIM ASS	
Future Area Name:	Not reported		
Future Sub Area Name:	Not reported		
Future Document Type:	Not reported		
Future Due Date:	Not reported		
Schedule Area Name: Schedule Sub Area Nan	Not reported e: Not reported		
Schedule Document Typ	•		
Schedule Due Date:	Not reported		
Schedule Revised Date:	Not reported		
ARCHEM TECHNOLOGIES		CORRACTS	1000442922
ONG BEACH, CA 90810		RCRA-LQG TRIS	90801LNZNC20
		TSCA	
te 1 of 2 in cluster B		FINDS	
		CA FID UST	
		HIST UST SWEEPS UST	
		LOS ANGELES CO. HMS	
CORRACTS:			
EPA ID:	CAD055766422		
EPA Region:)9		
Area Name:	ENTIRE FACILITY		
Actual Date:	19900930		
Action	2A07ELO CA Drightization Equility or ano	a waa aaaignad a law	

CA075LO - CA Prioritization, Facility or area was assigned a low

corrective action priority

Database(s)

EDR ID Number EPA ID Number

NAICS Code(s):	325613
Original ashadula datar	Surface Active Agent Manufacturing
Original schedule date: Schedule end date:	Not reported
RCRA-LQG:	
Date form received by a	gency:03/02/2012
Facility name:	MARCHEM TECHNOLOGIES
Facility address:	20851 S. SANTA FE AVE
	LONG BEACH, CA 90810
EPA ID:	CAD055766422
Mailing address:	S. SANTA FE AVE
_	LONG BEACH, CA 90810
Contact:	NEIL M ARKHAM
Contact address:	S. SANTA FE AVE
Contract country is	LONG BEACH, CA 90810
Contact country: Contact telephone:	Not reported (310) 669-5300
Contact email:	NMARKHAM@MARCHEM.NET
EPA Region:	
Land type:	County
Classification:	Large Quantity Generator
Description:	Handler: generates 1,000 kg or more of hazardous waste during any
Decemption	calendar month; or generates more than 1 kg of acutely hazardous was
	during any calendar month; or generates more than 100 kg of any
	residue or contaminated soil, waste or other debris resulting from the
	cleanup of a spill, into or on any land or water, of acutely hazardous
	waste during any calendar month; or generates 1 kg or less of acutely
	hazardous waste during any calendar month, and accumulates more that
	kg of acutely hazardous waste at any time; or generates 100 kg or less
	of any residue or contaminated soil, waste or other debris resulting
	from the cleanup of a spill, into or on any land or water, of acutely
	hazardous waste during any calendar month, and accumulates more that
	100 kg of that material at any time
Owner/Operator Summary	
Owner/operator name:	MARCHEM TECHNOLOGIES, LLC
Owner/operator address	
Owner/operator country	LONG BEACH, CA 90810
Owner/operator country Owner/operator telepho	
Legal status:	Private
Owner/Operator Type:	Owner
Owner/Op start date:	01/09/1998
Owner/Op end date:	Not reported
Owner/operator name:	NEIL MARKHAM
Owner/operator address	20851 S SANTA FE AVE LONG BEACH, CA 90810
Owner/operator country	
Owner/operator telepho	
Legal status:	Private
Owner/Operator Type:	Owner
Owner/Op start date:	Not reported
•	

Database(s)

EDR ID Number EPA ID Number

MARCHEM TECHNOLOGIES (Continued)

	```	
	Owner/operator name:	MARCHEM TECHNOLOGIES, LLC
	Owner/operator address:	S. SANTA FE AVE
		LONG BEACH, CA 90810
	Owner/operator country:	US
	Owner/operator telephone:	(310) 669-5300
	Legal status:	Private
	Owner/Operator Type:	Operator
	Owner/Op start date:	01/09/1998
	Owner/Op end date:	Not reported
ŀ	landler Activities Summary:	
	U.S. importer of hazardous w	aste: No
	Mixed waste (haz. and radioa	ctive): No
	Recycler of hazardous waste	No
	Transporter of hazardous was	ste No

Recycler of hazardous waste:	No
Transporter of hazardous waste:	No
Treater, storer or disposer of HW:	No
Underground injection activity:	No
On-site burner exemption:	No
Furnace exemption:	No
Used oil fuel burner:	No
Used oil processor:	No
User oil refiner:	No
Used oil fuel marketer to burner:	No
Used oil Specification marketer:	No
Used oil transfer facility:	No
Used oil transporter:	No

# Historical Generators:

Date form received by agency	:05/11/2010
Facility name:	MARCHEM TECHNOLOGIES
Classification:	Large Quantity Generator

Date form received by agency	:01/29/2008
Facility name:	MARCHEM TECHNOLOGIES
Classification:	Large Quantity Generator

Date form received by agency	:02/10/2006
Facility name:	MARCHEM TECHNOLOGIES
Site name:	MARCHEM TECHNOLOGIES, LLC
Classification:	Large Quantity Generator

Date form received by agency	:02/10/2006
Facility name:	MARCHEM TECHNOLOGIES
Site name:	MARCHEM TECHNOLOGIES, LLC
Classification:	Small Quantity Generator

Date form received by agency:	03/03/2004
Facility name:	MARCHEM TECHNOLOGIES
Site name:	MARCHEM TECHNOLOGIES LLC
Classification:	Small Quantity Generator

Date form received by agency:	02/05/2002
Facility name:	MARCHEM TECHNOLOGIES
Site name:	MARCHEM TECHNOLOGIES, LLC
Classification:	Large Quantity Generator

Database(s)

EDR ID Number EPA ID Number

### MARCHEM TECHNOLOGIES (Continued)

Date form received by agency: 02/14/2000         Facility name:       MARCHEM TECHNOLOGIES         Site name:       MARCHEM TECHNOLOGIES LLC         Classification:       Small Quantity Generator         Date form received by agency: 03/16/1999         Facility name:       MARCHEM TECHNOLOGIES         Site name:       MARCHEM TECHNOLOGIES         Site name:       LONZA INC         Classification:       Large Quantity Generator         Date form received by agency: 09/01/1996         Facility name:       MARCHEM TECHNOLOGIES         Site name:       MARCHEM TECHNOLOGIES LLC         Classification:       Large Quantity Generator	
Site name:       MARCHEM TECHNOLOGIES LLC         Classification:       Small Quantity Generator         Date form received by agency:03/16/1999         Facility name:       MARCHEM TECHNOLOGIES         Site name:       LONZA INC         Classification:       Large Quantity Generator         Date form received by agency:09/01/1996         Facility name:       MARCHEM TECHNOLOGIES         Site name:       MARCHEM TECHNOLOGIES         Site name:       MARCHEM TECHNOLOGIES	
Classification:       Small Quantity Generator         Date form received by agency: 03/16/1999         Facility name:       MARCHEM TECHNOLOGIES         Site name:       LONZA INC         Classification:       Large Quantity Generator         Date form received by agency: 09/01/1996         Facility name:       MARCHEM TECHNOLOGIES         Site name:       MARCHEM TECHNOLOGIES         Site name:       MARCHEM TECHNOLOGIES	
Date form received by agency:03/16/1999         Facility name:       MARCHEM TECHNOLOGIES         Site name:       LONZA INC         Classification:       Large Quantity Generator         Date form received by agency:09/01/1996         Facility name:       MARCHEM TECHNOLOGIES         Site name:       MARCHEM TECHNOLOGIES         Site name:       MARCHEM TECHNOLOGIES LLC	
Facility name:       MARCHEM TECHNOLOGIES         Site name:       LONZA INC         Classification:       Large Quantity Generator         Date form received by agency: 09/01/1996         Facility name:       MARCHEM TECHNOLOGIES         Site name:       MARCHEM TECHNOLOGIES LLC	
Site name:       LONZA INC         Classification:       Large Quantity Generator         Date form received by agency:09/01/1996         Facility name:       MARCHEM TECHNOLOGIES         Site name:       MARCHEM TECHNOLOGIES LLC	
Classification:       Large Quantity Generator         Date form received by agency:09/01/1996         Facility name:       MARCHEM TECHNOLOGIES         Site name:       MARCHEM TECHNOLOGIES LLC	
Date form received by agency:09/01/1996         Facility name:       MARCHEM TECHNOLOGIES         Site name:       MARCHEM TECHNOLOGIES LLC	
Facility name:       MARCHEM TECHNOLOGIES         Site name:       MARCHEM TECHNOLOGIES LLC	
Site name: MARCHEM TECHNOLOGIES LLC	
Classification: Large Quantity Generator	
Date form received by agency:02/16/1996	
Facility name: MARCHEM TECHNOLOGIES	
Site name: LONZA INC.	
Classification: Large Quantity Generator	
Date form received by agency:03/16/1994	
Facility name: MARCHEM TECHNOLOGIES	
Site name: LONZA INC	
Classification: Large Quantity Generator	
Date form received by agency:02/13/1992	
Facility name: MARCHEM TECHNOLOGIES	
Site name: LONZA, INC.	
Classification: Large Quantity Generator	
Date form received by agency:05/01/1990	
Facility name: MARCHEM TECHNOLOGIES	
Site name: LONZA INC	
Classification: Large Quantity Generator	
Date form received by agency:08/18/1980	
Facility name: MARCHEM TECHNOLOGIES	
Site name: MARCHEM TECHNOLOGIES LLC	
Classification: Large Quantity Generator	
Date form received by agency:08/18/1980	
Facility name: MARCHEM TECHNOLOGIES	
Site name: MARCHEM TECHNOLOGIES LLC	
Classification: Large Quantity Generator	
Hazardous Waste Summary: Waste code: D001	
Waste code: I IGNITABLE HAZARDOUS WASTES ARE THOSE WASTES WHICH HAVE A FLASHPO	
LESS THAN 140 DEGREES FAHRENHEIT AS DETERMINED BY A PENSKY-MARTEN	
CLOSED CUP FLASH POINT TESTER. ANOTHER METHOD OF DETERMINING THE	
FLASH POINT OF A WASTE IS TO REVIEW THE MATERIAL SAFETY DATA SHEET,	
WHICH CAN BE OBTAINED FROM THE MANUFACTURER OR DISTRIBUTOR OF TH	F
MATERIAL. LACQUER THINNER IS AN EXAMPLE OF A COMMONLY USED SOLVEI	
WHICH WOULD BE CONSIDERED AS IGNITABLE HAZARDOUS WASTE.	
Waste code: D002	
Waste name: A WASTE WHICH HAS A PH OF LESS THAN 2 OR GREATER THAN 12.5 IS	

EDR ID Number Database(s) EPA ID Number

MARCHEM TECHNOLOGIES (C	Continued)	1000442922
	CONSIDERED TO BE A CORROSIVE HAZARDOUS WASTE. SOE CAUSTIC SOLUTION WITH A HIGH PH, IS OFTEN USED BY INDU OR DEGREASE PARTS. HYDROCHLORIC ACID, A SOLUTION W USED BY MANY INDUSTRIES TO CLEAN METAL PARTS PRIOR THESE CAUSTIC OR ACID SOLUTIONS BECOME CONTAMINATE DISPOSED, THE WASTE WOULD BE A CORROSIVE HAZARDOU	JSTRIES TO CLEAN ITH A LOW PH, IS TO PAINTING. WHEN ED AND MUST BE
Waste code: Waste name:	D003 A MATERIAL IS CONSIDERED TO BE A REACTIVE HAZARDOUS NORMALLY UNSTABLE, REACTS VIOLENTLY WITH WATER, GE WHEN EXPOSED TO WATER OR CORROSIVE MATERIALS, OR I DETONATION OR EXPLOSION WHEN EXPOSED TO HEAT OR A OF SUCH WASTE WOULD BY WASTE GUNPOWDER.	NERATES TOXIC GASES IF IT IS CAPABLE OF
Waste code:	D005	
Waste name:	BARIUM	
Waste code:	D007	
Waste name:	CHROMIUM	
Waste code:	D008	
Waste name:	LEAD	
Waste code:	D009	
Waste name:	MERCURY	
Waste code:	D022	
Waste name:	CHLOROFORM	
Waste code:	P022	
Waste name:	CARBON DISULFIDE	
Waste code:	U019	
Waste name:	BENZENE (I,T)	
Waste code:	U041	
Waste name:	EPICHLOROHYDRIN	
Waste code:	U052	
Waste name:	CRESOL (CRESYLIC ACID)	
Waste code:	U080	
Waste name:	METHANE, DICHLORO-	
Waste code:	U138	
Waste name:	METHANE, IODO-	
Waste code:	U170	
Waste name:	P-NITROPHENOL	
Waste code:	U188	
Waste name:	PHENOL	
Waste code:	U223	
Waste name:	BENZENE, 1,3-DIISOCYANATOMETHYL- (R,T)	
Waste code:	D001	

EDR ID Number Database(s) EPA ID Number

MARCHEM TECHNOLOGIES (Continued)
----------------------------------

Waste name:	IGNITABLE HAZARDOUS WASTES ARE THOSE WASTES WHICH HAVE A FLASHPOINT OF LESS THAN 140 DEGREES FAHRENHEIT AS DETERMINED BY A PENSKY-MARTENS CLOSED CUP FLASH POINT TESTER. ANOTHER METHOD OF DETERMINING THE FLASH POINT OF A WASTE IS TO REVIEW THE MATERIAL SAFETY DATA SHEET, WHICH CAN BE OBTAINED FROM THE MANUFACTURER OR DISTRIBUTOR OF THE MATERIAL. LACQUER THINNER IS AN EXAMPLE OF A COMMONLY USED SOLVENT WHICH WOULD BE CONSIDERED AS IGNITABLE HAZARDOUS WASTE.
Biennial Reports:	
Last Biennial Reporting Year:	2013
Annual Waste Handled: Waste code: Waste name:	D001 IGNITABLE HAZARDOUS WASTES ARE THOSE WASTES WHICH HAVE A FLASHPOINT OF LESS THAN 140 DEGREES FAHRENHEIT AS DETERMINED BY A PENSKY-MARTENS
	CLOSED CUP FLASH POINT TESTER. ANOTHER METHOD OF DETERMINING THE FLASH POINT OF A WASTE IS TO REVIEW THE MATERIAL SAFETY DATA SHEET, WHICH CAN BE OBTAINED FROM THE MANUFACTURER OR DISTRIBUTOR OF THE MATERIAL. LACQUER THINNER IS AN EXAMPLE OF A COMMONLY USED SOLVENT WHICH WOULD BE CONSIDERED AS IGNITABLE HAZARDOUS WASTE.
Amount (Lbs):	360464
Waste code: Waste name:	D002 A WASTE WHICH HAS A PH OF LESS THAN 2 OR GREATER THAN 12.5 IS CONSIDERED TO BE A CORROSIVE HAZARDOUS WASTE. SODIUM HYDROXIDE, A CAUSTIC SOLUTION WITH A HIGH PH, IS OFTEN USED BY INDUSTRIES TO CLEAN OR DEGREASE PARTS. HYDROCHLORIC ACID, A SOLUTION WITH A LOW PH, IS USED BY MANY INDUSTRIES TO CLEAN METAL PARTS PRIOR TO PAINTING. WHEN THESE CAUSTIC OR ACID SOLUTIONS BECOME CONTAMINATED AND MUST BE
Amount (Lbs):	DISPOSED, THE WASTE WOULD BE A CORROSIVE HAZARDOUS WASTE. 201337
Waste code: Waste name:	D003 A MATERIAL IS CONSIDERED TO BE A REACTIVE HAZARDOUS WASTE IF IT IS NORMALLY UNSTABLE, REACTS VIOLENTLY WITH WATER, GENERATES TOXIC GASES WHEN EXPOSED TO WATER OR CORROSIVE MATERIALS, OR IF IT IS CAPABLE OF DETONATION OR EXPLOSION WHEN EXPOSED TO HEAT OR A FLAME. ONE EXAMPLE OF SUCH WASTE WOULD BY WASTE GUNPOWDER.
Amount (Lbs):	580
Waste code: Waste name: Amount (Lbs):	D007 CHROMIUM 230
Waste code: Waste name: Amount (Lbs):	D008 LEAD 230
Waste code: Waste name: Amount (Lbs):	D018 BENZENE 3696
Waste code: Waste name: Amount (Lbs):	D022 CHLOROFORM 115000
Waste code:	U019

Database(s)

EDR ID Number EPA ID Number

1000442922

#### MARCHEM TECHNOLOGIES (Continued) Waste name: **BENZENE (I,T)** 60 Amount (Lbs): Waste code: U041 Waste name: **EPICHLOROHYDRIN** Amount (Lbs): 4158 U080 Waste code: Waste name: METHANE, DICHLORO-Amount (Lbs): 60 Waste code: U170 P-NITROPHENOL Waste name: Amount (Lbs): 60 Waste code: U188 PHENOL Waste name: Amount (Lbs): 300 Waste code: U223 Waste name: BENZENE, 1,3-DIISOCYANATOMETHYL- (R,T) Amount (Lbs): 13580 Corrective Action Summary: Event date: 01/01/1990 Event: CA029ST Event date: 09/30/1990 CA074LO Event: Event date: 09/30/1990 Event: CA Prioritization, Facility or area was assigned a low corrective action priority. 09/30/1990 Event date: Event: CA049PA Facility Has Received Notices of Violations: Regulation violated: FR - 262.40-43.D Area of violation: Generators - General Date violation determined: 03/13/1992 Date achieved compliance: 04/20/1992 Violation lead agency: State INITIAL 3008(A) COMPLIANCE Enforcement action: Enforcement action date: 03/13/1992 Enf. disposition status: Not reported Enf. disp. status date: Not reported Enforcement lead agency: State Proposed penalty amount: 600 Final penalty amount: 600 Paid penalty amount: 600 Regulation violated: FR - 262.50-60 Area of violation: Generators - General Date violation determined: 03/13/1992

Database(s)

EDR ID Number EPA ID Number

MARCHEM TECHNOLOGIES (Continued)			
Date achieved compliance: Violation lead agency: Enforcement action: Enforcement action date: Enf. disposition status: Enf. disp. status date: Enforcement lead agency: Proposed penalty amount: Final penalty amount: Paid penalty amount:	04/20/1992 State INITIAL 3008(A) COMPLIANCE 03/13/1992 Not reported Not reported State 600 600 600		
Regulation violated: Area of violation: Date violation determined: Date achieved compliance: Violation lead agency: Enforcement action: Enforcement action date: Enf. disposition status: Enf. disp. status date: Enforcement lead agency: Proposed penalty amount: Final penalty amount: Paid penalty amount:	F - FEA Formal Enforcement Agreement or Order 09/02/1987 07/22/1988 State Not reported Not reported Not reported Not reported Not reported Not reported Not reported Not reported Not reported Not reported		
Evaluation Action Summary: Evaluation date: Evaluation: Area of violation: Date achieved compliance: Evaluation lead agency:	02/06/1992 COMPLIANCE EVALUATION INSPECTION ON-SITE Generators - General 04/20/1992 State		
Evaluation date: Evaluation: Area of violation: Date achieved compliance: Evaluation lead agency:	07/22/1988 COMPLIANCE EVALUATION INSPECTION ON-SITE Not reported Not reported State		
Evaluation date: Evaluation: Area of violation: Date achieved compliance: Evaluation lead agency:	07/13/1988 FINANCIAL RECORD REVIEW Not reported Not reported State		
Evaluation date: Evaluation: Area of violation: Date achieved compliance: Evaluation lead agency: TBIS:	09/02/1987 COMPLIANCE SCHEDULE EVALUATION Formal Enforcement Agreement or Order 07/22/1988 State		

#### TRIS:

<u>Click this hyperlink</u> while viewing on your computer to access 16 additional US_TRIS: record(s) in the EDR Site Report.

<u>Click this hyperlink</u> while viewing on your computer to access additional TSCA detail in the EDR Site Report.

Database(s)

EDR ID Number EPA ID Number

1000442922

#### MARCHEM TECHNOLOGIES (Continued)

FINDS:

Registry ID:

110000476280

Environmental Interest/Information System

NCDB (National Compliance Data Base) supports implementation of the Federal Insecticide, Fungicide, and Rodenticide Act (FIFRA) and the Toxic Substances Control Act (TSCA). The system tracks inspections in regions and states with cooperative agreements, enforcement actions, and settlements.

The NEI (National Emissions Inventory) database contains information on stationary and mobile sources that emit criteria air pollutants and their precursors, as well as hazardous air pollutants (HAPs).

California Hazardous Waste Tracking System - Datamart (HWTS-DATAMART) provides California with information on hazardous waste shipments for generators, transporters, and treatment, storage, and disposal facilities.

US EPA TRIS (Toxics Release Inventory System) contains information from facilities on the amounts of over 300 listed toxic chemicals that these facilities release directly to air, water, land, or that are transported off-site.

RCRAInfo is a national information system that supports the Resource Conservation and Recovery Act (RCRA) program through the tracking of events and activities related to facilities that generate, transport, and treat, store, or dispose of hazardous waste. RCRAInfo allows RCRA program staff to track the notification, permit, compliance, and corrective action activities required under RCRA.

HAZARDOUS WASTE BIENNIAL REPORTER

#### CRITERIA AND HAZARDOUS AIR POLLUTANT INVENTORY

SSTS (Section Seven Tracking System) evolved from the FIFRA and TSCA Enforcement System (FATES). SSTS tracks the registration of all pesticide-producing establishments and tracks annually the types and amounts of pesticides, active ingredients, and related devices that are produced, sold, or distributed each year.

ICIS (Integrated Compliance Information System) is the Integrated Compliance Information System and provides a database that, when complete, will contain integrated Enforcement and Compliance information across most of EPA's programs. The vision for ICIS is to replace EPA's independent databases that contain Enforcement data with a single repository for that information. Currently, ICIS contains all Federal Administrative and Judicial enforcement actions. This information is maintained in ICIS by EPA in the Regional offices and it Headquarters. A future release of ICIS will replace the Permit Compliance System (PCS) which supports the NPDES and will integrate that information with Federal actions already in the system. ICIS also has the capability to track other activities occurring in the Region that support Compliance and Enforcement programs. These include; Incident Tracking, Compliance Assistance, and Compliance Monitoring.

EDR ID Number Database(s) EPA ID Number

1000442922

### MARCHEM TECHNOLOGIES (Continued)

US EPA Risk Management Plan (RMP) database stores the risk management plans reported by companies that handle, manufacture, use, or store certain flammable or toxic substances, as required under section 112(r) of the Clean Air Act (CAA).

CA FID UST: Facility ID: Regulated By: Regulated ID: Cortese Code: SIC Code: Facility Phone: Mail To: Mailing Address: Mailing Address 2: Mailing City,St,Zip: Contact: Contact Phone: DUNs Number: NPDES Number: EPA ID: Comments: Status:	19000757 UTNKA 00017065 Not reported Not reported 818000000 Not reported BOX Not reported CARSON Not reported Not reported Not reported Not reported Not reported Not reported Not reported Not reported Not reported Active
HIST UST: Region: Facility ID: Facility Type: Other Type: Total Tanks: Contact Name: Telephone: Owner Name: Owner Address: Owner City,St,Zip:	STATE 00000017065 Other CHEMICAL PLANT 0003 J.A. POTVIN 2135370451 LONZA INC P.O. BOX 1500 LONG BEACH, CA 90801
Tank Num: Container Num: Year Installed: Tank Capacity: Tank Used for: Type of Fuel: Tank Construction: Leak Detection:	001 T-23 1978 00012000 PRODUCT Not reported Not reported Visual, Sensor Instrument
Tank Num: Container Num: Year Installed: Tank Capacity: Tank Used for: Type of Fuel: Tank Construction: Leak Detection:	002 T-24 1978 00020000 PRODUCT Not reported 0.500 inches Visual, Sensor Instrument
Tank Num:	003

TC03650608.2r Page 28

Database(s)

EDR ID Number EPA ID Number

# MARCHEM TECHNOLOGIES (Continued)

Container Num:	T-27
Year Installed:	1977
Tank Capacity:	00030000
Tank Used for:	PRODUCT
Type of Fuel:	Not reported
Tank Construction:	0.500 inches
Leak Detection:	Visual, Sensor Instrument

### SWEEPS UST:

Capacity:

Tank Use:

Stg:

SWEEPS UST:	
Status:	Active
Comp Number:	6647
Number:	9
Board Of Equalization:	44-008122
Referral Date:	06-30-89
Action Date:	Not reported
Created Date:	06-30-89
Tank Status:	A
Owner Tank Id:	Not reported
Swrcb Tank Id:	19-000-006647-000001
Actv Date:	06-30-89
Capacity:	Not reported
Tank Use:	UNKNOWN
Stg:	W
Content:	Not reported
Number Of Tanks:	3
Number Of Failes.	8
Status	Activo
Status:	Active
Comp Number:	6647
Number:	9
Board Of Equalization:	44-008122
Referral Date:	06-30-89
Action Date:	Not reported
Created Date:	06-30-89
Tank Status:	А
Owner Tank Id:	Not reported
Swrcb Tank Id:	19-000-006647-000002
Actv Date:	06-30-89
Capacity:	Not reported
Tank Use:	UNKNOWN
	W
Stg:	
Content:	Not reported
Number Of Tanks:	Not reported
<b>2</b>	
Status:	Active
Comp Number:	6647
Number:	9
Board Of Equalization:	44-008122
Referral Date:	06-30-89
Action Date:	Not reported
Created Date:	06-30-89
Tank Status:	A
Owner Tank Id:	Not reported
Swrcb Tank Id:	19-000-006647-000003
Actv Date:	06-30-89
AULV Dale.	00-00-09

Not reported

UNKNOWN

W

Database(s)

EDR ID Number EPA ID Number

Content:	Not reported
Number Of Tanks:	Not reported

LOS ANGELES CO. HMS: Region: LA Facility Id: 006427-006647 Facility Type: T0 Facility Status: Closed Area: 22 Permit Number: 00001810T Permit Status: Closed

# B8MARCHEM TECHNOLOGIES LLCWest20851 S SANTA FE AVE1/2-1LONG BEACH, CA 90810

1/2-1 0.693 mi. 3659 ft.

#### Site 2 of 2 in cluster B

0000 14		
Relative: Lower Actual: 38 ft.	HAZNET: Year: Gepaid: Contact: Telephone: Mailing Name: Mailing Address: Mailing City,St,Zip: Gen County: TSD EPA ID: TSD County: Waste Category: Disposal Method: Tons: Facility County: Year: Gepaid:	2011 CAD055766422 NEIL MARKHAM/PRESIDENT 3106695300 Not reported 20851 S SANTA FE AVE LONG BEACH, CA 908100000 Not reported NVD980895338 Not reported Laboratory waste chemicals Neutralization Only 0.0075 Los Angeles 2011 CAD055766422
	Contact:	NEIL MARKHAM/PRESIDENT
	Telephone: Mailing Name:	3106695300 Not reported
	Mailing Address:	20851 S SANTA FE AVE
	Mailing City,St,Zip: Gen County:	LONG BEACH, CA 908100000 Not reported
	TSD EPA ID:	NVT330010000
	TSD County:	Not reported
	Waste Category: Disposal Method:	Unspecified aqueous solution Landfill Or Surface Impoundment That Will Be Closed As Landfill( To Include On-Site Treatment And/Or Stabilization)
	Tons:	53.436
	Facility County:	Los Angeles
	Year: Gepaid: Contact: Telephone: Mailing Name: Mailing Address: Mailing City,St,Zip:	2011 CAD055766422 NEIL MARKHAM/PRESIDENT 3106695300 Not reported 20851 S SANTA FE AVE LONG BEACH, CA 908100000

# 1000442922

HAZNET S113001061 HWP N/A

Database(s)

EDR ID Number EPA ID Number

# MARCHEM TECHNOLOGIES LLC (Continued)

Gen County: TSD EPA ID:	Not reported NVT330010000
TSD County:	Not reported
Waste Category:	Unspecified aqueous solution
Disposal Method:	Landfill Or Surface Impoundment That Will Be Closed As Landfill( To
•	Include On-Site Treatment And/Or Stabilization)
Tons:	53.436
Facility County:	Los Angeles
r donity obuility.	Los Angolos
Year:	2011
Gepaid:	CAD055766422
Contact:	NEIL MARKHAM/PRESIDENT
Telephone:	3106695300
Mailing Name:	Not reported
Mailing Address:	20851 S SANTA FE AVE
Mailing City,St,Zip:	LONG BEACH, CA 908100000
Gen County:	Not reported
TSD EPA ID:	CAD008364432
TSD County:	Not reported
Waste Category:	Unspecified solvent mixture
Disposal Method:	Fuel Blending Prior To Energy Recovery At Another Site
Tons:	1.98
Facility County:	Los Angeles
	2007
Year:	2011
Gepaid:	CAD055766422
Contact:	NEIL MARKHAM/PRESIDENT
Telephone:	3106695300
Mailing Name:	Not reported
Mailing Address:	20851 S SANTA FE AVE
Mailing City, St, Zip:	LONG BEACH, CA 908100000
Gen County:	Not reported
TSD EPA ID:	CAD008364432
TSD County:	Not reported
	•
Waste Category:	Unspecified solvent mixture
Disposal Method:	Fuel Blending Prior To Energy Recovery At Another Site
Tons:	1.98

<u>Click this hyperlink</u> while viewing on your computer to access 273 additional CA_HAZNET: record(s) in the EDR Site Report.

#### HWP:

Facility County:

EPA ld:	CAD055766422
Cleanup Status:	UNKNOWN
Latitude:	33.84077
Longitude:	-118.2135
Facility Type:	Historical - Non-Operating
Facility Size:	Not reported
Team:	Not reported
Supervisor:	Not reported
Site Code:	Not reported
Assembly District:	64
Senate District:	35
Public Information Officer:	Not reported

Los Angeles

### S113001061

Database(s)

EDR ID Number EPA ID Number

C9 West 1/2-1 0.914 mi.	MARCHEM TECHNOLOGIES LLC 20851 S SANTA FE AVE LONG BEACH, CA 90810		EMI ENVIROSTOR	U003777822 N/A
4827 ft.	Site 1 of 2 in cluster C			
	LONG BEACH, CA 90810 Site 1 of 2 in cluster C EMI: Year: County Code: Air Basin: Facility ID: Air District Name: SIC Code: Air District Name: Community Health Air Pollution Info System: Consolidated Emission Reporting Rule: Total Organic Hydrocarbon Gases Tons/Yr: Reactive Organic Gases Tons/Yr: Carbon Monoxide Emissions Tons/Yr: NOX - Oxides of Nitrogen Tons/Yr: SOX - Oxides of Sulphur Tons/Yr: Particulate Matter Tons/Yr: Part. Matter 10 Micrometers & Smllr Tons/Yr: Year: County Code: Air Basin: Facility ID: Air District Name: SIC Code: Air District Name: Community Health Air Pollution Info System: Consolidated Emission Reporting Rule: Total Organic Hydrocarbon Gases Tons/Yr: Reactive Organic Gases Tons/Yr: Carbon Monoxide Emissions Tons/Yr:	2001 19 SC 115240 SC 2819 SOUTH COAST AQMD Y Not reported 2 1 1 1 0 0 0 2002 19 SC 115240 SC 2843 SOUTH COAST AQMD Not reported Not reported 1 1 1 1 1 1 1 1 1 1 1 1 1		
	SOX - Oxides of Sulphur Tons/Yr:	0		
	Particulate Matter Tons/Yr:	0		
	Part. Matter 10 Micrometers & Smllr Tons/Yr:	•		
		v		
	Year: County Code: Air Basin: Facility ID: Air District Name: SIC Code: Air District Name: Community Health Air Pollution Info System: Consolidated Emission Reporting Rule: Total Organic Hydrocarbon Gases Tons/Yr: Reactive Organic Gases Tons/Yr: Reactive Organic Gases Tons/Yr: Carbon Monoxide Emissions Tons/Yr: NOX - Oxides of Nitrogen Tons/Yr: SOX - Oxides of Sulphur Tons/Yr: Particulate Matter Tons/Yr: Part. Matter 10 Micrometers & Smllr Tons/Yr:	2003 19 SC 115240 SC 2843 SOUTH COAST AQMD Not reported Not reported 1 1 1 0 0 0 0		
	Year:	2004		

EDR ID Number EPA ID Number

Database(s)

# MARCHEM TECHNOLOGIES LLC (Continued)

County Code:	19
Air Basin:	SC
Facility ID:	115240
Air District Name:	SC
SIC Code:	2843
Air District Name:	SOUTH COAST AQMD
Community Health Air Pollution Info System:	Y
Consolidated Emission Reporting Rule:	Not reported
Total Organic Hydrocarbon Gases Tons/Yr:	0.876498
Reactive Organic Gases Tons/Yr:	0.69
Reactive Organic Gases Tons/Yr:	0.864
NOX - Oxides of Nitrogen Tons/Yr:	1.03
SOX - Oxides of Sulphur Tons/Yr:	0.00617
Particulate Matter Tons/Yr:	0.0781
Part. Matter 10 Micrometers & Smllr Tons/Yr:	0.08
Year:	2005
County Code:	19
Air Basin:	SC
Facility ID:	115240
Air District Name:	SC
SIC Code:	2843
Air District Name:	SOUTH COAST AQMD
Community Health Air Pollution Info System:	Not reported
Consolidated Emission Reporting Rule:	Not reported
Total Organic Hydrocarbon Gases Tons/Yr:	1.941338853
Reactive Organic Gases Tons/Yr:	1.7124539535112
Reactive Organic Gases Tons/Yr:	1.43
NOX - Oxides of Nitrogen Tons/Yr:	1.7
SOX - Oxides of Sulphur Tons/Yr:	.0102
Particulate Matter Tons/Yr:	.129
Part. Matter 10 Micrometers & Smllr Tons/Yr:	.129
Year:	2006
County Code:	19
Air Basin:	SC
Facility ID:	115240
Air District Name:	SC
SIC Code:	2843
Air District Name:	SOUTH COAST AQMD
Community Health Air Pollution Info System:	Not reported
Consolidated Emission Reporting Rule:	Not reported
Total Organic Hydrocarbon Gases Tons/Yr:	3.143022877192978573
Reactive Organic Gases Tons/Yr:	2.383
Reactive Organic Gases Tons/Yr:	1.302
Carbon Monoxide Emissions Tons/Yr:	1.55
NOX - Oxides of Nitrogen Tons/Yr:	.009
SOX - Oxides of Sulphur Tons/Yr:	.118
Particulate Matter Tons/Yr:	.118
Part. Matter 10 Micrometers & Smllr Tons/Yr:	.118
Year:	2007
County Code:	19
Air Basin:	SC
Facility ID:	115240
Air District Name:	SC
SIC Code:	2819
Air District Name:	SOUTH COAST AQMD

# U003777822

Database(s) E

EDR ID Number EPA ID Number

# MARCHEM TECHNOLOGIES LLC (Continued)

Community Health Air Pollution Info System: Consolidated Emission Reporting Rule: Total Organic Hydrocarbon Gases Tons/Yr: Reactive Organic Gases Tons/Yr: Carbon Monoxide Emissions Tons/Yr: NOX - Oxides of Nitrogen Tons/Yr: SOX - Oxides of Sulphur Tons/Yr: Particulate Matter Tons/Yr: Part. Matter 10 Micrometers & Smllr Tons/Yr:	Not reported Not reported 3.203593698060579543 2.769915991985 1.15 1.88 .010335 .12 .118
Year [.]	2007
County Code:	19
Air Basin:	SC
Facility ID:	115240
Air District Name:	SC
SIC Code:	2843
Air District Name:	SOUTH COAST AQMD
Community Health Air Pollution Info System:	Not reported
Consolidated Emission Reporting Rule:	Not reported
Total Organic Hydrocarbon Gases Tons/Yr:	2.784165330436598921
Reactive Organic Gases Tons/Yr:	2.383
Carbon Monoxide Emissions Tons/Yr:	1.302
NOX - Oxides of Nitrogen Tons/Yr:	1.55
SOX - Oxides of Sulphur Tons/Yr:	.009
Particulate Matter Tons/Yr:	.118
Part. Matter 10 Micrometers & Smllr Tons/Yr:	.118

#### ENVIROSTOR:

Site Type:	Corrective Action
Site Type Detailed:	Corrective Action
Acres:	0
NPL:	NO
Regulatory Agencies:	NONE SPECIFIED
Lead Agency:	NONE SPECIFIED
Program Manager:	Not reported
Supervisor:	* Unknown
Division Branch:	Cleanup Chatsworth
Facility ID:	80001422
Site Code:	Not reported
Assembly:	64
Senate:	35
Special Program:	Not reported
Status:	* Inactive
Status Date:	01/01/2008
Restricted Use:	NO
Site Mgmt. Req.:	NONE SPECIFIED
Funding:	Not reported
Latitude:	33.84296
Longitude:	-118.2135
APN:	7306025022
Past Use:	NONE SPECIFIED
Potential COC:	NONE SPECIFIED
Confirmed COC:	NONE SPECIFIED
Potential Description:	NONE SPECIFIED
Alias Name:	7306025022
Alias Type:	APN
Alias Name:	CAD055766422

### U003777822

Database(s)

EDR ID Number EPA ID Number

	MARCHEM TECHNOLOGIES LLC	C (Continued)	L
	Alias Type: Alias Name: Alias Type: Alias Name: Alias Type:	EPA Identification Number 110000476280 EPA (FRS #) 80001422 Envirostor ID Number	
	Completed Info: Completed Area Name: Completed Sub Area Name: Completed Document Type: Completed Date: Comments:	PROJECT WIDE Not reported Preliminary Assessment Report 09/30/1990 Not reported	
	Future Area Name: Future Sub Area Name: Future Document Type: Future Due Date: Schedule Area Name: Schedule Sub Area Name: Schedule Document Type: Schedule Due Date: Schedule Revised Date:	Not reported Not reported Not reported Not reported Not reported Not reported Not reported Not reported Not reported Not reported	
C10 West 1/2-1 0.914 mi.	LONZA, INC. 20851 SANTA FE AVENUE CARSON, CA 90810		EMI S ENVIROSTOR
4827 ft.	Site 2 of 2 in cluster C EMI:		
Relative: Lower Actual: 38 ft.	Year: County Code: Air Basin: Facility ID: Air District Name: SIC Code: Air District Name: Community Health Air Pollutio Consolidated Emission Report Total Organic Hydrocarbon Ga Reactive Organic Gases Tons Carbon Monoxide Emissions T NOX - Oxides of Nitrogen Ton SOX - Oxides of Sulphur Tons Particulate Matter Tons/Yr: Part. Matter 10 Micrometers &	rting Rule: Not reported Dases Tons/Yr: 4 s/Yr: 3 Tons/Yr: 0 ns/Yr: 2 us/Yr: 0 0	
	Site Type Detailed: Tier Acres: Not NPL: NO Regulatory Agencies: NOI Lead Agency: NOI Program Manager: Not Supervisor: Not Division Branch: Clea	red Permit red Permit t reported ) INE SPECIFIED INE SPECIFIED t reported t reported sanup Chatsworth ) 02467	

S106834698 N/A

Database(s)

EDR ID Number EPA ID Number

### S106834698

# LONZA, INC. (Continued)

	Site Code:	Not	reported
	Assembly:	64	
	Senate:	35	
	Special Program:	Not	reported
	Status:	Refe	er: Other Agency
	Status Date:		reported
	Restricted Use:	NO	
	Site Mgmt. Req.:	NO	NE SPECIFIED
	Funding:	Not	reported
	Latitude:	33.8	34320
	Longitude:	-118	3.2127
	APN:	NO	NE SPECIFIED
	Past Use:	NO	NE SPECIFIED
	Potential COC:	NO	NE SPECIFIED
	Confirmed COC:	NO	NE SPECIFIED
	Potential Description:	NO	NE SPECIFIED
	Alias Name:		CAD055766422
	Alias Type:		EPA Identification Number
	Alias Name:		110000476280
	Alias Type:		EPA (FRS #)
	Alias Name:		71002467
	Alias Type:		Envirostor ID Number
С	ompleted Info:		
	Completed Area Name:		Not reported
	Completed Sub Area Nar	ne:	Not reported
	Completed Document Ty		Not reported
	Completed Date:	•	Not reported
	Comments:		Not reported
	Future Area Name:		Not reported
	Future Sub Area Name:		Not reported
	Future Document Type:		Not reported
	Future Due Date:		Not reported
	Schedule Area Name:		Not reported
	Schedule Sub Area Name	e:	Not reported
	Schedule Document Type	e:	Not reported
	Schedule Due Date:		Not reported
	Schedule Revised Date:		Not reported

11 NNW 1/2-1 0.955 mi. 5040 ft. Relative: Higher	FLO KEM PRODS 19402 SUSANA RD COMPTON, CA 90221		RCRA-SQG TRIS FINDS HIST CORTESE HIST UST LA Co. Site Mitigation ENVIROSTOR	1000121373 90221FLKMN19
•	RCRA-SQG:			
Actual: 47 ft.	Date form received by ag Facility name: Facility address: EPA ID: Contact: Contact address: Contact country:	gency:09/01/1996 FLO KEM PRODS 19402 SUSANA RD COMPTON, CA 90221 CAD048488852 Not reported Not reported Not reported Not reported Not reported		

Database(s)

EDR ID Number EPA ID Number

Contact telephone:	Not reported	
Contact email:	Not reported	
EPA Region:	09	
Classification:	Small Small Quantity Generator	
Description:	Handler: generates more than 100 and less than 1000 kg of hazardous waste during any calendar month and accumulates less than 6000 kg of hazardous waste at any time; or generates 100 kg or less of hazardous waste during any calendar month, and accumulates more than 1000 kg of hazardous waste at any time	
Owner/Operator Summary:		
Owner/operator name:	NOT REQUIRED	
Owner/operator address:	NOT REQUIRED NOT REQUIRED, ME 99999	
Owner/operator country:	Not reported	
Owner/operator telephone:	(415) 555-1212	
Legal status:	Private	
Owner/Operator Type:	Operator	
Owner/Op start date:	Not reported	
Owner/Op end date:	Not reported	
Owner/operator name:	FLO KEM PRODUCTS	
Owner/operator address:		
Owner/enerator country:	NOT REQUIRED, ME 99999 Not reported	
Owner/operator country: Owner/operator telephone:	(415) 555-1212	
Legal status:	Private	
Owner/Operator Type:	Owner	
Owner/Op start date:	Not reported	
Owner/Op end date:	Not reported	
Handler Activities Summary:		
U.S. importer of hazardous wa	aste: No	
Mixed waste (haz. and radioa	ctive): No	
Recycler of hazardous waste:	No	
Transporter of hazardous was		
Treater, storer or disposer of I		
Underground injection activity		
On-site burner exemption:	No	
Furnace exemption: Used oil fuel burner:	No No	
Used oil processor:	No	
User oil refiner:	No	
Used oil fuel marketer to burn		
Used oil Specification markete		
Used oil transfer facility:	No	
Used oil transporter:	No	
Historical Generators:		
Date form received by agency	r:08/19/1980	
Facility name:	FLO KEM PRODS	
Classification:	Large Quantity Generator	
Violation Status:	No violations found	

Database(s)

EDR ID Number EPA ID Number

1000121373

# FLO KEM PRODS (Continued)

<u>Click this hyperlink</u> while viewing on your computer to access 3 additional US_TRIS: record(s) in the EDR Site Report.

FINDS:

Registry ID:

110000474317

Environmental Interest/Information System

The NEI (National Emissions Inventory) database contains information on stationary and mobile sources that emit criteria air pollutants and their precursors, as well as hazardous air pollutants (HAPs).

California Hazardous Waste Tracking System - Datamart (HWTS-DATAMART) provides California with information on hazardous waste shipments for generators, transporters, and treatment, storage, and disposal facilities.

US EPA TRIS (Toxics Release Inventory System) contains information from facilities on the amounts of over 300 listed toxic chemicals that these facilities release directly to air, water, land, or that are transported off-site.

RCRAInfo is a national information system that supports the Resource Conservation and Recovery Act (RCRA) program through the tracking of events and activities related to facilities that generate, transport, and treat, store, or dispose of hazardous waste. RCRAInfo allows RCRA program staff to track the notification, permit, compliance, and corrective action activities required under RCRA.

US EPA Risk Management Plan (RMP) database stores the risk management plans reported by companies that handle, manufacture, use, or store certain flammable or toxic substances, as required under section 112(r) of the Clean Air Act (CAA).

CORTESE:	
Region:	CORTESE
Facility County Code:	19
Reg By:	LTNKA
Reg Id:	R-06591

HIST UST:	
Region:	STATE
Facility ID:	0000029186
Facility Type:	Other
Other Type:	MANUFACTURER
Total Tanks:	0002
Contact Name:	PETER L. GREENWOOD
Telephone:	2136327124
Owner Name:	FLO-KEM INC.
Owner Address:	19402 SUSANA ROAD
Owner City,St,Zip:	COMPTON, CA 90221
Tank Num:	001
Container Num:	1

Not reported

Year Installed:

Database(s)

EDR ID Number EPA ID Number

# FLO KEM PRODS (Continued)

LO KEM PRODS (Cont	inued)
Tank Capacity:	00009940
Tank Used for:	PRODUCT
Type of Fuel:	DIESEL
Tank Construction:	Not reported
Leak Detection:	Stock Inventor
Tank Num:	002
Container Num:	2
Year Installed:	Not reported
Tank Capacity:	0000000
Tank Used for:	Not reported
Type of Fuel:	Not reported
Tank Construction:	Not reported
Leak Detection:	None
LA Co. Site Mitigation:	
-	40025957
	D0010537
	ounty
	O0010537
	es
Assigned To: P	
Entered Date: 05	5/11/2004
ENVIROSTOR:	
Site Type:	Tiered Permit
Site Type Detailed:	Tiered Permit
Acres:	0
NPL:	NO
Regulatory Agencies	S: NONE SPECIFIED
Lead Agency:	NONE SPECIFIED
Program Manager:	Not reported
Supervisor:	Allan Plaza
Division Branch:	Cleanup Chatsworth
	71002424
Facility ID:	
Site Code:	Not reported
Assembly:	64
Senate:	35
Special Program:	Not reported
Status:	Inactive - Needs Evaluation
Status Date:	08/02/2012
Restricted Use:	NO
Site Mgmt. Req.:	NONE SPECIFIED
Funding:	Not reported
Latitude:	33.85551
Longitude:	-118.2059
APN:	NONE SPECIFIED
Past Use:	NONE SPECIFIED
Potential COC:	NONE SPECIFIED
Confirmed COC:	NONE SPECIFIED
Potential Description	
Alias Name:	CAD048488852
Alias Type:	EPA Identification Number
Alias Name:	110022302195
Alias Type:	EPA (FRS #)
Alias Type. Alias Name:	
Allas Indiffe:	71002424

Database(s)

EDR ID Number EPA ID Number

# FLO KEM PRODS (Continued)

Alias Type:	Envirostor ID Number
Completed Info: Completed Area Name: Completed Sub Area Name: Completed Document Type: Completed Date: Comments:	PROJECT WIDE Not reported Phase I Verification 06/10/2002 Not reported
Completed Area Name:	PROJECT WIDE
Completed Sub Area Name:	Not reported
Completed Document Type:	Phase 1
Completed Date:	06/10/2003
Comments:	Not reported
Future Area Name:	Not reported
Future Sub Area Name:	Not reported
Future Document Type:	Not reported
Future Due Date:	Not reported
Schedule Area Name:	Not reported
Schedule Sub Area Name:	Not reported
Schedule Document Type:	Not reported
Schedule Due Date:	Not reported
Schedule Revised Date:	Not reported

Count: 35 records.

#### ORPHAN SUMMARY

City	EDR ID	Site Name	Site Address	Zip	Database(s)
CARSON	1015732755	JOHNS MANVILLE PLT	2430 E 223RD	90810	CERC-NFRAP, RCRA-SQG
CARSON	S110654512	CONTINENTAL POLYMERS INC	2225 DEL AMO BLVD E	90810	LUST
CARSON	S111760348	WESTERN TUBE & CONDUIT CORP	2001 DOMINGUEZ ST E	90810	LUST
CARSON	1003878479	TCL DUMP	TERMINAL ISL FWY & ANAHEIM ST	90810	CERC-NFRAP
COMPTON	S108407629	18201 & 18291 S. SANTA FE AVENUE	18201ST & 18291ST S SANTA FE	90221	VCP, ENVIROSTOR
COMPTON	1010733267	18201 & 18291 S. SANTA FE AVENUE	18201 & 18291 S. SANTA FE AVEN	90221	FINDS
COMPTON	S111760356	CORPORATE EXPRESS OF SO CALIF	2790 DEL AMO BLVD E	90810	LUST
COUNTY	U001565970	KELLEY PUMP STATION	5MI. W. OF RT.99 / 3MI. S. O	90805	HIST UST
LONG BEACH	U003919625		06TH & PACIFIC AVE		UST
LONG BEACH	1001075654	MURPHY INDUSTRIAL COATINGS INC	110 HWY 1 INTERSECTIONSOF 103	90810	RCRA-SQG, FINDS, HAZNET
LONG BEACH	1006834845	RAPID TRANSIT DIST, METRO	4350 E 208TH ST	90810	FINDS, NPDES, LUST, WDS
LONG BEACH	2010960027	ATLANTIC AVENUE	ATLANTIC AVE		ERNS
LONG BEACH	1000341418	MEMORIAL MEDICAL CENTER	2801 ATLANTIC AVE	90806	RCRA-SQG, FINDS, SWF/LF, HIST
					CORTESE, LUST, VCP, ENVIROSTOI
					USAIRS
LONG BEACH	S109821571	ASCON CONSTRUCTION - LONG BEACH	2725 ATLANTIC AVE	90806	SWF/LF
LONG BEACH	2010936212	311 BAYSHORE AVENUE	311 BAYSHORE AVE		ERNS
LONG BEACH	94401094	IN FRONT OF 6545 CHERRY AVENUE	6545 CHERRY AVE	90805	ERNS
LONG BEACH	S100178585	CERTIFIED ALLOY PRODUCTS	3245 CHERRY AVE	90807	
LONG BEACH	S109457684	SE CORNER CHERRY AVENUE & CARSON B	SE CORNER CHERRY AVE & CARSON	90807	NPDES
LONG BEACH	U003919951		5714 DAISY AVE		UST
LONG BEACH	1011857829	2124 MC KENZIE AVENUE	2124 MC KENZIE AVE		US CDL
LONG BEACH	S108087047	LUXAVIA STATION	6020 LONG BCH N	90805	LUST
LONG BEACH	S111075832	CITY DUMP AND SALVAGE	LOYNES DR		SWF/LF
LONG BEACH		CROSBY AND OVERTON	5875 OBISBO AVE		SWF/LF
LONG BEACH		COVERSTREET STOCKPILE	NW OF COVER ST & END OF INDUS		SWF/LF
LONG BEACH	S105884159		3050 ORANGE AVE	90807	SWF/LF, CHMIRS, CDL
LONG BEACH		RUTHERFORD PACIFIC INC	3020 ORANGE AVE		CERC-NFRAP, RCRA NonGen / NLR,
					FINDS, LA Co. Site Mitigation,
					DEED, RESPONSE, ENVIROSTOR
LONG BEACH	S102360870	WEISSKER, HERMAN INC.	ORANGE ST & SPRING ST LONG BEA		SWF/LF
LONG BEACH	1015732623	LOMITA GASOLINE CO	2901 ORANGE AVE	90807	CERC-NFRAP, RCRA NonGen / NLR,
					US MINES
LONG BEACH	1000326369	JIFFY LUBE OIL CHANGERS	525 PACIFIC COAST	90806	HIST CORTESE
LONG BEACH	1000100338	ACE & DIAMOND RADIATOR	228 PACIFIC COAST HWY		RCRA-SQG, FINDS
LONG BEACH	1000437215	BROWN & ROOT USA INC	360 PACIFIC COAST HWY	90810	RCRA-SQG. FINDS
LONG BEACH	1000282408	MARLEX OIL & REFINING INC	1825 E SPRING ST	90806	CERC-NFRAP, RCRA-SQG, FINDS,
					ENF, RESPONSE, ENVIROSTOR
LONG BEACH	1003878843	ENVOY-APOC CORP	3050 WALNUT AVE	90807	CERC-NFRAP
SIGNAL HILL	90186961	27TH SAND LIME AVENUE	27TH SAND LIME AVE	90806	ERNS
SIGNAL HILL	90180712	SPRING ST. ORANGE AVENUE	SPRING SAINT ORANGE AVE	90806	ERNS

To maintain currency of the following federal and state databases, EDR contacts the appropriate governmental agency on a monthly or quarterly basis, as required.

**Number of Days to Update:** Provides confirmation that EDR is reporting records that have been updated within 90 days from the date the government agency made the information available to the public.

#### STANDARD ENVIRONMENTAL RECORDS

#### Federal NPL site list

#### NPL: National Priority List

National Priorities List (Superfund). The NPL is a subset of CERCLIS and identifies over 1,200 sites for priority cleanup under the Superfund Program. NPL sites may encompass relatively large areas. As such, EDR provides polygon coverage for over 1,000 NPL site boundaries produced by EPA's Environmental Photographic Interpretation Center (EPIC) and regional EPA offices.

Date of Government Version: 02/01/2013 Date Data Arrived at EDR: 03/01/2013 Date Made Active in Reports: 03/13/2013 Number of Days to Update: 12 Source: EPA Telephone: N/A Last EDR Contact: 05/09/2013 Next Scheduled EDR Contact: 07/22/2013 Data Release Frequency: Quarterly

NPL Site Boundaries

Sources:

EPA's Environmental Photographic Interpretation Center (EPIC) Telephone: 202-564-7333

EPA Region 1 Telephone 617-918-1143

EPA Region 3 Telephone 215-814-5418

EPA Region 4 Telephone 404-562-8033

EPA Region 5 Telephone 312-886-6686

EPA Region 10 Telephone 206-553-8665

Proposed NPL: Proposed National Priority List Sites

A site that has been proposed for listing on the National Priorities List through the issuance of a proposed rule in the Federal Register. EPA then accepts public comments on the site, responds to the comments, and places on the NPL those sites that continue to meet the requirements for listing.

EPA Region 6

EPA Region 7

EPA Region 8

**EPA Region 9** 

Telephone: 214-655-6659

Telephone: 913-551-7247

Telephone: 303-312-6774

Telephone: 415-947-4246

Date of Government Version: 02/01/2013 Date Data Arrived at EDR: 03/01/2013 Date Made Active in Reports: 03/13/2013 Number of Days to Update: 12

Source: EPA Telephone: N/A Last EDR Contact: 05/09/2013 Next Scheduled EDR Contact: 07/22/2013 Data Release Frequency: Quarterly

#### NPL LIENS: Federal Superfund Liens

Federal Superfund Liens. Under the authority granted the USEPA by CERCLA of 1980, the USEPA has the authority to file liens against real property in order to recover remedial action expenditures or when the property owner received notification of potential liability. USEPA compiles a listing of filed notices of Superfund Liens.

Date of Government Version: 10/15/1991 Date Data Arrived at EDR: 02/02/1994 Date Made Active in Reports: 03/30/1994 Number of Days to Update: 56 Source: EPA Telephone: 202-564-4267 Last EDR Contact: 08/15/2011 Next Scheduled EDR Contact: 11/28/2011 Data Release Frequency: No Update Planned

#### Federal Delisted NPL site list

DELISTED NPL: National Priority List Deletions

The National Oil and Hazardous Substances Pollution Contingency Plan (NCP) establishes the criteria that the EPA uses to delete sites from the NPL. In accordance with 40 CFR 300.425.(e), sites may be deleted from the NPL where no further response is appropriate.

Date of Government Version: 02/01/2013 Date Data Arrived at EDR: 03/01/2013 Date Made Active in Reports: 03/13/2013 Number of Days to Update: 12 Source: EPA Telephone: N/A Last EDR Contact: 05/09/2013 Next Scheduled EDR Contact: 07/22/2013 Data Release Frequency: Quarterly

#### Federal CERCLIS list

CERCLIS: Comprehensive Environmental Response, Compensation, and Liability Information System CERCLIS contains data on potentially hazardous waste sites that have been reported to the USEPA by states, municipalities, private companies and private persons, pursuant to Section 103 of the Comprehensive Environmental Response, Compensation, and Liability Act (CERCLA). CERCLIS contains sites which are either proposed to or on the National Priorities List (NPL) and sites which are in the screening and assessment phase for possible inclusion on the NPL.

Date of Government Version: 02/04/2013 Date Data Arrived at EDR: 03/01/2013 Date Made Active in Reports: 03/13/2013 Number of Days to Update: 12 Source: EPA Telephone: 703-412-9810 Last EDR Contact: 05/29/2013 Next Scheduled EDR Contact: 09/09/2013 Data Release Frequency: Quarterly

### FEDERAL FACILITY: Federal Facility Site Information listing

A listing of National Priority List (NPL) and Base Realignment and Closure (BRAC) sites found in the Comprehensive Environmental Response, Compensation and Liability Information System (CERCLIS) Database where EPA Federal Facilities Restoration and Reuse Office is involved in cleanup activities.

Date of Government Version: 07/31/2012 Date Data Arrived at EDR: 10/09/2012 Date Made Active in Reports: 12/20/2012 Number of Days to Update: 72 Source: Environmental Protection Agency Telephone: 703-603-8704 Last EDR Contact: 04/10/2013 Next Scheduled EDR Contact: 07/22/2013 Data Release Frequency: Varies

#### Federal CERCLIS NFRAP site List

#### CERCLIS-NFRAP: CERCLIS No Further Remedial Action Planned

Archived sites are sites that have been removed and archived from the inventory of CERCLIS sites. Archived status indicates that, to the best of EPA's knowledge, assessment at a site has been completed and that EPA has determined no further steps will be taken to list this site on the National Priorities List (NPL), unless information indicates this decision was not appropriate or other considerations require a recommendation for listing at a later time. This decision does not necessarily mean that there is no hazard associated with a given site; it only means that, based upon available information, the location is not judged to be a potential NPL site.

Date of Government Version: 02/05/2013 Date Data Arrived at EDR: 03/01/2013 Date Made Active in Reports: 03/13/2013 Number of Days to Update: 12 Source: EPA Telephone: 703-412-9810 Last EDR Contact: 05/29/2013 Next Scheduled EDR Contact: 05/09/2013 Data Release Frequency: Quarterly

#### Federal RCRA CORRACTS facilities list

CORRACTS: Corrective Action Report

CORRACTS identifies hazardous waste handlers with RCRA corrective action activity.

Date of Government Version: 02/12/2013 Date Data Arrived at EDR: 02/21/2013 Date Made Active in Reports: 02/27/2013 Number of Days to Update: 6 Source: EPA Telephone: 800-424-9346 Last EDR Contact: 05/02/2013 Next Scheduled EDR Contact: 07/15/2013 Data Release Frequency: Quarterly

#### Federal RCRA non-CORRACTS TSD facilities list

RCRA-TSDF: RCRA - Treatment, Storage and Disposal

RCRAInfo is EPA's comprehensive information system, providing access to data supporting the Resource Conservation and Recovery Act (RCRA) of 1976 and the Hazardous and Solid Waste Amendments (HSWA) of 1984. The database includes selective information on sites which generate, transport, store, treat and/or dispose of hazardous waste as defined by the Resource Conservation and Recovery Act (RCRA). Transporters are individuals or entities that move hazardous waste from the generator offsite to a facility that can recycle, treat, store, or dispose of the waste. TSDFs treat, store, or dispose of the waste.

Date of Government Version: 02/12/2013 Date Data Arrived at EDR: 02/15/2013 Date Made Active in Reports: 02/27/2013 Number of Days to Update: 12 Source: Environmental Protection Agency Telephone: (415) 495-8895 Last EDR Contact: 05/02/2013 Next Scheduled EDR Contact: 07/15/2013 Data Release Frequency: Quarterly

#### Federal RCRA generators list

#### RCRA-LQG: RCRA - Large Quantity Generators

RCRAInfo is EPA's comprehensive information system, providing access to data supporting the Resource Conservation and Recovery Act (RCRA) of 1976 and the Hazardous and Solid Waste Amendments (HSWA) of 1984. The database includes selective information on sites which generate, transport, store, treat and/or dispose of hazardous waste as defined by the Resource Conservation and Recovery Act (RCRA). Large quantity generators (LQGs) generate over 1,000 kilograms (kg) of hazardous waste, or over 1 kg of acutely hazardous waste per month.

Date of Government Version: 02/12/2013 Date Data Arrived at EDR: 02/15/2013 Date Made Active in Reports: 02/27/2013 Number of Days to Update: 12 Source: Environmental Protection Agency Telephone: (415) 495-8895 Last EDR Contact: 05/02/2013 Next Scheduled EDR Contact: 07/15/2013 Data Release Frequency: Quarterly

#### RCRA-SQG: RCRA - Small Quantity Generators

RCRAInfo is EPA's comprehensive information system, providing access to data supporting the Resource Conservation and Recovery Act (RCRA) of 1976 and the Hazardous and Solid Waste Amendments (HSWA) of 1984. The database includes selective information on sites which generate, transport, store, treat and/or dispose of hazardous waste as defined by the Resource Conservation and Recovery Act (RCRA). Small quantity generators (SQGs) generate between 100 kg and 1,000 kg of hazardous waste per month.

Date of Government Version: 02/12/2013 Date Data Arrived at EDR: 02/15/2013 Date Made Active in Reports: 02/27/2013 Number of Days to Update: 12 Source: Environmental Protection Agency Telephone: (415) 495-8895 Last EDR Contact: 05/02/2013 Next Scheduled EDR Contact: 07/15/2013 Data Release Frequency: Quarterly

#### RCRA-CESQG: RCRA - Conditionally Exempt Small Quantity Generators

RCRAInfo is EPA's comprehensive information system, providing access to data supporting the Resource Conservation and Recovery Act (RCRA) of 1976 and the Hazardous and Solid Waste Amendments (HSWA) of 1984. The database includes selective information on sites which generate, transport, store, treat and/or dispose of hazardous waste as defined by the Resource Conservation and Recovery Act (RCRA). Conditionally exempt small quantity generators (CESQGs) generate less than 100 kg of hazardous waste, or less than 1 kg of acutely hazardous waste per month.

Date of Government Version: 02/12/2013 Date Data Arrived at EDR: 02/15/2013 Date Made Active in Reports: 02/27/2013 Number of Days to Update: 12 Source: Environmental Protection Agency Telephone: (415) 495-8895 Last EDR Contact: 05/02/2013 Next Scheduled EDR Contact: 07/15/2013 Data Release Frequency: Varies

#### Federal institutional controls / engineering controls registries

#### US ENG CONTROLS: Engineering Controls Sites List

A listing of sites with engineering controls in place. Engineering controls include various forms of caps, building foundations, liners, and treatment methods to create pathway elimination for regulated substances to enter environmental media or effect human health.

Date of Government Version: 03/14/2013	Source: Environmental Protection Agency
Date Data Arrived at EDR: 03/29/2013	Telephone: 703-603-0695
Date Made Active in Reports: 05/10/2013	Last EDR Contact: 06/10/2013
Number of Days to Update: 42	Next Scheduled EDR Contact: 09/23/2013
	Data Release Frequency: Varies

#### US INST CONTROL: Sites with Institutional Controls

A listing of sites with institutional controls in place. Institutional controls include administrative measures, such as groundwater use restrictions, construction restrictions, property use restrictions, and post remediation care requirements intended to prevent exposure to contaminants remaining on site. Deed restrictions are generally required as part of the institutional controls.

Date of Government Version: 03/14/2013 Date Data Arrived at EDR: 03/29/2013 Date Made Active in Reports: 05/10/2013 Number of Days to Update: 42 Source: Environmental Protection Agency Telephone: 703-603-0695 Last EDR Contact: 06/10/2013 Next Scheduled EDR Contact: 09/23/2013 Data Release Frequency: Varies

#### LUCIS: Land Use Control Information System

LUCIS contains records of land use control information pertaining to the former Navy Base Realignment and Closure properties.

Date of Government Version: 12/09/2005 Date Data Arrived at EDR: 12/11/2006 Date Made Active in Reports: 01/11/2007 Number of Days to Update: 31 Source: Department of the Navy Telephone: 843-820-7326 Last EDR Contact: 05/20/2013 Next Scheduled EDR Contact: 09/02/2013 Data Release Frequency: Varies

#### Federal ERNS list

ERNS: Emergency Response Notification System

Emergency Response Notification System. ERNS records and stores information on reported releases of oil and hazardous substances.

Date of Government Version: 12/31/2012 Date Data Arrived at EDR: 01/17/2013 Date Made Active in Reports: 02/15/2013 Number of Days to Update: 29 Source: National Response Center, United States Coast Guard Telephone: 202-267-2180 Last EDR Contact: 04/02/2013 Next Scheduled EDR Contact: 07/15/2013 Data Release Frequency: Annually

#### State- and tribal - equivalent NPL

RESPONSE: State Response Sites

Identifies confirmed release sites where DTSC is involved in remediation, either in a lead or oversight capacity. These confirmed release sites are generally high-priority and high potential risk.

Date of Government Version: 05/06/2013	Source: Department of Toxic Substances Control
Date Data Arrived at EDR: 05/07/2013	Telephone: 916-323-3400
Date Made Active in Reports: 06/25/2013	Last EDR Contact: 05/07/2013
Number of Days to Update: 49	Next Scheduled EDR Contact: 08/19/2013
	Data Release Frequency: Quarterly

State- and tribal - equivalent CERCLIS

#### ENVIROSTOR: EnviroStor Database

The Department of Toxic Substances Control's (DTSC's) Site Mitigation and Brownfields Reuse Program's (SMBRP's) EnviroStor database identifes sites that have known contamination or sites for which there may be reasons to investigate further. The database includes the following site types: Federal Superfund sites (National Priorities List (NPL)); State Response, including Military Facilities and State Superfund; Voluntary Cleanup; and School sites. EnviroStor provides similar information to the information that was available in CalSites, and provides additional site information, including, but not limited to, identification of formerly-contaminated properties that have been released for reuse, properties where environmental deed restrictions have been recorded to prevent inappropriate land uses, and risk characterization information that is used to assess potential impacts to public health and the environment at contaminated sites.

Date of Government Version: 05/06/2013 Date Data Arrived at EDR: 05/07/2013 Date Made Active in Reports: 06/25/2013 Number of Days to Update: 49 Source: Department of Toxic Substances Control Telephone: 916-323-3400 Last EDR Contact: 05/07/2013 Next Scheduled EDR Contact: 08/19/2013 Data Release Frequency: Quarterly

#### State and tribal landfill and/or solid waste disposal site lists

#### SWF/LF (SWIS): Solid Waste Information System

Active, Closed and Inactive Landfills. SWF/LF records typically contain an inventory of solid waste disposal facilities or landfills. These may be active or i nactive facilities or open dumps that failed to meet RCRA Section 4004 criteria for solid waste landfills or disposal sites.

Date of Government Version: 05/20/2013 Date Data Arrived at EDR: 05/21/2013 Date Made Active in Reports: 06/25/2013 Number of Days to Update: 35 Source: Department of Resources Recycling and Recovery Telephone: 916-341-6320 Last EDR Contact: 05/21/2013 Next Scheduled EDR Contact: 09/02/2013 Data Release Frequency: Quarterly

#### State and tribal leaking storage tank lists

LUST REG 8: Leaking Underground Storage Tanks

California Regional Water Quality Control Board Santa Ana Region (8). For more current information, please refer to the State Water Resources Control Board's LUST database.

Date of Government Version: 02/14/2005 Date Data Arrived at EDR: 02/15/2005	Source: California Regional Water Quality Control Board Santa Ana Region (8) Telephone: 909-782-4496
Date Made Active in Reports: 03/28/2005	Last EDR Contact: 08/15/2011
Number of Days to Update: 41	Next Scheduled EDR Contact: 11/28/2011 Data Release Frequency: Varies

# LUST REG 7: Leaking Underground Storage Tank Case Listing

Leaking Underground Storage Tank locations. Imperial, Riverside, San Diego, Santa Barbara counties.

Date of Government Version: 02/26/2004       Source: California Regional Water Quality Control Board Colorado River Basin Regional Vater Quality Contr	Date Made Active in Reports: 03/24/2004	Last EDR Contact: 08/01/2011 Next Scheduled EDR Contact: 11/14/2011
----------------------------------------------------------------------------------------------------------------------------------------------------------------------------------------------------------------------------------------------------------------------------------------------------------------------------------------------------------------------------------------------------------------------------------------------------------------------------------------------------------------------------------------------------------------------------------------------------------------------------------------------------------------------------------------------------------------------------------------------------------------------------------------------------------------------------------------------------------------------------------------------------------------------------------------------------------------------------------------------------------------------------------------------------------------------------------------------------------------------------------------------------------------------------------------------------------------------------------------------------------------------------------------------------------------------------------------------------------------------------------------------------------------------------------------------------------------------------------------------------------------------------------------------------------------------------------------------------------------------------------------------------------------------------------------------------------------------------------------------------------------------------------------------------------------------------------------------------------------------------------------------------------------------------------------------------------------------------------------------------------------------------------------------------------------------------------------	-----------------------------------------	------------------------------------------------------------------------

#### LUST REG 6V: Leaking Underground Storage Tank Case Listing

Leaking Underground Storage Tank locations. Inyo, Kern, Los Angeles, Mono, San Bernardino counties.

Date of Government Version: 06/07/2005 Date Data Arrived at EDR: 06/07/2005	Source: California Regional Water Quality Control Board Victorville Branch Office (6) Telephone: 760-241-7365
Date Made Active in Reports: 06/29/2005	Last EDR Contact: 09/12/2011
Number of Days to Update: 22	Next Scheduled EDR Contact: 12/26/2011
	Data Release Frequency: No Update Planned

LUST REG 6L: Leaking Underground Storage Tank For more current information, please refer to the	Case Listing e State Water Resources Control Board's LUST database.
Date of Government Version: 09/09/2003 Date Data Arrived at EDR: 09/10/2003 Date Made Active in Reports: 10/07/2003 Number of Days to Update: 27	Source: California Regional Water Quality Control Board Lahontan Region (6) Telephone: 530-542-5572 Last EDR Contact: 09/12/2011 Next Scheduled EDR Contact: 12/26/2011 Data Release Frequency: No Update Planned
Dorado, Fresno, Glenn, Kern, Kings, Lake, Las	Database Alameda, Alpine, Amador, Butte, Colusa, Contra Costa, Calveras, El sen, Madera, Mariposa, Merced, Modoc, Napa, Nevada, Placer, Plumas, Inislaus, Sutter, Tehama, Tulare, Tuolumne, Yolo, Yuba counties.
Date of Government Version: 07/01/2008 Date Data Arrived at EDR: 07/22/2008 Date Made Active in Reports: 07/31/2008 Number of Days to Update: 9	Source: California Regional Water Quality Control Board Central Valley Region (5) Telephone: 916-464-4834 Last EDR Contact: 07/01/2011 Next Scheduled EDR Contact: 10/17/2011 Data Release Frequency: No Update Planned
LUST REG 4: Underground Storage Tank Leak List Los Angeles, Ventura counties. For more currer Board's LUST database.	nt information, please refer to the State Water Resources Control
Date of Government Version: 09/07/2004 Date Data Arrived at EDR: 09/07/2004 Date Made Active in Reports: 10/12/2004 Number of Days to Update: 35	Source: California Regional Water Quality Control Board Los Angeles Region (4) Telephone: 213-576-6710 Last EDR Contact: 09/06/2011 Next Scheduled EDR Contact: 12/19/2011 Data Release Frequency: No Update Planned
LUST REG 3: Leaking Underground Storage Tank D Leaking Underground Storage Tank locations. I	Database Monterey, San Benito, San Luis Obispo, Santa Barbara, Santa Cruz counties.
Date of Government Version: 05/19/2003 Date Data Arrived at EDR: 05/19/2003 Date Made Active in Reports: 06/02/2003 Number of Days to Update: 14	Source: California Regional Water Quality Control Board Central Coast Region (3) Telephone: 805-542-4786 Last EDR Contact: 07/18/2011 Next Scheduled EDR Contact: 10/31/2011 Data Release Frequency: No Update Planned
LUST REG 2: Fuel Leak List Leaking Underground Storage Tank locations. / Clara, Solano, Sonoma counties.	Alameda, Contra Costa, Marin, Napa, San Francisco, San Mateo, Santa
Date of Government Version: 09/30/2004 Date Data Arrived at EDR: 10/20/2004 Date Made Active in Reports: 11/19/2004 Number of Days to Update: 30	Source: California Regional Water Quality Control Board San Francisco Bay Region (2) Telephone: 510-622-2433 Last EDR Contact: 09/19/2011 Next Scheduled EDR Contact: 01/02/2012 Data Release Frequency: Quarterly
LUST REG 1: Active Toxic Site Investigation Del Norte, Humboldt, Lake, Mendocino, Modoc please refer to the State Water Resources Cont	, Siskiyou, Sonoma, Trinity counties. For more current information, trol Board's LUST database.
Date of Government Version: 02/01/2001 Date Data Arrived at EDR: 02/28/2001 Date Made Active in Reports: 03/29/2001 Number of Days to Update: 29	Source: California Regional Water Quality Control Board North Coast (1) Telephone: 707-570-3769 Last EDR Contact: 08/01/2011 Next Scheduled EDR Contact: 11/14/2011 Data Release Frequency: No Update Planned

storage tank incidents. Not all states maintain	ank Report Reports. LUST records contain an inventory of reported leaking underground these records, and the information stored varies by state. For orground storage tank sites, please contact the appropriate regulatory
Date of Government Version: 06/17/2013 Date Data Arrived at EDR: 06/17/2013 Date Made Active in Reports: 06/27/2013 Number of Days to Update: 10	Source: State Water Resources Control Board Telephone: see region list Last EDR Contact: 06/17/2013 Next Scheduled EDR Contact: 09/30/2013 Data Release Frequency: Quarterly
LUST REG 9: Leaking Underground Storage Tank Orange, Riverside, San Diego counties. For n Control Board's LUST database.	Report nore current information, please refer to the State Water Resources
Date of Government Version: 03/01/2001 Date Data Arrived at EDR: 04/23/2001 Date Made Active in Reports: 05/21/2001 Number of Days to Update: 28	Source: California Regional Water Quality Control Board San Diego Region (9) Telephone: 858-637-5595 Last EDR Contact: 09/26/2011 Next Scheduled EDR Contact: 01/09/2012 Data Release Frequency: No Update Planned
SLIC: Statewide SLIC Cases The SLIC (Spills, Leaks, Investigations and C from spills, leaks, and similar discharges.	Cleanup) program is designed to protect and restore water quality
Date of Government Version: 06/17/2013 Date Data Arrived at EDR: 06/17/2013 Date Made Active in Reports: 06/27/2013 Number of Days to Update: 10	Source: State Water Resources Control Board Telephone: 866-480-1028 Last EDR Contact: 06/17/2013 Next Scheduled EDR Contact: 09/30/2013 Data Release Frequency: Varies
SLIC REG 1: Active Toxic Site Investigations The SLIC (Spills, Leaks, Investigations and C from spills, leaks, and similar discharges.	Cleanup) program is designed to protect and restore water quality
Date of Government Version: 04/03/2003 Date Data Arrived at EDR: 04/07/2003 Date Made Active in Reports: 04/25/2003 Number of Days to Update: 18	Source: California Regional Water Quality Control Board, North Coast Region (1) Telephone: 707-576-2220 Last EDR Contact: 08/01/2011 Next Scheduled EDR Contact: 11/14/2011 Data Release Frequency: No Update Planned
SLIC REG 2: Spills, Leaks, Investigation & Cleanu The SLIC (Spills, Leaks, Investigations and C from spills, leaks, and similar discharges.	p Cost Recovery Listing cleanup) program is designed to protect and restore water quality
Date of Government Version: 09/30/2004 Date Data Arrived at EDR: 10/20/2004 Date Made Active in Reports: 11/19/2004 Number of Days to Update: 30	Source: Regional Water Quality Control Board San Francisco Bay Region (2) Telephone: 510-286-0457 Last EDR Contact: 09/19/2011 Next Scheduled EDR Contact: 01/02/2012 Data Release Frequency: Quarterly
SLIC REG 3: Spills, Leaks, Investigation & Cleanu The SLIC (Spills, Leaks, Investigations and C from spills, leaks, and similar discharges.	p Cost Recovery Listing cleanup) program is designed to protect and restore water quality
Date of Government Version: 05/18/2006 Date Data Arrived at EDR: 05/18/2006 Date Made Active in Reports: 06/15/2006 Number of Days to Update: 28	Source: California Regional Water Quality Control Board Central Coast Region (3) Telephone: 805-549-3147 Last EDR Contact: 07/18/2011 Next Scheduled EDR Contact: 10/31/2011 Data Release Frequency: Semi-Annually

SLIC REG 4: Spills, Leaks, Investigation & Cleanup The SLIC (Spills, Leaks, Investigations and Clea from spills, leaks, and similar discharges.	Cost Recovery Listing anup) program is designed to protect and restore water quality
Date of Government Version: 11/17/2004 Date Data Arrived at EDR: 11/18/2004 Date Made Active in Reports: 01/04/2005 Number of Days to Update: 47	Source: Region Water Quality Control Board Los Angeles Region (4) Telephone: 213-576-6600 Last EDR Contact: 07/01/2011 Next Scheduled EDR Contact: 10/17/2011 Data Release Frequency: Varies
SLIC REG 5: Spills, Leaks, Investigation & Cleanup The SLIC (Spills, Leaks, Investigations and Clea from spills, leaks, and similar discharges.	Cost Recovery Listing anup) program is designed to protect and restore water quality
Date of Government Version: 04/01/2005 Date Data Arrived at EDR: 04/05/2005 Date Made Active in Reports: 04/21/2005 Number of Days to Update: 16	Source: Regional Water Quality Control Board Central Valley Region (5) Telephone: 916-464-3291 Last EDR Contact: 09/12/2011 Next Scheduled EDR Contact: 12/26/2011 Data Release Frequency: Semi-Annually
SLIC REG 6V: Spills, Leaks, Investigation & Cleanup The SLIC (Spills, Leaks, Investigations and Clea from spills, leaks, and similar discharges.	p Cost Recovery Listing anup) program is designed to protect and restore water quality
Date of Government Version: 05/24/2005 Date Data Arrived at EDR: 05/25/2005 Date Made Active in Reports: 06/16/2005 Number of Days to Update: 22	Source: Regional Water Quality Control Board, Victorville Branch Telephone: 619-241-6583 Last EDR Contact: 08/15/2011 Next Scheduled EDR Contact: 11/28/2011 Data Release Frequency: Semi-Annually
SLIC REG 6L: SLIC Sites The SLIC (Spills, Leaks, Investigations and Clea from spills, leaks, and similar discharges.	anup) program is designed to protect and restore water quality
Date of Government Version: 09/07/2004 Date Data Arrived at EDR: 09/07/2004 Date Made Active in Reports: 10/12/2004 Number of Days to Update: 35	Source: California Regional Water Quality Control Board, Lahontan Region Telephone: 530-542-5574 Last EDR Contact: 08/15/2011 Next Scheduled EDR Contact: 11/28/2011 Data Release Frequency: No Update Planned
SLIC REG 7: SLIC List The SLIC (Spills, Leaks, Investigations and Clea from spills, leaks, and similar discharges.	anup) program is designed to protect and restore water quality
Date of Government Version: 11/24/2004 Date Data Arrived at EDR: 11/29/2004 Date Made Active in Reports: 01/04/2005 Number of Days to Update: 36	Source: California Regional Quality Control Board, Colorado River Basin Region Telephone: 760-346-7491 Last EDR Contact: 08/01/2011 Next Scheduled EDR Contact: 11/14/2011 Data Release Frequency: No Update Planned
SLIC REG 8: Spills, Leaks, Investigation & Cleanup The SLIC (Spills, Leaks, Investigations and Clea from spills, leaks, and similar discharges.	Cost Recovery Listing anup) program is designed to protect and restore water quality
Date of Government Version: 04/03/2008 Date Data Arrived at EDR: 04/03/2008 Date Made Active in Reports: 04/14/2008 Number of Days to Update: 11	Source: California Region Water Quality Control Board Santa Ana Region (8) Telephone: 951-782-3298 Last EDR Contact: 09/12/2011 Next Scheduled EDR Contact: 12/26/2011 Data Release Frequency: Semi-Annually

SLIC REG 9: Spills, Leaks, Investigation & Cleanu The SLIC (Spills, Leaks, Investigations and C from spills, leaks, and similar discharges.	p Cost Recovery Listing leanup) program is designed to protect and restore water quality
Date of Government Version: 09/10/2007 Date Data Arrived at EDR: 09/11/2007 Date Made Active in Reports: 09/28/2007 Number of Days to Update: 17	Source: California Regional Water Quality Control Board San Diego Region (9) Telephone: 858-467-2980 Last EDR Contact: 08/08/2011 Next Scheduled EDR Contact: 11/21/2011 Data Release Frequency: Annually
INDIAN LUST R10: Leaking Underground Storage LUSTs on Indian land in Alaska, Idaho, Orego	
Date of Government Version: 02/05/2013 Date Data Arrived at EDR: 02/06/2013 Date Made Active in Reports: 04/12/2013 Number of Days to Update: 65	Source: EPA Region 10 Telephone: 206-553-2857 Last EDR Contact: 04/29/2013 Next Scheduled EDR Contact: 08/12/2013 Data Release Frequency: Quarterly
INDIAN LUST R1: Leaking Underground Storage T A listing of leaking underground storage tank	
Date of Government Version: 09/28/2012 Date Data Arrived at EDR: 11/01/2012 Date Made Active in Reports: 04/12/2013 Number of Days to Update: 162	Source: EPA Region 1 Telephone: 617-918-1313 Last EDR Contact: 05/01/2013 Next Scheduled EDR Contact: 08/12/2013 Data Release Frequency: Varies
INDIAN LUST R8: Leaking Underground Storage T LUSTs on Indian land in Colorado, Montana, I	Fanks on Indian Land North Dakota, South Dakota, Utah and Wyoming.
Date of Government Version: 08/27/2012 Date Data Arrived at EDR: 08/28/2012 Date Made Active in Reports: 10/16/2012 Number of Days to Update: 49	Source: EPA Region 8 Telephone: 303-312-6271 Last EDR Contact: 04/29/2013 Next Scheduled EDR Contact: 08/12/2013 Data Release Frequency: Quarterly
INDIAN LUST R6: Leaking Underground Storage T LUSTs on Indian land in New Mexico and Okl	
Date of Government Version: 09/12/2011 Date Data Arrived at EDR: 09/13/2011 Date Made Active in Reports: 11/11/2011 Number of Days to Update: 59	Source: EPA Region 6 Telephone: 214-665-6597 Last EDR Contact: 04/29/2013 Next Scheduled EDR Contact: 08/12/2013 Data Release Frequency: Varies
INDIAN LUST R4: Leaking Underground Storage T LUSTs on Indian land in Florida, Mississippi a	
Date of Government Version: 02/06/2013 Date Data Arrived at EDR: 02/08/2013 Date Made Active in Reports: 04/12/2013 Number of Days to Update: 63	Source: EPA Region 4 Telephone: 404-562-8677 Last EDR Contact: 04/29/2013 Next Scheduled EDR Contact: 08/12/2013 Data Release Frequency: Semi-Annually
INDIAN LUST R7: Leaking Underground Storage T LUSTs on Indian land in Iowa, Kansas, and N	
Date of Government Version: 12/31/2012 Date Data Arrived at EDR: 02/28/2013 Date Made Active in Reports: 04/12/2013 Number of Days to Update: 43	Source: EPA Region 7 Telephone: 913-551-7003 Last EDR Contact: 04/29/2013 Next Scheduled EDR Contact: 08/12/2013 Data Release Frequency: Varies

	Leaking Underground Storage Ta Jian land in Arizona, California, N	
Date Data Ar Date Made A	rnment Version: 03/01/2013 rived at EDR: 03/01/2013 ctive in Reports: 04/12/2013 ays to Update: 42	Source: Environmental Protection Agency Telephone: 415-972-3372 Last EDR Contact: 04/29/2013 Next Scheduled EDR Contact: 08/12/2013 Data Release Frequency: Quarterly
State and tribal re	gistered storage tank lists	
UST: Active UST F Active UST fa	⁻ acilities acilities gathered from the local re	gulatory agencies
Date Data Ar Date Made A	rnment Version: 06/17/2013 rived at EDR: 06/17/2013 ctive in Reports: 06/27/2013 ays to Update: 10	Source: SWRCB Telephone: 916-341-5851 Last EDR Contact: 06/17/2013 Next Scheduled EDR Contact: 09/30/2013 Data Release Frequency: Semi-Annually
•	d Petroleum Storage Tank Faciliti boveground Storage Tanks.	les
Date Data Ar Date Made A	rnment Version: 08/01/2009 rived at EDR: 09/10/2009 ctive in Reports: 10/01/2009 ays to Update: 21	Source: State Water Resources Control Board Telephone: 916-327-5092 Last EDR Contact: 04/08/2013 Next Scheduled EDR Contact: 07/22/2013 Data Release Frequency: Quarterly
The Indian U	• • • • •	Indian Land database provides information about underground storage tanks on Indian n, Washington, and Tribal Nations).
Date Data Ar Date Made A	rnment Version: 02/05/2013 rived at EDR: 02/06/2013 ctive in Reports: 04/12/2013 ays to Update: 65	Source: EPA Region 10 Telephone: 206-553-2857 Last EDR Contact: 04/29/2013 Next Scheduled EDR Contact: 08/12/2013 Data Release Frequency: Quarterly
The Indian U		ndian Land database provides information about underground storage tanks on Indian waii, Nevada, the Pacific Islands, and Tribal Nations).
Date Data Ar Date Made A	rnment Version: 02/21/2013 rived at EDR: 02/26/2013 ctive in Reports: 04/12/2013 ays to Update: 45	Source: EPA Region 9 Telephone: 415-972-3368 Last EDR Contact: 04/29/2013 Next Scheduled EDR Contact: 08/12/2013 Data Release Frequency: Quarterly

### INDIAN UST R8: Underground Storage Tanks on Indian Land

The Indian Underground Storage Tank (UST) database provides information about underground storage tanks on Indian land in EPA Region 8 (Colorado, Montana, North Dakota, South Dakota, Utah, Wyoming and 27 Tribal Nations).

Date of Government Version: 08/27/2012 Date Data Arrived at EDR: 08/28/2012 Date Made Active in Reports: 10/16/2012	Source: EPA Region 8 Telephone: 303-312-6137 Last EDR Contact: 04/29/2013
Number of Days to Update: 49	Next Scheduled EDR Contact: 08/12/2013
	Data Release Frequency: Quarterly

### INDIAN UST R7: Underground Storage Tanks on Indian Land

The Indian Underground Storage Tank (UST) database provides information about underground storage tanks on Indian land in EPA Region 7 (Iowa, Kansas, Missouri, Nebraska, and 9 Tribal Nations).

Date of Government Version: 12/31/2012	Source: EPA Region 7
Date Data Arrived at EDR: 02/28/2013	Telephone: 913-551-7003
Date Made Active in Reports: 04/12/2013	Last EDR Contact: 04/29/2013
Number of Days to Update: 43	Next Scheduled EDR Contact: 08/12/2013
	Data Release Frequency: Varies

INDIAN UST R6: Underground Storage Tanks on Indian Land

The Indian Underground Storage Tank (UST) database provides information about underground storage tanks on Indian land in EPA Region 6 (Louisiana, Arkansas, Oklahoma, New Mexico, Texas and 65 Tribes).

Date of Government Version: 05/10/2011	Source: EPA Region 6
Date Data Arrived at EDR: 05/11/2011	Telephone: 214-665-7591
Date Made Active in Reports: 06/14/2011	Last EDR Contact: 04/29/2013
Number of Days to Update: 34	Next Scheduled EDR Contact: 08/12/2013
	Data Release Frequency: Semi-Annually

#### INDIAN UST R5: Underground Storage Tanks on Indian Land

The Indian Underground Storage Tank (UST) database provides information about underground storage tanks on Indian land in EPA Region 5 (Michigan, Minnesota and Wisconsin and Tribal Nations).

Date of Government Version: 08/02/2012 Date Data Arrived at EDR: 08/03/2012 Date Made Active in Reports: 11/05/2012 Number of Days to Update: 94 Source: EPA Region 5 Telephone: 312-886-6136 Last EDR Contact: 04/29/2013 Next Scheduled EDR Contact: 08/12/2013 Data Release Frequency: Varies

#### INDIAN UST R4: Underground Storage Tanks on Indian Land

The Indian Underground Storage Tank (UST) database provides information about underground storage tanks on Indian land in EPA Region 4 (Alabama, Florida, Georgia, Kentucky, Mississippi, North Carolina, South Carolina, Tennessee and Tribal Nations)

Date of Government Version: 02/06/2013 Date Data Arrived at EDR: 02/08/2013 Date Made Active in Reports: 04/12/2013 Number of Days to Update: 63 Source: EPA Region 4 Telephone: 404-562-9424 Last EDR Contact: 04/29/2013 Next Scheduled EDR Contact: 08/12/2013 Data Release Frequency: Semi-Annually

#### INDIAN UST R1: Underground Storage Tanks on Indian Land

The Indian Underground Storage Tank (UST) database provides information about underground storage tanks on Indian land in EPA Region 1 (Connecticut, Maine, Massachusetts, New Hampshire, Rhode Island, Vermont and ten Tribal Nations).

Date of Government Version: 09/28/2012 Date Data Arrived at EDR: 11/07/2012 Date Made Active in Reports: 04/12/2013 Number of Days to Update: 156 Source: EPA, Region 1 Telephone: 617-918-1313 Last EDR Contact: 04/29/2013 Next Scheduled EDR Contact: 08/12/2013 Data Release Frequency: Varies

3

#### FEMA UST: Underground Storage Tank Listing

A listing of all FEMA owned underground storage tanks.

Date of Government Version: 01/01/2010	Source: FEMA
Date Data Arrived at EDR: 02/16/2010	Telephone: 202-646-5797
Date Made Active in Reports: 04/12/2010	Last EDR Contact: 04/18/2013
Number of Days to Update: 55	Next Scheduled EDR Contact: 07/29/2013
	Data Release Frequency: Varies

#### State and tribal voluntary cleanup sites

INDIAN VCP R7: Voluntary Cleanup Priority Lisitn A listing of voluntary cleanup priority sites loc	•
Date of Government Version: 03/20/2008	Source: EPA, Region 7
Date Data Arrived at EDR: 04/22/2008	Telephone: 913-551-7365
Date Made Active in Reports: 05/19/2008	Last EDR Contact: 04/20/2009
Number of Days to Update: 27	Next Scheduled EDR Contact: 07/20/2009
	Data Release Frequency: Varies

VCP: Voluntary Cleanup Program Properties

Contains low threat level properties with either confirmed or unconfirmed releases and the project proponents have request that DTSC oversee investigation and/or cleanup activities and have agreed to provide coverage for DTSC's costs.

Date of Government Version: 05/06/2013 Date Data Arrived at EDR: 05/07/2013 Date Made Active in Reports: 06/25/2013 Number of Days to Update: 49 Source: Department of Toxic Substances Control Telephone: 916-323-3400 Last EDR Contact: 05/07/2013 Next Scheduled EDR Contact: 08/19/2013 Data Release Frequency: Quarterly

INDIAN VCP R1: Voluntary Cleanup Priority Listing

A listing of voluntary cleanup priority sites located on Indian Land located in Region 1.

Date of Government Version: 09/28/2012	Source: EPA, Region 1
Date Data Arrived at EDR: 10/02/2012	Telephone: 617-918-1102
Date Made Active in Reports: 10/16/2012	Last EDR Contact: 04/05/2013
Number of Days to Update: 14	Next Scheduled EDR Contact: 07/15/2013
	Data Release Frequency: Varies

#### ADDITIONAL ENVIRONMENTAL RECORDS

#### Local Brownfield lists

US BROWNFIELDS: A Listing of Brownfields Sites

Brownfields are real property, the expansion, redevelopment, or reuse of which may be complicated by the presence or potential presence of a hazardous substance, pollutant, or contaminant. Cleaning up and reinvesting in these properties takes development pressures off of undeveloped, open land, and both improves and protects the environment. Assessment, Cleanup and Redevelopment Exchange System (ACRES) stores information reported by EPA Brownfields grant recipients on brownfields properties assessed or cleaned up with grant funding as well as information on Targeted Brownfields Assessments performed by EPA Regions. A listing of ACRES Brownfield sites is obtained from Cleanups in My Community. Cleanups in My Community provides information on Brownfields properties for which information is reported back to EPA, as well as areas served by Brownfields grant programs.

Date of Government Version: 12/10/2012 Date Data Arrived at EDR: 12/11/2012 Date Made Active in Reports: 12/20/2012 Number of Days to Update: 9 Source: Environmental Protection Agency Telephone: 202-566-2777 Last EDR Contact: 06/25/2013 Next Scheduled EDR Contact: 10/07/2013 Data Release Frequency: Semi-Annually

#### Local Lists of Landfill / Solid Waste Disposal Sites

ODI: Open Dump Inventory An open dump is defined as a disposal facility that does not comply with one or more of the Part 257 or Part 258 Subtitle D Criteria.

Date of Government Version: 06/30/1985Source: Environmental Protection AgencyDate Data Arrived at EDR: 08/09/2004Telephone: 800-424-9346Date Made Active in Reports: 09/17/2004Last EDR Contact: 06/09/2004Number of Days to Update: 39Next Scheduled EDR Contact: N/A

Data Release Frequency: No Update Planned

#### DEBRIS REGION 9: Torres Martinez Reservation Illegal Dump Site Locations

A listing of illegal dump sites location on the Torres Martinez Indian Reservation located in eastern Riverside County and northern Imperial County, California.

Date of Government Version: 01/12/2009 Date Data Arrived at EDR: 05/07/2009 Date Made Active in Reports: 09/21/2009 Number of Days to Update: 137 Source: EPA, Region 9 Telephone: 415-947-4219 Last EDR Contact: 04/29/2013 Next Scheduled EDR Contact: 08/12/2013 Data Release Frequency: No Update Planned

#### WMUDS/SWAT: Waste Management Unit Database

Waste Management Unit Database System. WMUDS is used by the State Water Resources Control Board staff and the Regional Water Quality Control Boards for program tracking and inventory of waste management units. WMUDS is composed of the following databases: Facility Information, Scheduled Inspections Information, Waste Management Unit Information, SWAT Program Information, SWAT Report Summary Information, SWAT Report Summary Data, Chapter 15 (formerly Subchapter 15) Information, Chapter 15 Monitoring Parameters, TPCA Program Information, RCRA Program Information, Closure Information, and Interested Parties Information.

Date of Government Version: 04/01/2000 Date Data Arrived at EDR: 04/10/2000 Date Made Active in Reports: 05/10/2000 Number of Days to Update: 30	Source: State Water Resources Control Board Telephone: 916-227-4448 Last EDR Contact: 05/10/2013 Next Scheduled EDR Contact: 08/26/2013 Data Release Frequency: No Update Planned
SWRCY: Recycler Database A listing of recycling facilities in California.	
Date of Government Version: 03/18/2013 Date Data Arrived at EDR: 03/19/2013 Date Made Active in Reports: 03/27/2013 Number of Days to Update: 8	Source: Department of Conservation Telephone: 916-323-3836 Last EDR Contact: 06/17/2013 Next Scheduled EDR Contact: 09/30/2013 Data Release Frequency: Quarterly
HAULERS: Registered Waste Tire Haulers Listing A listing of registered waste tire haulers.	
Date of Government Version: 04/26/2013 Date Data Arrived at EDR: 04/26/2013 Date Made Active in Reports: 05/16/2013 Number of Days to Update: 20	Source: Integrated Waste Management Board Telephone: 916-341-6422 Last EDR Contact: 06/25/2013 Next Scheduled EDR Contact: 09/02/2013 Data Release Frequency: Varies
INDIAN ODI: Report on the Status of Open Dumps Location of open dumps on Indian land.	on Indian Lands
Date of Government Version: 12/31/1998 Date Data Arrived at EDR: 12/03/2007 Date Made Active in Reports: 01/24/2008 Number of Days to Update: 52	Source: Environmental Protection Agency Telephone: 703-308-8245 Last EDR Contact: 05/03/2013 Next Scheduled EDR Contact: 08/19/2013 Data Release Frequency: Varies

#### Local Lists of Hazardous waste / Contaminated Sites

#### US CDL: Clandestine Drug Labs

A listing of clandestine drug lab locations. The U.S. Department of Justice ("the Department") provides this web site as a public service. It contains addresses of some locations where law enforcement agencies reported they found chemicals or other items that indicated the presence of either clandestine drug laboratories or dumpsites. In most cases, the source of the entries is not the Department, and the Department has not verified the entry and does not guarantee its accuracy. Members of the public must verify the accuracy of all entries by, for example, contacting local law enforcement and local health departments.

Date of Government Version: 03/04/2013 Date Data Arrived at EDR: 03/12/2013 Date Made Active in Reports: 05/10/2013 Number of Days to Update: 59 Source: Drug Enforcement Administration Telephone: 202-307-1000 Last EDR Contact: 06/03/2013 Next Scheduled EDR Contact: 09/16/2013 Data Release Frequency: Quarterly

HIST CAL-SITES: Calsites Database

The Calsites database contains potential or confirmed hazardous substance release properties. In 1996, California EPA reevaluated and significantly reduced the number of sites in the Calsites database. No longer updated by the state agency. It has been replaced by ENVIROSTOR.

Date of Government Version: 08/08/2005 Date Data Arrived at EDR: 08/03/2006 Date Made Active in Reports: 08/24/2006 Number of Days to Update: 21 Source: Department of Toxic Substance Control Telephone: 916-323-3400 Last EDR Contact: 02/23/2009 Next Scheduled EDR Contact: 05/25/2009 Data Release Frequency: No Update Planned

### SCH: School Property Evaluation Program

This category contains proposed and existing school sites that are being evaluated by DTSC for possible hazardous materials contamination. In some cases, these properties may be listed in the CalSites category depending on the level of threat to public health and safety or the environment they pose.

Date of Government Version: 05/06/2013	Source: Department of Toxic Substances Control
Date Data Arrived at EDR: 05/07/2013	Telephone: 916-323-3400
Date Made Active in Reports: 06/25/2013	Last EDR Contact: 05/07/2013
Number of Days to Update: 49	Next Scheduled EDR Contact: 08/19/2013
	Data Release Frequency: Quarterly

#### TOXIC PITS: Toxic Pits Cleanup Act Sites

Toxic PITS Cleanup Act Sites. TOXIC PITS identifies sites suspected of containing hazardous substances where cleanup has not yet been completed.

Date of Government Version: 07/01/1995 Date Data Arrived at EDR: 08/30/1995 Date Made Active in Reports: 09/26/1995 Number of Days to Update: 27

Source: State Water Resources Control Board Telephone: 916-227-4364 Last EDR Contact: 01/26/2009 Next Scheduled EDR Contact: 04/27/2009 Data Release Frequency: No Update Planned

## CDL: Clandestine Drug Labs

A listing of drug lab locations. Listing of a location in this database does not indicate that any illegal drug lab materials were or were not present there, and does not constitute a determination that the location either requires or does not require additional cleanup work.

Date of Government Version: 12/31/2012	Source: Department of Toxic Substances Control
Date Data Arrived at EDR: 04/03/2013	Telephone: 916-255-6504
Date Made Active in Reports: 05/14/2013	Last EDR Contact: 06/25/2013
Number of Days to Update: 41	Next Scheduled EDR Contact: 10/14/2013
	Data Release Frequency: Varies

## US HIST CDL: National Clandestine Laboratory Register

A listing of clandestine drug lab locations. The U.S. Department of Justice ("the Department") provides this web site as a public service. It contains addresses of some locations where law enforcement agencies reported they found chemicals or other items that indicated the presence of either clandestine drug laboratories or dumpsites. In most cases, the source of the entries is not the Department, and the Department has not verified the entry and does not guarantee its accuracy. Members of the public must verify the accuracy of all entries by, for example, contacting local law enforcement and local health departments.

Date of Government Version: 09/01/2007 Date Data Arrived at EDR: 11/19/2008 Date Made Active in Reports: 03/30/2009 Number of Days to Update: 131 Source: Drug Enforcement Administration Telephone: 202-307-1000 Last EDR Contact: 03/23/2009 Next Scheduled EDR Contact: 06/22/2009 Data Release Frequency: No Update Planned

## Local Lists of Registered Storage Tanks

## CA FID UST: Facility Inventory Database

The Facility Inventory Database (FID) contains a historical listing of active and inactive underground storage tank locations from the State Water Resource Control Board. Refer to local/county source for current data.

		Control Doard. Heler to local county Source for current data.
	Date of Government Version: 10/31/1994 Date Data Arrived at EDR: 09/05/1995 Date Made Active in Reports: 09/29/1995 Number of Days to Update: 24	Source: California Environmental Protection Agency Telephone: 916-341-5851 Last EDR Contact: 12/28/1998 Next Scheduled EDR Contact: N/A Data Release Frequency: No Update Planned
UST MENDOCINO: Mendocino County UST Database A listing of underground storage tank locations in Mendocino County.		
	Date of Government Version: 09/23/2009 Date Data Arrived at EDR: 09/23/2009 Date Made Active in Reports: 10/01/2009 Number of Days to Update: 8	Source: Department of Public Health Telephone: 707-463-4466 Last EDR Contact: 06/03/2013 Next Scheduled EDR Contact: 09/16/2013 Data Release Frequency: Annually
HIST UST: Hazardous Substance Storage Container Database The Hazardous Substance Storage Container Database is a historical listing of UST sites. Refer to local/county source for current data.		
	Date of Government Version: 10/15/1990 Date Data Arrived at EDR: 01/25/1991 Date Made Active in Reports: 02/12/1991 Number of Days to Update: 18	Source: State Water Resources Control Board Telephone: 916-341-5851 Last EDR Contact: 07/26/2001 Next Scheduled EDR Contact: N/A Data Release Frequency: No Update Planned
SWEEPS UST: SWEEPS UST Listing Statewide Environmental Evaluation and Planning System. This underground storage tank listing was updated and maintained by a company contacted by the SWRCB in the early 1990's. The listing is no longer updated or maintained. The local agency is the contact for more information on a site on the SWEEPS list.		
	Date of Government Version: 06/01/1994 Date Data Arrived at EDR: 07/07/2005 Date Made Active in Reports: 08/11/2005 Number of Days to Update: 35	Source: State Water Resources Control Board Telephone: N/A Last EDR Contact: 06/03/2005 Next Scheduled EDR Contact: N/A Data Release Frequency: No Update Planned
Loc	al Land Records	
LIEM		t by operation of law at any site or property at which EPA has spent investigate and address releases and threatened releases of contamination. ty of these sites and properties.
	Date of Government Version: 02/06/2013 Date Data Arrived at EDR: 04/25/2013 Date Made Active in Reports: 05/10/2013 Number of Days to Update: 15	Source: Environmental Protection Agency Telephone: 202-564-6023 Last EDR Contact: 04/29/2013 Next Scheduled EDR Contact: 08/12/2013 Data Release Frequency: Varies
LIEN	IS: Environmental Liens Listing	

## A listing of property locations with environmental liens for California where DTSC is a lien holder.

Date of Government Version: 03/15/2013 Date Data Arrived at EDR: 03/15/2013	Source: Department of Toxic Substances Control Telephone: 916-323-3400
Date Made Active in Reports: 03/27/2013	Last EDR Contact: 06/10/2013
Number of Days to Update: 12	Next Scheduled EDR Contact: 09/23/2013
	Data Release Frequency: Varies

#### DEED: Deed Restriction Listing

Site Mitigation and Brownfields Reuse Program Facility Sites with Deed Restrictions & Hazardous Waste Management Program Facility Sites with Deed / Land Use Restriction. The DTSC Site Mitigation and Brownfields Reuse Program (SMBRP) list includes sites cleaned up under the program's oversight and generally does not include current or former hazardous waste facilities that required a hazardous waste facility permit. The list represents deed restrictions that are active. Some sites have multiple deed restrictions. The DTSC Hazardous Waste Management Program (HWMP) has developed a list of current or former hazardous waste facilities that have a recorded land use restriction at the local county recorder's office. The land use restrictions on this list were required by the DTSC HWMP as a result of the presence of hazardous substances that remain on site after the facility (or part of the facility) has been closed or cleaned up. The types of land use restriction include deed notice, deed restriction, or a land use restriction that binds current and future owners.

Date of Government Version: 03/11/2013 Date Data Arrived at EDR: 03/12/2013 Date Made Active in Reports: 03/25/2013 Number of Days to Update: 13 Source: Department of Toxic Substances Control Telephone: 916-323-3400 Last EDR Contact: 06/11/2013 Next Scheduled EDR Contact: 09/23/2013 Data Release Frequency: Semi-Annually

## **Records of Emergency Release Reports**

HMIRS: Hazardous Materials Information Reporting System

Hazardous Materials Incident Report System. HMIRS contains hazardous material spill incidents reported to DOT.

Date of Government Version: 12/31/2012	Source: U.S. Department of Transportation
Date Data Arrived at EDR: 01/03/2013	Telephone: 202-366-4555
Date Made Active in Reports: 02/27/2013	Last EDR Contact: 04/02/2013
Number of Days to Update: 55	Next Scheduled EDR Contact: 07/15/2013
	Data Release Frequency: Annually

CHMIRS: California Hazardous Material Incident Report System

California Hazardous Material Incident Reporting System. CHMIRS contains information on reported hazardous material incidents (accidental releases or spills).

Date of Government Version: 03/12/2013	Source: Office of Emergency Services
Date Data Arrived at EDR: 05/01/2013	Telephone: 916-845-8400
Date Made Active in Reports: 06/25/2013	Last EDR Contact: 05/01/2013
Number of Days to Update: 55	Next Scheduled EDR Contact: 08/12/2013
	Data Release Frequency: Varies

#### LDS: Land Disposal Sites Listing

The Land Disposal program regulates of waste discharge to land for treatment, storage and disposal in waste management units.

Date of Government Version: 06/17/2013	Source: State Water Qualilty Control Board
Date Data Arrived at EDR: 06/17/2013	Telephone: 866-480-1028
Date Made Active in Reports: 06/27/2013	Last EDR Contact: 06/17/2013
Number of Days to Update: 10	Next Scheduled EDR Contact: 09/30/2013
	Data Release Frequency: Quarterly

## MCS: Military Cleanup Sites Listing

The State Water Resources Control Board and nine Regional Water Quality Control Boards partner with the Department of Defense (DoD) through the Defense and State Memorandum of Agreement (DSMOA) to oversee the investigation and remediation of water quality issues at military facilities.

Date of Government Version: 06/17/2013	Source: State Water Resources Control Board
Date Data Arrived at EDR: 06/17/2013	Telephone: 866-480-1028
Date Made Active in Reports: 06/27/2013	Last EDR Contact: 06/17/2013
Number of Days to Update: 10	Next Scheduled EDR Contact: 09/30/2013
	Data Release Frequency: Quarterly

#### SPILLS 90: SPILLS90 data from FirstSearch

Spills 90 includes those spill and release records available exclusively from FirstSearch databases. Typically, they may include chemical, oil and/or hazardous substance spills recorded after 1990. Duplicate records that are already included in EDR incident and release records are not included in Spills 90.

Date of Government Version: 06/06/2012Source: FirstSearchDate Data Arrived at EDR: 01/03/2013Telephone: N/ADate Made Active in Reports: 02/22/2013Last EDR Contact: 01/03/2013Number of Days to Update: 50Next Scheduled EDR Contact: N/AData Release Frequency: No Update Planned

#### Other Ascertainable Records

#### RCRA NonGen / NLR: RCRA - Non Generators

RCRAInfo is EPA's comprehensive information system, providing access to data supporting the Resource Conservation and Recovery Act (RCRA) of 1976 and the Hazardous and Solid Waste Amendments (HSWA) of 1984. The database includes selective information on sites which generate, transport, store, treat and/or dispose of hazardous waste as defined by the Resource Conservation and Recovery Act (RCRA). Non-Generators do not presently generate hazardous waste.

Date of Government Version: 02/12/2013 Date Data Arrived at EDR: 02/15/2013 Date Made Active in Reports: 02/27/2013 Number of Days to Update: 12 Source: Environmental Protection Agency Telephone: (415) 495-8895 Last EDR Contact: 05/02/2013 Next Scheduled EDR Contact: 07/15/2013 Data Release Frequency: Varies

### DOT OPS: Incident and Accident Data

Department of Transporation, Office of Pipeline Safety Incident and Accident data.

Date of Government Version: 07/31/2012	Source: Department of Transporation, Office of Pipeline Safety
Date Data Arrived at EDR: 08/07/2012	Telephone: 202-366-4595
Date Made Active in Reports: 09/18/2012	Last EDR Contact: 05/07/2013
Number of Days to Update: 42	Next Scheduled EDR Contact: 08/19/2013
	Data Release Frequency: Varies

#### DOD: Department of Defense Sites

This data set consists of federally owned or administered lands, administered by the Department of Defense, that have any area equal to or greater than 640 acres of the United States, Puerto Rico, and the U.S. Virgin Islands.

Date of Government Version: 12/31/2005 Date Data Arrived at EDR: 11/10/2006 Date Made Active in Reports: 01/11/2007 Number of Days to Update: 62 Source: USGS Telephone: 888-275-8747 Last EDR Contact: 04/19/2013 Next Scheduled EDR Contact: 07/29/2013 Data Release Frequency: Semi-Annually

#### FUDS: Formerly Used Defense Sites

The listing includes locations of Formerly Used Defense Sites properties where the US Army Corps of Engineers is actively working or will take necessary cleanup actions.

Date of Government Version: 12/31/2011
Date Data Arrived at EDR: 02/26/2013
Date Made Active in Reports: 03/13/2013
Number of Days to Update: 15

Source: U.S. Army Corps of Engineers Telephone: 202-528-4285 Last EDR Contact: 06/10/2013 Next Scheduled EDR Contact: 09/23/2013 Data Release Frequency: Varies

#### CONSENT: Superfund (CERCLA) Consent Decrees

Major legal settlements that establish responsibility and standards for cleanup at NPL (Superfund) sites. Released periodically by United States District Courts after settlement by parties to litigation matters.

Date of Government Version: 12/31/2011 Date Data Arrived at EDR: 01/15/2013 Date Made Active in Reports: 03/13/2013 Number of Days to Update: 57	Source: Department of Justice, Consent Decree Library Telephone: Varies Last EDR Contact: 06/25/2013 Next Scheduled EDR Contact: 10/14/2013 Data Release Frequency: Varies
ROD: Records Of Decision Record of Decision. ROD documents mandate and health information to aid in the cleanup.	e a permanent remedy at an NPL (Superfund) site containing technical
Date of Government Version: 12/18/2012 Date Data Arrived at EDR: 03/13/2013 Date Made Active in Reports: 04/12/2013 Number of Days to Update: 30	Source: EPA Telephone: 703-416-0223 Last EDR Contact: 06/11/2013 Next Scheduled EDR Contact: 09/23/2013 Data Release Frequency: Annually
shut down, large piles of the sand-like material the ore. Levels of human exposure to radioact	for federal government use in national defense programs. When the mills I (mill tailings) remain after uranium has been extracted from tive materials from the piles are low; however, in some cases tailings e potential health hazards of the tailings were recognized.
Date of Government Version: 09/14/2010 Date Data Arrived at EDR: 10/07/2011 Date Made Active in Reports: 03/01/2012 Number of Days to Update: 146	Source: Department of Energy Telephone: 505-845-0011 Last EDR Contact: 05/28/2013 Next Scheduled EDR Contact: 09/09/2013 Data Release Frequency: Varies
US MINES: Mines Master Index File Contains all mine identification numbers issued violation information.	d for mines active or opened since 1971. The data also includes
Date of Government Version: 02/05/2013 Date Data Arrived at EDR: 04/18/2013 Date Made Active in Reports: 05/10/2013 Number of Days to Update: 22	Source: Department of Labor, Mine Safety and Health Administration Telephone: 303-231-5959 Last EDR Contact: 06/04/2013 Next Scheduled EDR Contact: 09/16/2013 Data Release Frequency: Semi-Annually
TRIS: Toxic Chemical Release Inventory System Toxic Release Inventory System. TRIS identifie land in reportable quantities under SARA Title	es facilities which release toxic chemicals to the air, water and III Section 313.
Date of Government Version: 12/31/2009 Date Data Arrived at EDR: 09/01/2011 Date Made Active in Reports: 01/10/2012 Number of Days to Update: 131	Source: EPA Telephone: 202-566-0250 Last EDR Contact: 05/29/2013 Next Scheduled EDR Contact: 09/09/2013 Data Release Frequency: Annually
	s manufacturers and importers of chemical substances included on the

TSCA Chemical Substance Inventory list. It includes data on the production volume of these substances by plant site.

Date of Government Version: 12/31/2006	Source: EPA
Date Data Arrived at EDR: 09/29/2010	Telephone: 202-260-5521
Date Made Active in Reports: 12/02/2010	Last EDR Contact: 06/25/2013
Number of Days to Update: 64	Next Scheduled EDR Contact: 10/07/2013 Data Release Frequency: Every 4 Years

FTTS: FIFRA/ TSCA Tracking System - FIFRA (Federal Insecticide, Fungicide, & Rodenticide Act)/TSCA (Toxic Substances Control Act) FTTS tracks administrative cases and pesticide enforcement actions and compliance activities related to FIFRA, TSCA and EPCRA (Emergency Planning and Community Right-to-Know Act). To maintain currency, EDR contacts the Agency on a quarterly basis.

Date of Government Version: 04/09/2009	Source: EPA/Office of Prevention, Pesticides and Toxic Substances
Date Data Arrived at EDR: 04/16/2009	Telephone: 202-566-1667
Date Made Active in Reports: 05/11/2009	Last EDR Contact: 05/28/2013
Number of Days to Update: 25	Next Scheduled EDR Contact: 09/09/2013
	Data Release Frequency: Quarterly

FTTS INSP: FIFRA/ TSCA Tracking System - FIFRA (Federal Insecticide, Fungicide, & Rodenticide Act)/TSCA (Toxic Substances Control Act) A listing of FIFRA/TSCA Tracking System (FTTS) inspections and enforcements.

Date of Government Version: 04/09/2009	Source: EPA
Date Data Arrived at EDR: 04/16/2009	Telephone: 202-566-1667
Date Made Active in Reports: 05/11/2009	Last EDR Contact: 05/28/2013
Number of Days to Update: 25	Next Scheduled EDR Contact: 09/09/2013
	Data Release Frequency: Quarterly

### HIST FTTS: FIFRA/TSCA Tracking System Administrative Case Listing

A complete administrative case listing from the FIFRA/TSCA Tracking System (FTTS) for all ten EPA regions. The information was obtained from the National Compliance Database (NCDB). NCDB supports the implementation of FIFRA (Federal Insecticide, Fungicide, and Rodenticide Act) and TSCA (Toxic Substances Control Act). Some EPA regions are now closing out records. Because of that, and the fact that some EPA regions are not providing EPA Headquarters with updated records, it was decided to create a HIST FTTS database. It included records that may not be included in the newer FTTS database updates. This database is no longer updated.

Date of Government Version: 10/19/2006 Date Data Arrived at EDR: 03/01/2007 Date Made Active in Reports: 04/10/2007 Number of Days to Update: 40 Source: Environmental Protection Agency Telephone: 202-564-2501 Last EDR Contact: 12/17/2007 Next Scheduled EDR Contact: 03/17/2008 Data Release Frequency: No Update Planned

#### HIST FTTS INSP: FIFRA/TSCA Tracking System Inspection & Enforcement Case Listing

A complete inspection and enforcement case listing from the FIFRA/TSCA Tracking System (FTTS) for all ten EPA regions. The information was obtained from the National Compliance Database (NCDB). NCDB supports the implementation of FIFRA (Federal Insecticide, Fungicide, and Rodenticide Act) and TSCA (Toxic Substances Control Act). Some EPA regions are now closing out records. Because of that, and the fact that some EPA regions are not providing EPA Headquarters with updated records, it was decided to create a HIST FTTS database. It included records that may not be included in the newer FTTS database updates. This database is no longer updated.

Date of Government Version: 10/19/2006 Date Data Arrived at EDR: 03/01/2007 Date Made Active in Reports: 04/10/2007 Number of Days to Update: 40 Source: Environmental Protection Agency Telephone: 202-564-2501 Last EDR Contact: 12/17/2008 Next Scheduled EDR Contact: 03/17/2008 Data Release Frequency: No Update Planned

#### SSTS: Section 7 Tracking Systems

Section 7 of the Federal Insecticide, Fungicide and Rodenticide Act, as amended (92 Stat. 829) requires all registered pesticide-producing establishments to submit a report to the Environmental Protection Agency by March 1st each year. Each establishment must report the types and amounts of pesticides, active ingredients and devices being produced, and those having been produced and sold or distributed in the past year.

Date of Government Version: 12/31/2009 Date Data Arrived at EDR: 12/10/2010 Date Made Active in Reports: 02/25/2011 Number of Days to Update: 77 Source: EPA Telephone: 202-564-4203 Last EDR Contact: 04/29/2013 Next Scheduled EDR Contact: 08/12/2013 Data Release Frequency: Annually

#### ICIS: Integrated Compliance Information System

The Integrated Compliance Information System (ICIS) supports the information needs of the national enforcement and compliance program as well as the unique needs of the National Pollutant Discharge Elimination System (NPDES) program.

Date of Government Version: 07/20/2011	Source: Environmental Protection Agency
Date Data Arrived at EDR: 11/10/2011	Telephone: 202-564-5088
Date Made Active in Reports: 01/10/2012	Last EDR Contact: 04/15/2013
Number of Days to Update: 61	Next Scheduled EDR Contact: 07/29/2013
	Data Release Frequency: Quarterly

#### PADS: PCB Activity Database System

PCB Activity Database. PADS Identifies generators, transporters, commercial storers and/or brokers and disposers of PCB's who are required to notify the EPA of such activities.

Date of Government Version: 11/01/2012	Source: EPA
Date Data Arrived at EDR: 01/16/2013	Telephone: 202-566-0500
Date Made Active in Reports: 05/10/2013	Last EDR Contact: 04/19/2013
Number of Days to Update: 114	Next Scheduled EDR Contact: 07/29/2013
	Data Release Frequency: Annually

#### MLTS: Material Licensing Tracking System

MLTS is maintained by the Nuclear Regulatory Commission and contains a list of approximately 8,100 sites which possess or use radioactive materials and which are subject to NRC licensing requirements. To maintain currency, EDR contacts the Agency on a quarterly basis.

Date of Government Version: 06/21/2011	
Date Data Arrived at EDR: 07/15/2011	
Date Made Active in Reports: 09/13/2011	
Number of Days to Update: 60	

Source: Nuclear Regulatory Commission Telephone: 301-415-7169 Last EDR Contact: 06/10/2013 Next Scheduled EDR Contact: 09/23/2013 Data Release Frequency: Quarterly

#### RADINFO: Radiation Information Database

The Radiation Information Database (RADINFO) contains information about facilities that are regulated by U.S. Environmental Protection Agency (EPA) regulations for radiation and radioactivity.

Date of Government Version: 04/09/2013	Source: Environmental Protection Agency
Date Data Arrived at EDR: 04/11/2013	Telephone: 202-343-9775
Date Made Active in Reports: 05/10/2013	Last EDR Contact: 04/11/2013
Number of Days to Update: 29	Next Scheduled EDR Contact: 07/22/2013
	Data Release Frequency: Quarterly

### FINDS: Facility Index System/Facility Registry System

Facility Index System. FINDS contains both facility information and 'pointers' to other sources that contain more detail. EDR includes the following FINDS databases in this report: PCS (Permit Compliance System), AIRS (Aerometric Information Retrieval System), DOCKET (Enforcement Docket used to manage and track information on civil judicial enforcement cases for all environmental statutes), FURS (Federal Underground Injection Control), C-DOCKET (Criminal Docket System used to track criminal enforcement actions for all environmental statutes), FFIS (Federal Facilities Information System), STATE (State Environmental Laws and Statutes), and PADS (PCB Activity Data System).

Date of Government Version: 10/23/2011
Date Data Arrived at EDR: 12/13/2011
Date Made Active in Reports: 03/01/2012
Number of Days to Update: 79

Source: EPA Telephone: (415) 947-8000 Last EDR Contact: 06/13/2013 Next Scheduled EDR Contact: 09/23/2013 Data Release Frequency: Quarterly

## RAATS: RCRA Administrative Action Tracking System

RCRA Administration Action Tracking System. RAATS contains records based on enforcement actions issued under RCRA pertaining to major violators and includes administrative and civil actions brought by the EPA. For administration actions after September 30, 1995, data entry in the RAATS database was discontinued. EPA will retain a copy of the database for historical records. It was necessary to terminate RAATS because a decrease in agency resources made it impossible to continue to update the information contained in the database.

Date of Government Version: 04/17/1995 Date Data Arrived at EDR: 07/03/1995 Date Made Active in Reports: 08/07/1995 Number of Days to Update: 35 Source: EPA Telephone: 202-564-4104 Last EDR Contact: 06/02/2008 Next Scheduled EDR Contact: 09/01/2008 Data Release Frequency: No Update Planned

#### RMP: Risk Management Plans

When Congress passed the Clean Air Act Amendments of 1990, it required EPA to publish regulations and guidance for chemical accident prevention at facilities using extremely hazardous substances. The Risk Management Program Rule (RMP Rule) was written to implement Section 112(r) of these amendments. The rule, which built upon existing industry codes and standards, requires companies of all sizes that use certain flammable and toxic substances to develop a Risk Management Program, which includes a(n): Hazard assessment that details the potential effects of an accidental release, an accident history of the last five years, and an evaluation of worst-case and alternative accidental releases; Prevention program that includes safety precautions and maintenance, monitoring, and employee training measures; and Emergency response program that spells out emergency health care, employee training measures and procedures for informing the public and response agencies (e.g the fire department) should an accident occur.

Date of Government Version: 05/08/2012 Date Data Arrived at EDR: 05/25/2012 Date Made Active in Reports: 07/10/2012 Number of Days to Update: 46 Source: Environmental Protection Agency Telephone: 202-564-8600 Last EDR Contact: 04/29/2013 Next Scheduled EDR Contact: 08/12/2013 Data Release Frequency: Varies

### BRS: Biennial Reporting System

The Biennial Reporting System is a national system administered by the EPA that collects data on the generation and management of hazardous waste. BRS captures detailed data from two groups: Large Quantity Generators (LQG) and Treatment, Storage, and Disposal Facilities.

Date of Government Version: 12/31/2011 Date Data Arrived at EDR: 02/26/2013 Date Made Active in Reports: 04/19/2013 Number of Days to Update: 52 Source: EPA/NTIS Telephone: 800-424-9346 Last EDR Contact: 05/30/2013 Next Scheduled EDR Contact: 09/09/2013 Data Release Frequency: Biennially

#### CA BOND EXP. PLAN: Bond Expenditure Plan

Department of Health Services developed a site-specific expenditure plan as the basis for an appropriation of Hazardous Substance Cleanup Bond Act funds. It is not updated.

Date of Government Version: 01/01/1989 Date Data Arrived at EDR: 07/27/1994 Date Made Active in Reports: 08/02/1994 Number of Days to Update: 6 Source: Department of Health Services Telephone: 916-255-2118 Last EDR Contact: 05/31/1994 Next Scheduled EDR Contact: N/A Data Release Frequency: No Update Planned

#### NPDES: NPDES Permits Listing

A listing of NPDES permits, including stormwater.

Date of Government Version: 05/20/2013	Source: State Water Resources Control Board
Date Data Arrived at EDR: 05/21/2013	Telephone: 916-445-9379
Date Made Active in Reports: 06/12/2013	Last EDR Contact: 05/21/2013
Number of Days to Update: 22	Next Scheduled EDR Contact: 09/02/2013
	Data Release Frequency: Quarterly

## UIC: UIC Listing

A listing of underground control injection wells.

Date of Government Version: 03/05/2013 Date Data Arrived at EDR: 03/19/2013 Date Made Active in Reports: 03/27/2013 Number of Days to Update: 8 Source: Deaprtment of Conservation Telephone: 916-445-2408 Last EDR Contact: 06/21/2013 Next Scheduled EDR Contact: 12/31/2012 Data Release Frequency: Varies

CORTESE: "Cortese" Hazardous Waste & Substar The sites for the list are designated by the Sta Board (SWF/LS), and the Department of Toxic	ate Water Resource Control Board (LUST), the Integrated Waste
Date of Government Version: 04/01/2013 Date Data Arrived at EDR: 04/02/2013 Date Made Active in Reports: 05/14/2013 Number of Days to Update: 42	Source: CAL EPA/Office of Emergency Information Telephone: 916-323-3400 Last EDR Contact: 04/02/2013 Next Scheduled EDR Contact: 07/15/2013 Data Release Frequency: Quarterly
• •	Site List ate Water Resource Control Board [LUST], the Integrated Waste Board tances Control [CALSITES]. This listing is no longer updated by the
Date of Government Version: 04/01/2001 Date Data Arrived at EDR: 01/22/2009 Date Made Active in Reports: 04/08/2009 Number of Days to Update: 76	Source: Department of Toxic Substances Control Telephone: 916-323-3400 Last EDR Contact: 01/22/2009 Next Scheduled EDR Contact: N/A Data Release Frequency: No Update Planned
- · · ·	d to counties by the State Water Resources Control Board and the atabase is no longer updated by the reporting agency.
Date of Government Version: 10/21/1993 Date Data Arrived at EDR: 11/01/1993 Date Made Active in Reports: 11/19/1993 Number of Days to Update: 18	Source: State Water Resources Control Board Telephone: 916-445-3846 Last EDR Contact: 06/18/2013 Next Scheduled EDR Contact: 10/07/2013 Data Release Frequency: No Update Planned
power laundries, family and commercial; garm	EPA ID numbers. These are facilities with certain SIC codes: nent pressing and cleaner's agents; linen supply; coin-operated laundries ; carpet and upholster cleaning; industrial launderers; laundry and
Date of Government Version: 12/11/2012 Date Data Arrived at EDR: 12/12/2012 Date Made Active in Reports: 01/04/2013 Number of Days to Update: 23	Source: Department of Toxic Substance Control Telephone: 916-327-4498 Last EDR Contact: 06/18/2013 Next Scheduled EDR Contact: 12/24/2012 Data Release Frequency: Annually
WIP: Well Investigation Program Case List Well Investigation Program case in the San G	abriel and San Fernando Valley area.
Date of Government Version: 07/03/2009 Date Data Arrived at EDR: 07/21/2009 Date Made Active in Reports: 08/03/2009 Number of Days to Update: 13	Source: Los Angeles Water Quality Control Board Telephone: 213-576-6726 Last EDR Contact: 06/25/2013 Next Scheduled EDR Contact: 10/14/2013 Data Release Frequency: Varies
ENF: Enforcement Action Listing A listing of Water Board Enforcement Actions. Violation, Expedited Payment Letter, and Staf	. Formal is everything except Oral/Verbal Communication, Notice of f Enforcement Letter.
Date of Government Version: 04/26/2013 Date Data Arrived at EDR: 04/29/2013 Date Made Active in Reports: 05/16/2013 Number of Days to Update: 17	Source: State Water Resoruces Control Board Telephone: 916-445-9379 Last EDR Contact: 04/26/2013 Next Scheduled EDR Contact: 08/12/2013 Data Belease Frequency: Varies

Data Release Frequency: Varies

### HAZNET: Facility and Manifest Data

Facility and Manifest Data. The data is extracted from the copies of hazardous waste manifests received each year by the DTSC. The annual volume of manifests is typically 700,000 - 1,000,000 annually, representing approximately 350,000 - 500,000 shipments. Data are from the manifests submitted without correction, and therefore many contain some invalid values for data elements such as generator ID, TSD ID, waste category, and disposal method.

	some invalid values for data ciements such as	generator ib, rob ib, waste category, and disposal method.	
	Date of Government Version: 12/31/2011 Date Data Arrived at EDR: 06/22/2012 Date Made Active in Reports: 07/06/2012 Number of Days to Update: 14	Source: California Environmental Protection Agency Telephone: 916-255-1136 Last EDR Contact: 04/19/2013 Next Scheduled EDR Contact: 07/29/2013 Data Release Frequency: Annually	
EN	<ol> <li>Emissions Inventory Data Toxics and criteria pollutant emissions data co</li> </ol>	llected by the ARB and local air pollution agencies.	
	Date of Government Version: 12/31/2008 Date Data Arrived at EDR: 09/29/2010 Date Made Active in Reports: 10/18/2010 Number of Days to Update: 19	Source: California Air Resources Board Telephone: 916-322-2990 Last EDR Contact: 06/25/2013 Next Scheduled EDR Contact: 10/07/2013 Data Release Frequency: Varies	
INDIAN RESERV: Indian Reservations This map layer portrays Indian administered lands of the United States that have any area equal to or greater than 640 acres.			
	Date of Government Version: 12/31/2005 Date Data Arrived at EDR: 12/08/2006 Date Made Active in Reports: 01/11/2007 Number of Days to Update: 34	Source: USGS Telephone: 202-208-3710 Last EDR Contact: 04/19/2013 Next Scheduled EDR Contact: 07/29/2013 Data Release Frequency: Semi-Annually	
SC	SCRD DRYCLEANERS: State Coalition for Remediation of Drycleaners Listing The State Coalition for Remediation of Drycleaners was established in 1998, with support from the U.S. EPA Office of Superfund Remediation and Technology Innovation. It is comprised of representatives of states with established drycleaner remediation programs. Currently the member states are Alabama, Connecticut, Florida, Illinois, Kansas Minnesota, Missouri, North Carolina, Oregon, South Carolina, Tennessee, Texas, and Wisconsin.		
	Date of Government Version: 03/07/2011 Date Data Arrived at EDR: 03/09/2011 Date Made Active in Reports: 05/02/2011 Number of Days to Update: 54	Source: Environmental Protection Agency Telephone: 615-532-8599 Last EDR Contact: 05/06/2013 Next Scheduled EDR Contact: 08/05/2013 Data Release Frequency: Varies	
US FIN ASSUR: Financial Assurance Information All owners and operators of facilities that treat, store, or dispose of hazardous waste are required to provide proof that they will have sufficient funds to pay for the clean up, closure, and post-closure care of their facilities.			
	Date of Government Version: 03/04/2013 Date Data Arrived at EDR: 03/15/2013 Date Made Active in Reports: 05/10/2013 Number of Days to Update: 56	Source: Environmental Protection Agency Telephone: 202-566-1917 Last EDR Contact: 05/20/2013 Next Scheduled EDR Contact: 09/02/2013 Data Release Frequency: Quarterly	
PC	B TRANSFORMER: PCB Transformer Registrat The database of PCB transformer registrations		
	Date of Government Version: 02/01/2011 Date Data Arrived at EDR: 10/19/2011 Date Made Active in Reports: 01/10/2012 Number of Days to Update: 83	Source: Environmental Protection Agency Telephone: 202-566-0517 Last EDR Contact: 05/03/2013 Next Scheduled EDR Contact: 08/12/2013 Date Belagage Erequency: Verice	

Data Release Frequency: Varies

PROC: Certified Processors Database A listing of certified processors.		
Date of Government Version: 03/18/2013 Date Data Arrived at EDR: 03/19/2013 Date Made Active in Reports: 03/27/2013	Source: Department of Conservation Telephone: 916-323-3836 Last EDR Contact: 06/17/2013	
Number of Days to Update: 8	Next Scheduled EDR Contact: 09/30/2013 Data Release Frequency: Quarterly	
IWMP: Medical Waste Management Program Listing The Medical Waste Management Program (MWMP) ensures the proper handling and disposal of medical waste by permitting and inspecting medical waste Offsite Treatment Facilities (PDF) and Transfer Stations (PDF) throughout the state. MWMP also oversees all Medical Waste Transporters.		
Date of Government Version: 03/06/2013 Date Data Arrived at EDR: 03/12/2013	Source: Department of Public Health Telephone: 916-558-1784	
Date Made Active in Reports: 03/25/2013 Number of Days to Update: 13	Last EDR Contact: 06/10/2013 Next Scheduled EDR Contact: 09/23/2013 Data Release Frequency: Varies	
COAL ASH DOE: Sleam-Electric Plan Operation Data A listing of power plants that store ash in surface ponds.		
Date of Government Version: 12/31/2005 Date Data Arrived at EDR: 08/07/2009	Source: Department of Energy Telephone: 202-586-8719	
Date Made Active in Reports: 10/22/2009	Last EDR Contact: 04/18/2013 Next Scheduled EDR Contact: 07/29/2013	
Number of Days to Update: 76	Data Release Frequency: Varies	
COAL ASH EPA: Coal Combustion Residues Surface Impoundments List A listing of coal combustion residues surface impoundments with high hazard potential ratings.		
Date of Government Version: 08/17/2010 Date Data Arrived at EDR: 01/03/2011	Source: Environmental Protection Agency Telephone: N/A	
Date Made Active in Reports: 03/21/2011	Last EDR Contact: 06/14/2013	
Number of Days to Update: 77	Next Scheduled EDR Contact: 09/23/2013 Data Release Frequency: Varies	
HWT: Registered Hazardous Waste Transporter Database A listing of hazardous waste transporters. In California, unless specifically exempted, it is unlawful for any		
person to transport hazardous wastes unless the person holds a valid registration issued by DTSC. A hazardous waste transporter registration is valid for one year and is assigned a unique registration number.		
Date of Government Version: 04/15/2013 Date Data Arrived at EDR: 04/16/2013	Source: Department of Toxic Substances Control Telephone: 916-440-7145	
Date Made Active in Reports: 05/17/2013 Number of Days to Update: 31	Last EDR Contact: 04/16/2013 Next Scheduled EDR Contact: 07/29/2013	
	Data Release Frequency: Quarterly	
HWP: EnviroStor Permitted Facilities Listing Detailed information on permitted hazardous waste facilities and corrective action ("cleanups") tracked in EnviroStor.		
Date of Government Version: 05/28/2013 Date Data Arrived at EDR: 05/29/2013	Source: Department of Toxic Substances Control Telephone: 916-323-3400	
Date Made Active in Reports: 06/27/2013	Last EDR Contact: 05/29/2013	
Number of Days to Update: 29	Next Scheduled EDR Contact: 09/09/2013 Data Release Frequency: Quarterly	
Financial Assurance 2: Financial Assurance Informa	ation Listing	

A listing of financial assurance information for solid waste facilities. Financial assurance is intended to ensure that resources are available to pay for the cost of closure, post-closure care, and corrective measures if the owner or operator of a regulated facility is unable or unwilling to pay.

Date of Government Version: 05/21/2013 Date Data Arrived at EDR: 05/22/2013 Date Made Active in Reports: 06/27/2013 Number of Days to Update: 36	Source: California Integrated Waste Management Board Telephone: 916-341-6066 Last EDR Contact: 05/20/2013 Next Scheduled EDR Contact: 09/02/2013 Data Release Frequency: Varies
Financial Assurance 1: Financial Assurance Informa Financial Assurance information	tion Listing
Date of Government Version: 03/01/2007 Date Data Arrived at EDR: 06/01/2007 Date Made Active in Reports: 06/29/2007 Number of Days to Update: 28	Source: Department of Toxic Substances Control Telephone: 916-255-3628 Last EDR Contact: 05/03/2013 Next Scheduled EDR Contact: 08/12/2013 Data Release Frequency: Varies
LEAD SMELTER 1: Lead Smelter Sites A listing of former lead smelter site locations.	
Date of Government Version: 01/29/2013 Date Data Arrived at EDR: 02/14/2013 Date Made Active in Reports: 02/27/2013 Number of Days to Update: 13	Source: Environmental Protection Agency Telephone: 703-603-8787 Last EDR Contact: 04/08/2013 Next Scheduled EDR Contact: 07/22/2013 Data Release Frequency: Varies
LEAD SMELTER 2: Lead Smelter Sites A list of several hundred sites in the U.S. where may pose a threat to public health through inge	e secondary lead smelting was done from 1931and 1964. These sites estion or inhalation of contaminated soil or dust
Date of Government Version: 04/05/2001	Source: American Journal of Public Health

Date of Government Version: 04/05/2001 Date Data Arrived at EDR: 10/27/2010 Date Made Active in Reports: 12/02/2010 Number of Days to Update: 36 Source: American Journal of Public Health Telephone: 703-305-6451 Last EDR Contact: 12/02/2009 Next Scheduled EDR Contact: N/A Data Release Frequency: No Update Planned

#### 2020 COR ACTION: 2020 Corrective Action Program List

The EPA has set ambitious goals for the RCRA Corrective Action program by creating the 2020 Corrective Action Universe. This RCRA cleanup baseline includes facilities expected to need corrective action. The 2020 universe contains a wide variety of sites. Some properties are heavily contaminated while others were contaminated but have since been cleaned up. Still others have not been fully investigated yet, and may require little or no remediation. Inclusion in the 2020 Universe does not necessarily imply failure on the part of a facility to meet its RCRA obligations.

Date of Government Version: 11/11/2011 Date Data Arrived at EDR: 05/18/2012 Date Made Active in Reports: 05/25/2012 Number of Days to Update: 7 Source: Environmental Protection Agency Telephone: 703-308-4044 Last EDR Contact: 05/17/2013 Next Scheduled EDR Contact: 08/26/2013 Data Release Frequency: Varies

#### FEDLAND: Federal and Indian Lands

Federally and Indian administrated lands of the United States. Lands included are administrated by: Army Corps of Engineers, Bureau of Reclamation, National Wild and Scenic River, National Wildlife Refuge, Public Domain Land, Wilderness, Wilderness Study Area, Wildlife Management Area, Bureau of Indian Affairs, Bureau of Land Management, Department of Justice, Forest Service, Fish and Wildlife Service, National Park Service.

Date of Government Version: 12/31/2005 Date Data Arrived at EDR: 02/06/2006 Date Made Active in Reports: 01/11/2007 Number of Days to Update: 339 Source: U.S. Geological Survey Telephone: 888-275-8747 Last EDR Contact: 04/19/2013 Next Scheduled EDR Contact: 07/29/2013 Data Release Frequency: N/A

#### PRP: Potentially Responsible Parties A listing of verified Potentially Responsible Parties Date of Government Version: 12/02/2012 Source: EPA Date Data Arrived at EDR: 01/03/2013 Telephone: 202-564-6023 Date Made Active in Reports: 03/13/2013 Last EDR Contact: 04/04/2013 Next Scheduled EDR Contact: 07/15/2013 Number of Days to Update: 69 Data Release Frequency: Quarterly WDS: Waste Discharge System Sites which have been issued waste discharge requirements. Date of Government Version: 06/19/2007 Source: State Water Resources Control Board Date Data Arrived at EDR: 06/20/2007 Telephone: 916-341-5227 Last EDR Contact: 05/28/2013 Date Made Active in Reports: 06/29/2007 Number of Days to Update: 9 Next Scheduled EDR Contact: 09/09/2013 Data Release Frequency: Quarterly US AIRS (AFS): Aerometric Information Retrieval System Facility Subsystem (AFS) The database is a sub-system of Aerometric Information Retrieval System (AIRS). AFS contains compliance data on air pollution point sources regulated by the U.S. EPA and/or state and local air regulatory agencies. This information comes from source reports by various stationary sources of air pollution, such as electric power plants, steel mills, factories, and universities, and provides information about the air pollutants they produce. Action, air program, air program pollutant, and general level plant data. It is used to track emissions and compliance data from industrial plants. Date of Government Version: 01/23/2013 Source: EPA Date Data Arrived at EDR: 01/30/2013 Telephone: 202-564-5962 Date Made Active in Reports: 05/10/2013 Last EDR Contact: 06/25/2013 Number of Days to Update: 100 Next Scheduled EDR Contact: 10/14/2013 Data Release Frequency: Annually US AIRS MINOR: Air Facility System Data A listing of minor source facilities. Date of Government Version: 01/23/2013 Source: EPA Date Data Arrived at EDR: 01/30/2013 Telephone: 202-564-5962 Last EDR Contact: 06/25/2013 Date Made Active in Reports: 05/10/2013 Number of Days to Update: 100 Next Scheduled EDR Contact: 10/14/2013 Data Release Frequency: Annually EPA WATCH LIST: EPA WATCH LIST

EPA maintains a "Watch List" to facilitate dialogue between EPA, state and local environmental agencies on enforcement matters relating to facilities with alleged violations identified as either significant or high priority. Being on the Watch List does not mean that the facility has actually violated the law only that an investigation by EPA or a state or local environmental agency has led those organizations to allege that an unproven violation has in fact occurred. Being on the Watch List does not represent a higher level of concern regarding the alleged violations that were detected, but instead indicates cases requiring additional dialogue between EPA, state and local agencies - primarily because of the length of time the alleged violation has gone unaddressed or unresolved.

Date of Government Version: 12/31/2012 Date Data Arrived at EDR: 02/18/2013 Date Made Active in Reports: 05/10/2013 Number of Days to Update: 81

EDR HIGH RISK HISTORICAL RECORDS

EDR Exclusive Records

Source: Environmental Protection Agency Telephone: 617-520-3000 Last EDR Contact: 05/10/2013 Next Scheduled EDR Contact: 08/26/2013 Data Release Frequency: Quarterly

#### EDR MGP: EDR Proprietary Manufactured Gas Plants

The EDR Proprietary Manufactured Gas Plant Database includes records of coal gas plants (manufactured gas plants) compiled by EDR's researchers. Manufactured gas sites were used in the United States from the 1800's to 1950's to produce a gas that could be distributed and used as fuel. These plants used whale oil, rosin, coal, or a mixture of coal, oil, and water that also produced a significant amount of waste. Many of the byproducts of the gas production, such as coal tar (oily waste containing volatile and non-volatile chemicals), sludges, oils and other compounds are potentially hazardous to human health and the environment. The byproduct from this process was frequently disposed of directly at the plant site and can remain or spread slowly, serving as a continuous source of soil and groundwater contamination.

Date of Government Version: N/A Date Data Arrived at EDR: N/A Date Made Active in Reports: N/A Number of Days to Update: N/A Source: EDR, Inc. Telephone: N/A Last EDR Contact: N/A Next Scheduled EDR Contact: N/A Data Release Frequency: No Update Planned

#### EDR US Hist Auto Stat: EDR Exclusive Historic Gas Stations

EDR has searched selected national collections of business directories and has collected listings of potential gas station/filling station/service station sites that were available to EDR researchers. EDR's review was limited to those categories of sources that might, in EDR's opinion, include gas station/filling station/service station establishments. The categories reviewed included, but were not limited to gas, gas station, gasoline station, filling station, auto, automobile repair, auto service station, service station, etc. This database falls within a category of information EDR classifies as "High Risk Historical Records", or HRHR. EDR's HRHR effort presents unique and sometimes proprietary data about past sites and operations that typically create environmental concerns, but may not show up in current government records searches.

Date of Government Version: N/A Date Data Arrived at EDR: N/A Date Made Active in Reports: N/A Number of Days to Update: N/A Source: EDR, Inc. Telephone: N/A Last EDR Contact: N/A Next Scheduled EDR Contact: N/A Data Release Frequency: Varies

### EDR US Hist Cleaners: EDR Exclusive Historic Dry Cleaners

EDR has searched selected national collections of business directories and has collected listings of potential dry cleaner sites that were available to EDR researchers. EDR's review was limited to those categories of sources that might, in EDR's opinion, include dry cleaning establishments. The categories reviewed included, but were not limited to dry cleaners, cleaners, laundry, laundromat, cleaning/laundry, wash & dry etc. This database falls within a category of information EDR classifies as "High Risk Historical Records", or HRHR. EDR's HRHR effort presents unique and sometimes proprietary data about past sites and operations that typically create environmental concerns, but may not show up in current government records searches.

Date of Government Version: N/A Date Data Arrived at EDR: N/A Date Made Active in Reports: N/A Number of Days to Update: N/A Source: EDR, Inc. Telephone: N/A Last EDR Contact: N/A Next Scheduled EDR Contact: N/A Data Release Frequency: Varies

EDR US Hist Cleaners: EDR Proprietary Historic Dry Cleaners - Cole

Date of Government Version: N/A Date Data Arrived at EDR: N/A Date Made Active in Reports: N/A Number of Days to Update: N/A Source: N/A Telephone: N/A Last EDR Contact: N/A Next Scheduled EDR Contact: N/A Data Release Frequency: Varies

EDR US Hist Auto Stat: EDR Proprietary Historic Gas Stations - Cole

Date of Government Version: N/A Date Data Arrived at EDR: N/A Date Made Active in Reports: N/A Number of Days to Update: N/A Source: N/A Telephone: N/A Last EDR Contact: N/A Next Scheduled EDR Contact: N/A Data Release Frequency: Varies

## COUNTY RECORDS

## ALAMEDA COUNTY:

#### **Contaminated Sites**

A listing of contaminated sites overseen by the Toxic Release Program (oil and groundwater contamination from chemical releases and spills) and the Leaking Underground Storage Tank Program (soil and ground water contamination from leaking petroleum USTs).

Date of Government Version: 04/15/2013 Date Data Arrived at EDR: 04/16/2013 Date Made Active in Reports: 05/16/2013 Number of Days to Update: 30 Source: Alameda County Environmental Health Services Telephone: 510-567-6700 Last EDR Contact: 04/01/2013 Next Scheduled EDR Contact: 07/15/2013 Data Release Frequency: Semi-Annually

### Underground Tanks

Underground storage tank sites located in Alameda county.

Date of Government Version: 04/15/2013	Source: Alameda County Environmental Health Services
Date Data Arrived at EDR: 04/16/2013	Telephone: 510-567-6700
Date Made Active in Reports: 05/16/2013	Last EDR Contact: 04/01/2013
Number of Days to Update: 30	Next Scheduled EDR Contact: 07/15/2013
	Data Release Frequency: Semi-Annually

### AMADOR COUNTY:

## CUPA Facility List

Cupa Facility List

Date of Government Version: 03/13/2013 Date Data Arrived at EDR: 03/14/2013 Date Made Active in Reports: 04/04/2013 Number of Days to Update: 21 Source: Amador County Environmental Health Telephone: 209-223-6439 Last EDR Contact: 06/18/2013 Next Scheduled EDR Contact: 09/23/2013 Data Release Frequency: Varies

## BUTTE COUNTY:

#### CUPA Facility Listing Cupa facility list.

Date of Government Version: 10/16/2012 Date Data Arrived at EDR: 10/17/2012 Date Made Active in Reports: 11/13/2012 Number of Days to Update: 27 Source: Public Health Department Telephone: 530-538-7149 Last EDR Contact: 04/26/2013 Next Scheduled EDR Contact: 04/29/2013 Data Release Frequency: Varies

## CALVERAS COUNTY:

CUPA Facility Listing Cupa Facility Listing

> Date of Government Version: 04/16/2013 Date Data Arrived at EDR: 04/17/2013 Date Made Active in Reports: 05/16/2013 Number of Days to Update: 29

Source: Calveras County Environmental Health Telephone: 209-754-6399 Last EDR Contact: 06/25/2013 Next Scheduled EDR Contact: 10/14/2013 Data Release Frequency: Quarterly

#### COLUSA COUNTY:

## CUPA Facility List

#### Cupa facility list.

Date of Government Version: 01/04/2013 Date Data Arrived at EDR: 01/14/2013 Date Made Active in Reports: 03/01/2013 Number of Days to Update: 46 Source: Health & Human Services Telephone: 530-458-0396 Last EDR Contact: 06/13/2013 Next Scheduled EDR Contact: 08/26/2013 Data Release Frequency: Varies

#### CONTRA COSTA COUNTY:

#### Site List

List includes sites from the underground tank, hazardous waste generator and business plan/2185 programs.

Date of Government Version: 04/09/2013 Date Data Arrived at EDR: 04/10/2013 Date Made Active in Reports: 05/14/2013 Number of Days to Update: 34 Source: Contra Costa Health Services Department Telephone: 925-646-2286 Last EDR Contact: 05/06/2013 Next Scheduled EDR Contact: 08/19/2013 Data Release Frequency: Semi-Annually

## DEL NORTE COUNTY:

## CUPA Facility List

Cupa Facility list

Date of Government Version: 01/09/2013 Date Data Arrived at EDR: 01/10/2013 Date Made Active in Reports: 02/25/2013 Number of Days to Update: 46 Source: Del Norte County Environmental Health Division Telephone: 707-465-0426 Last EDR Contact: 05/06/2013 Next Scheduled EDR Contact: 08/19/2013 Data Release Frequency: Varies

#### EL DORADO COUNTY:

## CUPA Facility List

CUPA facility list.

Date of Government Version: 05/20/2013 Date Data Arrived at EDR: 05/21/2013 Date Made Active in Reports: 06/25/2013 Number of Days to Update: 35 Source: El Dorado County Environmental Management Department Telephone: 530-621-6623 Last EDR Contact: 05/06/2013 Next Scheduled EDR Contact: 08/19/2013 Data Release Frequency: Varies

## FRESNO COUNTY:

#### **CUPA Resources List**

Certified Unified Program Agency. CUPA's are responsible for implementing a unified hazardous materials and hazardous waste management regulatory program. The agency provides oversight of businesses that deal with hazardous materials, operate underground storage tanks or aboveground storage tanks.

Date of Government Version: 03/31/2013 Date Data Arrived at EDR: 04/16/2013 Date Made Active in Reports: 05/16/2013 Number of Days to Update: 30 Source: Dept. of Community Health Telephone: 559-445-3271 Last EDR Contact: 04/15/2013 Next Scheduled EDR Contact: 07/29/2013 Data Release Frequency: Semi-Annually

#### HUMBOLDT COUNTY:

## CUPA Facility List

#### CUPA facility list.

Date of Government Version: 03/15/2013 Date Data Arrived at EDR: 03/19/2013 Date Made Active in Reports: 03/27/2013 Number of Days to Update: 8

IMPERIAL COUNTY:

#### CUPA Facility List Cupa facility list.

Date of Government Version: 05/01/2012

Date Data Arrived at EDR: 05/02/2012 Date Made Active in Reports: 06/11/2012 Number of Days to Update: 40 Source: Humboldt County Environmental Health Telephone: N/A Last EDR Contact: 05/28/2013 Next Scheduled EDR Contact: 09/09/2013 Data Release Frequency: Varies

Source: San Diego Border Field Office Telephone: 760-339-2777 Last EDR Contact: 04/29/2013 Next Scheduled EDR Contact: 08/12/2013 Data Release Frequency: Varies

## INYO COUNTY:

### CUPA Facility List Cupa facility list.

Date of Government Version: 06/26/2012 Date Data Arrived at EDR: 06/27/2012 Date Made Active in Reports: 08/17/2012 Number of Days to Update: 51 Source: Inyo County Environmental Health Services Telephone: 760-878-0238 Last EDR Contact: 05/28/2013 Next Scheduled EDR Contact: 09/09/2013 Data Release Frequency: Varies

#### KERN COUNTY:

Underground Storage Tank Sites & Tank Listing Kern County Sites and Tanks Listing.

> Date of Government Version: 08/31/2010 Date Data Arrived at EDR: 09/01/2010 Date Made Active in Reports: 09/30/2010 Number of Days to Update: 29

Source: Kern County Environment Health Services Department Telephone: 661-862-8700 Last EDR Contact: 05/10/2013 Next Scheduled EDR Contact: 08/26/2013 Data Release Frequency: Quarterly

## KINGS COUNTY:

#### **CUPA Facility List**

A listing of sites included in the county?s Certified Unified Program Agency database. California?s Secretary for Environmental Protection established the unified hazardous materials and hazardous waste regulatory program as required by chapter 6.11 of the California Health and Safety Code. The Unified Program consolidates the administration, permits, inspections, and enforcement activities.

Date of Government Version: 02/12/2013 Date Data Arrived at EDR: 02/13/2013 Date Made Active in Reports: 03/21/2013 Number of Days to Update: 36 Source: Kings County Department of Public Health Telephone: 559-584-1411 Last EDR Contact: 06/10/2013 Next Scheduled EDR Contact: 09/09/2013 Data Release Frequency: Varies

### LAKE COUNTY:

CUPA Facility List Cupa facility list		
Date of Government Version: 01/23/2013 Date Data Arrived at EDR: 01/25/2013 Date Made Active in Reports: 02/27/2013 Number of Days to Update: 33	Source: Lake County Environmental Health Telephone: 707-263-1164 Last EDR Contact: 04/19/2013 Next Scheduled EDR Contact: 08/05/2013 Data Release Frequency: Varies	
LOS ANGELES COUNTY:		
San Gabriel Valley Areas of Concern San Gabriel Valley areas where VOC contamir	nation is at or above the MCL as designated by region 9 EPA office.	
Date of Government Version: 03/30/2009 Date Data Arrived at EDR: 03/31/2009 Date Made Active in Reports: 10/23/2009 Number of Days to Update: 206	Source: EPA Region 9 Telephone: 415-972-3178 Last EDR Contact: 05/10/2013 Next Scheduled EDR Contact: 07/01/2013 Data Release Frequency: No Update Planned	
HMS: Street Number List Industrial Waste and Underground Storage Ta	nk Sites.	
Date of Government Version: 10/31/2012 Date Data Arrived at EDR: 12/28/2012 Date Made Active in Reports: 01/25/2013 Number of Days to Update: 28	Source: Department of Public Works Telephone: 626-458-3517 Last EDR Contact: 04/15/2013 Next Scheduled EDR Contact: 07/29/2013 Data Release Frequency: Semi-Annually	
List of Solid Waste Facilities Solid Waste Facilities in Los Angeles County.		
Date of Government Version: 04/24/2013 Date Data Arrived at EDR: 04/24/2013 Date Made Active in Reports: 05/17/2013 Number of Days to Update: 23	Source: La County Department of Public Works Telephone: 818-458-5185 Last EDR Contact: 04/24/2013 Next Scheduled EDR Contact: 08/05/2013 Data Release Frequency: Varies	
City of Los Angeles Landfills Landfills owned and maintained by the City of Los Angeles.		
Date of Government Version: 03/05/2009 Date Data Arrived at EDR: 03/10/2009 Date Made Active in Reports: 04/08/2009 Number of Days to Update: 29	Source: Engineering & Construction Division Telephone: 213-473-7869 Last EDR Contact: 05/20/2013 Next Scheduled EDR Contact: 09/02/2013 Data Release Frequency: Varies	
Site Mitigation List Industrial sites that have had some sort of spill	or complaint.	
Date of Government Version: 01/30/2013 Date Data Arrived at EDR: 02/21/2013 Date Made Active in Reports: 03/25/2013 Number of Days to Update: 32	Source: Community Health Services Telephone: 323-890-7806 Last EDR Contact: 04/19/2013 Next Scheduled EDR Contact: 08/05/2013 Data Release Frequency: Annually	

City of El Segundo Underground Storage Tank

Underground storage tank sites located in El Segundo city.

Date of Government Version: 04/22/2013 Date Data Arrived at EDR: 04/29/2013 Date Made Active in Reports: 05/17/2013 Number of Days to Update: 18 Source: City of El Segundo Fire Department Telephone: 310-524-2236 Last EDR Contact: 04/19/2013 Next Scheduled EDR Contact: 08/05/2013 Data Release Frequency: Semi-Annually

City of Long Beach Underground Storage Tank

Underground storage tank sites located in the city of Long Beach.

Date of Government Version: 03/28/2003	Source: City of Long Beach Fire Department
Date Data Arrived at EDR: 10/23/2003	Telephone: 562-570-2563
Date Made Active in Reports: 11/26/2003	Last EDR Contact: 04/26/2013
Number of Days to Update: 34	Next Scheduled EDR Contact: 08/12/2013
	Data Release Frequency: Annually

City of Torrance Underground Storage Tank

Underground storage tank sites located in the city of Torrance.

Date of Government Version: 04/15/2013 Date Data Arrived at EDR: 04/16/2013 Date Made Active in Reports: 05/17/2013 Number of Days to Update: 31 Source: City of Torrance Fire Department Telephone: 310-618-2973 Last EDR Contact: 04/15/2013 Next Scheduled EDR Contact: 07/29/2013 Data Release Frequency: Semi-Annually

## MADERA COUNTY:

### **CUPA Facility List**

A listing of sites included in the county?s Certified Unified Program Agency database. California?s Secretary for Environmental Protection established the unified hazardous materials and hazardous waste regulatory program as required by chapter 6.11 of the California Health and Safety Code. The Unified Program consolidates the administration, permits, inspections, and enforcement activities.

Date of Government Version: 04/15/2013 Date Data Arrived at EDR: 04/16/2013 Date Made Active in Reports: 05/17/2013 Number of Days to Update: 31 Source: Madera County Environmental Health Telephone: 559-675-7823 Last EDR Contact: 05/28/2013 Next Scheduled EDR Contact: 09/09/2013 Data Release Frequency: Varies

### MARIN COUNTY:

Underground Storage Tank Sites Currently permitted USTs in Marin County.

> Date of Government Version: 11/26/2012 Date Data Arrived at EDR: 11/28/2012 Date Made Active in Reports: 01/21/2013 Number of Days to Update: 54

Source: Public Works Department Waste Management Telephone: 415-499-6647 Last EDR Contact: 04/08/2013 Next Scheduled EDR Contact: 07/22/2013 Data Release Frequency: Semi-Annually

#### MERCED COUNTY:

CUPA Facility List CUPA facility list.

> Date of Government Version: 05/28/2013 Date Data Arrived at EDR: 05/29/2013 Date Made Active in Reports: 06/25/2013 Number of Days to Update: 27

Source: Merced County Environmental Health Telephone: 209-381-1094 Last EDR Contact: 02/25/2013 Next Scheduled EDR Contact: 09/09/2013 Data Release Frequency: Varies

## MONO COUNTY:

## CUPA Facility List

#### CUPA Facility List

Date of Government Version: 03/04/2013 Date Data Arrived at EDR: 03/08/2013 Date Made Active in Reports: 03/25/2013 Number of Days to Update: 17 Source: Mono County Health Department Telephone: 760-932-5580 Last EDR Contact: 06/03/2013 Next Scheduled EDR Contact: 09/16/2013 Data Release Frequency: Varies

#### MONTEREY COUNTY:

## **CUPA Facility Listing**

CUPA Program listing from the Environmental Health Division.

Date of Government Version: 03/14/2013 Date Data Arrived at EDR: 03/15/2013 Date Made Active in Reports: 03/27/2013 Number of Days to Update: 12 Source: Monterey County Health Department Telephone: 831-796-1297 Last EDR Contact: 05/28/2013 Next Scheduled EDR Contact: 09/09/2013 Data Release Frequency: Varies

## NAPA COUNTY:

Sites With Reported Contamination

A listing of leaking underground storage tank sites located in Napa county.

Date of Government Version: 12/05/2011 Date Data Arrived at EDR: 12/06/2011 Date Made Active in Reports: 02/07/2012 Number of Days to Update: 63 Source: Napa County Department of Environmental Management Telephone: 707-253-4269 Last EDR Contact: 06/03/2013 Next Scheduled EDR Contact: 09/16/2013 Data Release Frequency: No Update Planned

#### Closed and Operating Underground Storage Tank Sites Underground storage tank sites located in Napa county.

Date of Government Version: 01/15/2008 Date Data Arrived at EDR: 01/16/2008 Date Made Active in Reports: 02/08/2008 Number of Days to Update: 23

Source: Napa County Department of Environmental Management Telephone: 707-253-4269 Last EDR Contact: 06/03/2013 Next Scheduled EDR Contact: 09/16/2013 Data Release Frequency: No Update Planned

## NEVADA COUNTY:

CUPA Facility List CUPA facility list.

> Date of Government Version: 03/08/2013 Date Data Arrived at EDR: 03/08/2013 Date Made Active in Reports: 03/25/2013 Number of Days to Update: 17

Source: Community Development Agency Telephone: 530-265-1467 Last EDR Contact: 05/17/2013 Next Scheduled EDR Contact: 08/19/2013 Data Release Frequency: Varies

#### ORANGE COUNTY:

List of Industrial Site Cleanups Petroleum and non-petroleum spills.

Date of Government Version: 05/01/2013		
Date Data Arrived at EDR: 05/15/2013		
Date Made Active in Reports: 06/12/2013		
Number of Days to Update: 28		

Source: Health Care Agency Telephone: 714-834-3446 Last EDR Contact: 05/10/2013 Next Scheduled EDR Contact: 08/26/2013 Data Release Frequency: Annually

List of Underground Storage Tank Cleanups Orange County Underground Storage Tank Cleanups (LUST).

Date of Government Version: 05/01/2013 Date Data Arrived at EDR: 05/15/2013 Date Made Active in Reports: 06/25/2013 Number of Days to Update: 41	Source: Health Care Agency Telephone: 714-834-3446 Last EDR Contact: 05/10/2013 Next Scheduled EDR Contact: 08/26/2013 Data Release Frequency: Quarterly
•	Next Scheduled EDR Contact: 08/26/2013

List of Underground Storage Tank Facilities Orange County Underground Storage Tank Facilities (UST).

Date of Government Version: 05/01/2013 Date Data Arrived at EDR: 05/15/2013 Date Made Active in Reports: 06/25/2013 Number of Days to Update: 41 Source: Health Care Agency Telephone: 714-834-3446 Last EDR Contact: 05/10/2013 Next Scheduled EDR Contact: 08/26/2013 Data Release Frequency: Quarterly

## PLACER COUNTY:

Master List of Facilities

List includes aboveground tanks, underground tanks and cleanup sites.

Date of Government Version: 03/12/2013 Date Data Arrived at EDR: 03/13/2013 Date Made Active in Reports: 03/27/2013 Number of Days to Update: 14 Source: Placer County Health and Human Services Telephone: 530-745-2363 Last EDR Contact: 06/10/2013 Next Scheduled EDR Contact: 09/23/2013 Data Release Frequency: Semi-Annually

## RIVERSIDE COUNTY:

Listing of Underground Tank Cleanup Sites

Riverside County Underground Storage Tank Cleanup Sites (LUST).

Date of Government Version: 04/23/2013 Date Data Arrived at EDR: 04/24/2013 Date Made Active in Reports: 05/17/2013 Number of Days to Update: 23 Source: Department of Environmental Health Telephone: 951-358-5055 Last EDR Contact: 06/18/2013 Next Scheduled EDR Contact: 10/07/2013 Data Release Frequency: Quarterly

Underground Storage Tank Tank List

Underground storage tank sites located in Riverside county.

Date of Government Version: 04/23/2013	S
Date Data Arrived at EDR: 04/24/2013	Т
Date Made Active in Reports: 05/16/2013	L
Number of Days to Update: 22	N

Source: Department of Environmental Health Telephone: 951-358-5055 Last EDR Contact: 06/18/2013 Next Scheduled EDR Contact: 10/07/2013 Data Release Frequency: Quarterly

SACRAMENTO COUNTY:

### Toxic Site Clean-Up List

List of sites where unauthorized releases of potentially hazardous materials have occurred.

Date of Government Version: 02/04/2013 Date Data Arrived at EDR: 04/11/2013	Source: Sacramento County Environmental Management Telephone: 916-875-8406
Date Made Active in Reports: 05/14/2013	Last EDR Contact: 04/08/2013
Number of Days to Update: 33	Next Scheduled EDR Contact: 07/22/2013
	Data Release Frequency: Quarterly

Master Hazardous Materials Facility List

Any business that has hazardous materials on site - hazardous material storage sites, underground storage tanks, waste generators.

Date of Government Version: 02/04/2013 Date Data Arrived at EDR: 04/12/2013 Date Made Active in Reports: 05/16/2013 Number of Days to Update: 34 Source: Sacramento County Environmental Management Telephone: 916-875-8406 Last EDR Contact: 04/08/2013 Next Scheduled EDR Contact: 07/22/2013 Data Release Frequency: Quarterly

## SAN BERNARDINO COUNTY:

Hazardous Material Permits

This listing includes underground storage tanks, medical waste handlers/generators, hazardous materials handlers, hazardous waste generators, and waste oil generators/handlers.

Date of Government Version: 03/04/2013<br/>Date Data Arrived at EDR: 03/05/2013Source: San Bernardino County Fire Department Hazardous Materials Division<br/>Telephone: 909-387-3041<br/>Last EDR Contact: 05/13/2013<br/>Next Scheduled EDR Contact: 08/26/2013<br/>Data Release Frequency: Quarterly

## SAN DIEGO COUNTY:

#### Hazardous Materials Management Division Database

The database includes: HE58 - This report contains the business name, site address, business phone number, establishment 'H' permit number, type of permit, and the business status. HE17 - In addition to providing the same information provided in the HE58 listing, HE17 provides inspection dates, violations received by the establishment, hazardous waste generated, the quantity, method of storage, treatment/disposal of waste and the hauler, and information on underground storage tanks. Unauthorized Release List - Includes a summary of environmental contamination cases in San Diego County (underground tank cases, non-tank cases, groundwater contamination, and soil contamination are included.)

Date of Government Version: 08/17/2012 Date Data Arrived at EDR: 08/20/2012 Date Made Active in Reports: 10/03/2012 Number of Days to Update: 44 Source: Hazardous Materials Management Division Telephone: 619-338-2268 Last EDR Contact: 06/10/2013 Next Scheduled EDR Contact: 09/23/2013 Data Release Frequency: Quarterly

## Solid Waste Facilities

San Diego County Solid Waste Facilities.

Date of Government Version: 10/31/2012 Date Data Arrived at EDR: 11/06/2012 Date Made Active in Reports: 11/30/2012 Number of Days to Update: 24 Source: Department of Health Services Telephone: 619-338-2209 Last EDR Contact: 04/26/2013 Next Scheduled EDR Contact: 08/12/2013 Data Release Frequency: Varies

#### Environmental Case Listing

The listing contains all underground tank release cases and projects pertaining to properties contaminated with hazardous substances that are actively under review by the Site Assessment and Mitigation Program.

Date of Government Version: 03/23/2010 Date Data Arrived at EDR: 06/15/2010 Date Made Active in Reports: 07/09/2010 Number of Days to Update: 24 Source: San Diego County Department of Environmental Health Telephone: 619-338-2371 Last EDR Contact: 06/10/2013 Next Scheduled EDR Contact: 09/23/2013 Data Release Frequency: No Update Planned

### SAN FRANCISCO COUNTY:

#### Local Oversite Facilities

A listing of leaking underground storage tank sites located in San Francisco county.

Date of Government Version: 09/19/2008Source: Department Of Public Health San Francisco CountyDate Data Arrived at EDR: 09/19/2008Telephone: 415-252-3920Date Made Active in Reports: 09/29/2008Last EDR Contact: 05/10/2013Number of Days to Update: 10Next Scheduled EDR Contact: 08/26/2013Data Release Frequency: Quarterly

### Underground Storage Tank Information

Underground storage tank sites located in San Francisco county.

Date of Government Version: 11/29/2010	Source: Department of Public Health
Date Data Arrived at EDR: 03/10/2011	Telephone: 415-252-3920
Date Made Active in Reports: 03/15/2011	Last EDR Contact: 05/10/2013
Number of Days to Update: 5	Next Scheduled EDR Contact: 08/26/2013
	Data Release Frequency: Quarterly

### SAN JOAQUIN COUNTY:

#### San Joaquin Co. UST

A listing of underground storage tank locations in San Joaquin county.

Date of Government Version: 03/25/2013	S
Date Data Arrived at EDR: 03/25/2013	Т
Date Made Active in Reports: 04/18/2013	La
Number of Days to Update: 24	N

Source: Environmental Health Department Telephone: N/A Last EDR Contact: 06/18/2013 Next Scheduled EDR Contact: 10/07/2013 Data Release Frequency: Semi-Annually

#### SAN LUIS OBISPO COUNTY:

#### CUPA Facility List

Cupa Facility List.

Date of Government Version: 02/26/2013 Date Data Arrived at EDR: 02/26/2013 Date Made Active in Reports: 03/25/2013 Number of Days to Update: 27 Source: San Luis Obispo County Public Health Department Telephone: 805-781-5596 Last EDR Contact: 05/28/2013 Next Scheduled EDR Contact: 09/09/2013 Data Release Frequency: Varies

### SAN MATEO COUNTY:

#### **Business Inventory**

List includes Hazardous Materials Business Plan, hazardous waste generators, and underground storage tanks.

Date of Government Version: 04/09/2013 Date Data Arrived at EDR: 04/10/2013 Date Made Active in Reports: 05/14/2013 Number of Days to Update: 34 Source: San Mateo County Environmental Health Services Division Telephone: 650-363-1921 Last EDR Contact: 06/13/2013 Next Scheduled EDR Contact: 09/30/2013 Data Release Frequency: Annually

Fuel Leak List

A listing of leaking underground storage tank sites located in San Mateo county.

Date of Government Version: 03/18/2013	Source: San Mateo County Environmental Health Services Division
Date Data Arrived at EDR: 03/19/2013	Telephone: 650-363-1921
Date Made Active in Reports: 03/27/2013	Last EDR Contact: 06/17/2013
Number of Days to Update: 8	Next Scheduled EDR Contact: 09/30/2013
	Data Release Frequency: Semi-Annually

### SANTA BARBARA COUNTY:

CUPA Facility Listing

CUPA Program Listing from the Environmental Health Services division.

Date of Government Version: 09/08/2011	Source: Santa Barbara County Public Health Department
Date Data Arrived at EDR: 09/09/2011	Telephone: 805-686-8167
Date Made Active in Reports: 10/07/2011	Last EDR Contact: 05/20/2013
Number of Days to Update: 28	Next Scheduled EDR Contact: 06/10/2013
	Data Release Frequency: Varies

## SANTA CLARA COUNTY:

### Cupa Facility List

Cupa facility list

Date of Government Version: 03/04/2013 Date Data Arrived at EDR: 03/05/2013 Date Made Active in Reports: 03/25/2013 Number of Days to Update: 20 Source: Department of Environmental Health Telephone: 408-918-1973 Last EDR Contact: 06/03/2013 Next Scheduled EDR Contact: 09/16/2013 Data Release Frequency: Varies

## HIST LUST - Fuel Leak Site Activity Report

A listing of open and closed leaking underground storage tanks. This listing is no longer updated by the county. Leaking underground storage tanks are now handled by the Department of Environmental Health.

Date of Government Version: 03/29/2005 Date Data Arrived at EDR: 03/30/2005 Date Made Active in Reports: 04/21/2005 Number of Days to Update: 22 Source: Santa Clara Valley Water District Telephone: 408-265-2600 Last EDR Contact: 03/23/2009 Next Scheduled EDR Contact: 06/22/2009 Data Release Frequency: No Update Planned

## LOP Listing

A listing of leaking underground storage tanks located in Santa Clara county.

Date of Government Version: 03/04/2013	Source: Department of Env
Date Data Arrived at EDR: 03/06/2013	Telephone: 408-918-3417
Date Made Active in Reports: 03/25/2013	Last EDR Contact: 06/03/20
Number of Days to Update: 19	Next Scheduled EDR Conta

Source: Department of Environmental Health Telephone: 408-918-3417 Last EDR Contact: 06/03/2013 Next Scheduled EDR Contact: 09/16/2013 Data Release Frequency: Annually

### Hazardous Material Facilities

Hazardous material facilities, including underground storage tank sites.

Date of Government Version: 05/16/2013 Date Data Arrived at EDR: 05/17/2013 Date Made Active in Reports: 06/25/2013 Number of Days to Update: 39 Source: City of San Jose Fire Department Telephone: 408-535-7694 Last EDR Contact: 05/13/2013 Next Scheduled EDR Contact: 08/26/2013 Data Release Frequency: Annually

## SANTA CRUZ COUNTY:

CUPA Facility List CUPA facility listing

> Date of Government Version: 05/28/2013 Date Data Arrived at EDR: 05/29/2013 Date Made Active in Reports: 06/27/2013 Number of Days to Update: 29

Source: Santa Cruz County Environmental Health Telephone: 831-464-2761 Last EDR Contact: 05/28/2013 Next Scheduled EDR Contact: 09/09/2013 Data Release Frequency: Varies

### SHASTA COUNTY:

#### CUPA Facility List Cupa Facility List.

Date of Government Version: 03/15/2013 Date Data Arrived at EDR: 03/15/2013 Date Made Active in Reports: 03/27/2013 Number of Days to Update: 12

Source: Shasta County Department of Resource Management Telephone: 530-225-5789 Last EDR Contact: 05/28/2013 Next Scheduled EDR Contact: 09/09/2013 Data Release Frequency: Varies

### SOLANO COUNTY:

Leaking Underground Storage Tanks

A listing of leaking underground storage tank sites located in Solano county.

Date of Government Version: 03/20/2013 Date Data Arrived at EDR: 03/28/2013 Date Made Active in Reports: 05/14/2013 Number of Days to Update: 47 Source: Solano County Department of Environmental Management Telephone: 707-784-6770 Last EDR Contact: 06/12/2013 Next Scheduled EDR Contact: 09/30/2013 Data Release Frequency: Quarterly

#### Underground Storage Tanks

Underground storage tank sites located in Solano county.

Date of Government Version: 03/20/2013 Date Data Arrived at EDR: 03/28/2013 Date Made Active in Reports: 05/13/2013 Number of Days to Update: 46 Source: Solano County Department of Environmental Management Telephone: 707-784-6770 Last EDR Contact: 06/12/2013 Next Scheduled EDR Contact: 09/30/2013 Data Release Frequency: Quarterly

#### SONOMA COUNTY:

#### Cupa Facility List Cupa Facility list

Date of Government Version: 04/01/2013 Date Data Arrived at EDR: 04/03/2013 Date Made Active in Reports: 05/14/2013 Number of Days to Update: 41 Source: County of Sonoma Fire & Emergency Services Department Telephone: 707-565-1174 Last EDR Contact: 06/25/2013 Next Scheduled EDR Contact: 10/14/2013 Data Release Frequency: Varies

### Leaking Underground Storage Tank Sites

A listing of leaking underground storage tank sites located in Sonoma county.

Date of Government Version: 04/02/2013 Date Data Arrived at EDR: 04/03/2013 Date Made Active in Reports: 05/14/2013 Number of Days to Update: 41 Source: Department of Health Services Telephone: 707-565-6565 Last EDR Contact: 06/25/2013 Next Scheduled EDR Contact: 10/14/2013 Data Release Frequency: Quarterly

### SUTTER COUNTY:

Underground Storage Tanks

Underground storage tank sites located in Sutter county.

Date of Government Version: 03/13/2013 Date Data Arrived at EDR: 03/14/2013 Date Made Active in Reports: 03/27/2013 Number of Days to Update: 13 Source: Sutter County Department of Agriculture Telephone: 530-822-7500 Last EDR Contact: 06/10/2013 Next Scheduled EDR Contact: 09/23/2013 Data Release Frequency: Semi-Annually

## TUOLUMNE COUNTY:

## CUPA Facility List

Cupa facility list

Date of Government Version: 01/14/2013 Date Data Arrived at EDR: 01/16/2013 Date Made Active in Reports: 02/27/2013 Number of Days to Update: 42 Source: Divison of Environmental Health Telephone: 209-533-5633 Last EDR Contact: 05/15/2013 Next Scheduled EDR Contact: 07/29/2013 Data Release Frequency: Varies

## VENTURA COUNTY:

Business Plan, Hazardous Waste Producers, and Operating Underground Tanks The BWT list indicates by site address whether the Environmental Health Division has Business Plan (B), Waste Producer (W), and/or Underground Tank (T) information.

Date of Government Version: 04/26/2013 Date Data Arrived at EDR: 05/22/2013 Date Made Active in Reports: 06/25/2013 Number of Days to Update: 34 Source: Ventura County Environmental Health Division Telephone: 805-654-2813 Last EDR Contact: 05/20/2013 Next Scheduled EDR Contact: 09/02/2013 Data Release Frequency: Quarterly

Inventory of Illegal Abandoned and Inactive Sites

Ventura County Inventory of Closed, Illegal Abandoned, and Inactive Sites.

Date of Government Version: 12/01/2011	Source: Environmental Health Division
Date Data Arrived at EDR: 12/01/2011	Telephone: 805-654-2813
Date Made Active in Reports: 01/19/2012	Last EDR Contact: 04/08/2013
Number of Days to Update: 49	Next Scheduled EDR Contact: 07/22/2013 Data Release Frequency: Annually
Listing of Underground Tank Cleanup Sites	

Ventura County Underground Storage Tank Cleanup Sites (LUST).

Date of Government Version: 05/29/2008 Date Data Arrived at EDR: 06/24/2008 Date Made Active in Reports: 07/31/2008 Number of Days to Update: 37 Source: Environmental Health Division Telephone: 805-654-2813 Last EDR Contact: 02/18/2013 Next Scheduled EDR Contact: 06/03/2013 Data Release Frequency: Quarterly

#### Medical Waste Program List

To protect public health and safety and the environment from potential exposure to disease causing agents, the Environmental Health Division Medical Waste Program regulates the generation, handling, storage, treatment and disposal of medical waste throughout the County.

Date of Government Version: 01/28/2013	Source: Ventura County Resource Management Agency
Date Data Arrived at EDR: 02/01/2013	Telephone: 805-654-2813
Date Made Active in Reports: 03/20/2013	Last EDR Contact: 06/11/2013
Number of Days to Update: 47	Next Scheduled EDR Contact: 08/12/2013
	Data Release Frequency: Quarterly

Underground Tank Closed Sites List

Ventura County Operating Underground Storage Tank Sites (UST)/Underground Tank Closed Sites List.

Date of Government Version: 03/01/2013 Date Data Arrived at EDR: 03/28/2013 Date Made Active in Reports: 05/13/2013 Number of Days to Update: 46 Source: Environmental Health Division Telephone: 805-654-2813 Last EDR Contact: 06/12/2013 Next Scheduled EDR Contact: 09/30/2013 Data Release Frequency: Quarterly

#### YOLO COUNTY:

Underground Storage Tank Comprehensive Facility Report Underground storage tank sites located in Yolo county.

Date of Government Version: 03/25/2013 Date Data Arrived at EDR: 03/29/2013 Date Made Active in Reports: 05/13/2013 Number of Days to Update: 45 Source: Yolo County Department of Health Telephone: 530-666-8646 Last EDR Contact: 06/07/2013 Next Scheduled EDR Contact: 10/07/2013 Data Release Frequency: Annually

## YUBA COUNTY:

CUPA Facility List CUPA facility listing for Yuba County.

> Date of Government Version: 05/24/2013 Date Data Arrived at EDR: 05/24/2013 Date Made Active in Reports: 06/27/2013 Number of Days to Update: 34

Source: Yuba County Environmental Health Department Telephone: 530-749-7523 Last EDR Contact: 05/20/2013 Next Scheduled EDR Contact: 08/19/2013 Data Release Frequency: Varies

## OTHER DATABASE(S)

Depending on the geographic area covered by this report, the data provided in these specialty databases may or may not be complete. For example, the existence of wetlands information data in a specific report does not mean that all wetlands in the area covered by the report are included. Moreover, the absence of any reported wetlands information does not necessarily mean that wetlands do not exist in the area covered by the report.

### CT MANIFEST: Hazardous Waste Manifest Data

Facility and manifest data. Manifest is a document that lists and tracks hazardous waste from the generator through transporters to a tsd facility.

Date of Government Version: 05/20/2013 Date Data Arrived at EDR: 05/21/2013 Date Made Active in Reports: 06/27/2013	Source: Department of Energy & Environmental Protection Telephone: 860-424-3375 Last EDR Contact: 05/21/2013
Number of Days to Update: 37	Next Scheduled EDR Contact: 09/02/2013 Data Release Frequency: Annually
	Data Helease Hequericy. Annually

NJ MANIFEST: Manifest Information Hazardous waste manifest information.	
Date of Government Version: 12/31/2011 Date Data Arrived at EDR: 07/19/2012 Date Made Active in Reports: 08/28/2012 Number of Days to Update: 40	Source: Department of Environmental Protection Telephone: N/A Last EDR Contact: 04/19/2013 Next Scheduled EDR Contact: 07/29/2013 Data Release Frequency: Annually
NY MANIFEST: Facility and Manifest Data Manifest is a document that lists and tracks ha facility.	azardous waste from the generator through transporters to a TSD
Date of Government Version: 02/01/2013 Date Data Arrived at EDR: 02/07/2013 Date Made Active in Reports: 03/15/2013 Number of Days to Update: 36	Source: Department of Environmental Conservation Telephone: 518-402-8651 Last EDR Contact: 05/09/2013 Next Scheduled EDR Contact: 08/19/2013 Data Release Frequency: Annually
PA MANIFEST: Manifest Information Hazardous waste manifest information.	
Date of Government Version: 12/31/2011 Date Data Arrived at EDR: 07/23/2012 Date Made Active in Reports: 09/18/2012 Number of Days to Update: 57	Source: Department of Environmental Protection Telephone: 717-783-8990 Last EDR Contact: 04/23/2013 Next Scheduled EDR Contact: 08/05/2013 Data Release Frequency: Annually
RI MANIFEST: Manifest information Hazardous waste manifest information	
Date of Government Version: 12/31/2011 Date Data Arrived at EDR: 06/22/2012 Date Made Active in Reports: 07/31/2012 Number of Days to Update: 39	Source: Department of Environmental Management Telephone: 401-222-2797 Last EDR Contact: 05/28/2013 Next Scheduled EDR Contact: 09/09/2013 Data Release Frequency: Annually
WI MANIFEST: Manifest Information Hazardous waste manifest information.	
Date of Government Version: 12/31/2011 Date Data Arrived at EDR: 07/19/2012 Date Made Active in Reports: 09/27/2012 Number of Days to Update: 70	Source: Department of Natural Resources Telephone: N/A Last EDR Contact: 06/14/2013 Next Scheduled EDR Contact: 09/30/2013 Data Release Frequency: Annually

Oil/Gas Pipelines: This data was obtained by EDR from the USGS in 1994. It is referred to by USGS as GeoData Digital Line Graphs from 1:100,000-Scale Maps. It was extracted from the transportation category including some oil, but primarily gas pipelines.

Electric Power Transmission Line Data

Source: Rextag Strategies Corp.

Telephone: (281) 769-2247

U.S. Electric Transmission and Power Plants Systems Digital GIS Data

Sensitive Receptors: There are individuals deemed sensitive receptors due to their fragile immune systems and special sensitivity to environmental discharges. These sensitive receptors typically include the elderly, the sick, and children. While the location of all sensitive receptors cannot be determined, EDR indicates those buildings and facilities - schools, daycares, hospitals, medical centers, and nursing homes - where individuals who are sensitive receptors are likely to be located.

AHA Hospitals:

Source: American Hospital Association, Inc.

Telephone: 312-280-5991

The database includes a listing of hospitals based on the American Hospital Association's annual survey of hospitals.

Medical Centers: Provider of Services Listing Source: Centers for Medicare & Medicaid Services Telephone: 410-786-3000 A listing of hospitals with Medicare provider number, produced by Centers of Medicare & Medicaid Services, a federal agency within the U.S. Department of Health and Human Services. Nursing Homes Source: National Institutes of Health Telephone: 301-594-6248 Information on Medicare and Medicaid certified nursing homes in the United States. Public Schools Source: National Center for Education Statistics Telephone: 202-502-7300 The National Center for Education Statistics' primary database on elementary and secondary public education in the United States. It is a comprehensive, annual, national statistical database of all public elementary and secondary schools and school districts, which contains data that are comparable across all states. **Private Schools** Source: National Center for Education Statistics Telephone: 202-502-7300 The National Center for Education Statistics' primary database on private school locations in the United States. Daycare Centers: Licensed Facilities Source: Department of Social Services Telephone: 916-657-4041

Flood Zone Data: This data, available in select counties across the country, was obtained by EDR in 2003 & 2011 from the Federal Emergency Management Agency (FEMA). Data depicts 100-year and 500-year flood zones as defined by FEMA.

NWI: National Wetlands Inventory. This data, available in select counties across the country, was obtained by EDR in 2002 and 2005 from the U.S. Fish and Wildlife Service.

Scanned Digital USGS 7.5' Topographic Map (DRG)

Source: United States Geologic Survey

A digital raster graphic (DRG) is a scanned image of a U.S. Geological Survey topographic map. The map images are made by scanning published paper maps on high-resolution scanners. The raster image is georeferenced and fit to the Universal Transverse Mercator (UTM) projection.

## STREET AND ADDRESS INFORMATION

© 2010 Tele Atlas North America, Inc. All rights reserved. This material is proprietary and the subject of copyright protection and other intellectual property rights owned by or licensed to Tele Atlas North America, Inc. The use of this material is subject to the terms of a license agreement. You will be held liable for any unauthorized copying or disclosure of this material.

# **GEOCHECK ®- PHYSICAL SETTING SOURCE ADDENDUM**

## TARGET PROPERTY ADDRESS

INTEGRAL DAISY AVENUE 4747 DAISY AVENUE LONG BEACH, CA 90805

## TARGET PROPERTY COORDINATES

Latitude (North):	33.8417 - 33° 50' 30.12"
Longitude (West):	118.2009 - 118 [°] 12' 3.24"
Universal Tranverse Mercator:	Zone 11
UTM X (Meters):	388888.6
UTM Y (Meters):	3745058.8
Elevation:	40 ft. above sea level

## USGS TOPOGRAPHIC MAP

Target Property Map:	33118-G2 LONG BEACH (DIGITAL), CA
Most Recent Revision:	1964

EDR's GeoCheck Physical Setting Source Addendum is provided to assist the environmental professional in forming an opinion about the impact of potential contaminant migration.

Assessment of the impact of contaminant migration generally has two principal investigative components:

- 1. Groundwater flow direction, and
- 2. Groundwater flow velocity.

Groundwater flow direction may be impacted by surface topography, hydrology, hydrogeology, characteristics of the soil, and nearby wells. Groundwater flow velocity is generally impacted by the nature of the geologic strata.

## **GROUNDWATER FLOW DIRECTION INFORMATION**

Groundwater flow direction for a particular site is best determined by a qualified environmental professional using site-specific well data. If such data is not reasonably ascertainable, it may be necessary to rely on other sources of information, such as surface topographic information, hydrologic information, hydrogeologic data collected on nearby properties, and regional groundwater flow information (from deep aquifers).

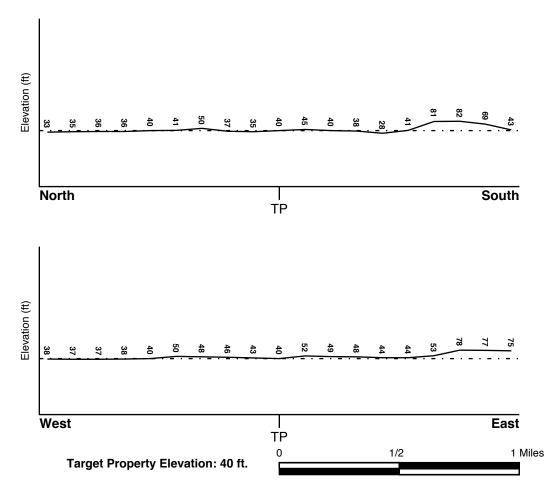
## **TOPOGRAPHIC INFORMATION**

Surface topography may be indicative of the direction of surficial groundwater flow. This information can be used to assist the environmental professional in forming an opinion about the impact of nearby contaminated properties or, should contamination exist on the target property, what downgradient sites might be impacted.

## TARGET PROPERTY TOPOGRAPHY

General Topographic Gradient: General WNW

## SURROUNDING TOPOGRAPHY: ELEVATION PROFILES



Source: Topography has been determined from the USGS 7.5' Digital Elevation Model and should be evaluated on a relative (not an absolute) basis. Relative elevation information between sites of close proximity should be field verified.

## HYDROLOGIC INFORMATION

Surface water can act as a hydrologic barrier to groundwater flow. Such hydrologic information can be used to assist the environmental professional in forming an opinion about the impact of nearby contaminated properties or, should contamination exist on the target property, what downgradient sites might be impacted.

Refer to the Physical Setting Source Map following this summary for hydrologic information (major waterways and bodies of water).

#### FEMA FLOOD ZONE

Ν

Target Property County LOS ANGELES, CA	FEMA Flood <u>Electronic Data</u> YES - refer to the Overview Map and Detail Map
Flood Plain Panel at Target Property:	06037C - FEMA DFIRM Flood data
Additional Panels in search area:	Not Reported
NATIONAL WETLAND INVENTORY	NWI Electronic
NWI Quad at Target Property NORTH LONG BEACH (OE)	<u>Data Coverage</u> YES - refer to the Overview Map and Detail Map

## HYDROGEOLOGIC INFORMATION

Hydrogeologic information obtained by installation of wells on a specific site can often be an indicator of groundwater flow direction in the immediate area. Such hydrogeologic information can be used to assist the environmental professional in forming an opinion about the impact of nearby contaminated properties or, should contamination exist on the target property, what downgradient sites might be impacted.

Site-Specific Hydrogeological Data*:

Search Radius:	0	1.25 miles
Status:		Not found

## **AQUIFLOW**®

Search Radius: 1.000 Mile.

EDR has developed the AQUIFLOW Information System to provide data on the general direction of groundwater flow at specific points. EDR has reviewed reports submitted by environmental professionals to regulatory authorities at select sites and has extracted the date of the report, groundwater flow direction as determined hydrogeologically, and the depth to water table.

	LOCATION	GENERAL DIRECTION
MAP ID	FROM TP	GROUNDWATER FLOW
13	1/2 - 1 Mile NNE	SW

For additional site information, refer to Physical Setting Source Map Findings.

## **GROUNDWATER FLOW VELOCITY INFORMATION**

Groundwater flow velocity information for a particular site is best determined by a qualified environmental professional using site specific geologic and soil strata data. If such data are not reasonably ascertainable, it may be necessary to rely on other sources of information, including geologic age identification, rock stratigraphic unit and soil characteristics data collected on nearby properties and regional soil information. In general, contaminant plumes move more quickly through sandy-gravelly types of soils than silty-clayey types of soils.

## **GEOLOGIC INFORMATION IN GENERAL AREA OF TARGET PROPERTY**

Geologic information can be used by the environmental professional in forming an opinion about the relative speed at which contaminant migration may be occurring.

## **ROCK STRATIGRAPHIC UNIT**

## **GEOLOGIC AGE IDENTIFICATION**

Era:	Cenozoic Category	: Stratifed Sequence			
System:	Quaternary				
Series:	Quaternary				
Code:	Q (decoded above as Era, System & Series)				

Geologic Age and Rock Stratigraphic Unit Source: P.G. Schruben, R.E. Arndt and W.J. Bawiec, Geology of the Conterminous U.S. at 1:2,500,000 Scale - a digital representation of the 1974 P.B. King and H.M. Beikman Map, USGS Digital Data Series DDS - 11 (1994).

## DOMINANT SOIL COMPOSITION IN GENERAL AREA OF TARGET PROPERTY

The U.S. Department of Agriculture's (USDA) Soil Conservation Service (SCS) leads the National Cooperative Soil Survey (NCSS) and is responsible for collecting, storing, maintaining and distributing soil survey information for privately owned lands in the United States. A soil map in a soil survey is a representation of soil patterns in a landscape. Soil maps for STATSGO are compiled by generalizing more detailed (SSURGO) soil survey maps. The following information is based on Soil Conservation Service STATSGO data.

Soil Component Name:	URBAN LAND			
Soil Surface Texture:	variable			
Hydrologic Group:	Not reported			
Soil Drainage Class:	Not reported			
Hydric Status: Soil does not meet the requirements for a hydric soil.				
Corrosion Potential - Uncoated Steel:	Not Reported			
Depth to Bedrock Min:	> 10 inches			

Depth to Bedrock Max: > 10 inches

Soil Layer Information								
	Boundary			Classification				
Layer	Upper	Lower	Soil Texture Class	AASHTO Group		Permeability Rate (in/hr)	Soil Reaction (pH)	
1	0 inches	6 inches	variable	Not reported	Not reported	Max: 0.00 Min: 0.00	Max: 0.00 Min: 0.00	

## OTHER SOIL TYPES IN AREA

Based on Soil Conservation Service STATSGO data, the following additional subordinant soil types may appear within the general area of target property.

Soil Surface Textures:	loam clay silt loam loamy sand sandy loam fine sand clay loam gravelly - sandy loam coarse sand gravelly - sand sand
Surficial Soil Types:	loam clay silt loam loamy sand sandy loam fine sand clay loam gravelly - sandy loam coarse sand gravelly - sand sand
Shallow Soil Types:	fine sandy loam gravelly - loam sand silty clay
Deeper Soil Types:	stratified clay loam silty clay loam gravelly - sandy loam coarse sand sand weathered bedrock very fine sandy loam

## **GEOCHECK[®] - PHYSICAL SETTING SOURCE SUMMARY**

#### LOCAL / REGIONAL WATER AGENCY RECORDS

EDR Local/Regional Water Agency records provide water well information to assist the environmental professional in assessing sources that may impact ground water flow direction, and in forming an opinion about the impact of contaminant migration on nearby drinking water wells.

#### WELL SEARCH DISTANCE INFORMATION

DATABASE	SEARCH DISTANCE (miles)
Federal USGS	1.000
Federal FRDS PWS	Nearest PWS within 1 mile
State Database	1.000

#### FEDERAL USGS WELL INFORMATION

MAP ID	WELL ID	LOCATION FROM TP
1	USGS40000138547	0 - 1/8 Mile ENE
A2	USGS40000138581	1/2 - 1 Mile North
A3	USGS40000138580	1/2 - 1 Mile North
A4	USGS40000138583	1/2 - 1 Mile North
A5	USGS40000138582	1/2 - 1 Mile North
A6	USGS40000138578	1/2 - 1 Mile North
A7	USGS40000138579	1/2 - 1 Mile North
12	USGS40000138518	1/2 - 1 Mile SW

#### FEDERAL FRDS PUBLIC WATER SUPPLY SYSTEM INFORMATION

		LOCATION
MAP ID	WELL ID	FROM TP
No DWS System Found		

No PWS System Found

Note: PWS System location is not always the same as well location.

#### STATE DATABASE WELL INFORMATION

MAP ID	WELL ID	LOCATION FROM TP
A8	14223	1/2 - 1 Mile North
A9	5343	1/2 - 1 Mile North
A10	CADW50000003545	1/2 - 1 Mile North
A11	CADW50000003546	1/2 - 1 Mile North

#### OTHER STATE DATABASE INFORMATION

#### STATE OIL/GAS WELL INFORMATION

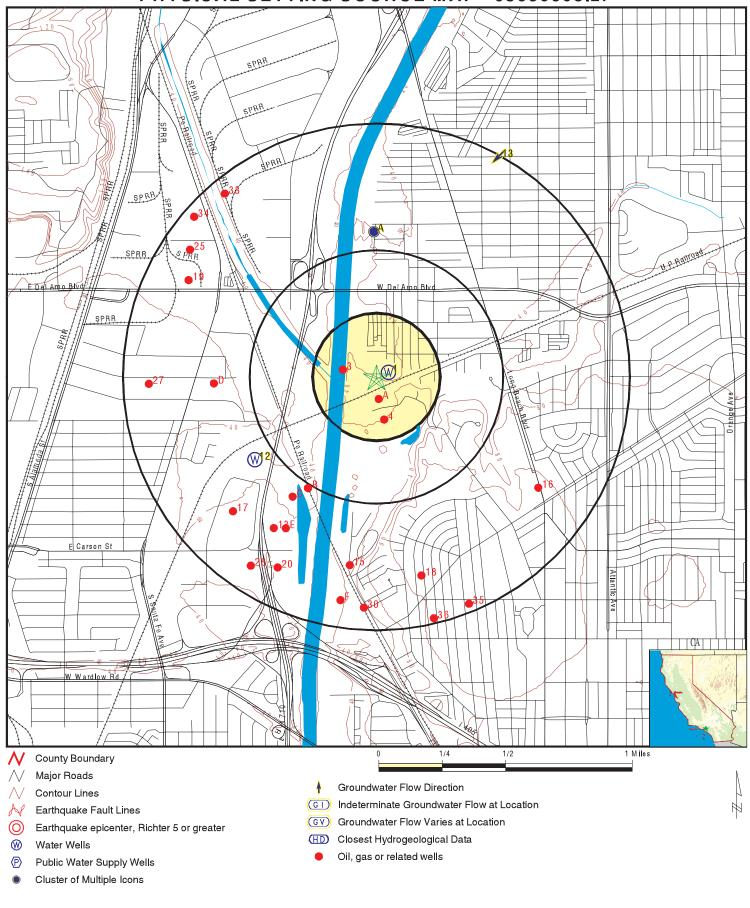
MAP ID	WELL ID	LOCATION FROM TP
A1	CAOG9A000019538	0 - 1/8 Mile South
A2	CAOG9A000019526	0 - 1/8 Mile South
3	CAOG9A000019569	1/8 - 1/4 Mile WNW
4	CAOG9A000019511	1/8 - 1/4 Mile South

## **GEOCHECK[®] - PHYSICAL SETTING SOURCE SUMMARY**

#### STATE OIL/GAS WELL INFORMATION

MAP ID	WELL ID	LOCATION FROM TP
B5	CAOG9A000019375	1/4 - 1/2 Mile SSW
B6	CAOG9A000019360	1/2 - 1 Mile SSW
B7	CAOG9A000019358	1/2 - 1 Mile SSW
C8	CAOG9A000019355	1/2 - 1 Mile SSW
C9	CAOG9A000019357	1/2 - 1 Mile SW
D10	CAOG9A000019545	1/2 - 1 Mile West
E11	CAOG9A000019295	1/2 - 1 Mile SSW
D12	CAOG9A000019559	1/2 - 1 Mile West
13	CAOG9A000019286	1/2 - 1 Mile SW
E14	CAOG9A000019279	1/2 - 1 Mile SSW
15	CAOG9A000019229	1/2 - 1 Mile South
16	CAOG9A000019362	1/2 - 1 Mile SE
17	CAOG9A000019320	1/2 - 1 Mile SW
18	CAOG9A000019202	1/2 - 1 Mile SSE
19	CAOG9A000019711	1/2 - 1 Mile WNW
20	CAOG9A000019219	1/2 - 1 Mile SSW
F21	CAOG9A000019186	1/2 - 1 Mile South
F22	CAOG9A000019183	1/2 - 1 Mile South
F23	CAOG9A000019184	1/2 - 1 Mile South
F24	CAOG9A000019177	1/2 - 1 Mile South
25	CAOG9A000019751	1/2 - 1 Mile NW
26	CAOG9A000019228	1/2 - 1 Mile SSW
27	CAOG9A000019547	1/2 - 1 Mile West
F28	CAOG9A000019166	1/2 - 1 Mile South
F29	CAOG9A000019163	1/2 - 1 Mile South
30	CAOG9A000019160	1/2 - 1 Mile South
F31	CAOG9A000019161	1/2 - 1 Mile South
F32	CAOG9A000019128	1/2 - 1 Mile South
33	CAOG9A000019790	1/2 - 1 Mile NW
34	CAOG9A000019773	1/2 - 1 Mile NW
35	CAOG9A000019165	1/2 - 1 Mile SSE
36	CAOG9A000019118	1/2 - 1 Mile SSE

## PHYSICAL SETTING SOURCE MAP - 03650608.2r



ADDRESS:	Integral Daisy Avenue 4747 Daisy Avenue Long Beach CA 90805 33.8417 / 118.2009	INQUIRY #:	Haley & Aldrich, Inc. David Schlotterbeck 03650608.2r June 27, 2013 5:48 pm
		0	+ @ 2012 EDD   ++ @ 2010 Tele Alles Del 07/2000

Distance			D. I.I.	
Elevation			Database	EDR ID Numbe
l ENE ) - 1/8 Mile			FED USGS	USGS4000013854
Lower				
Org. Identifier:	USGS-CA			
Formal name:	USGS California Water Science (	Center		
Monloc Identifier:	USGS-335031118115701			
Monloc name:	004S013W12E001S			
Monloc type:	Well			
Monloc desc:	Not Reported			
Huc code:	18070104	Drainagearea value:	Not Reported	
Drainagearea Units:	Not Reported	Contrib drainagearea:	Not Reported	
Contrib drainagearea units:	Not Reported	Latitude:	33.8419611	
Longitude:	-118.2000697	Sourcemap scale:	24000	
Horiz Acc measure:	1	Horiz Acc measure units:	seconds	
Horiz Collection method:	Interpolated from map			
Horiz coord refsys:	NAD83	Vert measure val:	Not Reported	
Vert measure units:	Not Reported	Vertacc measure val:	Not Reported	
Vert accmeasure units:	Not Reported			
Vertcollection method:	Not Reported			
Vert coord refsys:	Not Reported	Countrycode:	US	
Aquifername:	California Coastal Basin aquifers			
Formation type:	Not Reported			
Aquifer type:	Not Reported			
Construction date:	Not Reported	Welldepth:	376	
Welldepth units:	ft	Wellholedepth:	378	
Wellholedepth units:	ft			
	er of Measurements: 0			
Ground-water levels, Numb				
42				
A2 North			FED USGS	USGS4000013858
A2 North I/2 - 1 Mile			FED USGS	USGS4000013858
A2 North I/2 - 1 Mile Higher	USGS-CA		FED USGS	USGS4000013858
A2 North I/2 - 1 Mile		Center	FED USGS	USGS4000013858
A2 North I/2 - 1 Mile Higher Org. Identifier:	USGS-CA	Center	FED USGS	USGS4000013858
A2 North I/2 - 1 Mile Higher Org. Identifier: Formal name:	USGS-CA USGS California Water Science (	Center	FED USGS	USGS4000013858
A2 North /2 - 1 Mile Higher Org. Identifier: Formal name: Monloc Identifier:	USGS-CA USGS California Water Science ( USGS-335100118120404	Center	FED USGS	USGS4000013858
A2 North I/2 - 1 Mile Higher Org. Identifier: Formal name: Monloc Identifier: Monloc name:	USGS-CA USGS California Water Science ( USGS-335100118120404 004S013W01N006S	Center	FED USGS	USGS4000013858
A2 North //2 - 1 Mile Higher Org. Identifier: Formal name: Monloc Identifier: Monloc name: Monloc name: Monloc type:	USGS-CA USGS California Water Science ( USGS-335100118120404 004S013W01N006S Well	Center Drainagearea value:	FED USGS	USGS4000013858
A2 North //2 - 1 Mile Higher Org. Identifier: Formal name: Monloc Identifier: Monloc name: Monloc name: Monloc type: Monloc desc:	USGS-CA USGS California Water Science ( USGS-335100118120404 004S013W01N006S Well Not Reported			USGS4000013858
A2 North //2 - 1 Mile Higher Org. Identifier: Formal name: Monloc Identifier: Monloc name: Monloc name: Monloc type: Monloc desc: Huc code:	USGS-CA USGS California Water Science ( USGS-335100118120404 004S013W01N006S Well Not Reported Not Reported Not Reported Not Reported	Drainagearea value:	Not Reported	USGS4000013858
A2 North I/2 - 1 Mile Higher Org. Identifier: Formal name: Monloc Identifier: Monloc name: Monloc name: Monloc type: Monloc desc: Huc code: Drainagearea Units:	USGS-CA USGS California Water Science ( USGS-335100118120404 004S013W01N006S Well Not Reported Not Reported Not Reported Not Reported	Drainagearea value: Contrib drainagearea:	Not Reported Not Reported	USGS4000013858
A2 North I/2 - 1 Mile Higher Org. Identifier: Formal name: Monloc Identifier: Monloc name: Monloc name: Monloc type: Monloc desc: Huc code: Drainagearea Units: Contrib drainagearea units:	USGS-CA USGS California Water Science ( USGS-335100118120404 004S013W01N006S Well Not Reported Not Reported Not Reported Not Reported Not Reported	Drainagearea value: Contrib drainagearea: Latitude:	Not Reported Not Reported 33.85	USGS4000013858
A2 North I/2 - 1 Mile Higher Org. Identifier: Formal name: Monloc Identifier: Monloc name: Monloc name: Monloc type: Monloc desc: Huc code: Drainagearea Units: Contrib drainagearea units: Longitude:	USGS-CA USGS California Water Science ( USGS-335100118120404 004S013W01N006S Well Not Reported Not Reported Not Reported Not Reported Not Reported -118.201111	Drainagearea value: Contrib drainagearea: Latitude: Sourcemap scale: Horiz Acc measure units:	Not Reported Not Reported 33.85 24000	USGS4000013858
A2 North I/2 - 1 Mile Higher Org. Identifier: Formal name: Monloc Identifier: Monloc name: Monloc name: Monloc type: Monloc desc: Huc code: Drainagearea Units: Contrib drainagearea units: Longitude: Horiz Acc measure:	USGS-CA USGS California Water Science ( USGS-335100118120404 004S013W01N006S Well Not Reported Not Reported Not Reported Not Reported -118.201111 .5	Drainagearea value: Contrib drainagearea: Latitude: Sourcemap scale: Horiz Acc measure units:	Not Reported Not Reported 33.85 24000	USGS4000013858
A2 North //2 - 1 Mile Higher Org. Identifier: Formal name: Monloc Identifier: Monloc name: Monloc name: Monloc type: Monloc desc: Huc code: Drainagearea Units: Contrib drainagearea units: Longitude: Horiz Acc measure: Horiz Collection method:	USGS-CA USGS California Water Science ( USGS-335100118120404 004S013W01N006S Well Not Reported Not Reported Not Reported Not Reported -118.201111 .5 Global positioning system (GPS),	Drainagearea value: Contrib drainagearea: Latitude: Sourcemap scale: Horiz Acc measure units: uncorrected	Not Reported Not Reported 33.85 24000 seconds	USGS4000013858
A2 North //2 - 1 Mile Higher Org. Identifier: Formal name: Monloc Identifier: Monloc name: Monloc type: Monloc desc: Huc code: Drainagearea Units: Contrib drainagearea units: Longitude: Horiz Acc measure: Horiz Collection method: Horiz coord refsys:	USGS-CA USGS California Water Science ( USGS-335100118120404 004S013W01N006S Well Not Reported Not Reported Not Reported Not Reported -118.201111 .5 Global positioning system (GPS), NAD83	Drainagearea value: Contrib drainagearea: Latitude: Sourcemap scale: Horiz Acc measure units: uncorrected Vert measure val:	Not Reported Not Reported 33.85 24000 seconds 42	USGS4000013858
A2 North //2 - 1 Mile Higher Org. Identifier: Formal name: Monloc Identifier: Monloc name: Monloc type: Monloc desc: Huc code: Drainagearea Units: Contrib drainagearea units: Longitude: Horiz Acc measure: Horiz Collection method: Horiz coord refsys: Vert measure units:	USGS-CA USGS California Water Science ( USGS-335100118120404 004S013W01N006S Well Not Reported Not Reported Not Reported Not Reported -118.201111 .5 Global positioning system (GPS), NAD83 feet	Drainagearea value: Contrib drainagearea: Latitude: Sourcemap scale: Horiz Acc measure units: uncorrected Vert measure val: Vertacc measure val:	Not Reported Not Reported 33.85 24000 seconds 42	USGS4000013858
A2 North I/2 - 1 Mile Higher Org. Identifier: Formal name: Monloc Identifier: Monloc name: Monloc type: Monloc desc: Huc code: Drainagearea Units: Contrib drainagearea units: Longitude: Horiz Acc measure: Horiz Collection method: Horiz coord refsys: Vert measure units: Vert accmeasure units:	USGS-CA USGS California Water Science ( USGS-335100118120404 004S013W01N006S Well Not Reported Not Reported Not Reported Not Reported -118.201111 .5 Global positioning system (GPS), NAD83 feet feet	Drainagearea value: Contrib drainagearea: Latitude: Sourcemap scale: Horiz Acc measure units: uncorrected Vert measure val: Vertacc measure val:	Not Reported Not Reported 33.85 24000 seconds 42	USGS4000013858
A2 North I/2 - 1 Mile Higher Org. Identifier: Formal name: Monloc Identifier: Monloc name: Monloc type: Monloc desc: Huc code: Drainagearea Units: Contrib drainagearea units: Longitude: Horiz Acc measure: Horiz Collection method: Horiz coord refsys: Vert measure units: Vert accmeasure units: Vert accmeasure units:	USGS-CA USGS California Water Science ( USGS-335100118120404 004S013W01N006S Well Not Reported Not Reported Not Reported -118.201111 .5 Global positioning system (GPS), NAD83 feet feet Interpolated from topographic ma	Drainagearea value: Contrib drainagearea: Latitude: Sourcemap scale: Horiz Acc measure units: uncorrected Vert measure val: Vertacc measure val:	Not Reported Not Reported 33.85 24000 seconds 42 2.5	USGS4000013858

Aquifer type Construction Welldepth un Wellholedep	i date: nits:	Not Reported 19991113 ft ft	Wellder Wellhol	oth: edepth:		300 1118	3		
	Feet below	er of Measurements: 22 Feet to		<b>D</b> .	Feet be		Feet to		
Date	Surface	Sealevel		Date	Surface		Sealevel		
2002-09-29	57.65			2002-07-07	55.97				
2002-06-26	55.45			2002-05-28	54.04				
2002-03-13	52.67			2002-02-13	52.65				
2001-12-26	53.17			2001-11-10	55.11				
2001-09-28	55.53			2001-06-26	53.65				
2001-06-05 2001-01-03	52.62 52.20			2001-03-29 2000-11-17	50.83 53.61				
2000-11-10	53.85			2000-09-27	56.02				
2000-08-01	55.17			2000-07-05	54.12				
2000-04-04	51.09			2000-03-29	50.89				
2000-03-07	51.13			2000-02-07	52.5				
A3 North 1/2 - 1 Mile Higher							FED USGS	USGS400001385	80
Org. Identifie	er:	USGS-CA							
Formal name		USGS California Water Science	Center						
Monloc Iden		USGS-335100118120403							
Monloc nam		004S013W01N005S							
Monloc type Monloc desc		Well Not Reported							
Huc code:		Not Reported	Drainac	gearea value:		Not	Reported		
Drainageare	a Units:	Not Reported	-	drainagearea	:		Reported		
	nagearea units:	•	Latitude	-		33.8			
Longitude:		-118.201111	Source	map scale:		2400	00		
Horiz Acc m		.5		cc measure ur	nits:	seco	onds		
	tion method:	Global positioning system (GPS),				40			
Horiz coord Vert measur	•	NAD83 feet		easure val: : measure val:		42 2.5			
Vert accmea		feet	Vendee	measure var.		2.5			
Vertcollectio		Interpolated from topographic ma	ıp						
Vert coord re	efsys:	NGVD29	Country	/code:		US			
Aquifername		California Coastal Basin aquifers							
Formation ty	•	Not Reported							
Aquifer type: Construction		Not Reported 19991113	Wellder	ath .		470			
Welldepth ur		ft		edepth:		1118	2		
Wellholedep		ft	VVCIIIO	coopin.			5		
Ground	ar lovala Nursh	or of Magauramenta: 02							
Ground-wate	Feet below	er of Measurements: 23 Feet to			Feet be	low	Feet to		
Date	Surface	Sealevel		Date	Surface		Sealevel		
2002-09-29	86.29			2002-07-07	86.78				
2002-09-29	86.89			2002-07-07	86.09				
2002-03-13				2002-02-13					

2002-03-13 85.15

2001-12-26 86.63

2001-09-28 90.79

2002-02-13 85.82

2001-11-10 88.77

2001-06-26 90.79

	Feet below	Feet to		Feet below	Feet to
Date	Surface	Sealevel	Date	Surface	Sealeve
2001-06-05	90.04		2001-03-29	89.68	
2001-01-03	103.74		2000-11-17	106.12	
2000-11-10	106.25		2000-09-27	109.60	
2000-08-01	116.95		2000-07-05	116.81	
2000-04-04	113.85		2000-03-29	113.54	
2000-03-09	105.09		2000-03-07	105.00	
2000-02-07	108.6				

# A4 North 1/2 - 1 Mile Higher

FED USGS USGS40000138583

5			
Org. Identifier:	USGS-CA		
Formal name:	USGS California Water Science	Center	
Monloc Identifier:	USGS-335100118120406		
Monloc name:	004S013W01N008S		
Monloc type:	Well		
Monloc desc:	Not Reported		
Huc code:	Not Reported	Drainagearea value:	Not Reported
Drainagearea Units:	Not Reported	Contrib drainagearea:	Not Reported
Contrib drainagearea units:	Not Reported	Latitude:	33.85
Longitude:	-118.201111	Sourcemap scale:	24000
Horiz Acc measure:	.5	Horiz Acc measure units:	seconds
Horiz Collection method:	Global positioning system (GPS),	uncorrected	
Horiz coord refsys:	NAD83	Vert measure val:	42
Vert measure units:	feet	Vertacc measure val:	2.5
Vert accmeasure units:	feet		
Vertcollection method:	Interpolated from topographic ma	ip	
Vert coord refsys:	NGVD29	Countrycode:	US
Aquifername:	California Coastal Basin aquifers		
Formation type:	Not Reported		
Aquifer type:	Not Reported		
Construction date:	19991113	Welldepth:	115
Welldepth units:	ft	Wellholedepth:	1118
Wellholedepth units:	ft		

#### Ground-water levels, Number of Measurements: 22

_	Feet below	Feet to		_	Feet below	Feet to
Date	Surface	Sealevel		Date	Surface	Sealevel
2002-09-29	44.33			2002-07-07	43.31	
2002-06-26	43.33			2002-05-28	42.84	
2002-03-13	42.32			2002-02-13	42.33	
2001-12-26	42.69			2001-11-10	43.28	
2001-09-28	42.75			2001-06-26	41.68	
2001-06-05	41.56			2001-03-29	40.83	
2001-01-03	42.09			2000-11-17	42.22	
2000-11-10	42.13			2000-09-27	42.45	
2000-08-01	41.76			2000-07-05	41.51	
2000-04-04	41.19			2000-03-29	41.03	
2000-03-07	41.42			2000-02-07	41.9	

Map ID Direction								
Distance Elevation							Database	EDR ID Number
A5 North 1/2 - 1 Mil Higher	e						FED USGS	USGS40000138582
Org. Ide			USGS-CA USGS California Water Science (	Contor				
Formal	Identifier:		USGS-335100118120405	Jentei				
Monioc			004S013W01N007S					
Monloc			Well					
Monloc	••		Not Reported					
Huc coo	de:		Not Reported	Drainag	jearea value:		Not Reported	
Drainag	gearea Units	s:	Not Reported	Contrib	drainagearea:		Not Reported	
Contrib	drainagear	ea units:	Not Reported	Latitude	e:		33.85	
Longitu	de:		-118.201111	Source	map scale:		24000	
Horiz A	cc measure	e:	.5	Horiz A	cc measure un	nits:	seconds	
Horiz C	collection me	ethod:	Global positioning system (GPS),	, uncorre	cted			
Horiz co	oord refsys:		NAD83	Vert me	easure val:		42	
Vert me	easure units	5:	feet	Vertacc	measure val:		2.5	
	cmeasure u		feet					
	lection meth	nod:	Interpolated from topographic ma	•				
	ord refsys:		NGVD29	Country	/code:		US	
Aquifer			California Coastal Basin aquifers					
	ion type:		Not Reported					
Aquifer	•••		Not Reported					
	uction date:		19991113	Wellder			180	
	oth units:	<u>.</u> .	ft #	Wellhol	edepth:		1118	
vveimor	edepth unit	S.	ft					
Ground			er of Measurements: 22					
			Feet to			Feet be		
Date	Surfa		Sealevel		Date	Surface		
	9-29 46.50				2002-07-07			
2002-06 2002-03						44.56 43.80		
	2-26 44.18				2002-02-13			
2001-09						43.58		
2001-06					2001-03-29			
	1-03 42.0				2000-11-17			
2000-1					2000-09-27			
2000-08					2000-07-05	43.46		
2000-04					2000-03-29	42.41		
2000-03	3-07 42.8	0			2000-02-07	43.3		
A6 North 1/2 - 1 Mil	•						FED USGS	USGS40000138578
Higher	-							
- -			11000 04					
Org. Ide			USGS-CA	<b>O</b> a in <b>t</b> a in				
Formal			USGS California Water Science (	Jenter				
	Identifier:		USGS-335100118120401 004S013W01N003S					
Monloc Monloc			Well					
Monloc			Not Reported					
Huc co			Not Reported	Drainac	gearea value:		Not Reported	
	gearea Units	s.	Not Reported	-	drainagearea:		Not Reported	
			Not Reported	Latitude	0		33.85	
Longitu			-118.201111		map scale:		24000	
5,0								

Horiz Acc measure: Horiz Collection method:	.5 Global positioning system (GPS)	Horiz Acc measure units:	seconds
Horiz coord refsys:	NAD83	Vert measure val:	42
Vert measure units:	feet	Vertacc measure val:	2.5
Vert accmeasure units:	feet		
Vertcollection method:	Interpolated from topographic ma	ар	
Vert coord refsys:	NGVD29	Countrycode:	US
Aquifername:	California Coastal Basin aquifers		
Formation type:	Not Reported		
Aquifer type:	Not Reported		
Construction date:	19991113	Welldepth:	1090
Welldepth units:	ft	Wellholedepth:	1118
Wellholedepth units:	ft		

#### Ground-water levels, Number of Measurements: 24

Date	Feet below Surface	Feet to Sealevel		Date	Feet below Surface	Feet to Sealevel
2002-09-29	142.26			2002-07-07	132.07	
2002-06-26 2002-03-13	128.97 75.17			2002-05-28 2002-02-13		
2001-12-26 2001-09-28	85.50 140.17			2001-11-10 2001-06-26	95.23 125.62	
2001-06-05 2001-01-03	115.50 79.65			2001-03-29 2000-11-17	66.28 92.76	
2000-11-10 2000-08-01	92.45 134.76			2000-09-27 2000-07-05	140.67 127.37	
2000-04-04	58.19			2000-03-29	58.35	
2000-03-09 2000-01-07	62.50 81.8			2000-02-03 2000-01-06	68.8 160.9	

# A7 North 1/2 - 1 Mile Higher

Org. Identifier: Formal name: Monloc Identifier: Monloc name: Monloc type:	USGS-CA USGS California Water Science C USGS-335100118120402 004S013W01N004S Well	Center	
Monloc desc:	Not Reported		
Huc code:	Not Reported	Drainagearea value:	Not Reported
Drainagearea Units:	Not Reported	Contrib drainagearea:	Not Reported
Contrib drainagearea units:	Not Reported	Latitude:	33.85
Longitude:	-118.201111	Sourcemap scale:	24000
Horiz Acc measure:	.5	Horiz Acc measure units:	seconds
Horiz Collection method:	Global positioning system (GPS),	uncorrected	
Horiz coord refsys:	NAD83	Vert measure val:	42
Vert measure units:	feet	Vertacc measure val:	2.5
Vert accmeasure units:	feet		
Vertcollection method:	Interpolated from topographic ma	р	
Vert coord refsys:	NGVD29	Countrycode:	US
Aquifername:	California Coastal Basin aquifers		
Formation type:	Not Reported		

FED USGS USGS40000138579

Aquifer type: Construction date: Welldepth units: Wellholedepth units:	Not Reported 19991113 ft ft	Welldepth: Wellholedepth:	740 111		
,	mber of Measurements: 22			<b>-</b>	
Feet below Date Surface	v Feet to Sealevel	Date	Feet below Surface	Feet to Sealevel	
2002-09-29 96.00 2002-06-26 89.57		 2002-07-07 2002-05-28	91.54 84.07		
2002-03-13 77.60 2001-12-26 79.56 2001-09-28 93.76		2002-02-13 2001-11-10 2001-06-26	85.15		
2001-06-05 84.03 2001-01-03 79.02		2001-03-29 2000-11-17 2000-00-27	84.64		
2000-11-10 85.89 2000-08-01 95.26 2000-04-04 74.60		2000-09-27 2000-07-05 2000-03-29	91.86 73.12		
2000-01-08 87.1		2000-01-06	116.4		
A8 North 1/2 - 1 Mile Higher				CA WELLS	14223
Water System Information Prime Station Code: FRDS Number:	n: 1910033-021 1910033021	User ID: County:	4TH Los Angele		
District Number: Water Type: Source Lat/Long: Source Name:	07 Well/Groundwater 335100.0 1181200.0 WELL 72-A	Station Type: Well Status: Precision:	WELL/AME Active Raw	BNT/MUN/INTA	ΚE
System Number: System Name: Organization That Opera	1910033 DOMINGUEZ WATER CORP ates System: P.O. BOX 9351 LONG BEACH, CA 90810				
Pop Served: Area Served:	100000 Not Reported	Connections:	32000		
A9 North 1/2 - 1 Mile				CA WELLS	5343
Higher					
Water System Information Prime Station Code: FRDS Number: District Number: Water Type: Source Lat/Long: Source Name: System Number: System Name: Organization That Opera	04S/13W-02B01 S 1910033016 07 Well/Groundwater 335100.0 1181200.0 WELL 72 - DESTROYED 1910033 DOMINGUEZ WATER CORP	User ID: County: Station Type: Well Status: Precision:	4TH Los Angele WELL/AME Destroyed Undefined	es BNT/MUN/INTAł	(E/SUPPLY
Pop Served: Area Served:	P.O. BOX 9351 LONG BEACH, CA 90810 100000 Not Reported	Connections:	32000		

Sample Collected: Chemical:	02/09/2011 TOTAL ORGANIC CARBON (TOC)	Findings:	1.1 MG/L
Sample Collected: Chemical:	02/09/2011 AMMONIA (NH3-N)	Findings:	0.4 MG/L
Sample Collected: Chemical:	02/09/2011 COLOR	Findings:	15. UNITS
Sample Collected: Chemical:	02/09/2011 TURBIDITY, LABORATORY	Findings:	0.22 NTU
Sample Collected: Chemical:	05/11/2011 SULFIDE	Findings:	7.e-002 MG/L
Sample Collected: Chemical:	05/11/2011 TOTAL ORGANIC CARBON (TOC)	Findings:	1.1 MG/L
Sample Collected: Chemical:	05/11/2011 AMMONIA (NH3-N)	Findings:	0.37 MG/L
Sample Collected: Chemical:	05/11/2011 COLOR	Findings:	15. UNITS
Sample Collected: Chemical:	05/11/2011 TURBIDITY, LABORATORY	Findings:	0.23 NTU
Sample Collected: Chemical:	06/02/2011 PH, FIELD	Findings:	7.8
Sample Collected: Chemical:	06/06/2011 PH, FIELD	Findings:	7.9
Sample Collected: Chemical:	06/06/2011 PH, FIELD	Findings:	7.9
Sample Collected: Chemical:	07/06/2011 PH, FIELD	Findings:	7.3
Sample Collected: Chemical:	08/03/2011 PH, FIELD	Findings:	8.3
Sample Collected: Chemical:	08/10/2011 TOTAL ORGANIC CARBON (TOC)	Findings:	1.3 MG/L
Sample Collected: Chemical:	08/10/2011 AMMONIA (NH3-N)	Findings:	0.39 MG/L
Sample Collected: Chemical:	08/10/2011 COLOR	Findings:	10. UNITS
Sample Collected: Chemical:	08/10/2011 TURBIDITY, LABORATORY	Findings:	0.14 NTU
Sample Collected: Chemical:	09/01/2011 PH, FIELD	Findings:	7.8
Sample Collected: Chemical:	09/06/2011 PH, FIELD	Findings:	7.5
Sample Collected: Chemical:	09/09/2011 PH, FIELD	Findings:	7.5
Sample Collected: Chemical:	09/21/2011 COLOR	Findings:	10. UNITS

Sample Collected: Chemical:	09/21/2011 SPECIFIC CONDUCTANCE	Findings:	440. US
Sample Collected: Chemical:	09/21/2011 PH, LABORATORY	Findings:	8.4
Sample Collected: Chemical:	09/21/2011 ALKALINITY (TOTAL) AS CACO3	Findings:	140. MG/L
Sample Collected: Chemical:	09/21/2011 BICARBONATE ALKALINITY	Findings:	160. MG/L
Sample Collected: Chemical:	09/21/2011 CARBONATE ALKALINITY	Findings:	4.3 MG/L
Sample Collected: Chemical:	09/21/2011 HARDNESS (TOTAL) AS CACO3	Findings:	78. MG/L
Sample Collected: Chemical:	09/21/2011 CALCIUM	Findings:	27. MG/L
Sample Collected: Chemical:	09/21/2011 MAGNESIUM	Findings:	2.6 MG/L
Sample Collected: Chemical:	09/21/2011 SODIUM	Findings:	69. MG/L
Sample Collected: Chemical:	09/21/2011 CHLORIDE	Findings:	44. MG/L
Sample Collected: Chemical:	09/21/2011 FLUORIDE (F) (NATURAL-SOURCE)	Findings:	0.38 MG/L
Sample Collected: Chemical:	09/21/2011 TOTAL DISSOLVED SOLIDS	Findings:	250. MG/L
Sample Collected: Chemical:	09/21/2011 LANGELIER INDEX @ 60 C	Findings:	0.45
Sample Collected: Chemical:	09/21/2011 AGGRSSIVE INDEX (CORROSIVITY)	Findings:	12.
Sample Collected: Chemical:	09/22/2011 COLOR	Findings:	3. UNITS
Sample Collected: Chemical:	09/22/2011 TOTAL ORGANIC CARBON (TOC)	Findings:	1.1 MG/L
Sample Collected: Chemical:	09/22/2011 TOTAL DISSOLVED SOLIDS	Findings:	230. MG/L
Sample Collected: Chemical:	10/03/2011 PH, FIELD	Findings:	7.8
Sample Collected: Chemical:	10/11/2011 PH, FIELD	Findings:	7.5
Sample Collected: Chemical:	10/17/2011 PH, FIELD	Findings:	7.3
Sample Collected: Chemical:	11/02/2011 COLOR	Findings:	15. UNITS
Sample Collected: Chemical:	11/02/2011 TURBIDITY, LABORATORY	Findings:	0.22 NTU

Sample Collected:	11/02/2011	Findings:	0.35 MG/L
Chemical:	Ammonia (NH3-N)	-	
Sample Collected: Chemical:	11/02/2011 TOTAL ORGANIC CARBON (TOC)	Findings:	1.4 MG/L
Sample Collected: Chemical:	11/02/2011 PH, FIELD	Findings:	7.9
Sample Collected: Chemical:	11/15/2011 PH, FIELD	Findings:	6.8
Sample Collected: Chemical:	12/09/2011 PH, FIELD	Findings:	7.86
Sample Collected: Chemical:	12/13/2011 PH, FIELD	Findings:	7.8
Sample Collected: Chemical:	07/13/2012 PH, FIELD	Findings:	7.2
Sample Collected: Chemical:	07/16/2012 PH, FIELD	Findings:	7.3
Sample Collected: Chemical:	07/19/2012 PH, FIELD	Findings:	7.6
Sample Collected: Chemical:	07/20/2012 PH, FIELD	Findings:	7.7
Sample Collected: Chemical:	07/25/2012 PH, FIELD	Findings:	8.
Sample Collected: Chemical:	08/06/2012 PH, FIELD	Findings:	8.3
Sample Collected: Chemical:	08/08/2012 SULFIDE	Findings:	0.12 MG/L
Sample Collected: Chemical:	08/08/2012 TOTAL ORGANIC CARBON (TOC)	Findings:	1.2 MG/L
Sample Collected: Chemical:	08/08/2012 COLOR	Findings:	15. UNITS
Sample Collected: Chemical:	08/08/2012 ODOR THRESHOLD @ 60 C	Findings:	2. TON
Sample Collected: Chemical:	08/08/2012 TURBIDITY, LABORATORY	Findings:	0.17 NTU
Sample Collected: Chemical:	08/08/2012 AMMONIA (NH3-N)	Findings:	0.38 MG/L
Sample Collected: Chemical:	09/05/2012 PH, FIELD	Findings:	7.7
Sample Collected: Chemical:	09/05/2012 SOURCE TEMPERATURE C	Findings:	24.4 C
Sample Collected: Chemical:	09/05/2012 PH, FIELD	Findings:	7.7
Sample Collected: Chemical:	09/19/2012 SOURCE TEMPERATURE C	Findings:	26. C

Sample Collected: Chemical:	09/19/2012 PH, FIELD	Findings:	8.2
Sample Collected: Chemical:	09/26/2012 TOTAL TRIHALOMETHANES	Findings:	0.5 UG/L
Sample Collected: Chemical:	10/18/2012 PH, FIELD	Findings:	8.3
Sample Collected: Chemical:	11/07/2012 SULFIDE	Findings:	0.14 MG/L
Sample Collected: Chemical:	11/07/2012 COLOR	Findings:	15. UNITS
Sample Collected: Chemical:	11/07/2012 ODOR THRESHOLD @ 60 C	Findings:	3. TON
Sample Collected: Chemical:	11/07/2012 TOTAL ORGANIC CARBON (TOC)	Findings:	1.2 MG/L
Sample Collected: Chemical:	11/07/2012 TURBIDITY, LABORATORY	Findings:	0.11 NTU
Sample Collected: Chemical:	11/07/2012 AMMONIA (NH3-N)	Findings:	0.38 MG/L
Sample Collected: Chemical:	12/12/2012 SOURCE TEMPERATURE C	Findings:	23.9 C
Sample Collected: Chemical:	12/12/2012 PH, FIELD	Findings:	7.4
Sample Collected: Chemical:	12/13/2012 PH, FIELD	Findings:	8.1

#### A10 North 1/2 - 1 Mile Higher

Latitude : Longitude : Site code: Local well: County id: Basin cd: Org unit n:

33.850093 118.201093 338501N1182011W001 Long Beach2_1 19 4-11.04 Southern Region Office

Casgem sta: Casgem s 1:

Basin desc: Site id:

Observation Central

04S13W01N003S

CADW5000003545

CA WELLS

## A11 North 1/2 - 1 Mile Higher

Latitude : Longitude : Site code: Local well: County id: Basin cd: Org unit n:

33.850093 118.201093 338501N1182011W002 Long Beach2_5 19 4-11.04 Southern Region Office

Casgem sta: Casgem s 1:

Basin desc: Site id:

04S13W01N007S Observation

Central CADW5000003546

CA WELLS CADW5000003545

CADW5000003546

Direction Distance Elevation					Database	EDR ID Number
12 SW 1/2 - 1 Mile Higher					FED USGS	USGS40000138518
Org. Identifi Formal nam Monloc Iden Monloc nam Monloc type	ne: ntifier: ne:	USGS-CA USGS California V USGS-335013118 004S013W115003 Well	123001	Center		
Monloc des Huc code:		Not Reported 18070104		Drainagearea value:	Not Reported	
Drainagear	ea Units [.]	Not Reported		Contrib drainagearea:	Not Reported	
	inagearea units:			Latitude:	33.8369613	
Longitude:		-118.2092366		Sourcemap scale:	24000	
Horiz Acc n	neasure:	1		Horiz Acc measure units:	seconds	
	ction method:	Interpolated from r	map			
Horiz coord	refsys:	NAD83	- 1-	Vert measure val:	Not Reported	
Vert measu	•	Not Reported		Vertacc measure val:	Not Reported	
Vert accme	asure units:	Not Reported			•	
Vertcollection	on method:	Not Reported				
Vert coord	refsys:	Not Reported		Countrycode:	US	
Aquifernam	ne:	California Coastal	Basin aquifers			
Formation t	type:	Not Reported				
Aquifer type	e:	Not Reported				
Constructio		Not Reported		Welldepth:	113	
Welldepth u		ft		Wellholedepth:	167	
Wellholede	pth units:	ft				
Ground-wat	ter levels, Numb	er of Measurement	s: 0			
13	Site ID:		908050348			
NNE	Groundwater	Flow:	SW		AQUIFLOW	70524
1/2 - 1 Mile Higher	Shallow Wate Deep Water [	•	Not Reported Not Reported			

11/27/1995

67.7

Average Water Depth:

Date:

Distance			Database	EDR ID Number
1 South - 1/8 Mile			OIL_GAS	CAOG9A000019538
Districtnu:	1	Apinumber:	03705881	
Blmwell:	Ň	Redrillcan:	Not Reported	
Dryhole:	Ν	Wellstatus:	P	
Operatorna:	CalResources LLC			
Countyname:	Los Angeles	Fieldname:	Any Field	
Areaname:	Any Area			
Section:	12			
Township:	04S	Range:	13W	
Basemeridi:	SB	Elevation:	Not Reported	
Locationde:	Not Reported			
Glat:	33.840733			
Glong:	-118.200742			
Gissourcec:	hud			
Comments:	Not Reported			
Leasename:	Carson	Wellnumber:	1	
Epawell:	N	Hydraulica:	N	
Confidenti:	N	Spuddate:	12/30/1899	
Welldeptha:	Not Reported	Redrillfoo:	Not Reported	
Abandonedd:	//	Completion:	//	
Gissymbol:	POG	Site id:	CAOG9A000019538	
2 South			OIL GAS	CAOG9A000019526
2 outh - 1/8 Mile			OIL_GAS	CAOG9A000019526
outh	1	Apinumber:	<b>OIL_GAS</b> 03706067	CAOG9A000019526
outh - 1/8 Mile	1 N	Apinumber: Redrillcan:		CAOG9A000019520
outh - 1/8 Mile Districtnu:			03706067	CAOG9A00001952
outh - 1/8 Mile Districtnu: Blmwell: Dryhole: Operatorna:	N N Chevron U.S.A. Inc.	Redrillcan:	03706067 Not Reported	CAOG9A000019520
outh - 1/8 Mile Districtnu: Blmwell: Dryhole:	N N	Redrillcan:	03706067 Not Reported	CAOG9A00001952
outh - 1/8 Mile Districtnu: Blmwell: Dryhole: Operatorna: Countyname: Areaname:	N N Chevron U.S.A. Inc. Los Angeles Any Area	Redrillcan: Wellstatus:	03706067 Not Reported P	CAOG9A000019520
outh - 1/8 Mile Districtnu: Blmwell: Dryhole: Operatorna: Countyname: Areaname: Section:	N N Chevron U.S.A. Inc. Los Angeles Any Area 12	Redrillcan: Wellstatus:	03706067 Not Reported P	CAOG9A000019520
outh - 1/8 Mile Districtnu: Blmwell: Dryhole: Operatorna: Countyname: Areaname:	N N Chevron U.S.A. Inc. Los Angeles Any Area 12 04S	Redrillcan: Wellstatus: Fieldname: Range:	03706067 Not Reported P Any Field 13W	CAOG9A00001952
outh - 1/8 Mile Districtnu: Blmwell: Dryhole: Operatorna: Countyname: Areaname: Section: Township: Basemeridi:	N N Chevron U.S.A. Inc. Los Angeles Any Area 12 04S SB	Redrillcan: Wellstatus: Fieldname:	03706067 Not Reported P Any Field	CAOG9A00001952
outh - 1/8 Mile Districtnu: Blmwell: Dryhole: Operatorna: Countyname: Areaname: Section: Township: Basemeridi: Locationde:	N N Chevron U.S.A. Inc. Los Angeles Any Area 12 04S SB Not Reported	Redrillcan: Wellstatus: Fieldname: Range:	03706067 Not Reported P Any Field 13W	CAOG9A00001952
buth - 1/8 Mile Districtnu: Blmwell: Dryhole: Operatorna: Countyname: Areaname: Section: Township: Basemeridi: Locationde: Glat:	N N Chevron U.S.A. Inc. Los Angeles Any Area 12 04S SB Not Reported 33.840144	Redrillcan: Wellstatus: Fieldname: Range:	03706067 Not Reported P Any Field 13W	CAOG9A00001952
outh - 1/8 Mile Districtnu: Blmwell: Dryhole: Operatorna: Countyname: Areaname: Section: Township: Basemeridi: Locationde: Glat: Glong:	N N Chevron U.S.A. Inc. Los Angeles Any Area 12 04S SB Not Reported 33.840144 -118.20074	Redrillcan: Wellstatus: Fieldname: Range:	03706067 Not Reported P Any Field 13W	CAOG9A00001952
outh - 1/8 Mile Districtnu: Blmwell: Dryhole: Operatorna: Countyname: Areaname: Section: Township: Basemeridi: Locationde: Glat: Glong: Gissourcec:	N N Chevron U.S.A. Inc. Los Angeles Any Area 12 04S SB Not Reported 33.840144 -118.20074 hud	Redrillcan: Wellstatus: Fieldname: Range:	03706067 Not Reported P Any Field 13W	CAOG9A00001952
outh - 1/8 Mile Districtnu: Blmwell: Dryhole: Operatorna: Countyname: Areaname: Section: Township: Basemeridi: Locationde: Glat: Glong: Gissourcec: Comments:	N N Chevron U.S.A. Inc. Los Angeles Any Area 12 04S SB Not Reported 33.840144 -118.20074 hud Not Reported	Redrillcan: Wellstatus: Fieldname: Range: Elevation:	03706067 Not Reported P Any Field 13W Not Reported	CAOG9A00001952
outh - 1/8 Mile Districtnu: Blmwell: Dryhole: Operatorna: Countyname: Areaname: Section: Township: Basemeridi: Locationde: Glat: Glong: Gissourcec: Comments: Leasename:	N N Chevron U.S.A. Inc. Los Angeles Any Area 12 04S SB Not Reported 33.840144 -118.20074 hud Not Reported Carson (nct-1)	Redrillcan: Wellstatus: Fieldname: Range: Elevation: Wellnumber:	03706067 Not Reported P Any Field 13W Not Reported	CAOG9A00001952
outh - 1/8 Mile Districtnu: Blmwell: Dryhole: Operatorna: Countyname: Areaname: Section: Township: Basemeridi: Locationde: Glat: Glong: Gissourcec: Comments: Leasename: Epawell:	N N Chevron U.S.A. Inc. Los Angeles Any Area 12 04S SB Not Reported 33.840144 -118.20074 hud Not Reported Carson (nct-1) N	Redrillcan: Wellstatus: Fieldname: Range: Elevation: Wellnumber: Hydraulica:	03706067 Not Reported P Any Field 13W Not Reported 1 N	CAOG9A00001952
outh - 1/8 Mile Districtnu: Blmwell: Dryhole: Operatorna: Countyname: Areaname: Section: Township: Basemeridi: Locationde: Glat: Glong: Gissourcec: Comments: Leasename: Epawell: Confidenti:	N N Chevron U.S.A. Inc. Los Angeles Any Area 12 04S SB Not Reported 33.840144 -118.20074 hud Not Reported Carson (nct-1) N	Redrillcan: Wellstatus: Fieldname: Range: Elevation: Wellnumber: Hydraulica: Spuddate:	03706067 Not Reported P Any Field 13W Not Reported 1 N 12/30/1899	CAOG9A000019524
outh - 1/8 Mile Districtnu: Blmwell: Dryhole: Operatorna: Countyname: Areaname: Section: Township: Basemeridi: Locationde: Glat: Glong: Gissourcec: Comments: Leasename: Epawell: Confidenti: Welldeptha:	N N Chevron U.S.A. Inc. Los Angeles Any Area 12 04S SB Not Reported 33.840144 -118.20074 hud Not Reported Carson (nct-1) N N N	Redrillcan: Wellstatus: Fieldname: Range: Elevation: Wellnumber: Hydraulica: Spuddate: Redrillfoo:	03706067 Not Reported P Any Field 13W Not Reported 1 N 12/30/1899 Not Reported	CAOG9A000019524
outh - 1/8 Mile Districtnu: Blmwell: Dryhole: Operatorna: Countyname: Areaname: Section: Township: Basemeridi: Locationde: Glat: Glong: Gissourcec: Comments: Leasename: Epawell: Confidenti:	N N Chevron U.S.A. Inc. Los Angeles Any Area 12 04S SB Not Reported 33.840144 -118.20074 hud Not Reported Carson (nct-1) N	Redrillcan: Wellstatus: Fieldname: Range: Elevation: Wellnumber: Hydraulica: Spuddate:	03706067 Not Reported P Any Field 13W Not Reported 1 N 12/30/1899	CAOG9A00001952

OIL_GAS CAOG9A000019569

Districtnu:	1	Apinumber:	03721205
Blmwell:	N	Redrillcan:	Not Reported
Dryhole:	N	Wellstatus:	Р
Operatorna:	Chevron U.S.A. Inc.		
Countyname:	Los Angeles	Fieldname:	Any Field
Areaname:	Any Area		
Section:	12		
Township:	04S	Range:	13W
Basemeridi:	SB	Elevation:	Not Reported
Locationde:	Not Reported		
Glat:	33.842116		
Glong:	-118.203204		
Gissourcec:	hud		
Comments:	Not Reported		
Leasename:	Virginia County Club	Wellnumber:	1
Epawell:	N	Hydraulica:	Ν
Confidenti:	Ν	Spuddate:	12/30/1899
Welldeptha:	Not Reported	Redrillfoo:	Not Reported
Abandonedd:	//	Completion:	//
Gissymbol:	PDH	Site id:	CAOG9A000019569

4 South 1/8 - 1/4 Mile

8 - 1/4 Mile			
Districtnu:	1	Apinumber:	03705737
Blmwell:	N	Redrillcan:	Not Reported
Dryhole:	Ν	Wellstatus:	Р
Operatorna:	Occidental Petroleum Corp	oration	
Countyname:	Los Angeles	Fieldname:	Any Field
Areaname:	Any Area		
Section:	12		
Township:	04S	Range:	13W
Basemeridi:	SB	Elevation:	Not Reported
Locationde:	Not Reported		
Glat:	33.839259		
Glong:	-118.200368		
Gissourcec:	hud		
Comments:	Not Reported		
Leasename:	Virginia Country Club	Wellnumber:	1
Epawell:	Ν	Hydraulica:	Ν
Confidenti:	Ν	Spuddate:	12/30/1899
Welldeptha:	Not Reported	Redrillfoo:	Not Reported
Abandonedd:	11	Completion:	//
Gissymbol:	PDH	Site id:	CAOG9A000019511

B5 SSW 1/4 - 1/2 Mile

OIL_GAS CAOG9A000019375

OIL_GAS

Districtnu:	1	Apinumber:	03719067
Blmwell:	N	Redrillcan:	Not Reported
Dryhole:	Ν	Wellstatus:	Р
Operatorna:	CalResources LLC		
Countyname:	Los Angeles	Fieldname:	Long Beach
Areaname:	Northwest Extension		-
Section:	11		
Township:	04S	Range:	13W
Basemeridi:	SB	Elevation:	Not Reported
Locationde:	Not Reported		
Glat:	33.835877		
Glong:	-118.205137		
Gissourcec:	hud		
Comments:	Not Reported		
Leasename:	Carson Core Hole	Wellnumber:	4
Epawell:	Ν	Hydraulica:	Ν
Confidenti:	Ν	Spuddate:	12/30/1899
Welldeptha:	Not Reported	Redrillfoo:	Not Reported
Abandonedd:	11	Completion:	11
Gissymbol:	PDH	Site id:	CAOG9A000019375

B6 SSW 1/2 - 1 Mile

_

2 - 1 Mile				
Districtnu:	1	Apinumber:	03725000	
Blmwell:	Ν	Redrillcan:	Not Reported	
Dryhole:	Ν	Wellstatus:	Р	
Operatorna:	CalResources LLC			
Countyname:	Los Angeles	Fieldname:	Any Field	
Areaname:	Any Area			
Section:	11			
Township:	04S	Range:	13W	
Basemeridi:	SB	Elevation:	Not Reported	
Locationde:	Not Reported			
Glat:	33.835124			
Glong:	-118.205758			
Gissourcec:	hud			
Comments:	Not Reported			
Leasename:	Carson Core Hole	Wellnumber:	1	
Epawell:	Ν	Hydraulica:	Ν	
Confidenti:	Ν	Spuddate:	12/30/1899	
Welldeptha:	Not Reported	Redrillfoo:	Not Reported	
Abandonedd:	11	Completion:	/ /	
Gissymbol:	PDH	Site id:	CAOG9A000019360	

B7 SSW 1/2 - 1 Mile

OIL_GAS CAOG9A000019358

OIL_GAS

Blmwell: Dryhole:	N	Redrillcan:	Not Reported
Dryhole:	N		
	N	Wellstatus:	Р
Operatorna:	CalResources LLC		
Countyname:	Los Angeles	Fieldname:	Long Beach
Areaname:	Northwest Extension		
Section:	11		
Township:	04S	Range:	13W
Basemeridi:	SB	Elevation:	Not Reported
Locationde:	Not Reported		
Glat:	33.835001		
Glong:	-118.205903		
Gissourcec:	hud		
Comments:	Not Reported		
Leasename:	Carson Core Hole	Wellnumber:	2
Epawell:	Ν	Hydraulica:	Ν
Confidenti:	Ν	Spuddate:	12/30/1899
Welldeptha:	Not Reported	Redrillfoo:	Not Reported
Abandonedd:	/ /	Completion:	/ /
Gissymbol:	PDH	Site id:	CAOG9A000019358

C8 SSW 1/2 - 1 Mile

_

		03719068 Not Reported
		Not Reported
	Wellstatus:	
	ronotatao.	Ρ
alResources LLC		
os Angeles	Fieldname:	Long Beach
orthwest Extension		-
l		
IS	Range:	13W
В	Elevation:	Not Reported
ot Reported		
3.83469		
18.206167		
bu		
ot Reported		
arson Core Hole	Wellnumber:	5
	Hydraulica:	Ν
	Spuddate:	12/30/1899
ot Reported	Redrillfoo:	Not Reported
/	Completion:	11
DH	Site id:	CAOG9A000019355
	t Reported Irson Core Hole It Reported	t Reported urson Core Hole Wellnumber: Hydraulica: Spuddate: t Reported Redrillfoo: Completion:

C9 SW 1/2 - 1 Mile

OIL_GAS CAOG9A000019357

OIL_GAS

Districtnu: Blmwell: Dryhole: Operatorna:	1 N N CalResources LLC	Apinumber: Redrillcan: Wellstatus:	03719066 Not Reported P	
Countyname: Areaname: Section:	Los Angeles Northwest Extension 11	Fieldname:	Long Beach	
Township:	04S	Range:	13W	
Basemeridi:	SB	Elevation:	Not Reported	
Locationde:	Not Reported			
Glat:	33.834996			
Glong:	-118.207135			
Gissourcec:	hud			
Comments:	Not Reported			
Leasename:	Carson Core Hole	Wellnumber:	3	
Epawell:	N	Hydraulica:	N	
Confidenti:	N	Spuddate:	12/30/1899	
Welldeptha:	Not Reported	Redrillfoo:	Not Reported	
Abandonedd:	/ /	Completion:	/ /	
Gissymbol:	PDH	Site id:	CAOG9A00001935	7
D10 West 1/2 - 1 Mile			OIL_GAS	CAOG9A000019545
Districtnu:	1	Apinumber:	03700002	
Blmwell:	Ň	Redrillcan:	Not Reported	
Dryhole:	Ν	Wellstatus:	Р	
Operatorna:	Atlantic Oil Company			
Countyname:	Los Angeles	Fieldname:	Any Field	
Areaname:	Any Area		2	
Section:	11			
Township:	04S	Range:	13W	
Basemeridi:	SB	Elevation:	Not Reported	
Locationde:	Not Reported		•	

Wellnumber:

Hydraulica:

Spuddate:

Redrillfoo:

Site id:

Completion:

1

Ν

11

12/30/1899

Not Reported

CAOG9A000019545

E11 SSW 1/2 - 1 Mile

Glat: Glong:

Gissourcec:

Comments:

Leasename:

Epawell:

Confidenti:

Welldeptha:

Gissymbol:

Abandonedd:

33.841095

hud

Ν

Ν

11

PDH

-118.211502

Not Reported Watson

Not Reported

OIL_GAS CAOG9A000019295

Districtnu:	1	Apinumber:	03709790	
Blmwell:	N	Redrillcan:	Not Reported	
Dryhole:	N	Wellstatus:	P	
,	General Exploration Co. of Calif.		F	
Operatorna: Countyname:	Los Angeles	Fieldname:	Long Beach	
Areaname:	Northwest Extension	Fleiuname.	Long Beach	
Section:	11	Deneral	1014/	
Township:	04S	Range:	13W	
Basemeridi:	SB	Elevation:	Not Reported	
Locationde:	Not Reported			
Glat:	33.833279			
Glong:	-118.206586			
Gissourcec:	hud			
Comments:	Not Reported			
Leasename:	Flood Control	Wellnumber:	1	
Epawell:	N	Hydraulica:	N	
Confidenti:	N	Spuddate:	12/30/1899	
Welldeptha:	Not Reported	Redrillfoo:	Not Reported	
Abandonedd:	/ /	Completion:	/ /	
Gissymbol:	POG	Site id:	CAOG9A000019295	
12				CAOC0A000010550
12 /est 2 - 1 Mile			OIL_GAS	CAOG9A000019559
est	1	Apinumber:	<b>OIL_GAS</b> 03705155	CAOG9A000019559
est 2 - 1 Mile	1 N	Apinumber: Redrillcan:		CAOG9A000019559
<b>est</b> 2 - 1 Mile Districtnu:			03705155	CAOG9A000019559
est 2 - 1 Mile Districtnu: Blmwell:	Ν	Redrillcan:	03705155 Not Reported	CAOG9A000019559
est 2 - 1 Mile Districtnu: Blmwell: Dryhole:	N N	Redrillcan:	03705155 Not Reported	CAOG9A000019559
est 2 - 1 Mile Districtnu: Blmwell: Dryhole: Operatorna:	N N Atlantic Richfield Company	Redrillcan: Wellstatus:	03705155 Not Reported P	CAOG9A000019559
est 2 - 1 Mile Districtnu: Blmwell: Dryhole: Operatorna: Countyname:	N N Atlantic Richfield Company Los Angeles	Redrillcan: Wellstatus:	03705155 Not Reported P	CAOG9A000019559
est 2 - 1 Mile Districtnu: Blmwell: Dryhole: Operatorna: Countyname: Areaname:	N N Atlantic Richfield Company Los Angeles Any Area	Redrillcan: Wellstatus:	03705155 Not Reported P	CAOG9A000019559
est 2 - 1 Mile Districtnu: Blmwell: Dryhole: Operatorna: Countyname: Areaname: Section:	N N Atlantic Richfield Company Los Angeles Any Area 11	Redrillcan: Wellstatus: Fieldname:	03705155 Not Reported P Any Field	CAOG9A000019559
est 2 - 1 Mile Districtnu: Blmwell: Dryhole: Operatorna: Countyname: Areaname: Section: Township:	N N Atlantic Richfield Company Los Angeles Any Area 11 04S SB	Redrillcan: Wellstatus: Fieldname: Range:	03705155 Not Reported P Any Field 13W	CAOG9A000019559
est 2 - 1 Mile Districtnu: Blmwell: Dryhole: Operatorna: Countyname: Areaname: Section: Township: Basemeridi:	N N Atlantic Richfield Company Los Angeles Any Area 11 04S	Redrillcan: Wellstatus: Fieldname: Range:	03705155 Not Reported P Any Field 13W	CAOG9A000019559
est 2 - 1 Mile Districtnu: Blmwell: Dryhole: Operatorna: Countyname: Areaname: Section: Township: Basemeridi: Locationde: Glat:	N N Atlantic Richfield Company Los Angeles Any Area 11 04S SB Not Reported	Redrillcan: Wellstatus: Fieldname: Range:	03705155 Not Reported P Any Field 13W	CAOG9A000019559
est 2 - 1 Mile Districtnu: Blmwell: Dryhole: Operatorna: Countyname: Areaname: Section: Township: Basemeridi: Locationde: Glat: Glong:	N N Atlantic Richfield Company Los Angeles Any Area 11 04S SB Not Reported 33.841562	Redrillcan: Wellstatus: Fieldname: Range:	03705155 Not Reported P Any Field 13W	CAOG9A000019559
est 2 - 1 Mile Districtnu: Blmwell: Dryhole: Operatorna: Countyname: Areaname: Section: Township: Basemeridi: Locationde: Glat:	N N Atlantic Richfield Company Los Angeles Any Area 11 04S SB Not Reported 33.841562 -118.212605 hud	Redrillcan: Wellstatus: Fieldname: Range:	03705155 Not Reported P Any Field 13W	CAOG9A000019559
est 2 - 1 Mile Districtnu: Blmwell: Dryhole: Operatorna: Countyname: Areaname: Section: Township: Basemeridi: Locationde: Glat: Glong: Gissourcec:	N N Atlantic Richfield Company Los Angeles Any Area 11 04S SB Not Reported 33.841562 -118.212605 hud Not Reported	Redrillcan: Wellstatus: Fieldname: Range:	03705155 Not Reported P Any Field 13W	CAOG9A000019559
est 2 - 1 Mile Districtnu: Blmwell: Dryhole: Operatorna: Countyname: Areaname: Section: Township: Basemeridi: Locationde: Glat: Glong: Gissourcec: Comments: Leasename:	N N Atlantic Richfield Company Los Angeles Any Area 11 04S SB Not Reported 33.841562 -118.212605 hud Not Reported Dominguez Estate	Redrillcan: Wellstatus: Fieldname: Range: Elevation: Wellnumber:	03705155 Not Reported P Any Field 13W Not Reported	CAOG9A000019559
est 2 - 1 Mile Districtnu: Blmwell: Dryhole: Operatorna: Countyname: Areaname: Section: Township: Basemeridi: Locationde: Glat: Glong: Gissourcec: Comments: Leasename: Epawell:	N N Atlantic Richfield Company Los Angeles Any Area 11 04S SB Not Reported 33.841562 -118.212605 hud Not Reported	Redrillcan: Wellstatus: Fieldname: Range: Elevation: Wellnumber: Hydraulica:	03705155 Not Reported P Any Field 13W Not Reported	CAOG9A000019559
est 2 - 1 Mile Districtnu: Blmwell: Dryhole: Operatorna: Countyname: Areaname: Section: Township: Basemeridi: Locationde: Glat: Glong: Gissourcec: Comments: Leasename: Epawell: Confidenti:	N N Atlantic Richfield Company Los Angeles Any Area 11 04S SB Not Reported 33.841562 -118.212605 hud Not Reported Dominguez Estate N	Redrillcan: Wellstatus: Fieldname: Range: Elevation: Wellnumber: Hydraulica: Spuddate:	03705155 Not Reported P Any Field 13W Not Reported 1 N 12/30/1899	CAOG9A000019559
est 2 - 1 Mile Districtnu: Blmwell: Dryhole: Operatorna: Countyname: Areaname: Section: Township: Basemeridi: Locationde: Glat: Glong: Gissourcec: Comments: Leasename: Epawell:	N N Atlantic Richfield Company Los Angeles Any Area 11 04S SB Not Reported 33.841562 -118.212605 hud Not Reported Dominguez Estate N	Redrillcan: Wellstatus: Fieldname: Range: Elevation: Wellnumber: Hydraulica:	03705155 Not Reported P Any Field 13W Not Reported 1 N	CAOG9A000019559

OIL_GAS CAOG9A000019286

Districtnu:	1	Apinumber:	03711859
Blmwell:	Ν	Redrillcan:	Not Reported
Dryhole:	Ν	Wellstatus:	Р
Operatorna:	Carson Dominguez		
Countyname:	Los Angeles	Fieldname:	Long Beach
Areaname:	Northwest Extension		
Section:	11		
Township:	04S	Range:	13W
Basemeridi:	SB	Elevation:	Not Reported
Locationde:	Not Reported		
Glat:	33.833044		
Glong:	-118.207946		
Gissourcec:	hud		
Comments:	Not Reported		
Leasename:	Dominguez	Wellnumber:	2
Epawell:	Ν	Hydraulica:	N
Confidenti:	Ν	Spuddate:	12/30/1899
Welldeptha:	Not Reported	Redrillfoo:	Not Reported
Abandonedd:	11	Completion:	11
Gissymbol:	POG	Site id:	CAOG9A000019286

E14 SSW 1/2 - 1 Mile

1/2 - 1 Mile			
Districtnu:	1	Apinumber:	03711858
Blmwell:	Ν	Redrillcan:	Not Reported
Dryhole:	N	Wellstatus:	Р
Operatorna:	Carson Dominguez		
Countyname:	Los Angeles	Fieldname:	Long Beach
Areaname:	Northwest Extension		
Section:	14		
Township:	04S	Range:	13W
Basemeridi:	SB	Elevation:	Not Reported
Locationde:	Not Reported		
Glat:	33.832795		
Glong:	-118.207647		
Gissourcec:	hud		
Comments:	Not Reported		
Leasename:	Dominguez	Wellnumber:	1
Epawell:	Ν	Hydraulica:	N
Confidenti:	Ν	Spuddate:	12/30/1899
Welldeptha:	Not Reported	Redrillfoo:	Not Reported
Abandonedd:	/ /	Completion:	11
Gissymbol:	POG	Site id:	CAOG9A000019279

15 South 1/2 - 1 Mile

OIL_GAS CAOG9A000019229

OIL_GAS

Districtnu:	1	Apinumber:	03709248
Blmwell:	N	Redrillcan:	Not Reported
Dryhole:	N	Wellstatus:	Р
Operatorna:	Berry-Loukonen Ltd.		
Countyname:	Los Angeles	Fieldname:	Long Beach
Areaname:	Northwest Extension		-
Section:	13		
Township:	04S	Range:	13W
Basemeridi:	SB	Elevation:	Not Reported
Locationde:	Not Reported		
Glat:	33.830924		
Glong:	-118.202729		
Gissourcec:	hud		
Comments:	Not Reported		
Leasename:	Jones	Wellnumber:	1
Epawell:	Ν	Hydraulica:	Ν
Confidenti:	Ν	Spuddate:	12/30/1899
Welldeptha:	Not Reported	Redrillfoo:	Not Reported
Abandonedd:	//	Completion:	//
Gissymbol:	PDH	Site id:	CAOG9A000019229

16 SE 1/2 ·

o SE /2 - 1 Mile			OIL_GAS	CAOG9A0000193
Districtnu:	1	Apinumber:	03705901	
Blmwell:	Ν	Redrillcan:	Not Reported	
Dryhole:	Ν	Wellstatus:	P	
Operatorna:	CalResources LLC			
Countyname:	Los Angeles	Fieldname:	Any Field	
Areaname:	Any Area		-	
Section:	12			
Township:	04S	Range:	13W	
Basemeridi:	SB	Elevation:	Not Reported	
Locationde:	Not Reported			
Glat:	33.835357			
Glong:	-118.18979			
Gissourcec:	hud			
Comments:	Not Reported			
Leasename:	Virginia	Wellnumber:	1	
Epawell:	N	Hydraulica:	N	
Confidenti:	Ν	Spuddate:	12/30/1899	
Welldeptha:	Not Reported	Redrillfoo:	Not Reported	
Abandonedd:	11	Completion:	//	
Gissymbol:	PDH	Site id:	CAOG9A00001936	2

17 SW 1/2 - 1 Mile

OIL_GAS CAOG9A000019320

CAOG9A000019362

#### TC03650608.2r Page A-27

Districtnu: Blmwell: Drubolo:	1 N N	Apinumber: Redrillcan: Wellstatus:	03705417 Not Reported P	
Dryhole: Operatorna:	General Exploration Co. of Cal		P	
Countyname:	Los Angeles	Fieldname:	Any Field	
Areaname:	Any Area			
Section:	11			
Township:	04S	Range:	13W	
Basemeridi:	SB	Elevation:	Not Reported	
Locationde:	Not Reported		·	
Glat:	33.83401			
Glong:	-118.210744			
Gissourcec:	hud			
Comments:	Not Reported			
Leasename:	Dominguez	Wellnumber:	2	
Epawell:	Ν	Hydraulica:	N	
Confidenti:	N	Spuddate:	12/30/1899	
Welldeptha:	Not Reported	Redrillfoo:	Not Reported	
Abandonedd:	/ /	Completion:	/ /	
Gissymbol:	PDH	Site id:	CAOG9A00001932	0
18 SSE 1/2 - 1 Mile			OIL_GAS	CAOG9A000019202
Districtnu:	1	Apinumber:	03708393	
Blmwell:	N	Redrillcan:	Not Reported	
Drubolo:	N	Welletetue:		

Blmwell:	Ν	Redrillcan:	Not Reported
Dryhole:	Ν	Wellstatus:	Р
Operatorna:	Atlantic Richfield Company		
Countyname:	Los Angeles	Fieldname:	Long Beach
Areaname:	Northwest Extension		
Section:	13		
Township:	04S	Range:	13W
Basemeridi:	SB	Elevation:	Not Reported
Locationde:	Not Reported		
Glat:	33.83033		
Glong:	-118.197813		
Gissourcec:	hud		
Comments:	Not Reported		
Leasename:	O'Donnell	Wellnumber:	51
Epawell:	Ν	Hydraulica:	Ν
Confidenti:	Ν	Spuddate:	12/30/1899
Welldeptha:	Not Reported	Redrillfoo:	Not Reported
Abandonedd:	/ /	Completion:	11
Gissymbol:	PDH	Site id:	CAOG9A000019202

19 WNW 1/2 - 1 Mile

OIL_GAS CAOG9A000019711

Districtnu: Blmwell: Dryhole:	1 N N	Apinumber: Redrillcan: Wellstatus:
Operatorna: Countyname:	Chevron U.S.A. Inc. Los Angeles	Fieldname:
Areaname:	Any Area	ricianame.
Section:	2	
Township:	04S	Range:
Basemeridi:	SB	Elevation:
Locationde:	Not Reported	
Glat:	33.847243	
Glong:	-118.21379	
Gissourcec:	hud	
Comments:	Not Reported	
Leasename:	Del Amo 'A' (NCT-1)	Wellnumber:
Epawell:	Ν	Hydraulica:
Confidenti:	Ν	Spuddate:
Welldeptha:	Not Reported	Redrillfoo:
Abandonedd:	11	Completion:
Gissymbol:	POG	Site id:

number: drillcan: llstatus: Idname:

1 Ν 12/30/1899 Not Reported 11 CAOG9A000019711

03706923

Ρ

13W

Not Reported

Dominguez

Not Reported

20 SSW

OIL_GAS 1/2 - 1 Mile Districtnu: Apinumber: 03709975 1 Blmwell: Ν Redrillcan: Not Reported Dryhole: Ν Wellstatus: Ρ Operatorna: Hilo Oil Company Countyname: Los Angeles Fieldname: Long Beach Northwest Extension Areaname: Section: 14 Township: 04S Range: 13W SB Basemeridi: Elevation: Not Reported Not Reported Locationde: 33.830789 Glat: -118.207678 Glong: Gissourcec: hud Comments: Not Reported Wellnumber: Leasename: Hilo-Northwest Extension 1 Epawell: Hydraulica: Ν Ν Confidenti: Ν Spuddate: 12/30/1899 Welldeptha: Not Reported Redrillfoo: Not Reported Abandonedd: 11 Completion: 11 PDH CAOG9A000019219 Gissymbol: Site id:

F21 South 1/2 - 1 Mile

OIL_GAS CAOG9A000019186

Districtnu:	1	Apinumber:	03700142	
Blmwell:	Ν	Redrillcan:	Not Reported	
Dryhole:	N	Wellstatus:	I	
Operatorna:	C.R.G. Properties, LTD			
Countyname:	Los Angeles	Fieldname:	Long Beach	
Areaname:	Northwest Extension			
Section:	13			
Township:	04S	Range:	13W	
Basemeridi:	SB	Elevation:	47.394	
Locationde:	Not Reported			
Glat:	33.829413			
Glong:	-118.203738			
Gissourcec:	gps			
Comments:	41212088.ssf			
Leasename:	Nwlbu	Wellnumber:	9-5	
Epawell:	Ν	Hydraulica:	Ν	
Confidenti:	N	Spuddate:	12/30/1899	
Welldeptha:	Not Reported	Redrillfoo:	Not Reported	
Abandonedd:	11	Completion:	/ /	
Gissymbol:	AOG	Site id:	CAOG9A000019186	
F22 South			OIL_GAS CAOG9/	A000019183
1/2 - 1 Mile				
Districtnu:	1	Apinumber:	03700392	
Blmwell:	N	Redrillcan:	Not Reported	
Dryhole:	N	Wellstatus:	I	
Operatorna:	C.R.G. Properties, LTD			
Countyname:	Los Angeles	Fieldname:	Long Beach	
Areaname:	Northwest Extension			
Section:	13			
Township:	04S	Range:	13W	
Basemeridi:	SB	Elevation:	44.975	
Locationde:	Not Reported			
Glat:	33.829283			
Glong:	-118.203146			
Gissourcec:	gps			
Comments:	41212088.ssf			

Wellnumber:

Hydraulica:

Spuddate:

Redrillfoo:

Site id:

Completion:

F23 South 1/2 - 1 Mile

Leasename: Epawell:

Confidenti:

Welldeptha:

Gissymbol:

Abandonedd:

Nwlbu

Not Reported

Ν

Ν

11

AOG

OIL_GAS CAOG9A000019184

9-4

Not Reported

CAOG9A000019183

Ν 12/30/1899

11

Districtnu:	1	Apinumber:	03700393
Blmwell:	N	Redrillcan:	Not Reported
Dryhole:	N	Wellstatus:	1
Operatorna:	C.R.G. Properties, LTD		
Countyname:	Los Angeles	Fieldname:	Long Beach
Areaname:	Northwest Extension		
Section:	13		
Township:	04S	Range:	13W
Basemeridi:	SB	Elevation:	25.944
Locationde:	Not Reported		
Glat:	33.82934		
Glong:	-118.203779		
Gissourcec:	gps		
Comments:	41212088.ssf		
Leasename:	Nwlbu	Wellnumber:	9-6
Epawell:	Ν	Hydraulica:	Ν
Confidenti:	Ν	Spuddate:	12/30/1899
Welldeptha:	Not Reported	Redrillfoo:	Not Reported
Abandonedd:		Completion:	//
Gissymbol:	AOG	Site id:	CAOG9A000019184
24 South			OIL_GAS CAOG9A000019177
/2 - 1 Mile			•
Districtnu:	1	Apinumber:	03709791
Blmwell:	Ν	Redrillcan:	Not Reported
Dryhole:	Ν	Wellstatus:	
Operatorna:	C.R.G. Properties, LTD		
Countyname:	Los Angeles	Fieldname:	Long Beach
Areaname:	Northwest Extension		5
Section:	13		
Township:	04S	Range:	13W
Basemeridi:	SB	Elevation:	47.021
Locationde:	Not Reported		
Glat:	33.829065		
Glong:	-118.203245		
Gissourcec:	gps		
Comments:	41212088.ssf		
Leasename:	Nwlbu	Wellnumber:	9-3
Epawell:			
	Ν	Hydraulica:	Ν
Confidenti:	N N	Hydraulica: Spuddate:	N 12/30/1899

Redrillfoo:

Site id:

Completion:

25 NW 1/2 - 1 Mile

Welldeptha:

Gissymbol:

Abandonedd:

Not Reported

11

AOG

OIL_GAS CAOG9A000019751

Not Reported

CAOG9A000019177

11

D:		A · · ·	00700004
Districtnu:	1	Apinumber:	03706924
Blmwell:	Ν	Redrillcan:	Not Reported
Dryhole:	N	Wellstatus:	Р
Operatorna:	Chevron U.S.A. Inc.		
Countyname:	Los Angeles	Fieldname:	Dominguez
Areaname:	Any Area		
Section:	2		
Township:	04S	Range:	13W
Basemeridi:	SB	Elevation:	Not Reported
Locationde:	Not Reported		
Glat:	33.84899		
Glong:	-118.213694		
Gissourcec:	hud		
Comments:	Not Reported		
Leasename:	Del Amo 'A' (NCT-1)	Wellnumber:	2
Epawell:	N	Hydraulica:	Ν
Confidenti:	Ν	Spuddate:	12/30/1899
Welldeptha:	Not Reported	Redrillfoo:	Not Reported
Abandonedd:	//	Completion:	//
Gissymbol:	POG	Site id:	CAOG9A000019751
0.00,		0.10 .0.	

26 SSW 1/2 - 1 Mil

26 SSW 1/2 - 1 Mile			OIL_GAS	CAOG9A000019228
Districtnu:	1	Apinumber:	03709672	
Blmwell:	Ν	Redrillcan:	Not Reported	
Dryhole:	Ν	Wellstatus:	Р	
Operatorna:	Conoco Inc.			
Countyname:	Los Angeles	Fieldname:	Long Beach	
Areaname:	Northwest Extension		-	
Section:	14			
Township:	04S	Range:	13W	
Basemeridi:	SB	Elevation:	Not Reported	
Locationde:	Not Reported			
Glat:	33.830893			
Glong:	-118.20952			
Gissourcec:	hud			
Comments:	Not Reported			
Leasename:	Los Cerritos	Wellnumber:	1	
Epawell:	Ν	Hydraulica:	N	
Confidenti:	Ν	Spuddate:	12/30/1899	
Welldeptha:	Not Reported	Redrillfoo:	Not Reported	
Abandonedd:	//	Completion:		
Gissymbol:	PDH	Site id:	CAOG9A00001922	8

27 West 1/2 - 1 Mile

OIL_GAS CAOG9A000019547

Districtnu:	1	Apinumber:	03706061
Blmwell:	Ν	Redrillcan:	Not Reported
Dryhole:	Ν	Wellstatus:	P
Operatorna:	Tenacity Oil Co., Ltd.		
Countyname:	Los Angeles	Fieldname:	Any Field
Areaname:	Any Area		
Section:	11		
Township:	04S	Range:	13W
Basemeridi:	SB	Elevation:	Not Reported
Locationde:	Not Reported		
Glat:	33.841305		
Glong:	-118.216517		
Gissourcec:	hud		
Comments:	Not Reported		
Leasename:	Del Amo Estate	Wellnumber:	1
Epawell:	Ν	Hydraulica:	Ν
Confidenti:	Ν	Spuddate:	12/30/1899
Welldeptha:	Not Reported	Redrillfoo:	Not Reported
Abandonedd:	/ /	Completion:	11
Gissymbol:	PDH	Site id:	CAOG9A000019547
F28 South 1/2 - 1 Mile			OIL_GAS CAOG9A000019166
Districtnu:	1	Apinumber:	03706496
Blmwell:	N	Redrillcan:	Not Reported
Dryhole:	N	Wellstatus:	

Blmwell:	N	Redrillcan:	Not Reported	
Dryhole:	Ν	Wellstatus:	I	
Operatorna:	C.R.G. Properties, LTD			
Countyname:	Los Angeles	Fieldname:	Long Beach	
Areaname:	Northwest Extension			
Section:	13			
Township:	04S	Range:	13W	
Basemeridi:	SB	Elevation:	58.668	
Locationde:	Not Reported			
Glat:	33.828743			
Glong:	-118.203093			
Gissourcec:	gps			
Comments:	41212088.ssf			
Leasename:	Nwlbu	Wellnumber:	8-3	
Epawell:	Ν	Hydraulica:	Ν	
Confidenti:	Ν	Spuddate:	12/30/1899	
Welldeptha:	Not Reported	Redrillfoo:	Not Reported	
Abandonedd:	/ /	Completion:	11	
Gissymbol:	AOG	Site id:	CAOG9A000019166	

F29 South 1/2 - 1 Mile

OIL_GAS CAOG9A000019163

Districtnu:	4	Aninumbari	03706415	
Bimwell:	1 N	Apinumber: Redrillcan:	Not Reported	
Dryhole:	N	Wellstatus:	I	
•		wensialus.	I	
Operatorna:	C.R.G. Properties, LTD	Fieldname:	Long Doosh	
Countyname:	Los Angeles	Fieldname:	Long Beach	
Areaname:	Northwest Extension			
Section:	13	5	1014	
Township:	04S	Range:	13W	
Basemeridi:	SB	Elevation:	54.398	
Locationde:	Not Reported			
Glat:	33.828674			
Glong:	-118.203123			
Gissourcec:	gps			
Comments:	41212088.ssf			
Leasename:	Nwlbu	Wellnumber:	8-4	
Epawell:	Ν	Hydraulica:	N	
Confidenti:	Ν	Spuddate:	12/30/1899	
Welldeptha:	Not Reported	Redrillfoo:	Not Reported	
Abandonedd:	/ /	Completion:	/ /	
Gissymbol:	AOG	Site id:	CAOG9A000019163	
30 South			OIL_GAS C/	 AOG9A000019160
1/2 - 1 Mile				
Districtnu:	1	Apinumber:	03711306	
Blmwell:	Ν	Redrillcan:	Not Reported	
Dryhole:	Ν	Wellstatus:	P	
Operatorna:	Phillips Petroleum Company			
Countyname:	Los Angeles	Fieldname:	Long Beach	
Areaname:	Northwest Extension		0	
Section:	13			
Township:	04S	Range:	13W	
Basemeridi:	SB	Elevation:	Not Reported	
Locationde:	Not Reported			
Glat:	33.828486			
Glong:	-118.201757			
Gissourcec:	hud			

Wellnumber:

Hydraulica:

Spuddate:

Redrillfoo:

Site id:

Completion:

1

Ν

11

12/30/1899

Not Reported

CAOG9A000019160

F31 South 1/2 - 1 Mile

Comments:

Leasename:

Epawell:

Confidenti:

Welldeptha:

Gissymbol:

Abandonedd:

hud Not Reported

Ν

Ν

11

POG

Pacific Electric

Not Reported

OIL_GAS CAOG9A000019161

Districtnu:	1	Apinumber:	03722512
Blmwell:	Ν	Redrillcan:	Not Reported
Dryhole:	Ν	Wellstatus:	1
Operatorna:	C.R.G. Properties, LTD		
Countyname:	Los Angeles	Fieldname:	Long Beach
Areaname:	Northwest Extension		5
Section:	13		
Township:	04S	Range:	13W
Basemeridi:	SB	Elevation:	52.483
Locationde:	Not Reported		
Glat:	33.828495		
Glong:	-118.203236		
Gissourcec:	gps		
Comments:	41212088.ssf		
Leasename:	Nwlbu	Wellnumber:	8-7
Epawell:	N	Hydraulica:	N
Confidenti:	N	Spuddate:	12/30/1899
Welldeptha:	Not Reported	Redrillfoo:	Not Reported
Abandonedd:	/ /	Completion:	
Gissymbol:	AOG	Site id:	CAOG9A000019161
cicoymbol.	Noa		
South 1/2 - 1 Mile			OIL_GAS CAOG9A00001912
Districtnu:	1	Apinumber:	03713525
Blmwell:	Ν	Redrillcan:	Not Reported
Dryhole:	Ν	Wellstatus:	
Operatorna:	C.R.G. Properties, LTD		
Countyname:			
	Los Angeles	Fieldname:	Long Beach
Areaname:	Los Angeles Northwest Extension	Fieldname:	Long Beach
Areaname:	Northwest Extension	Fieldname:	Long Beach
Areaname: Section:	Northwest Extension 13		
Areaname:	Northwest Extension	Range:	13W
Areaname: Section: Township: Basemeridi:	Northwest Extension 13 04S SB		
Areaname: Section: Township:	Northwest Extension 13 04S	Range:	13W
Areaname: Section: Township: Basemeridi: Locationde: Glat:	Northwest Extension 13 04S SB Not Reported 33.828325	Range:	13W
Areaname: Section: Township: Basemeridi: Locationde: Glat: Glong:	Northwest Extension 13 04S SB Not Reported 33.828325 -118.203555	Range:	13W
Areaname: Section: Township: Basemeridi: Locationde: Glat: Glong: Gissourcec:	Northwest Extension 13 04S SB Not Reported 33.828325 -118.203555 gps	Range:	13W
Areaname: Section: Township: Basemeridi: Locationde: Glat: Glong: Gissourcec: Comments:	Northwest Extension 13 04S SB Not Reported 33.828325 -118.203555 gps 41212088.ssf	Range: Elevation:	13W 49.805
Areaname: Section: Township: Basemeridi: Locationde: Glat: Glong: Gissourcec: Comments: Leasename:	Northwest Extension 13 04S SB Not Reported 33.828325 -118.203555 gps 41212088.ssf Nwlbu	Range: Elevation: Wellnumber:	13W 49.805 9-2
Areaname: Section: Township: Basemeridi: Locationde: Glat: Glong: Gissourcec: Comments:	Northwest Extension 13 04S SB Not Reported 33.828325 -118.203555 gps 41212088.ssf	Range: Elevation:	13W 49.805
Areaname: Section: Township: Basemeridi: Locationde: Glat: Glong: Gissourcec: Comments: Leasename: Epawell: Confidenti:	Northwest Extension 13 04S SB Not Reported 33.828325 -118.203555 gps 41212088.ssf Nwlbu N N	Range: Elevation: Wellnumber: Hydraulica:	13W 49.805 9-2 N 12/30/1899
Areaname: Section: Township: Basemeridi: Locationde: Glat: Glong: Gissourcec: Comments: Leasename: Epawell:	Northwest Extension 13 04S SB Not Reported 33.828325 -118.203555 gps 41212088.ssf Nwlbu N	Range: Elevation: Wellnumber: Hydraulica: Spuddate: Redrillfoo:	13W 49.805 9-2 N
Areaname: Section: Township: Basemeridi: Locationde: Glat: Glong: Gissourcec: Comments: Leasename: Epawell: Confidenti: Welldeptha:	Northwest Extension 13 04S SB Not Reported 33.828325 -118.203555 gps 41212088.ssf Nwlbu N N N N	Range: Elevation: Wellnumber: Hydraulica: Spuddate:	13W 49.805 9-2 N 12/30/1899 Not Reported

OIL_GAS CAOG9A000019790

Districtnu:	1	Apinumber:	03706926
Blmwell:	Ň	Redrillcan:	Not Reported
Dryhole:	N	Wellstatus:	P
Operatorna:	Chevron U.S.A. Inc.		
Countyname:	Los Angeles	Fieldname:	Dominguez
Areaname:	Any Area		0
Section:	2		
Township:	04S	Range:	13W
Basemeridi:	SB	Elevation:	Not Reported
Locationde:	Not Reported		
Glat:	33.852198		
Glong:	-118.211301		
Gissourcec:	hud		
Comments:	Not Reported		
Leasename:	Del Amo 'B' (NCT-1)	Wellnumber:	1
Epawell:	Ν	Hydraulica:	Ν
Confidenti:	Ν	Spuddate:	12/30/1899
Welldeptha:	Not Reported	Redrillfoo:	Not Reported
Abandonedd:	11	Completion:	11
Gissymbol:	POG	Site id:	CAOG9A000019790

34 NW 1/2 -

14 IW /2 - 1 Mile			OIL_GAS	CAOG9A0000197
Districtnu:	1	Apinumber:	03706925	
Blmwell:	Ν	Redrillcan:	Not Reported	
Dryhole:	Ν	Wellstatus:	Р	
Operatorna:	Chevron U.S.A. Inc.			
Countyname:	Los Angeles	Fieldname:	Dominguez	
Areaname:	Any Area			
Section:	2			
Township:	04S	Range:	13W	
Basemeridi:	SB	Elevation:	Not Reported	
Locationde:	Not Reported			
Glat:	33.850872			
Glong:	-118.213411			
Gissourcec:	hud			
Comments:	Not Reported			
Leasename:	Del Amo 'A' (NCT-1)	Wellnumber:	3	
Epawell:	Ν	Hydraulica:	N	
Confidenti:	N	Spuddate:	12/30/1899	
Welldeptha:	Not Reported	Redrillfoo:	Not Reported	
Abandonedd:	11	Completion:	11	
Gissymbol:	PDH	Site id:	CAOG9A00001977	73

OIL_GAS CAOG9A000019165

Districtnu: Blmwell: Dryhole: Operatorna: Countyname: Areaname: Section: Township: Basemeridi: Locationde: Glat: Glong: Gissourcec: Comments: Leasename: Epawell: Confidenti: Welldeptha: Abandonedd: Gissymbol:

1 Ν Ν A. J. Delaney Los Angeles Northwest Extension 13 04S SB Not Reported 33.828715 -118.194546 hud Not Reported Not Reported Ν Ν Not Reported 11 POG

Apinumber: Redrillcan: Wellstatus: Fieldname:

Range: Elevation:

Wellnumber: Hydraulica: Spuddate: Redrillfoo: Completion: Site id:

03709345 Not Reported Ρ

Long Beach

13W Not Reported

23 Ν 12/30/1899 Not Reported 11 CAOG9A000019165

36 SSE 1/2 - 1 Mile

> Districtnu: Blmwell: Dryhole: Operatorna: Countyname: Areaname: Section: Township: Basemeridi: Locationde: Glat: Glong: Gissourcec: Comments: Leasename: Epawell: Confidenti: Welldeptha: Abandonedd:

Gissymbol:

1 Ν Ν Queen and Scott Los Angeles Northwest Extension 13 04S SB Not Reported 33.827881 -118.196957 hud Not Reported Scott Ν Ν Not Reported 11 POG

Apinumber: Redrillcan: Wellstatus: Fieldname:

Range: Elevation:

Wellnumber: Hydraulica: Spuddate: Redrillfoo: Completion: Site id:

OIL_GAS

CAOG9A000019118

03709884 Not Reported

Long Beach

Ρ

13W Not Reported

2 Ν 12/30/1899 Not Reported 11 CAOG9A000019118

#### AREA RADON INFORMATION

State Database: CA Radon

Radon Test Results

Zipcode	Num Tests	>4 pCi/L
	<u> </u>	
90805	11	0

Federal EPA Radon Zone for LOS ANGELES County: 2

Note: Zone 1 indoor average level > 4 pCi/L. : Zone 2 indoor average level >= 2 pCi/L and <= 4 pCi/L. : Zone 3 indoor average level < 2 pCi/L.

Federal Area Radon Information for LOS ANGELES COUNTY, CA

Number of sites tested: 63

Area	Average Activity	% <4 pCi/L	% 4-20 pCi/L	% >20 pCi/L
Living Area - 1st Floor	0.711 pCi/L	98%	2%	0%
Living Area - 2nd Floor	Not Reported	Not Reported	Not Reported	Not Reported
Basement	0.933 pCi/L	100%	0%	0%

## PHYSICAL SETTING SOURCE RECORDS SEARCHED

#### **TOPOGRAPHIC INFORMATION**

USGS 7.5' Digital Elevation Model (DEM)

Source: United States Geologic Survey

EDR acquired the USGS 7.5' Digital Elevation Model in 2002 and updated it in 2006. The 7.5 minute DEM corresponds to the USGS 1:24,000- and 1:25,000-scale topographic quadrangle maps. The DEM provides elevation data with consistent elevation units and projection.

Scanned Digital USGS 7.5' Topographic Map (DRG)

Source: United States Geologic Survey

A digital raster graphic (DRG) is a scanned image of a U.S. Geological Survey topographic map. The map images are made by scanning published paper maps on high-resolution scanners. The raster image is georeferenced and fit to the Universal Transverse Mercator (UTM) projection.

#### HYDROLOGIC INFORMATION

Flood Zone Data: This data, available in select counties across the country, was obtained by EDR in 2003 & 2011 from the Federal Emergency Management Agency (FEMA). Data depicts 100-year and 500-year flood zones as defined by FEMA.

NWI: National Wetlands Inventory. This data, available in select counties across the country, was obtained by EDR in 2002 and 2005 from the U.S. Fish and Wildlife Service.

#### HYDROGEOLOGIC INFORMATION

AQUIFLOW^R Information System

Source: EDR proprietary database of groundwater flow information

EDR has developed the AQUIFLOW Information System (AIS) to provide data on the general direction of groundwater flow at specific points. EDR has reviewed reports submitted to regulatory authorities at select sites and has extracted the date of the report, hydrogeologically determined groundwater flow direction and depth to water table information.

#### **GEOLOGIC INFORMATION**

Geologic Age and Rock Stratigraphic Unit

Source: P.G. Schruben, R.E. Arndt and W.J. Bawiec, Geology of the Conterminous U.S. at 1:2,500,000 Scale - A digital representation of the 1974 P.B. King and H.M. Beikman Map, USGS Digital Data Series DDS - 11 (1994).

STATSGO: State Soil Geographic Database

Source: Department of Agriculture, Natural Resources Conservation Services

The U.S. Department of Agriculture's (USDA) Natural Resources Conservation Service (NRCS) leads the national Conservation Soil Survey (NCSS) and is responsible for collecting, storing, maintaining and distributing soil survey information for privately owned lands in the United States. A soil map in a soil survey is a representation of soil patterns in a landscape. Soil maps for STATSGO are compiled by generalizing more detailed (SSURGO) soil survey maps.

SSURGO: Soil Survey Geographic Database

Source: Department of Agriculture, Natural Resources Conservation Services (NRCS) Telephone: 800-672-5559

SSURGO is the most detailed level of mapping done by the Natural Resources Conservation Services, mapping scales generally range from 1:12,000 to 1:63,360. Field mapping methods using national standards are used to construct the soil maps in the Soil Survey Geographic (SSURGO) database. SSURGO digitizing duplicates the original soil survey maps. This level of mapping is designed for use by landowners, townships and county natural resource planning and management.

### PHYSICAL SETTING SOURCE RECORDS SEARCHED

#### LOCAL / REGIONAL WATER AGENCY RECORDS

FEDERAL WATER WELLS

PWS: Public Water Systems

Source: EPA/Office of Drinking Water

Telephone: 202-564-3750

Public Water System data from the Federal Reporting Data System. A PWS is any water system which provides water to at least 25 people for at least 60 days annually. PWSs provide water from wells, rivers and other sources.

PWS ENF: Public Water Systems Violation and Enforcement Data

Source: EPA/Office of Drinking Water

Telephone: 202-564-3750

Violation and Enforcement data for Public Water Systems from the Safe Drinking Water Information System (SDWIS) after August 1995. Prior to August 1995, the data came from the Federal Reporting Data System (FRDS).

USGS Water Wells: USGS National Water Inventory System (NWIS) This database contains descriptive information on sites where the USGS collects or has collected data on surface water and/or groundwater. The groundwater data includes information on wells, springs, and other sources of groundwater.

STATE RECORDS

Water Well Database Source: Department of Water Resources Telephone: 916-651-9648

California Drinking Water Quality Database

Source: Department of Health Services

Telephone: 916-324-2319

The database includes all drinking water compliance and special studies monitoring for the state of California since 1984. It consists of over 3,200,000 individual analyses along with well and water system information.

#### **OTHER STATE DATABASE INFORMATION**

California Oil and Gas Well Locations Source: Department of Conservation Telephone: 916-323-1779 Oil and Gas well locations in the state.

#### RADON

State Database: CA Radon Source: Department of Health Services Telephone: 916-324-2208 Radon Database for California

Area Radon Information

Source: USGS Telephone: 703-356-4020 The National Radon Database has been developed by the U.S. Environmental Protection Agency (USEPA) and is a compilation of the EPA/State Residential Radon Survey and the National Residential Radon Survey. The study covers the years 1986 - 1992. Where necessary data has been supplemented by information collected at private sources such as universities and research institutions.

EPA Radon Zones Source: EPA Telephone: 703-356-4020 Sections 307 & 309 of IRAA directed EPA to list and identify areas of U.S. with the potential for elevated indoor radon levels.

## PHYSICAL SETTING SOURCE RECORDS SEARCHED

#### OTHER

Airport Landing Facilities: Private and public use landing facilities Source: Federal Aviation Administration, 800-457-6656

Epicenters: World earthquake epicenters, Richter 5 or greater Source: Department of Commerce, National Oceanic and Atmospheric Administration

California Earthquake Fault Lines: The fault lines displayed on EDR's Topographic map are digitized quaternary fault lines, prepared in 1975 by the United State Geological Survey. Additional information (also from 1975) regarding activity at specific fault lines comes from California's Preliminary Fault Activity Map prepared by the California Division of Mines and Geology.

#### STREET AND ADDRESS INFORMATION

© 2010 Tele Atlas North America, Inc. All rights reserved. This material is proprietary and the subject of copyright protection and other intellectual property rights owned by or licensed to Tele Atlas North America, Inc. The use of this material is subject to the terms of a license agreement. You will be held liable for any unauthorized copying or disclosure of this material.



Log Out | NPMS Home | About NPMS Dat

qD

4

B

BD

🍫 🗙 🖓 Google

• 22 •

s Internet Explorer provided by Haley & Aldrich, Inc. hmsa.dot.gov/PublicViewer/composite.jsf

³revention Plan... 2 AIHA - American Industri... 💽 H&A Search 🔞 H&A IT User Portal

2 4747 Daisy Avenue, Long B...

5

Help

96% ] {



hmsa.dot.gov/PublicViewer/composite.jsf

ls Help

³revention Plan... 😰 AIHA - American Industri... 🔖 H&A Search 🔞 H&A IT User Portal

4747 Daisy Avenue, Long B...



Log Out | NPMS Home | About NPMS Dai

es (scale depe	Map Layer Results	esults		Albertania and Alberta	AVIEW COSTON				an ann an Airt	State Bark	×
				Please s	elect the ma	Please select the map layer you are interested	re intereste	d in:			
	Gas Tran	Gas Transmission Pipelines	elines	Hazardous	Hazardous Liquid Pipelines	nes LNG Plants		Breakout Tanks	S		
ependent)	Highly Po	<b>Highly Populated Areas</b>		Other Populated Areas	ed Areas			Ĩ			
	4 record(s) found	5) found								10101	
scale depende	OPERATOR ID	OPERATOR OPERATOR	SYSTEM	COMMODITY	COMMODITY	COMMODITY INTERSTATE DESCRIPTION DESIGNATION	STATUS	PERSON TO CONTACT	ENTITY TO CONTACT	CONTACT	PHONE/F
(scale depende									0.0000000000000000000000000000000000000	ATTN:	CIES NO.
ĮII.	31460	DOD DEFENSE ENERGY SUPPORT CENTER	NOR WALK Product	Non-HVL Product	JET FUEL	z	In Service	John ODonovan (Staff Engineer)		ATTN: DESC- FQ, 8725 Phonet (7 John J. 8309 Fax: Kingman 8331 Ema Rd. / Suite john.odon 2941, Fort john.odon Belvoir VA Belvoir VA	Phonet (7 8309 Fax: 8331 Ema john.odon
Places		PLAINS	PLAINS							333 Clay Street, 1	Phone: (7
	300	L.P	WEST COAST PIPELINE	Crude Oil	CRUDE OIL	Z	In Service	C	Integrity Suite Department 1600, Housto	3 =	4337 Fax 4166 Ema jvaldeck@
			DIATNO							2	
	300	PIPELINE, L.P.	WEST COAST PIPELINE	Crude Oil	CRUDE OIL	z	In Service	C	Integrity Suite Department 1600, , Houstor TX 770	02	4337 Fax: 4166 Ema jvaldeck@
nagery	26136	PARAMOUNT PETROLEUM LINE 160 CORP		Non-HVL Product		Z	In Service	Richard Mellor (Engineering		14700 Phone: (5 Downey 2060 261 Ave, , 529-8061	Phone: (5 2060 261: 529-8061

96%

Internet | Protected Mode: On

🛛 🔸 🗙 🐫 Google

2

(آل) •

From:	Schlotterbeck, Dave
То:	"RB4-publicrecords@waterboards.ca.gov"
Subject:	Records Request - 4747 Daisy Avenue, Long Beach, CA
Date:	Thursday, June 27, 2013 1:14:00 PM

Hi

I am interested in finding out if there are any records on file within any departments at the LA Regional Water Quality Control Board for the property located at **4747 Daisy Avenue in Long Beach, CA**. Please let me know if any files exist and I will schedule an appointment for a file review. Thank you.

David Schlotterbeck, REA HALEY & ALDRICH 3187 Red Hill Avenue, Suite 155 Costa Mesa, California 92626-3410 Tel: 714.371.1812 Fax: 714.371.1862 Cell: 714.944.4021 dschlotterbeck@haleyaldrich.com www.HaleyAldrich.com

From:	Villar, Rosie@Waterboards
То:	Schlotterbeck, Dave
Cc:	Gallardo, Laura@Waterboards
Subject:	File Review Request/Tracking No. 2013062804
Date:	Wednesday, July 10, 2013 2:16:20 PM

******The Los Angeles Regional Water Quality Control Board is going paperless, please submit future file review requests via e-mail to <u>RB4-publicrecords@waterboards.ca.gov</u>.******

Thank you for your request to review Regional Board records for the sites at:

• 4747 Daisy Ave., Long Beach

The Regional Board has reviewed its files and has concluded that it does not have any records that are responsive to your request.

Thank you, Rosie Villar rvillar@waterboards.ca.gov

--

Haley & Aldrich, Inc. 3187 Red Hill Avenue #155 Costa Mesa, CA 92626-3410

Tel: 714.371.1800 HaleyAldrich.com

#### Fax Transmittal Sheet



Date	27 June 2013	Time:	1330 PST	
From the desk of:	<i>David Schlotterbeck (714) 94</i> Environmental Scientist Email: dschlotterbeck@hale		n	
То	Department of Toxic Substances Chatsworth, California Attn: Regional Records Coordina			
Fax Number	(818) 717-6526			
	1 Page - Includes cover sheet.			

## MESSAGE:

DTSC Records Review Coordinator (Vivien Tutaan) -

I would like to review **all** available files for the following property:

4747 Daisy Avenue Long Beach, CA

Thank you. Please call, or email me, to schedule a file review.

-David Schlotterbeck

NOTICE: The information contained in this communication is confidential and privileged proprietary information intended only for the individual or entity to whom it is addressed. Any unauthorized use, distribution, copying or disclosure of this communication is prohibited. If you have received this communication in error, please contact the sender immediately.

Please call 714.371.1800 if there is a problem with this fax transmission.

C:\Users\dschlotterbeck\Documents\Projects\Integral Communities Long Beach\Regulatory Agencies\DTSC\DTSC - Chatsworth File Request Fax.docx **Department of Toxic Substances Control** 

Matthew Rodriguez Secretary for **Environmental Protection**  Deborah O. Raphael, Director 9211 Oakdale Avenue Chatsworth, California 91311

July 3, 2013

Mr. David Schlotterbeck Haley & Aldrich, Inc. 3187 Red Hill Avenue #155 Costa Mesa, CA 92626-3410

4747 Daisy Avenue, Long Beach, CA PR #30628131

Dear Mr. Schlotterbeck:

We have received your Public Records Act Request for records from the Department of Toxic Substances Control.

After a thorough review of our files we have found that no such records exist at this office pertaining to the site/facility referenced above.

We would like to inform you about Envirostor, a database that provides information and documents on over 5,000 DTSC cleanup sites. EnviroStor can be accessed at: http://www.envirostor.dtsc.ca.gov/public. Also, a computer is available in the Central Files of each DTSC Regional Office for use by community members to view EnviroStor.

If you have any questions, would like further information regarding your request or would like an appointment to visit Chatsworth's Central Files, please contact me at (818) 717-6522.

Sincerely,

Glenn Castillo/cs Regional Records Coordinator





Edmund G. Brown Jr. Governor



Haley & Aldrich, Inc. 3187 Red Hill Avenue #155 Costa Mesa, CA 92626-3410

Tel: 714.371.1800 HaleyAldrich.com

#### Fax Transmittal Sheet



Date	27 June 2013	Time:	1345 PST
From the desk of:	<i>David Schlotterbeck (714)</i> 944 Environmental Scientist Email: dschlotterbeck@haleya		
То	City of Long Beach Department of Human and Health S Attn: Nelson Kerr, Environmental		
Fax Number	(562) 570-4038		
	1 Page - Includes cover sheet.		

## **MESSAGE**:

### **RECORS REQUEST**

I would performing a Phase I Environmental Site Assessment on the property located at 4747 Daisy Avenue in Long Beach, CA and would like to know if your department (Health and Fire Departments) has any records on file related to the use, storage or disposal of hazardous materials/waste; or records on underground storage tanks.

Thank you. Please call, or email me, to schedule a file review.

-David Schlotterbeck

NOTICE: The information contained in this communication is confidential and privileged proprietary information intended only for the individual or entity to whom it is addressed. Any unauthorized use, distribution, copying or disclosure of this communication is prohibited. If you have received this communication in error, please contact the sender immediately.

#### Please call 714.371.1800 if there is a problem with this fax transmission.

C:\Users\dschlotterbeck\Documents\Projects\Integral Communities Long Beach\Regulatory Agencies\Long Beach\Long Beach File Request Fax.docx



Please tell us about your request and where we should send your documents.				
Name:		Today's Date:		
Telephone:	Alternate to	elephone:		
Your Company (If applicable):	1			
Mailing Address:				
Email:				
I want to check the status of a request I previo	usly submitte	ed Date submitted:		
Requested Documents:				

## Integral Daisy Avenue 4747 Daisy Avenue

4747 Daisy Avenue Long Beach, CA

Inquiry Number: 03650608.7 July 02, 2013

# The EDR Environmental LienSearch[™] Report



440 Wheelers Farms Road Milford, CT 06461 800.352.0050 www.edrnet.com

## EDR Environmental LienSearch™ Report

The EDR Environmental LienSearch Report provides results from a search of available current land title records for environmental cleanup liens and other activity and use limitations, such as engineering controls and institutional controls.

A network of professional, trained researchers, following established procedures, uses client supplied address information to:

- search for parcel information and/or legal description;
- search for ownership information;
- research official land title documents recorded at jurisdictional agencies such as recorders' offices, registries of deeds, county clerks' offices, etc.;
- access a copy of the deed;
- · search for environmental encumbering instrument(s) associated with the deed;
- provide a copy of any environmental encumbrance(s) based upon a review of key words in the instrument(s) (title, parties involved, and description); and
- provide a copy of the deed or cite documents reviewed.

*Thank you for your business.* Please contact EDR at 1-800-352-0050 with any questions or comments.

#### **Disclaimer - Copyright and Trademark Notice**

This report was prepared for the use of Environmental Data Resources, Inc., and Nationwide Environmental Title Research LLC, exclusively. This report is neither a guarantee of title, a commitment to insure, or a policy of title insurance. **NO WARRANTY, EXPRESSED OR IMPLIED, IS MADE WHATSOEVER IN CONNECTION WTH THIS REPORT.** Environmental Data Resources, Inc. (EDR) and Nationwide Environmental Title Research LLC specifically disclaim the making of any such warranties, including without limitation, merchantability or fitness for a particular use or purpose. The information contained in this report is retrieved as it is recorded from the various agencies that make it available. The total liability is limited to the fee paid for this report.

Copyright 2012 by Environmental Data Resources, Inc. All rights reserved. Reproduction in any media or format, in whole or in part, of any report or map of Environmental Data Resources, Inc., or its affiliates, is prohibited without prior written permission.

EDR and its logos are trademarks of Environmental Data Resources, Inc. or its affiliates.All other trademarks used herein are the property of their respective owners.

## EDR Environmental LienSearch™ Report

#### TARGET PROPERTY INFORMATION

#### ADDRESS

Integral Daisy Avenue 4747 Daisy Avenue Long Beach, CA

#### **RESEARCH SOURCE**

Source 1: Los Angeles County Assessor Source 2: Los Angeles County Recorder

#### **DEED INFORMATION**

#### Deed 1:

Type of Deed: Grant Deed Grantor: Lowell D. Mathews & Melba Mathews, husband and wife Grantee: Long Beach Area Council, Boy Scouts of America Deed Recorded: 03/21/1958 Instrument: 191

#### Deed 2:

Type of Deed: Corporation Grant Deed Grantor: Long Beach Area Council, Boy Scouts of America Grantee: Lowell D. Mathews & Melba Mathews, husband and wife Deed Recorded: 05/08/1958 Instrument: 884

#### Deed 3:

Type of Deed: Grant Deed Grantor: Lowell D. Mathews & Melba Mathews, husband and wife Grantee: Long Beach Area Council, Boy Scouts of America Deed Recorded: 05/08/1958 Instrument: 885

#### LEGAL DESCRIPTION

Part of Lot 15, in Tract 10396, according to the map or plat thereof, as filed of record in Book 154, Pages 31 through 33, Los Angeles County, State of California

Property Identifier: 7133-016-005

#### ENVIRONMENTAL LIEN

Found:

Not Found:

X

#### OTHER ACTIVITY AND USE LIMITATIONS (AULs)

	EDR Enviro	nmental LienSearch™ Report
Found:	Not Found:	

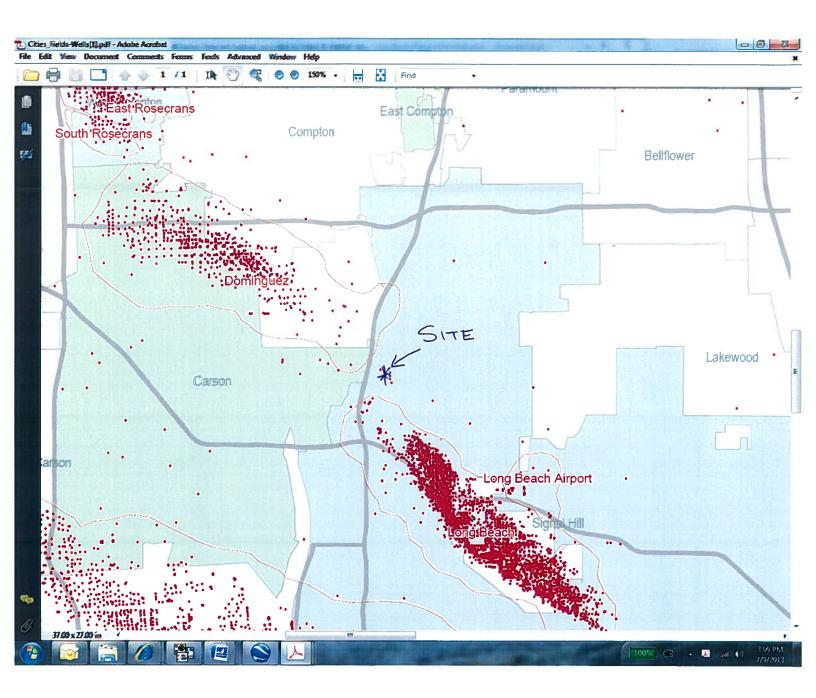
## EDR Environmental LienSearch[™] Report

Deed - Exhibit

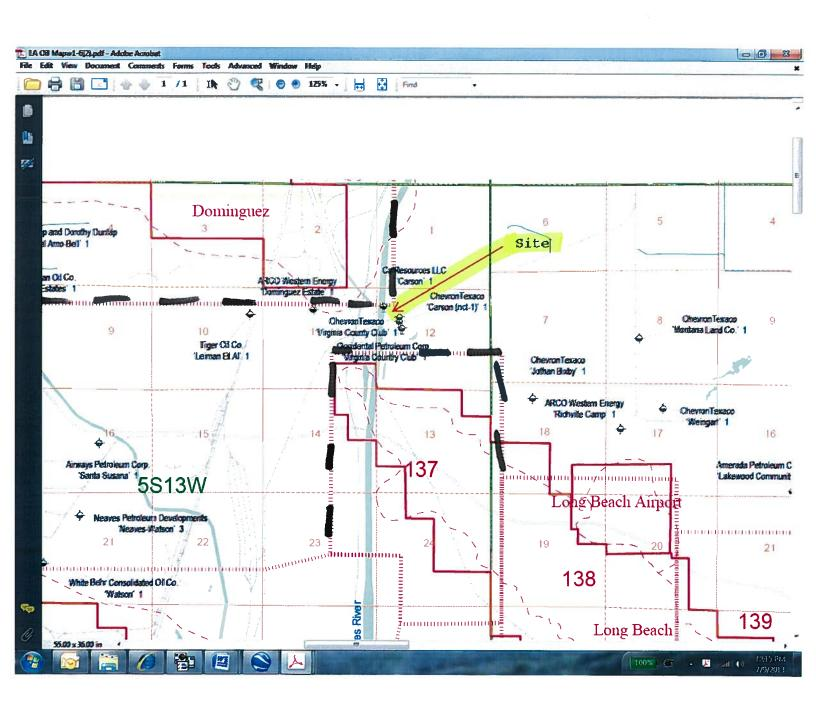
Press       Attaches and Press         Attaches and Press       Attaches and Press         FOR A VALUABLE CONSIDERATION receipt of which is hereby acknowledged.         LOWEL D. MATHENS and MELBA MATHENS, husband and wire,         hereby CRANT(s) to         DAMA         DAMA CONNECTION         DAMA CONNECTION         DAMA         DAMA         DAMA CONNECTION         DAMA         DAMA </th <th>ALTINITING</th> <th>LINE FOR RECORDER'S USE</th>	ALTINITING	LINE FOR RECORDER'S USE
LONEIL D. MATTERNS and MEIBA MATTERNS, husband and wife, hereby GRANT(S) to LONG BEACH AREA COUNCIL, BOY SOCUTS OF AMERICA the following described real property in the state of California, county of Los Angeles: That portion of Lot 15 of Tract No. 10396, in the city of Long Beach, as per map recorded in book 15k pages 31 to 33 inclusive, of Maps, in the office of the county recorder of acid county, lying southerly of a line extending westerly from a point in the easterly line of said lot distant northerly thereron 20,000 feet from the most southerly corner of said lot to a point in the southwesterly line of said lot distant northerly thereon 70,000 feet from the most southerly corner. SUBJECT TD: General and special county and city taxes for the fiscal year 1959-1959, a lien not payable. Covenants, conditions, restrictions, reservations, rights, rights of way, and easements of record. MARCH 4, 1958 Marce or CALHFORNIA COUNTY OF Los Angeles Marce in the the present 8 where mare 8 & 87 WITNESS my hand and divide the way. WITNESS my hand and divide the way and the state of the there WITNESS my hand and divide the way. WITNESS my hand and divide the way and the state of the s		Alix I. R. S. \$
hereby GRANT(S) to         LONG BEACH AREA COUNCIL, BOY SOUTS OF AMERICA         the following described real property in the state of California, county of Los Angeles:         That portion of Lot 15 of Treat No. 10396, in the city of Long Beach, as per map recorded in book 154 pages 31 to 33 inclusive, of Maps, in the office of the county recorder of said county, lying southerly of a line extending westerly from a point in the esterily line of said lot distant northerly thereon 20.00 feet from the most southerly corner.         SUBJECT TO: General and special county and city taxes for the fiscal year 1958-1959, a lien not payable. Covenants, conditions, restrictions, reservations, rights, rights of way, and easements of record.         Dated:       MARCH 4, 1958         Name to be be presed & where same S are used to the water intermed and advective.       State of California (State Presed S) and the same State S are used to the water intermed and advective.         Name to be to present 8 where same S are used to take water intermed and advective.       State County of a sume S are water and the water intermed and advective.         Neme to be the present 8 where same S are water beto the water intermed and advective.       State County of a sume S are water and the water intermed and advective.         Neme to be the present 8 where same S are water beto and advective.       State County of a read State.         Neme to be the present 8 where same S are water beto for water.         Neme to be the present 8 where same S are water beto for water beto for water beto	FOR A VALUABLE CONSIDERATION, receipt of w	shich is hereby acknowledged.
LONG BEACH AREA COUNCIL, BOT SCOUTS OF AMERICA         the following described real property in the state of California, county of Los Angeles:         That portion of Lot 15 of Treat No. 10396, in the city of Long Beach, as per map recorded in book 154 pages 31 to 33 inclusive, of Maps, in the office of the county recorder of said county, lying southerly of a line extending westerly from a point in the sectory line of said lot distant northerly thereon 20.00 feet from the most southerly corner.         SUBJECT TO: General and special county and city taxes for the fiscal year 1958-1959, a lien not payable. Covenants, conditions, restrictions, reservations, rights, rights of way, and easements of record.         Dated:       MARCH 1, 1958         State Of CALIFORNIA COUNTY OF       SS.         Los Angeles       SS.         Name the to the before may and MELBA MATHENS, restrictions, reservations, and MELBA MATHENS, when and and decided that they when well and MELBA MATHENS, when and and decided that they         WITNESS much and and decided that they       SFACE BELOW FOR RECOMDERT'S USE ONLY         WHEN RECONCEL AND TABLET, SOUTS OF AMERICA       MARCH 1, 1958 ATE 8 A.M. REAL MARKES, THE SUB ATE 8.A.M. REAL THE SUB ATE 8.A.M. RE to EL COUNTY RECORDER	LOWELE D. MATHEWS and MELBA MATHEW	NS, husband and wife,
the following described real property in the state of California, county of Los Angeles:         That portion of Lot 15 of Tract No. 10396, in the city of Long Beach, as per map recorded in book 15h pages 31 to 33 inclusive, of Maps, in the office of the county recorder of acid county, lying southerly of a line extending westerly from a point in the easterly line of said lot distant northerly thereon 20.00 feet from the most southerly corner of said lot to a point in the southerly corner of said lot to a point in the southerly corner of said lot to a point in the southerly corner.         SUBJECT TO: General and special county and city taxes for the fiscal year 1958-1959, a line not payable.         Covenients, conditions, restrictions, reservations, rights, rights of way, and easements of record.         Dated:       MARCH 4, 1958         State Of california       State Of way, and easements of record.         Dated:       MARCH 4, 1958         State Of california       State Of way, and easements of record.         Dated:       MARCH 4, 1958         State Of california       State Of way.         March h, 1958       State Of way. <td>hereby GRANT(S) to</td> <td></td>	hereby GRANT(S) to	
That portion of Lot 15 of Tract No. 10396, in the city of Long         Deach, as per map recorded in book 151 pages 31 to 33 inclusive,         of Maps, in the office of the county recorder of said county,         lying southerly of a line extending westerly from a point in the         esterly line of said lot distant northerstry thereon 70.00         from the most southerly corner of said lot to a point in the         southwesterly line of said lot distant northersterly thereon 70.00         feet from the most southerly corner.         SUBJECT TO: General and special county and city taxes for the fiscal year 1958-1959, a lien not payable.         Covenants, conditions, restrictions, reservations, rights, rights of way, and easements of record.         Dated:       MARCH 1, 1958         Narch h, 1958       State of county recomment and submethered to the the press 8 where name 8 are submethered to the way and submethered to the submethered to the way and to define adv.         March h, 1958       State of county recomment and and where a submethered to the submethered to the way and to define adv.         March h, 1958       State of near 8 where name 8 are submethered to the way and the submethered to t	LONG BEACH AREA COUNCIL, BOY SCOUT	IS OF AMERICA
Beach, as per map recorded in book 15k pages 31 to 33 inclusive, of Maps, in the office of the county recorder of said county, lying southerly of a line extending westerly from a point in the easterly line of said lot distant northerly thereon 20,00 feet from the most southerly corner. SUBJECT TO: General and special county and city taxes for the fiscal year 1958-1959, a lien not payable. Covenants, conditions, restrictions, reservations, rights, rights of way, and easements of record. Dated: MARCH 4, 1958 STATE OF CALIFORNIA COUNTY OF SS. Los Angeles March h, 1958 Los Angeles March h, 1958 Los Angeles March h, 1958 Low and and addingted that they - crucid the same WITNESS my hand and definitional (Scal). MARCH AREA COUNCIL, BOT SCOUTS OF AMERICA WHEN RECORDED MAL TO LONG ERACH AREA COUNCIL, BOT SCOUTS OF AMERICA MAR 21 1958 AT 8 AM. AN ELE COUNTY RECORDER MAR 21 1958 AT 8 AM. MAR 21 1958 AT 8 A.M. MAR 21 1958 AT 8 A.M.	the following described real property in the state of (	California, county of Los Angeles:
year 1958-1959, a lien not payable. Covenants, conditions, restrictions, reservations, rights, rights of way, and easements of record.         Dated:       MARCH 1, 1958         State of callfornia county of       Ss.         Los Angeles       Ss.         Une the undersigned, a Notary Public in and for said County and State, personally appeared LOWELL D. MATHENS and MELBA MATHENS,       Datella D. Activities only         known to be to be the person 3 where name 3 after subscribed to the within instrument and acknowledged that they	Beach, as per map recorded in of Maps, in the office of the lying southerly of a line extended easterly line of said lot dist from the most southerly corner southwesterly line of said lot	book 154 pages 31 to 33 inclusive, county recorder of said county, ending westerly from a point in the tant northerly thereon 20.00 feet r of said lot to a point in the t distant northwesterly thereon 70.00
year 1958-1959, a lien not payable. Covenants, conditions, restrictions, reservations, rights, rights of way, and easements of record. Dated: MARCH 4, 1958 STATE OF CALIFORNIA COUNTY OF SS. Los Angeles County and MELBA MATHEWS, SPACE BELOW FOR RECORDER'S USE ONLY SPACE BELOW FOR RECORDER'S USE ONLY SPACE BELOW FOR RECORDER'S USE ONLY STINESS my hand and devid wait State. WHEN RECORDED MAIL TO IONG REACH AREA COUNCIL, BOY SCOUTS OF AMERICA 4) L East 37th Street SS. MAR 21 1958 AT 8 A.M. WE LEE COUNTY RECORDER		
STATE OF CALIFORNIA COUNTY OF       SS.         Log Angeles       SS.         On       March 1, 1958         hefore me, the undersigned, a Notary Public in and for said County and State, personally appeared IONELL D. MATHEWS and MELBA MATHEWS,         known to me to be the person 3 where name 3 & BTC subscribed to the within instrument and acknowledged that they       SPACE BELOW FOR RECORDER'S USE ONLY         KITNESS my hand and official seal.       SPACE BELOW FOR RECORDER'S USE ONLY         WHEN RECORDED MAIL TO       Notary Public in and for said County and State.         WHEN RECORDED MAIL TO       IONG REACH AREA COUNCIL, BOY, SCOUTS OF AMERICA         WAR 21 1958       AT 8 A.M. RAY E LEE, COUNTY RECORDER	year 1958-1959, alien not pay Covenants, condit	vable. tions, restrictions, reservations, rights,
COUNTY OF       SS.         Los Angeles       SS.         On       March 1, 1958         before me, the undersigned, a Notary Public in and for said County and State, personally appeared       Space Below For Recorder's Use ONLY         LOWELL D. MATHENS and MELBA MATHENS,       Space Below For Recorder's Use ONLY         known to me to be the person 3 whose name 3 are subscribed to the within instrument and acknowledged that       Space Below For Recorder's Use ONLY         KITNESS my hand and official seak.       State.         WHEN RECORDED MAIL TO       Of LOS ANGELES COUNTY, CALF.         IONG BEACH AREA COUNCIL, BOY SCOUTS OF AMERICA       MAR 21 1958 AT 8 A.M.         WAR 21 1958 AT 8 A.M.       RAY E. LEE, COUNTY RECORDER	year 1958-1959, a lien not pay Covenants, condit rights of way, and easements of	vable. tions, restrictions, reservations, rights,
Interfore me, the Undersigned, a Notary Public in and for said County and State, personally appeared LOWELL D. MATHENS and MELBA MATHENS,         Inown to me to be the person 3 whose name 3 8TC subscribed to the within instrument and acknowledged that they executed the same.         WITNESS my hand and official seal.         (Seal)       Outte B. Culley Notary Public in and for said County and State.         WHEN RECORDED MAIL TO         IONG BEACH AREA COUNCIL, BOY SCOUTS OF AMERICA         401 East 37th Street	year 1958-1959, a lien not pay Covenants, condit rights of way, and easements of	vable. tions, restrictions, reservations, rights,
known to me to be the person 3 whose name 3 & 378       SPACE BELOW FOR RECORDER'S USE ONLY         subscribed to the within instrument and acknowledged that       SPACE BELOW FOR RECORDER'S USE ONLY         they       executed the same.         WITNESS my hand and official scal.       Recorded in official scal.         (Seal)       Outt       B. Outt         Notary Public in and for said County and State.       RECORDED IN OFFICIAL RECORDS         WHEN RECORDED MAIL TO       Of LOS ANGELES COUNTY, CALIF.         IONG BEACH AREA COUNCIL, BOY SCOUTS OF AMERICA       MAR 21 1958 AT 8 A.M.         401 East 37th Street       RAT 8 A.M.	year 1958-1959, a lien not pay Covenants, condit rights of way, and casements of Dated: MARCH 4, 1958 STATE OF CALIFORNIA COUNTY OF Los Angeles	Table. Dions, restrictions, reservations, rights, of record.
ISEAD.         Notary Public in and for said County and State.         RECORDED IN OFFICIAL RECORDS         OF LOS ANGELES COUNTY, CALIF.         FOR TITLE INSURANCE & TRUST CO.         IONG BEACH AREA COUNCIL, BOY SCOUTS OF AMERICA       MAR 21 1958 AT 8 A.M.         401 East 37th Street       RAY E. LEE, COUNTY RECORDER	year 1958-1959, a lien not pay Covenants, condit rights of way, and easements of Dated: MARCH 4, 1958 STATE OF CALIFORNIA COUNTY OF Los Angeles On March 4, 1958 before me, the undersigned, a Notary Public in and for said County and State, personally appeared LOWELL D. MATHEWS and MELBA MATHEWS,	Joucil & Marchine, Soucil & Marchine, Della De adicad
WHEN RECORDED MAIL TO         OF LOS ANGELES COUNTY, CALIF.           IONG BEACH AREA COUNCIL,BOY SCOUTS OF AMERICA         FOR TITLE INSURANCE & TRUST CO.           WHEN RECORDED MAIL TO         MAR 21 1958 AT 8 A.M.           WHEN RECORDED MAIL TO         MAR 21 1958 AT 8 A.M.           WHEN RECORDED MAIL TO         RAY E. LEE, COUNTY RECORDER	year 1958-1959, a lien not pay Covenants, condit rights of way, and easements of Dated: MARCH 4, 1958 STATE OF CALIFORNIA COUNTY OF Los Angeles On March 4, 1958 SS. Los Angeles SS. Low Angeles SS. Low Angeles Angeles Community of the state personally appeared LOWELL D. MATHEWS and MELBA MATHEWS, March 4, 1958 before me, the undersigned, a Notary Public in and for said County and State, personally appeared LOWELL D. MATHEWS and MELBA MATHEWS, March 4, 1958 Second to be the person 3 whose name 5 are subscribed to the within instrument and acknowledged that they executed the same.	Jone Control Marchine
IONG BEACH AREA COUNCIL, BOY SCOUTS OF AMERICA       MAR 21 1958       AT 8 A.M.         401 East 37th Street       RAY E. LEE, COUNTY RECORDER	year 1958-1959, a lien not pay Covenants, condit rights of way, and easements of Dated: MARCH 4, 1958 STATE OF CALIFORNIA COUNTY OF Los Argeles On March 4, 1958 before me, the undersigned, a Notary Public in and for said County and State, personally appeared LOWELL D. MATHENS and MELBA MATHENS, Losanto he to be the person 3 whose name 3 are suberided to the within instrument and acknowledged that they executed the same. WITNESS my hand and official scal. (Scal) Outth B. Coulty	Space BELOW FOR RECORDER'S USE ONLY
	year 1958-1959, a lien not pay Covenants, condit rights of way, and easements of Dated: MARCH 4, 1958 STATE OF CALIFORNIA COUNTY OF Los Angeles On March 4, 1958 before me, the undersigned, a Notary Public in and for said County and State, personally appeared LOWELL D. MATHEWS and MELBA MATHEWS, 	RECORDED IN OFFICIAL RECORDS OF LOS ANGELES COUNTY, CALIF.

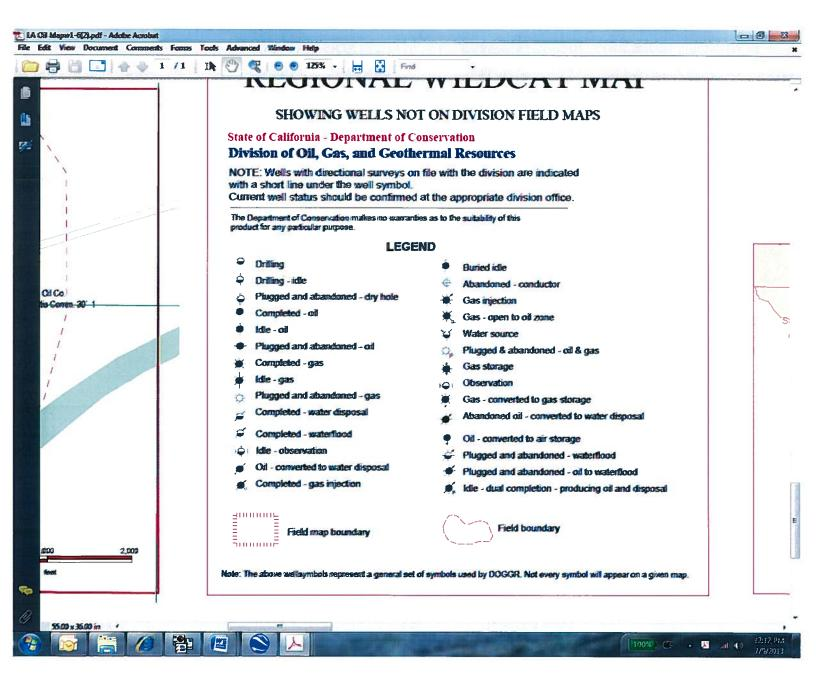
		884	
	E ABOVE THIS	LINE FOR RECORDER'S USE	
PLACE IN	TERNAL REVI	ENUE STAMPS IN THIS SPACE	
014 11 55	1	On Grant Deed	
FOR A VALUABLE CONSIDERAT LONG BEACH A REA COUNCIL,	TON, receipt of BOY SCOUTS	f which is hereby acknowledged, OF AMERICA, a corporation,	
woorsourse organized under the la hereby GRANTS to LOWELL D. 1 as joint t	MATHEWS and	of MELBA MATHEWS, husband and wife,	
Debot - Debot		California, county of Los Angeles:	
of Los Angeles, state of 31 to 33 inclusive of Ma county, lying southerly easterly line of said lo southerly corner of said	California ps, in the of a line e t distant n lot to a p	10396 in the city of Long Beach, county , as per map recorded in book 154 pages office of the county recorder of said xtending westerly from a point in the ortherly thereon 20.00 feet from the most oint in the southwesterly line of said 0.00 feet from the most southerly corner.	<b></b>
not yet pay	able, conditions,	restrictions, reservations, rights, rights of record.	
this instrument to be executed by its.	d corporation h	as caused its corporate name and seal to be affixed hereto and 	
thercunto duly authorized. Dated: April 10, 1958			
STATE OF CALIFORNIA COUNTY OF	ss.	LONG HEACH AREA COUNCEL, BOYS SCOUTS OF AMERICA	
Los Angeles		By the anold Secretary	
On April 25, 1958		SPACE BELOW FOR RECORDER'S USE ONLY	
before me, the undersigned, a Notary and for said County and State, personal Geo. M. Vormillion known to me to be the H. W. Arnold	ly appeared		
known to me to be the the corporation that executed the within inst known to me to be the persons who executed instrument on behalf of the corporation therein acknowledged to me that such corporation e within instrument pursuant to its by-laws or a its board of directors. WITNESS my band and official seal.	Secretary of rument, and d the within named, and executed the	RECORDED IN OFFICIAL RECORDS OF LOS ANGELES COUNTY, CALIF. FOR TITLE INSURANCE & TRUST CO. MAY 8 1958 AT 8 A.M.	
(Seal) (Clette B. Suc		RAY E. LEE, COUNTY RECORDER	· · ·
Notary Public in and for said Count			
WHEN RECORDED MAIL TO Lowell D. Mathews			•
WHEN RECORDED MAIL TO	444.20		

SPACE ABOVE THIS	885 .
	renue stamps in this space
	ABix I. R. S. S. NONE G
FOR A VALUABLE CONSIDERATION. receipt of w LOWELL D. MATHEWS and MELBA MATHEWS	
	Sy husband and wire,
hereby GRANT(S) to LONG BEACH AREA COUNCIL, BOY SCOUTS	
book 154 pages 31 to 33, inclusive recorder of said county, lying sout from a point in the easterly line of 16.50 feet from the most southerly	10396, in the city of Icm Beach
of way, and easements	, restrictions, reservations, rights, rights of record.
Dated: April 10, 1958	
STATE OF CALIFORNIA COUNTY OF Los Angeles On April 17, 1958 before me, the undersigned, a Notary Public in and for said County and State, personally appeared Lowell D. Mathews and Melba Mathews,	Station of Charles in the
Lowell D. Matnews and Melba Mathews,	
known to me to be the personS , whose nameS are subscribed to the within instrument and arknowledged that they excepted the sec	SPACE BELOW FOR RECORDER'S USE ONLY
WITNESS my hand and official seal	RECOMPLEX.
(Seal) Lette B. Deciling Notary Public in and for said to ounty and State.	RECORDED IN OFFICIAL RECORDS OF LOS ANGLEES COUNTY, CALIF, FOR TITLE INSURANCE & TRUST CO.
WHEN RECORDED MAIL TO Long Beach Area Council, Boy Scouts of America 401 East 37th Street Long Beach, California.	MAI & 1958 AT 8 A.M. RAY E. LEE, COUNTY RECORDER
Title Order No. <b>4941924</b> <i>Aud 4496443c</i> Escrow or Loan No. 20951	



DIVISION OF OIL, GAS, AND DEDTHERNAL RESMORCES REGIMNAL WILDCAT MAP WI-6






## APPENDIX D

Site Photographs





Photograph 1. South-facing photograph showing the main entrance to the subject site from Daisy Avenue.



Photograph 2. South-facing photograph showing the swimming pool, with restroom building and meeting hall, on the eastern portion of the subject site.

Date of Photographs: 10 July 2013 Page 1 of 6



Photograph 3. East-facing photograph showing a meeting hall on the eastern portion of the subject site.



Photograph 4. Interior photograph of the meeting hall on the eastern portion of the subject site.

Phase I Environmental Site Assessment 4747 Daisy Ave., Long Beach, California Date of Photographs: 10 July 2013 Page 2 of 6



Photograph 5. Northeast-facing photograph of the pool pump house enclosure located southwest of the swimming pool.



Photograph 6. Interior photograph of the pool pump house enclosure showing the chlorine and muriatic acid tanks for swimming pool maintenance.

Date of Photographs: 10 July 2013 Page 3 of 6



Photograph 7. South-facing photograph showing the restroom building, west of the swimming pool, and the barn along the southeastern property line.



Photograph 8. Interior photograph of the barn.

Phase I Environmental Site Assessment 4747 Daisy Ave., Long Beach, California Date of Photographs: 10 July 2013 Page 4 of 6



Photograph 9. Northeast-facing photograph showing the cabin located near the northeastern corner of the subject site.



Photograph 10. North-facing photograph showing one of the restroom buildings and storage trailers near the southwestern corner of the subject site.

Phase I Environmental Site Assessment 4747 Daisy Ave., Long Beach, California Date of Photographs: 10 July 2013 Page 5 of 6



Photograph 11. North-facing photograph showing the meeting trailer, water well enclosure, and pad-mounted transformer located near the central portion of the subject site.



Photograph 12. West-facing photograph showing the water well located near the meeting trailer on the central portion of the subject site.

Phase I Environmental Site Assessment 4747 Daisy Ave., Long Beach, California Date of Photographs: 10 July 2013 Page 6 of 6

Appendix G Preliminary Hydrology Study